## **Office of the City Clerk**

Jo Johnson, CMC, City Clerk Melissa Jacobsen, CMC, Deputy City Clerk II Renee Krause, CMC, Deputy City Clerk I



491 E. Pioneer Avenue Homer, Alaska 99603 (907) 235-3130 (907) 235-8121 ext: 2224, 2226, or 2227 Fax: (907) 235-3143 Email: clerk@ci.homer.ak.us

#### M E M O R A N D U M - AGENDA CHANGES/SUPPLEMENTAL PACKET

TO: MAYOR WYTHE AND HOMER CITY COUNCIL

FROM: JO JOHNSON, CMC, CITY CLERK

DATE: JANUARY 28, 2013

SUBJECT: AGENDA CHANGES AND SUPPLEMENTAL PACKET

#### PUBLIC HEARINGS

**Ordinance 13-01(A)(S),** An Ordinance of the Homer City Council, amending HCC 17.04.190 to Provide for Deferral of Special Assessments for Low Income Residents. Burgess. Page 1

#### **ORDINANCES**

**Ordinance 13-02,** An Ordinance of the City Council of Homer, Alaska, Creating the City of Homer Natural Gas Distribution Special Assessment District, Approving the Improvement Plan for the District, and Authorizing the City Manager to Proceed with the Improvement. City Manager.

Memorandum 13-021 from City Attorney as backup	Page 5
Memorandum 13-022 from Clerical Assistant as backup	Page 7
Written public comments	Page 9
Objections to the Natural Gas Special Assessment District	Page 39

#### **CITY MANAGER'S REPORT**

Lobbyist Report, January 23, 2013

Page 303

RECOMMENDATION:

Voice consensus to changes under Agenda Approval.

Fiscal Note: N/A

• .

1	CITY OF HOMER
2 3	HOMER, ALASKA
3	Burgess
4	ORDINANCE 13-01(A)(S)
5.	
6	AN ORDINANCE OF THE HOMER CITY COUNCIL,
7	AMENDING HCC 17.04.190 TO PROVIDE FOR
8	DEFERRAL OF SPECIAL ASSESSMENTS FOR LOW
9 10	INCOME RESIDENTS.
10	THE CITY OF HOMER HEREBY ORDAINS:
12	THE CITT OF HOWER HEREBT ORDAINS.
12	Section 1. HCC 17.04.190, Deferment of assessment payments for senior citizens, is
14	amended to read as follows:
15	
16	17.04.190 Deferment of assessment payments for low income residents senior citizens.
17	a. Assessment payments, <u>including payments of assessments levied in the City of</u>
18	Homer Natural Gas Distribution Special Assessment District created by Ordinance 13-02,
19	but excluding other except assessment payments for the infrastructure of a privately owned
20	utility, may be deferred under the provisions of this section. A person may obtain a deferment of
21	assessment payments under this section if the person:
22	1. Will be at least 62 years of age within 12 months after the date of
23	confirmation of the assessment roll;
24	2.——Has an annual family income that is less than 100 percent of the current
25	<u>U.S. Health and Human Services Poverty Guidelines for Alaska would qualify under</u>
26	the United States Department of Housing and Urban Development designation of lower
27	income families adjusted for Alaska and the Kenai-Cook Inlet Region;
<b>28</b> ·	$\underline{23}$ . Owns or has a life tenancy in the assessed property, and permanently
29	resides in a single family dwelling on the property; and
30	$\underline{34}$ . Is not determined by the city, after notice and hearing, to have been
31	conveyed the property primarily for the purpose of obtaining the exemption.
32	b. An assessment payment deferment is subject to approval by the council. A person
33 34	seeking deferment of an assessment payment shall file a written application with the finance director on or before the first payment is due, supported by documentation showing that the
34 35	applicant meets the criteria in subsection (a) of this section. A person receiving an assessment
36	payment deferment must file with the city by April 15th of each subsequent year a new
37	application proving eligibility as of January 1st of that year in order to retain the exemption.
38	Within the same year the city for good cause shown may waive the claimant's failure to make
39	timely application and approve the application as if timely filed.
40	c. Assessment payment deferments are subject to the availability of funds
41	appropriated for that purpose. An application for an assessment payment deferment shall be
42	submitted to the council with a report from the finance director as to the availability of funds to
43	appropriate for the deferment. Deferred assessments are funded from the following sources:
44	1. The appropriate utility operating fund for deferred water and sewer
45	assessment payments.
46	2. The accelerated roads program fund for deferred road improvement

1

•

47 assessment payments. The source that the council designates for other deferred assessment 48 3. 49 payments. If funds for an assessment payment deferment are not available from the appropriate 50 51 source, the council may loan the necessary amount to the appropriate source from the general 52 fund. 53 d. A person who receives an assessment payment deferment shall execute a deed of trust on the property subject to assessment, together with a promissory note payable to the city 54 55 on demand, to secure the eventual payment of the deferred payment. 56 A deferred assessment payment shall be immediately due and payable upon the e. 57 earlier to occur of the following events: 58 1. The sale or lease of the assessed property; or 59 2. The death of both the deferred assessment applicant and the applicant's surviving spouse, if any. 60 61 Section 2. This Ordinance is of a permanent and general character and shall be included 62 63 in the City Code. 64 ENACTED BY THE CITY COUNCIL OF THE CITY OF HOMER, ALASKA, this 65 66 day of , 2013. 67 68 69 CITY OF HOMER 70 71 72 73 MARY E. WYTHE, MAYOR 74 75 ATTEST: 76 77 78 79 JO JOHNSON, CMC, CITY CLERK 80 81 82 AYES: 83 NOES: 84 **ABSTAIN:** 85 ABSENT: 86 87 First Reading: Public Reading: 88 89 Second Reading: 90 Effective Date: 91 92

------

Page 3 of 3 ORDINANCE 13-01(A)(S) CITY OF HOMER

93	Reviewed and approved as to form:
94	
95	
96	
97	Walt Wrede, City Manager
98	
99	Date:
100	
101	

•

.

.

City Attorney

Date: \_\_\_\_\_

.

·

. . .

. .

13-021

#### MEMORANDUM

TO: MAYOR AND CITY COUNCIL MEMBERS

FROM: THOMAS F. KLINKNER

RE: ASSESSMENT OF CONDOMINIUMS

CLIENT: CITY OF HOMER

FILE NO.: 506,742.205

DATE: JANUARY 28, 2013

I have been asked to explain why assessments in the City of Homer Natural Gas Special Assessment District must be levied on individual condominium units, rather than levying one assessment on the parcel on which the condominium project is located. The answer is that the former method of assessment is required by state law. Alaska Statute 34.08.720(b) provides:

(b) In a condominium or planned community,

(1) if there is a unit owner other than a declarant, each unit that has been created, together with its interest in the common elements, constitutes for all purposes a separate parcel of real estate;

(2) if there is a unit owner other than a declarant, each unit shall be separately taxed and assessed, and a separate tax or assessment may not be rendered against any common elements for which a declarant has reserved no development rights.

AS 34.08.720(b)(2) requires that each condominium unit shall be separately taxed and assessed, "if there is a unit owner other than the declarant." "Declarant" refers to the developer of the condominium project. This, from the time that the developer of the condominium project has sold at least one condominium unit to another owner, each unit in the condominium project must be separately assessed.

It has been suggested that the term "assessed" in AS 34.08.720(b) refers only to the valuation of property for purposes of real property taxation, and not to the levying of special assessments. Even if this were the case, AS 34.08.720(b)(1) still requires that "each unit that has been created, together with its interest in the common elements, *constitutes for all purposes a separate parcel of real estate.*" (Emphasis added). Thus, AS 34.08.720(b)(1) also would require the levying of special assessments on individual condominium units as separate parcels of real estate.

#### cc: Walt Wrede Jo Johnson

{F:/506742/205/00294442.DOCX}

# **Office of the City Clerk**

Jo Johnson, CMC, City Clerk Melissa Jacobsen, CMC, Deputy City Clerk II Renee Krause, CMC, Deputy City Clerk I Christine Szocinski, Clerical Assistant



491 E. Pioneer Avenue Homer, Alaska 99603 (907) 235-3130 (907) 235-8121 ext: 2224, 2226, 2227, or 2251 Fax: (907) 235-3143 Email: clerk@ci.homer.ak.us

### **MEMORANDUM 13-022**

TO: MAYOR WYTHE AND HOMER CITY COUNCIL

FROM: CHRISTINE SZOCINSKI, CLERICAL ASSISTANT THROUGH: JO JOHNSON, CMC, CITY CLERK

DATE: JANUARY 28, 2013

SUBJECT: HOMER NATURAL GAS SEPCIAL ASSESSMENT DISTRICT OBJECTION STATUS

After close of the objection period for the Homer Natural Gas Special Assessment District, the City Clerk's Office has completed the final tally on the number of objections. There are a total of 540 valid objections. This represents 14% of the parcels within the 3,855 parcel district. For your information the objections have been broken down into the following categories and percentage of objection:

- Costs (to homeowner and/or to the city)- 44%
- Concerns of future gas supply- 16%
- Safety concerns (explosions)- 2%
- People on fixed incomes- 6%
- Rather see renewable energy instead (ie: solar, wind, or tidal)- 10%
- Would like the public to vote- 2%
- Doubts of it really coming to their area- 3%
- Condo owners- 4%

Memorandum 13-018 stated there were 388 objections. Upon careful review of those objections there were five parcels that were excluded from the count. This was due to objection forms that were incomplete.

In reviewing Kenai Peninsula Borough Tax Information it appears that 4 percent of people objecting to the SAD own property inside city limits but reside outside city limits and 10 percent live out of state.

The objection period closed on January 25<sup>th</sup> at 5:00 pm.

Recommendation: Informational only

·

.

·

. .

8

Philip S. Bentley 7881 E Sabino Crest Pl Tucson AZ 85750

26 November, 2012

#### HOMER CITY COUNCIL:

I do not object to the formation of the Special Gas Assessment District itself but I do wish you would make sure that future beneficiaries share this initial cost and that the original 3855 property owners then receive an appropriate rebate. I envision the subdivision of some of these properties or the extension of the district itself.

Thank you for considering this.

Philip Dentley Philip S. Bentley

· · ·

· .

A State of the second

From:	John & Beth <mewjcw@acsalaska.net></mewjcw@acsalaska.net>
Sent:	Saturday, January 26, 2013 10:23 AM
То:	Walt Wrede
Cc:	Jo Johnson
Subject:	FW: Homer gas line
Attachments:	Homer Ordinance List update Sept 2012.pdf

Information regarding the Ordinance. Distribute as appropriate.

From: Larry Smith [mailto:LEstate@GCI.net] Sent: Saturday, January 26, 2013 10:10 AM To: Beth Wythe Subject: Fw: Homer gas line

Compares Fbks/NStarB w/ COHomer. ---- Original Message -----From: Atkinson: Kathy L (CED) To: Larry Smith Sent: Friday, January 25, 2013 4:17 PM Subject: FW: Homer gas line

Larry,

Here's the link to the City of Homer code, Special Assessment Districts:

http://www.cityofhomer-ak.gov/cityclerk/chapter-1704-special-assessment-districts

Note Chapter 17 was repealed (and replaced) on April 10, 2012. See Section 17.04.050(b) of the Homer code; it has the same language the city used in their "Notice of Right to Object" mailed to affected property owners - language that differs from AS 29.46.020(b), as I pointed out in my earlier e-mail message to you, below.

The Fairbanks North Star Borough has enacted special assessment district procedures, but unlike Homer, their code provision found in Section 3.05.040 Objections to proposed improvement, duplicates the wording in AS 29.46.020(b). Here's the excerpt:

#### FAIRBANKS NORTH STAR BOROUGH CODE

#### Chapter 3.05 SPECIAL ASSESSMENT PROCEDURES

Sections:

<u>3.05.010</u>	Purpose.
<u>3.05.020</u>	Initiation.
<u>3.05.030</u>	Resolution of necessity.
<u>3.05.040</u>	Objections to proposed improvement.
<u>3.05.050</u>	Ordinance to proceed.
<u>3.05.060</u>	Ordinance of assessment.
<u>3.05.070</u>	Notice of assessment ordinance.
<u>3.05.080</u>	Reassessment.
<u>3.05.090</u>	Collection of assessments.

3.05.100 Expenses included in capital improvement cost.

#### 3.05.010 Purpose.

It is the purpose of this chapter to provide for the establishment of special assessment procedures by the borough in accord with the provisions of AS 29.46, et seq. (Amended during 1993 republication; Ord. 80-16 § 3, 1980)

#### 3.05.020 Initiation.

An improvement proposal may be initiated by:

A. A petition to the borough clerk signed by the owners of one-half in value of the property to be benefitted; or

B. The borough assembly by resolution. (Ord. 80-16 § 3, 1980)

#### 3.05.030 Resolution of necessity.

A. When a petition has been filed with the borough clerk and presented to the assembly or when the assembly desires to make improvements under this chapter, the assembly may authorize the mayor to prepare plans, specifications, profiles and estimated costs of the proposed improvements. After the plans, specifications, profiles and estimated cost of the improvement have been filed with the borough clerk, the clerk shall set a date for public hearing on the resolution. After the hearing, the assembly may declare the necessity for such improvement by the passage of such a resolution of necessity.

B. The resolution of necessity shall:

- 1. State the nature and location of the improvement and the lands to be assessed for the improvement;
- 2. Approve the plans, specifications, profiles and estimated costs of the proposed improvement;
- 3. State the method of levying the special assessment;
- 4. State the number of annual installments of the special assessments;

5. State whether or not bonds will be issued in anticipation of the collection of the special assessments;

6. Provide for the preparation of an estimated assessment roll in accordance with the method of assessment set forth showing the amount of the assessment against each lot or parcel to be assessed. Such estimated assessment shall be filed in the office of the borough clerk.

C. Upon passage of a resolution of necessity and the filing of the estimated assessment roll, the borough clerk shall:

1. Hold the estimated assessment roll open for public inspection;

2. Notify the owners of record of the lots and parcels of land to be assessed for the proposed improvement of the following: the passage of the resolution of necessity, the place of filing of the estimated assessment roll, and the procedure for presenting objections.

D. Notice under subsection (C) of this section shall be mailed by certified mail addressed to each owner at his last known address or to the address where tax bills are sent. If it appears that an owner cannot be found, such owners shall be notified by publication of the notice once in a newspaper of general circulation within the borough. (Ord. 80-16 § 3, 1980)

#### 3.05.040 Objections to proposed improvement.

A. The owner of any lot or parcel of land who objects to the amount or apportionment of, or the assessment against the land as set forth in the estimated assessment roll, shall file such objection, in writing, with the borough clerk within 30 days from the date of completion of the notice required by FNSBC <u>3.05.030(C)</u>.

B. In the event any owner of any lots or parcels of land to be assessed submit written objection to the amount or apportionment against the lots or parcels, the clerk shall notify by mail the persons objecting of the time and place for a hearing. This hearing shall be held before the borough mayor or his designee who shall hear and review all objections to the estimated assessment roll which have been filed under FNSBC <u>3.05.040(A)</u>. The results of this hearing shall be submitted to the assembly prior to proceeding with these procedures.

C. In the event that written objections are filed by owners of lots or parcels bearing one-half or more of the estimated costs of the improvement, the assembly may not proceed with the improvement unless it either revises the plan and the objections are reduced to less than 50 percent, or it approves the plan by at least three-fourths of the assembly. (Ord. 80-16 § 3, 1980)

#### 3.05.050 Ordinance to proceed.

A. The assembly shall, after the expiration of the time for filing written objections, determine whether or not it will proceed with the proposed improvements.

B. In the event the assembly determines to proceed, it shall pass an ordinance to proceed which shall:

1. State the intentions of the borough to proceed with the improvement in accordance with the provisions of the resolution of necessity adopted under FNSBC <u>3.05.030</u>;

2. Adopt an estimated assessment roll;

3. Authorize the mayor to proceed with the construction of the improvement;

4. Require the clerk to record in the district recorder's office a copy of the ordinance to proceed and the estimated assessment roll.

C. After passage of an ordinance to proceed, the improvement may be constructed by force account or by contract, but in a manner provided by law.

D. In the event that the lowest and best bid for labor and materials for the improvement exceeds the estimated cost for labor and materials by 15 percent or more, then no contract shall be entered into without assembly approval. Prior to such approval, the clerk shall publish notice once in a newspaper of general circulation within the borough specifying the time and place when the owners of property to be assessed for the improvement may be heard on the question and shall, by regular mail, notify affected property owners of the time and place when they may be heard on the question. (Ord. 80-16 § 3, 1980)

#### 3.05.060 Ordinance of assessment.

A. After the actual cost of the public improvements authorized under FNSBC <u>3.05.050</u> has been ascertained, the borough assembly shall by ordinance assess against each lot and parcel of lands enumerated in the estimated assessment roll adopted under FNSBC <u>3.05.050</u>. The final assessment roll shall be developed in the same proportion to the estimated assessment roll as the actual cost of the improvement bears to the estimated cost of the improvement. This assessment

shall be payable in the manner provided in the resolution of necessity adopted under FNSBC <u>3.05.030</u>, and shall be final upon the adoption of the ordinance.

B. The assessment roll made under this section shall be filed with the borough assembly at the time of the introduction of said ordinance of assessment and shall be open to public inspection.

C. Prior to adoption of the ordinance of assessment, the assembly shall:

1. Fix a time to hear objections to the assessment roll;

2. Provide that the borough clerk publish notice of the filing of the assessment roll once in a newspaper of general circulation within the borough stating that such assessment has been made and is on file in the office of the borough clerk, and also stating the time and place for the hearing of objections;

3. Provide that the borough clerk notify the owners of record of the lots and parcels of the land to be assessed for the improvement by regular mail not less than 10 days before the hearing; the notice shall include notice of individual assessment and notice of the time and place of the hearing. (Ord. 80-16 § 3, 1980)

#### 3.05.070 Notice of assessment ordinance.

A. Within 15 days after the adoption of an ordinance under FNSBC <u>3.05.060</u> levying a special assessment, the finance director shall mail a statement to the owner of record of each property assessed. The statement shall designate the property, the assessment amount, the time of delinquency and penalties.

B. Within five days after the statements are mailed, the finance director shall publish a notice that such assessments have been mailed and that the assessment roll is on file in the office of the borough clerk.

C. After adoption of an ordinance under FNSBC <u>3.05.060</u> levying a special assessment, the clerk shall file in the office of the district recorder an appropriate notice of assessment on all lands assessed. (Ord. 80-16 § 3, 1980)

#### 3.05.080 Reassessment.

When it appears to the assembly that a special assessment is invalid or when an assessment is adjudged to be illegal by a court, the assembly shall order a reassessment whether the improvement has been made or not. Proceedings for a reassessment and for the collection thereof shall be conducted in the same manner as if provided for the original assessment. (Ord. 80-16 § 3, 1980)

#### 3.05.090 Collection of assessments.

A. When any special assessments are levied under this chapter, the finance director, on or before the first Monday in May of each year, shall prepare a list of such assessments stating the amounts and time of payment. Such assessments shall be placed upon the tax roll and collected in the same manner and at the same time as other borough taxes are collected. In no case shall an assessment be added to the assessment list unless at least 60 days have intervened between the date of the passage of the ordinance making the levy and the time of preparation of the assessment list provided for in this chapter.

B. All assessments are liens upon the property assessed and are prior and paramount to all liens except borough tax liens. They may be enforced as provided in AS 29.53 for enforcement of property tax liens.

C. In placing any assessment on the tax list, the mayor may authorize the finance director to add to each assessment such charge as he deems necessary to defray the expense of collecting it. The amount of the collection fee shall in no case exceed three percent of each assessment. (Ord. 80-16 § 3, 1980)

#### 3.05.100 Expenses included in capital improvement cost.

The cost of any capital improvement to be paid for in whole or in part by funds derived from special assessments may include but not be limited to:

A. The purchase price of real estate or any interest thereon when acquired by purchase;

B. The cost of preliminary and other surveys;

C. The cost of preparing plans, specifications, profiles and estimates;

D. The cost of printing, serving and publishing notices, resolutions and ordinances;

E. The cost of labor and material, whether furnished by contract or force account;

F. Interest on bonds and notes issued in anticipation of the levy and collection of the special assessments;

G. The total amount of damages, resulting from the improvement assessed in favor of any owner of lands affected by the improvement and interest thereon;

H. The costs incurred in connection with the preparation, levy and collection of the special assessment, including legal expenses incurred by reason of the improvements;

I. Incidental costs directly connected with the improvement. (Ord. 80-16 § 3, 1980)

#### \*\*\*\*\*\*

Attached is the cover letter and "Ordinance List and Disposition Table" with the citation and description of two non-code ordinances (circled in yellow) related to Homer's proposed gas line project.

Is the City of Homer following subsection (c) of AS 29.46.140 regarding special assessment bonds?

#### Sec. 29.46.140. Special assessment bonds.

(a) The municipality may by ordinance authorize the issuance and sale of special assessment bonds to pay all or part of the cost of an improvement in a special assessment district. The principal and interest of bonds issued shall be payable solely from the levy of special assessments against the property to be benefited. The assessments shall constitute a sinking fund for the payment of principal and interest on the bonds. The benefited property may be pledged by the governing body to secure a payment.

(b) On default in a payment due on a special assessment bond, a bondholder may enforce payment of principal, interest, and costs of collection in a civil action in the same manner and with the same effect as actions for the foreclosure of mortgages on real property. Foreclosure shall be against all property on which assessments are in default. The period for redemption is the same as for a mortgage foreclosure on real property.

(c) Before the governing body may issue special assessment bonds, it shall establish a guarantee fund and appropriate to the fund annually a sum adequate to cover a deficiency in meeting payments of principal and interest on bonds if the reason for the deficiency is nonpayment of assessments when due. Money received from actions taken against property for nonpayment of assessments shall be credited to the guarantee fund. (§ 13 ch 74 SLA 1985)

#### \*\*\*\*\*\*

I hope this helps. Please let me know if you have any other questions or concerns.

--Kathy 269-5939

From: Larry Smith [mailto:LEstate@GCI.net] Sent: Thursday, January 24, 2013 5:53 PM To: Atkinson, Kathy L (CED) Subject: Re: Homer gas line

Kathy; Good information is the basis for progress. I will suggest that the city ask DCED for input. Thanks for your help, Larry Smith

---- Original Message ---

From: Atkinson, Kathy L (CED), To: Larry Smith Cc: Pamela Brodie Sent: Thursday, January 24, 2013 4:17 PM Subject: RE: Homer gas line

Larry,

In my opinion – which is not the official position of the Department of Commerce, Community, and Economic Development, but only my personal opinion, the wording is flawed in the attached document titled "City of Homer, Notice of Right to Object, Homer Natural Gas Special Assessment District" because it does not mirror the wording in the Alaska Statutes regarding the procedure for special assessments found in A.S. 29.46.020(b).

Here is the wording of the Notice the City of Homer (in the attachment titled "Homer Natural Gas SAD documents.pdf) mailed to affected property owners:

#### NOTICE OF RIGHT TO OBJECT:

The owner of property to be assessed may file a written objection to the improvement plan no later than January 25, 2013 at 5:00p.m. Non responses during the objection period shall be deemed to be non-objections.

In owners, of real property that would be at 30 percent or more of the assessed cost of the improvementally written objections the Connollium vitor proceed with the improvementations of the improvementation of the other of the improvementation of the improvementation of the other of the improvementation of the other of the improvementation of the other of the other othe

Compare the highlighted wording above used by the City of Homer in their mail outs, to the wording of the applicable Alaska statute that spells out the procedure to be used in special assessments, Alaska Statute 29.46.020(b)[Procedure]:

(b) If protests as to the necessity of a proposed local improvement are made by owners of property that will bear 50 percent of more of the estimated cost of the improvement, the governing body may not proceed with the improvement until the objections have been reduced to less than 50 percent, except on approval of not fewer than three-fourths of the governing body.

I have some other thoughts about this matter that I will share with you after I have vetted them among my coworkers. Since the deadline for property owners to file an objection is 5 pm tomorrow, I wanted to share this with you so you can make a timely objection about this disparity, should you choose to do so.

--Kathy Atkinson (907) 269-5939 From: Larry Smith [mailto:LEstate@GCI.net] Sent: Wednesday, January 16, 2013 4:52 PM To: Pamela Brodie; Atkinson, Kathy L (CED) Subject: Re: Homer gas line documents

Thanks Pam. Kathy, I have no opinion about how this was done. Certainly looks according to hoyle in most respects. I do wonder about the arbitrary declaration that all properties are similar enough to have equal obligations. That not voting counts as affirmative seems democratically contrary but looks to be provided for by statute. Looking forward to your analysis. Regards, Larry Smith

----- Original Message -----From: Pamela Brodie To: kathy.atkinson@alaska.gov Cc: Larry Smith Sent: Wednesday, January 16, 2013 2:34 PM Subject: Homer gas line documents

Larry Smith asked me to send you the documents that were sent to Homer property owners regarding the proposed Homer Natural Gas Special Assessment district. Some of these are on the Homer website; here are links:

The letter to property owners (2 pages): http://www.cityofhomer-ak.gov/sites/default/files/fileattachments/homer\_natural\_gas\_letter\_to\_property\_owners\_l10112\_2.pdf

The Natural Gas Distribution System Special Assessment District Improvement Plan (3 pages): http://www.cityofhomer-ak.gov/sites/default/files/fileattachments/natural\_gas\_improvement\_plan\_4.pdf

The Property Owner's Statement of Objection (1 page): http://www.cityofhomer-ak.gov/sites/default/files/fileattachments/homer\_natural\_gas\_sad\_objection\_form.pdf

The City Council resolution initiating the SAD (2 pages): http://www.cityofhomer-ak.gov/sites/default/files/fileattachments/reso\_12-069.pdf

In addition, there are two documents that I can't find on the website, so I have scanned and attached them. They are: Notice of Public Hearings (1 page), and

Notice of Right to Object (2 pages) -- (note: the 2nd page appears before the first in the attachment. This document contains some language about what happens in case the objections reach a critical mass, language which seems to me confusing and perhaps different from what most residents think)

-- Pamela Brodie pbrodie@gci.net

No virus found in this incoming message. Checked by AVG - <u>www.avg.com</u> Version: 8.5.455 / Virus Database: 271.1.1/5536 - Release Date: 01/15/13 22:58:00 No virus found in this incoming message. Checked by AVG - <u>www.avg.com</u> Version: 8.5.455 / Virus Database: 271.1.1/5555 - Release Date: 01/24/13 19:53:00

From:	info@cityofhomer-ak.gov on behalf of City of Homer Alaska <info@ci.homer.ak.us></info@ci.homer.ak.us>
Sent:	Saturday, January 26, 2013 6:47 AM
To:	Jo Johnson
Subject:	City of Homer Alaska Website submission: Contact the City

You may view the completed form here:

http://www.cityofhomer-ak.gov/node/9717/submission/377 Details:

Topic: Gas Line

Details: I'm very disappointed in the way the vote was held. A no show vote should have not been counted as a yes vote. This seems a very unusual way to vote and for many reason this favors a positive outcome for the affirmation of the resolution. I would like this comment directed to the mayor and if at all possible a response from her. Thank you.

--Contact Information--First Name: Maureen Last Name: Hunter Email address: <u>ilmnmo@hotmall.com</u> Phone number: 907-299-8036

From: Sent: To: Subject: Nina Faust <aknina51@gmail.com> Monday, January 28, 2013 7:59 AM Department Clerk Comment on Gas Assessment District

P.O. Box 2994 Homer, AK 99603

January 27, 2013

Homer City Council Homer Alaska 99603

Dear Council Members:

Please do not go forward with the Natural Gas Assessment Plan. We have registered our objection to the City's Natural Gas Distribution System Special Assessment District. Based on strong scientific evidence regarding the impacts of burning fossil fuels on climate change and ocean acidification, we believe that investing in a natural gas distribution system is the wrong type of energy infrastructure for the City to be investing in now. We also agree with Mayor Wythe that the \$12 million bond constitutes a subsidy for Enstar's utility distribution system. Utilities, other than City-provided sewer and water, have paid for their own infrastructure. Why should we pay for Enstar's infrastructure?

The gas industry has no guarantee of plentiful or affordable gas. Without any gas price contracts, consumers have no way to know how much the price of gas will increase once we are hooked on gas. Does Enstar even have a secured gas supply contract for the Lower Peninsula? Many people cannot afford the costs to hook up, retrofit appliances, and pay other possible costs beyond the assessment for each parcel owned.

Second, gas production is energy intensive, particularly if fracking is involved. There are no guarantees gas companies will not use fracking. Infrastructure for gas distribution alone is a huge investment of money and materials. All the pipelines, tearing up of neighborhoods to lay pipes, new roads to drill for more gas, trucks to bring in water for drilling, trucks to remove the toxic waste water and drilling muds, and on and on. Gas may burn cleaner, but the overall carbon footprint is very high.

Homer is ideally situated for tidal energy with Kachemak Bay right next to town and its electrical distribution system. Renewable energy would not produce toxic waste, would not add much to our carbon footprint, would not disrupt our neighborhoods, would result in stable energy prices, and provide a dependable energy source forever. The distribution system for adding in renewables is already available through HEA. With our Climate Change Action Plan, this seems more like what we should be doing.

By emphasizing conservation, energy efficiency, and weatherizing, the City and its residents would have time to move toward a renewable infrastructure that would keep our costs stable over the long term. We are rushing to build an expensive gas infrastructure that continues the fossil fuel dependence.

Imagine Homer as Alaska's leader in renewable energy use. A small community in Germany is doing this very thing. It can be done. A decision to pause before committing Homer to more fossil fuel and to seriously consider clean, affordable, renewable energy just might be the wisest choice.

Sincerely,

Nina Faust and Edgar Bailey Owners of two in-town properties

Ocean Renewable Power Company http://www.orpc.co/content.aspx?p=Yojopy2b9VQ%3d

nent District
ĩ

Hi Beth ... had you wrong email the first time. Hope this works. Also copied City Clerk.

Glenn Seaman 1435 Bay Avenue Homer, Alaska 99603 Phone: 907-299-1748 Email: glennseaman@gci.net

From: Glenn Seaman [mailto:glennseaman@gci.net]
Sent: Monday, January 28, 2013 9:26 AM
To: Barbara Howard (barbarahoward@ci.homer.ak.us); Beauregard Burgess (beauburgess@ci.homer.ak.us); Beth Wythe (major@cii.homer.ak.us); Bryan Zak (bryanzak@ci.homer.ak.us); David Lewis (davidlewis@ci.homer.ak.us); Francie Roberts (francieroberts@ci.homer.ak.us); James Dolma/Cithy Council (jamesdolma@ci.homer.ak.us)
Cc: Walt Wrede (wwrede@ci.homer.ak.us); 'cityclerk@ci.homer.ak.us'
Subject: Support -- Homer Natural Gas Distribution and Special Assessment District

Dear Council Members:

I would like encourage you to support the passage of the Homer Natural Gas Distribution Assessment District and bonds to fund the development of this system (Ordinances 13-02 and 13-03). The primary basis of my support was detailed in a Point of View to local papers in November (see article below). In addition, I would like make the following points.

- ⇒ City of Homer Climate Change Plan This action is consistent of the City's climate action plan to decrease our carbon footprint.
- ⇒ Good for the Economy and Reduction of Cost of Living This action is good for Homer economy and will substantially reduce the cost of living in Homer, both in short and long-term. While there will be expense to property owners, I believe it is important to look long-term benefits.
- Community Support According the city records, the owners of only approximately 548 of the 3855 parcels or 14% -- have objected to special district. The city sent notices to every affected property owner. In addition, the City of Homer has developed and implemented an extensive public outreach process, developed a website, and have consistently presented the facts in fair and unbiased manner. Moreover, there have been many hearings by the Council and the issue has been well covered by the press. In summary, I believe public should have a good understanding of the action with the overwhelming majority in support of/not objecting to the action.
- ⇒ Support the Will of the People -- With an overwhelming 86% percent of the people are not opposed/in support of the action. Why would Council not support the will of the vast majority of City of Homer recently. At the last meeting, many City Council members opposed ending the changing the seasonal sales tax on food because public has twice voted to support. Why would the Council not do the same here, especially when number are so large?
- ⇒ Gas Availability I am convinced that producers and state will work together to secure gas for the majority of state. Anticipated shortages are very small when compared to overall volume, and the price of heating with natural gas is still two and half time cheaper that heating with oil. Even the price increased to half the price of heating with oil, I would welcome the savings and corresponding lower impact on the environment.
- ⇒ Loans for Users:

.

. . . .

•

Hi Beth ... had you wrong email the first time. Hope this works. Also copied City Clerk.

Glenn Seaman 1435 Bay Avenue Homer, Alaska 99603 Phone: 907-299-1748 Email: glennseaman@gci.net

From: Glenn Seaman [mailto:glennseaman@gci.net] Sent: Monday, January 28, 2013 9:26 AM To: Barbara Howard (barbarahoward@ci.homer.ak.us); Beauregard Burgess (beauburgess@ci.homer.ak.us); Beth Wythe (major@cii.homer.ak.us); Bryan Zak (bryanzak@ci.homer.ak.us); David Lewis (davidlewis@ci.homer.ak.us); Francie Roberts (francieroberts@ci.homer.ak.us); James Dolma/Cithy Council (jamesdolma@ci.homer.ak.us) Cc: Walt Wrede (wwrede@ci.homer.ak.us); 'cityclerk@ci.homer.ak.us' Subject: Support -- Homer Natural Gas Distribution and Special Assessment District

Dear Council Members:

I would like encourage you to support the passage of the Homer Natural Gas Distribution Assessment District and bonds to fund the development of this system (Ordinances 13-02 and 13-03). The primary basis of my support was detailed in a Point of View to local papers in November (see article below). In addition, I would like make the following points.

- ⇒ City of Homer Climate Change Plan This action is consistent of the City's climate action plan to decrease our carbon footprint.
- ⇒ Good for the Economy and Reduction of Cost of Living This action is good for Homer economy and will substantially reduce the cost of living in Homer, both in short and long-term. While there will be expense to property owners, I believe it is important to look long-term benefits.
- ⇒ Community Support According the city records, the owners of only approximately 548 of the 3855 parcels or 14% -- have objected to special district. The city sent notices to every affected property owner. In addition, the City of Homer has developed and implemented an extensive public outreach process, developed a website, and have consistently presented the facts in fair and unbiased manner. Moreover, there have been many hearings by the Council and the issue has been well covered by the press. In summary, I believe public should have a good understanding of the action with the overwhelming majority in support of/not objecting to the action.
- Support the Will of the People With an overwhelming 86% percent of the people are not opposed/in support of the action. Why would Council not support the will of the vast majority of City of Homer recently. At the last meeting, many City Council members opposed ending the changing the seasonal sales tax on food because public has twice voted to support. Why would the Council not do the same here, especially when number are so large?
- ⇒ Gas Availability I am convinced that producers and state will work together to secure gas for the majority of state. Anticipated shortages are very small when compared to overall volume, and the price of heating with natural gas is still two and half time cheaper that heating with oil. Even the price increased to half the price of heating with oil, I would welcome the savings and corresponding lower impact on the environment.
- ⇒ Loans for Users: Both city and state are working means the make conversion more doable, such as low interest loans. This will make it more affordable and doable to more Homer residents.
- ⇒ Fairness/Best Compromise: While nothing perfect, I believe the proposed system is a fair compromise. State statute under AS34.08.720 requires all property owners to be treated similarly. Living on a street with many

narrow lots, the cost of hooking to gas may be cheaper without the system (although there must be huge costs savings doing at one time). If so, I committed as an owner to pay for the greater cost for the overall benefit to the community as whole. I applaud the Council for pursuing an distribution system that will hook up all City of Homer residents.

Thank you consideration. I strongly encourage you to vote in support of establishing and funding the gas distribution special assessment district at the today's meeting.

Glenn Seaman

### Working together, we can reduce our costs, impact on environment \ (Homer News, November 29, 2012: Point of View)

#### By Glenn Seaman

Over the last several years I have quietly followed the debate over bringing natural gas to Homer and the more recently proposed Natural Gas Distribution System Special Assessment District. I have read and listened to many comments, attended the "City Neighborhood" meetings, and done some research to become more informed. I feel it is time to weigh in.

I have a strong environmental ethic and support the development of clean power like tidal or wind, but even these energy sources will have their own set of environmental and user conflicts. These sources will most likely focus on electric generation, and will likely not help us heat our homes in the foreseeable future. I believe we must take advantage of natural gas as a start to lower our carbon footprint and make living and running businesses in Homer more affordable.

Natural gas is our cleanest fossil fuel. With respect to CO2 emissions, the Department of Energy data showed that natural gas emits approximately 25 percent less carbon emissions than oil, and more than 50 percent less than coal and wood (greenecon.net). Compared to oil, natural gas emits a fraction of pollutants that contribute to acid rain (80 percent less nitrogen oxides and 99.9 percent less sulfur dioxides).

The CO2 impacts of heating with wood and natural gas are mitigated further by the fact that we have local sources. In contrast, the full environmental impact of oil is underestimated when considering the major refining required for oil and the fact that it is transported many thousands of miles before it reaches Alaska.

The economic benefits of heating with natural gas are substantial. Natural gas is currently about a third of the cost of heating with oil. The city of Homer has done an exemplary job with the difficult task of estimating the cost of converting to natural gas, and objectively presenting the pros and cons of an assessment district. Factoring in users' contribution to a city-wide distribution system, connecting to the feeder lines, and the cost of conversion to natural gas, most Homer residents will probably fully amortize conversion costs in 2 to 4 years. Even with 13 percent recent natural gas cost adjustment reported in the Nov. 25th Anchorage Daily News, natural gas is 35 percent the cost of heating with oil.

Whether or not the proposed distribution system is passed, natural gas is coming to Homer. The choice seems to be whether we work alone or neighborhood groups to negotiate with Enstar for hookup, or work together as a city? Do we pursue a system for the whole city or -- like the water and sewer - only provide the benefits to the downtown, more densely developed areas? Certainly there will be cost efficiencies in doing the whole city at once.

I live in one of the more dense downtown areas, and conceivably might get less expensive hookup without the distribution system, but nevertheless support a city-wide distribution system for the benefit of the city as a whole.

As a community, I think we sometimes fail to see the big picture. Operational cost savings to our hospital, school system and city government are huge. While limited improvement districts may never be completely "fair" to everyone, I offer that it is a good compromise and our best option for a city-wide distribution.

Finally, I applaud the Homer City Council for looking after the interests of all its residents. This is an opportunity for us to work together, decrease our cost of living, and substantially lower our carbon footprint.


Glenn Seaman has lived in Homer since 1999. As a biologist, he worked for the Alaska Department of Fish and Game for 28 years, culminating in an effort to design and develop a new Kachemak Bay Research Reserve, which is what brought him to Homer. After

retiring from Fish and Game in 2003, he worked for NOAA as a Native liaison until 2009. He recently completed a master's degree and currently is a consultant working with tribes on natural resource issues.

Glenn Seaman 1435 Bay Avenue Homer, Alaska 99603 Phone: 907-299-1748 Email: glennseaman@gci.net

26

01/28/13



RE : New Gas Line System

Dear Council Members;

I will be out of town tonight and unable to speak at the council meeting, however, I would like to bring up a few thoughts for you to consider.

Currently I am selling and installing Ground Source Heat Pumps here in Homer. These GeoThermal systems use no fossil fuels of any type in their transfer of stored solar energy from the earth into the house. They are powered by electricity, which when coupled with the power from Bradley lake provide a 100% renewable energy heating source.

With the progressive position the council has taken on many subjects, it seems to be non-productive to force those who chose a money saving and carbon free form of heating, to pay for their neighbors gas line distribution system so it is cheaper for them. It looks to me like the money being saved is coming from the pockets of those not choosing to use gas or unable to afford the conversion to gas.

What I would like to ask you to do is come up with a way for those using GSHP's to not have to pay for their neighbor natural gas distribution line. Maybe a opt out now with a service charge to connect 20-30 yrs down the road, should the new owner choose to revert back to a gas heating system.

If the council, or any member, is interested in hearing or learning more about this energy efficient, carbon free proven heating system please feel free to give me a call.

Thank you for your consideration on this matter.

Sincerely

Randy Arndt AK GeoEnergy 907-399-1799 www.akgeoenergy.com

# 

· · ·

.

--

.

.

.

,



Digest # 4/2013 January 27, 2013

# Alaska: Selective hits, net gain, in federal cuts

It doesn't include possible cuts in military spending, but Alaska should see a net \$59 million increase in federal funding in FY 2013 despite other cuts totaling \$37 million scheduled to take effect on March 1 under "sequestration" provision of the Budget Control Act (BAC) passed by Congress last year, the House Finance Committee was told in a Jan. 22 briefing. Trinity Tomsic, of the research organization Federal Funds Information for States, said the BAC's arcane terms and Alaska's particular circumstances fully or largely protect most programs that are the largest sources of federal funding for the state from the worst sequestration impacts.

The FFIS is a subsidiary unit of the National Governors Association and National Conference of State Legislature jointly that was created to track federal budget and policy decisions and their impacts on states. FFIS does not track defense spending and Tomsic did not include the impacts of the military budget cut in her discussion. The sequester provision calls for \$984 billion in cuts from fiscal year 2013 to 2021 with half from defense spending and half from nondefense items. That translates to roughly \$109 billion per year, but the

A \$10 10 11 11 11 11 11 11 11 11 11 11 11 1
(1) 이 가지 않는 것 같은 것 같
[1996] - 그는 그는 그는 것 같은 것 같은 것 같은 것 같이 있는 것 같이 있는 것 같은 것 같
創作には「And And And And And And And And And And
있는 사람이 다니 그는 것은 것을 가지 않는 것 같은 것이 많은 것을 가지 않는 것 같은 소송 麻醉
総合だの 「空谷につき日」 かいかえ ゴマウト いていない よして 今回の数
移動 방법 그는 그는 것이 가지 않는 것이 있는 것이 가지 않는 것이 안 들었다.
的现在分词 计分子处理 化化化学 化分析性化 建铬酸盐 经正常接受管理
2014년 1월 1월 2014년 1월 2014년 1월 1914년 1월 18일 - 18일
[法令 동네] 지역 소문이 지하는 것이 가지 않는 것 같은 것이 많은 것이 없는 것이 없는 것이 않는 것이 않는 것이 않는 것이 없다.
STORE TRANSPORT
観察部院にている 食力 からやせい 見つけらせい 小学校長 つせきたえ 差距接続
해야 할 때 이 것 같은 것이 있는 것이 있는 것이 것이 가지? 말 수 있는 것 같은 것 같
「「「「「「」」」、「「」」、「」、「」、「」、「」、「」、「」、「」、「」、「
and the first of the second state

- Continued on page 8

### Lobby efforts intensify to get pieces of a smaller capital budget

Many legislators are sensing a quickened pace of communities and interest groups in getting their wishlists known for projects because of the certainty of a smaller FY 2014 capital budget. The current FY 2013 capital budget is about \$2.8 billion with roughly \$1 billion in legislation add-ons to the administration's requests last year for about \$1.8 billion. This year, for FY 2014, there is essentially the same funding request from the administration, of about \$1.8 billion, but only about \$500 million that would be available, for now, for legislative add-ons. This amount may shrink because of a larger-than-expected decline in oil production (see our lead story last week) and additions to the governor's budget that are still pending, such as for public employee bargaining unit agreements. It would be prudent to forecast the capital budget at \$300 million to \$500 million on top of the governor's \$1.8 billion, but a better picture of this will come in early April when the Department of Revenue does the updated revenue forecast for current FY 2013 and FY 2014.

> Want to subscribe ? Email: timbradner@pobox.alaska.net

# ... Rural/Energy ...

#### Rural sewer and water assistance program faces 30 percent cut in federal funds

The Division of Community & Regional Affairs' program that helps local government sanitation utility managers is facing a 30 percent cut in federal funding that will eliminate one position each in Kotzebue and Bethel from the Rural Business Advisor Program, the House Community & Regional Affairs Committee was told, Jan. 22. The Parnell Administration is asking lawmakers to continue what has been an annual \$194,600 state matching grant to the Rural Business Advisory Program to a direct General Fund appropriation but is not proposing to backfill any portion of the \$582,800 federal cut.

Commerce Commissioner Susan Bell, standing in for DCRA Dir. Scott Ruby, who was weathered out from Juneau, didn't mention the revenue loss during her PowerPoint presentation until Cochair Gabrielle LeDoux (R-Anch.) asked for confirmation of the hit. "If so, how do you do all your work with a 30 percent cut?" LeDoux asked. Bell acknowledged that it "would have a direct effect on staffing levels in our regional hubs." She said it would be discussed in detail in budget subcommittee hearings.

#### **Edgmon to lead House Bush Caucus**

After unusually long discussion the 12-member, bipartisan House Bush Caucus announced, Jan. 24, the selection of Dillingham Rep. Bryce Edgmon as its new chairman, replacing former Rep. Reggie Joule, who retired from the Legislature last year after four years as chairman. Bethel Rep. Bob Herron also sought the post. Both are Democrat members of the House majority. Commonly a cat-herding sort of job, the position became more desirable after Joule, the former caucus chairman, was included in the majority leadership discussions. *House Speaker Mike Chenault (R-Nikiski) endorsed continuation of that privilege this year and said the caucus chair brings a valuable perspective to discussions*. Other caucus members include Reps. Alan Austerman, Ben Nageak, Beth Kerttula, Cathy Munoz, David Guttenberg, Eric Feige, Jonathan Kreiss-Tomkins and Neal Foster.

#### AEA may seek tweaks for power promotion

The Alaska Energy Authority is exploring a regional and "cluster" approach for energy cost reduction planning, AEA's Executive Director Sara Fisher-Goad told the Senate Instate Energy Committee at a Jan. 24 briefing. Instead of attempting to provide a power source in every community AEA is looking for situations where a single power plant would supply regional villages, or clusters of major power users, with transmission lines as a more economic option. The AEA also created a fast-response team to quickly vet proposals for power projects coming before the Legislature this session. The team includes Fisher-Goad, economist Nick Szymoniak, project engineer Kirk Warren and former Alaska Senate President Gene Therriault, who since August has been AEA's energy policy coordinator. Therriault told the committee that some "tweaking" of current law may be necessary to help those efforts.

Changes to better provide for access to biomass as a fuel source and to allow for power line transit are the areas he mentioned. State law is largely focused on providing timber for dimensional lumber production rather than biomass harvest as a fuel source, and right-of-way for transit lines "may be a problem," Therriault said.

30

Chugach Electric CEO Brad Evans "...rather a black eye than a blackout!"

# Cook Inlet gas supply shoot-out in Juneau

The most interesting thing happening in the state capitol last week was the shoot-out between Southcentral utilities and the Parnell administration over differing views of declining Cook Inlet region natural gas supplies and the need to import linquified natural gas (LNG) or compressed natural gas. Everyone acknowleges the embarrassment for a resource-rich state to have to import emergy, but Chugach Electric's CEO Brad Evan put it this way: "I'll take the black eye. I'd rather have that than a blackout."

Here's the problem: In briefing to legislators Chugach Electric, Anchorage's city-owned Municipal Light & Power and Matanuska Electric Assoc. and Enstar Natural Gas said the annual gas supply will dip below annual gas needs starting in 2014 with supply deficits that will grow fast in the years following. While companies are drilling for new gas in the region there is little likelihood that enough new supply can be added in time to meet needs, the utilities said. The only way to assure adequate local supply for space heating and power generation is to import LNG or CNG until new gas in the region can be proved up, or a natural gas pipeline from the North Slope is built. The increments needed are 5.1 billion cubic feet of gas in 2014; 15 billion cu. ft. in 2015; 22.2 billion cu. ft. in 2016 and 29.2 billion cu. ft. in 2017. For reference, consider that Enstar's annual supply need is about 33 billion cu. ft. These numbers assume some additions of new gas, at 10 million cu. ft./day per year.

Arguing the other side of this, state Department of Natural Resources Commissioner Dan Sullivan and other DNR officials, in separate briefings, argued that the supply situation is not that dire, that there is more supply - Continued on page 4

#### Cruise ship discharge bill, HB 80/SB 29, steams toward passage

Gov Sean Parnell's bill to eliminate the requirement that cruise ships' wastewater discharges meet state water quality standards as they leave the giant vessels is moving quickly through the committee process and could reach the House floor by the end of this week. After the House Resources Committee's had its first hearing on its version, HB 80, on Friday, Cochair Dan Saddler (R-Eagle River) set a 24-hour deadline for submission of amendments before today's hearing and said "it's a possibility" that the bill could be advanced to the Rules Committee to be scheduled for a floor vote. Senate Resources Committee Chair Cathy Giessel (R-Anch.) also called for amendments byJan. 28 on SB 29, which is identical to the House draft.

Although both bills got zero fiscal notes from the Dept. of Environmental Conservation, SB 29 was also referred to the Senate Finance Committee. Most cruise ships, with the exception of the Princess line, currently meet state limits on wastewater discharges. The bill repeals the point-of-discharge requirement adopted into state law through a 2006 citizens initiative. It allows DEC to establish moving effluent mixing zones for ships not meeting the standards similar to those used by mines, seafood processing plants and municipal waste treatment plants. DEC Commissioner Larry Hartig, and some lawmakers, said it is unfair to hold the ships to a higher standard than those met by shore-based plants and municipalities.

The core of the debate revolves around vessel discharges of ammonia, in human waste, and zinc, nickel and especially copper, which can harm salmon in very small quantities. Hartig said the bill will not increase harmful water pollution or risks to salmon and other marine life but a member of the DEC advisory panel disagreed.

- Continued on page 8

. \*

# ... Status of Bills ...

### Introduced in the House

Commitee	
EDUC	Education
FIN	Finance
JUD	Judiciary
L&C	Labor and Commerce
	Military and Vet. Affairs
RLS	Rules
RES	Resources
H&SS	
	State Affairs
TRANS.	Transportation

#### Feds slash funds for Alaska Highway upgrading

This will affect trucking companies carrying goods to and from Alaska: Legislative committees in Juneau were told last week by state transportation officials that Congress has eliminated a \$30 million annual payment the U.S. has traditionally made to Canada to pay major maintenance and upgrades on the Alaska Highway and Haines cutoff. The Canadian federal government passes the money on to Yukon Territory, which actually does the work. Now there's no more money and Yukon officials are very concerned because they have no means of replacing it. The sections of highway on which the funds were spent include the road from Haines Junction, in Yukon, to Haines in Southeast Alaska, as well as the section of Alaska Highway from Haines Junction to the Alaska border. These are primarily used by Americans. Alaska Dept. of Transportation officials will be meeting with their Yukon Territory counterparts this week to discuss the matter

### Cook Inlet gas supply (Cont.)

#### - Continued from page 3

that will be available as producers make investments in compression and drilling. The region-wide supply of gas that could be made available relatively quickly is one-third greater than the utilities have estimated, DNR said. The agency's message was that the utilities should be careful of any import plan, using that as a last resort. Gov. Sean Parnell is concerned that an alternative supply of gas coming to the region from, most likely, British Columbia, could dampen explorer's enthusiasm for looking for new gas. A key concern of the administration is that the utilities will invest in substantial new capital assets to import LNG or CNG and that these will have to be paid for by consumers and will become become "stranded investments" if a large gas find is made, or when a gas pipeline form the slope is eventually built.

Why the differing opinions of gas reserves? There's actually no disagreement in the estimation techniques. The utilities say they have to rely on a very conservative method of estimating that counts only reserves known to be available and that can be produced by existing wells with little added investment. DNR agrees with this, but argues additional reserves are known to be around the wells ("behind the pipe" is the term) but that won't flow without some additional work. The utilities agree with this, too. The results of recent drilling around the Steelhead platform in the Inlet, show there is room for optimism. Companies make the investment to get that gas once sales contracts are in place; until there are firm buyers (contracts) the expenditures can't be justified, DNR argued.

The problem, and DNR and the utilities agree on this, is that there isn't enough investment now from the existing producers (explorers are a separate issue), and the reasons why are unclear. DNR Commissioner Sullivan and Deputy Commissioner Joe Balash said the extended U.S. Federal Trade Commission investigation of Hilcorp Energy's acquisition of Marathon Oil's producing Cook Inlet assets stopped new development work on Marathon's properties, which are mostly gas, and chilled the investment climate for all companies.

Page 4

- Continued on page 5

# ... Status of Bills ...

### Introduced in the Senate

-- SJR 3: Open ANWR to oil and gas exploration (By Micciche) ..... To C&RA, SA -- SJR 4: Congress allow military members to receive promised benefits (By Wielechowski) ... To C&RA, SA -- SJR 5: U.S. share OCS revenues with coastal states (By Wielechowski)......To RES, JUD -- SJR 6: Congress safeguard right to firearms (By Dyson)..... To JUD -- SB 30: Public employees' and teachers' retirement systems benefit tiers (By Egan).....To SA, FIN -- SB 31: Runway at Akhiok airport named Jim Andie and Robin Starrett (By Stevens) ...... To TRANS -- SB 32: Hydroelectric at Chikuminuk Lake, Wood-Tikchik State Park (By McGuire) ...... To C&RA, RES -- SB 33: Exempt large gas pipeline from certain state taxes (by Wielechowski) ...... To C&RA, RES, FIN -- SB 34: Office accounts, legislators' expenses (By -- SB 35: Mediation disputed workers' comp claims, collective bargaining (By Egan) ..... To L&C, FIN -- SB 36: Missing vulnerable adult prompt response and notification plans (By Wielechowski). To SA, JUD -- SB 37: Extend termination date of Statewide Suicide Prevention Council (By Fairclough) ....... To L&C, FIN -- SB 38: Extend termination date of State Medical Board (By Olson) ..... To L&C, FIN

#### **Senate Floor Actions**

-- SJR 4: Collaborate with governments of Yukon and Northwest Territories (By McGuire)..... PASSED 18--0

**LNG trucked to Fairbanks:** In a broad review of energy issues Jan. 25 Senate Resources Committee took its first look at the proposed AIDEA project to build a small liqueifed natural gas project on the North Slope and truck the LNG to Fairbanks. Gas delivered as LNG to Fairbanks via truck is expected to cost \$10.33 per thusand cubic feet (mcf) wholesale, and from \$13.63/mcf to \$17.29 delivered through a gas distribution system to homes and buildings.

### Cook Inlet gas supply (Cont.)

#### - Continued from page 4

The FTC inquiry was resolved in late 2012 and the final transfer to Hilcorp will occur in February. After that Hilcorp will start doing work on the Marathon properties, hopefully resulting in new gas soon. Anchorage Mayor Dan Sullivan also told legislators last week that Hilcorp managers met with him and said they will soon be contacting utilities to assess their needs.

There are also the explorers. A potential bright spot is the possibility that NordAq Energy, a small independent, will be able to get its new Shadura gas discovery on the Kenai Peninsula into production by 2015. This is not yet certain because NordAq must secure its permits from the U.S. Fish and Wildlife Service (the project is within the Kenai National Wildlife Refuge), and must still complete tests to make sure the gas reservoir can produce as expected.

Another explorer that could get gas into the system quickly, if it can prove up a discovery, is Buccaneer Energy, which is fininishing work on a jack-up rig in Homer. This spring Buccaneer hopes to test a gas deposit found at Cosmopolitan, also an oil discovery, near Anchor Point. This gas could be brought ashore and put into Enstar's pipeline to Anchor Point fairly soon, if it proves up.

Another company has found something in the Cook Inlet offshore, although the firm is tight-lipped about it, is Furie Operating Alaska, another independent. Furie drilled an exploration well in 2011 with a jack-up rig and drilled a second well in 2012. Furie won't say what it thinks it has but has filed for permits to build a small production platform, which says something about this. It will take several years to get any platform and the needed pipelines built, but this would add to regional supplies.

The utilities say all this may not be enough, or come soon enough. To assure supply they must proceed with an import plan. Bids from suppliers are in hand, and decisions will be made in February, utility managers told legislators. The Regulatory Commission of Alaska will have to give pre-approval for expenditures related to imports, but given the supply situation and lack of real certainty for the utilities the regulators may have to give the okay.

# ... Transportation/Regulatory ...

### Municipalities weigh in on DOTPF proposed state ferry design changes

Gov. Sean Parnell's decision to replace regionally developed plans for a new 350-foot Southeast ferry with two, smaller ships with limited capabilities was panned by the mayors of Haines, Skagway, Kake and Sitka, and residents of those communities but got strong support from the Juneau business community, at a Jan. 24 hearing. Critics, including former ferry system engineers and managers warned that smaller vessels in the existing fleet, including its newest fast ferries have proven to be highly uncomfortable for passengers and unable to meet the region's demand for reliable service when weather and sea conditions are extreme.

"The ferry your father inherited, the Chilkat, was nicknamed the 'Vomit Comet," Skagway Mayor Stan Selver reminded Sen. Dennis Egan (D-Juneau), with reference to Gov. Bill Egan. Transportation Commissioner Pat Kemp, who attended but did not testify at the joint House/Senate Transportation Committees session, explained earlier that the single vessel plan had grown to as much as \$40 million over its \$120 million construction budget and that its configuration would carry significantly higher operating expenses.

Other critics complained that the shift is intended to advance plans to complete the road-access project to Juneau with shuttle ferries running between Haines and Skagway and its proposed end point, 70 miles to the north. Juneau's tourism industry staunchly backed the governor and the road. "The plan was to lengthen roads and to shorten the ferry system because we can't afford to keep subsidizing the ferry system," said Cathie Roemmich, of the Juneau Chamber of Commerce. Frank McQueary, founder of the Anchorage Road Coalition, said the ferry system is oversubsidized and suggested the marine highway system should operate at funding similar to those of mainland roads. "The ferry is an ever-increasing, never-ending drain," McQueary said.

#### DEC seeks \$5 million for rural water and sewer innovation projects

The Dept. of Environmental Conservation is seeking a \$5 capital appropriation for a five-year project to research and develop "innovative sanitation technologies" and to initiate several "longevity-enhancement" projects for rural sewer and water systems. DEC Commissioner Larry Hartig mentioned the project at a Jan. 23 departmental briefing for the House Resources Committee. A \$1 million first phase, for the coming fiscal year, would solicit R&D proposals "for pioneering water and sewer technologies that may significantly reduce future costs to communities and the state," according DEC's support documents.

Hartig also noted the opening of the Arctic and related sea traffic as a significant challenge for his department. An increase in Asian-bound tankers carrying Canadian tar sand oil on the "great circle route" will present new spill risk. "These ships, losing power or losing steerage and grounding or going up on the rocks, that's not an unusual occurrence in this state, particularly this time of year," Hartig said, an indirect reference to the Dec. 31 grounding of the Shell offshore rig *Kulluk* near Kodiak as well as fishing boat groundings. As for the Arctic, DEC is exploring partnership options with Canadian and even Russian spill response authorities and industrial partners for cost-effective approaches to risk management, Hartig told the legislators.

Other highlights from DEC's presentation:

• DEC received final EPA approvals to take over federal wastewater discharge permitting in October. The state now administers the full program, under EPA oversight. - Continued on next page

• DEC's Division of Water's online systems are working well. The agency handled 1,563 on-line permit appli-

## ... Regulatory/Transportation ...

#### Legislature's overview of Dept. of Environmental Conservation (Cont.)

- Continued from previous page

. . .

• DEC's Division of Water's online permit systems are working well. The agency handled 1,563 on-line permit applications and reports in FY 2012 and now has a general permit for construction with automatic issuance after 7 days of the applicant's information being posted, unless there are questions.

• There is a long-term downward trend of oil spills on land, with 1,375 reported in FY 2012 compared with 1,882 in 2007. Spills in water remain more constant, at about 300 per year.

• The Division of Environmental Health reported that one-third of small rural landfills (188 total) now have permits, up from 22 percent, and that new streamlined rules will make it easier for small landfills to be brought into compliance. All of 11 industrial landfills have permits and are in compliance.

• Inadequate food inspections of restaurants (47 percent) is a concern. The number is below federally-recommended rates. The picture is better for seafood plants, with 85 percent being inspected.

• The Division of Air Quality said federal rules on lead in general aviation gasoline, a concern in Alaska, appear to be on the back-burner for now. *However, EPA is doing monitoring for lead in air around Merrill Field in Anchorage to gather data*.

• DEC reports some success with EPA in getting flexibility for rural Alaska power plants in pending new rules for engine emissions, and for small and large facility operators on compliance with a new 1-hour rule for Nitrogen Dioxide emission levels. This is currently a big challenge for Alaska oil and gas, construction and utilities.

#### Dept. of Transportation and Public Facilities briefs lawmakers on new federal funding

State Dept. of Transportation officials briefed House and Senate Transportation Committees in a joint meeting Jan. 22. Here's a summary: Federal transportation funds provided to the state will be generally stable, though down a bit, over the next two years, after which the federal surface transportation program must be again renewed by Congess. Federal funding for highways this year is down to \$485 million from \$520 million last year (similar reductions are felt in other states); mass transit funding for Alaska is \$45 million, but new money for ferries is still an unknown. There are extensive changes within the program, particularly in the way Surface Transportation Program funds for work on roads other than those designated as part of the National Highway System are allocated, mainly for local roads. There are new restrictions on transportation "enhancements" like recreation trails, and cuts and changes in funds previously used for roads in communities in and near national forests (now it's communities near "all federal lands," which would make the Denali Borough eligible. There are also changes to funds previously allocated for DOTPF's bridge program.

#### DOT officials also gave a quick update on roads-to-resources projects:

• \$10 million is being requested for FY 2014 to continue permitting work on the 100-mile road from the Dalton Highway to Umiat, where LincEnergy is developing a small oilfield. Construction could begin in 2015 on this \$200 million to \$300 million project.

• An \$8.5 million request is made for the Alaska Industrial Development and Export Authority, for work on the Ambler access road, again from the Dalton Highway and built to the Bornite and Ambler copper exploration districts. AIDEA would do this in a partnership with NovaCopper Resources and NANA Regional Corp., who are exploring, using the mid-1980s Red Dog Mine road and port project by AIDEA as a model.

# Municipal programs may take largest share of budget hits (Cont.) – Continued from top, page 1

FY 13 hit was reduced to \$85 billion. Tomsic said 76 percent of programs providing grants to Alaska are exempt from the sequestration but noted that those providing grants to local governments and projects will take the largest hits. Programs that are 100 percent subject to sequestration include those providing grants for community development, agriculture, employment training, general government, justice, and those relating to energy/environment/ natural resources. Programs that got partial exemption from sequestration include education (13 percent), income security and social services (74 percent), health (94 percent) and transportation (97 percent). Congress also adopted "special rules" that technically mean states will also get back some of the lost funds. The technicality, Tomsic explained, is how the Obama Administration Office of Management & Budget interprets the relevant provisions of the Balanced Budget & Emergency Control Act of 1985, when sequestration terms were first adopted.

# Bill on wastewater discharge rules for cruise ships likely to move - Continued from bottom, page 3

Michelle Ridgway, a marine ecologist based in Juneau, and one of three Alaskans on an 11-member advisory panel, told lawmakers that modeling and dye studies used to support mixing zones "were conducted under a number of very specific and narrow assumptions about vessels used 10-15 years ago" and that don't adequately address Alaskan conditions. Ridgway said water discharges from the ships would remain near the top of the water column where juvenile salmon live. Here's who supports and opposes the bill: Tourism industry representatives, the Alaska State Chamber of Commerce and the Resource Development Council endorsed the bill. The Southeast Alaska Conservation Coalition, Alaska Community Action on Toxics and several individual commercial fishermen spoke against it.

#### Committee hearings underway on governor's oil tax bill, SB 21

Hearings were underway in the Senate's special committee on TAPS flow last week on SB-21, the governor's bill to change the state oil and gas production tax. State Dept. of Revenue officials gave a briefing on the overall concept Jan.22. On Jan. 24 PFC Energy, a consulting firm retained by the department, presented a detailed picture of Alaska's competitive position in oil and gas.

Subscription - A 3037 South Circle Anchorage, Ak -99507 err Cost: \$475.00/year -	Ph: (907) 440-6068 - Fax: (9 ail: <i>timbradner@pob</i>	907) 345-5683 90x.alaska.n		plements	-	
Name	Tii	tle				
Company	Ph		_			
Address		_Fax				
City	State	Zip				
Email - for on	line edition			-		
Llaska Legislative Digest No	. 4/2013	Page 8				

#### Jo Johnson

From:	Katie Koester
Sent:	Thursday, January 24, 2013 2:38 PM
То:	Marguerite McIntyre
Cc:	Jo Johnson
Subject:	RE: Homer Natural Gas Special Assessment District

Hi Ms. McIntyre,

Thank you for taking the time to write and share your opinion.

I am forwarding your email to the City Clerk so she can make sure the City Council sees your comments

Best,

Katie Koester

From: Marguerite McIntyre [mailto:mcintyre3marguerite@gmail.com] Sent: Thursday, January 24, 2013 2:14 PM To: Katie Koester Subject: Homer Natural Gas Special Assessment District

TO: City of Homer

RE: Proposed natural gas special assessment district

I wish to oppose the proposed natural gas line project. I am not the legal property owner of my lot, but I live here permanently and will eventually inherit it. I also paid about half the cost of the lot and house I built on it. It formally belongs to my sister, who initiated its purchase. It is in her name because purchase and construction were negotiated by her son-in-law, who is a real estate lawyer. She lives in Berkeley, pays property taxes on the property, and has submitted her objection to you regarding the gas line. When the gas proposal came up, I discussed with her the feasibility of transferring the title to me; however, this did not seem feasible at the moment.

The details of our arrangement are that I will inherit the property from her at her death (she will be 93 years old in February and is disabled from a stroke), and subsequently I will bequeath it to my son when I die. Meanwhile, I will compensate her for the remainder of the purchase price of the property as I can -- she is fairly well to do and I live on Social Security, therefore her desire to help me out.

Considering the foregoing, I hope you will also consider my objections to the gas line.

1. I do not believe in fracking. I think this is a retrograde policy, extremely dangerous to the environment and to the health of residents, at very least of the area surrounding the project. In an era when we should be pursuing "green" energy, we should be pursuing this end, although it may take a while longer to completely realize this goal. Fracking is not going to stop with "local" extraction in Alaska. It is well known that this region will exhaust its natural gas in a couple of years or so. Then we will import it, and who knows how expensive it will be then? Can we trust Enstar to be generous in their policies, especially since they will own the line? Can we trust them to properly maintain the line? It is my and many others' experience (i.e., with Exxon Valdez, BP, etc.) that oil companies have not lived up to their commitments to the safety of citizens and the environment. What leverage do we have if we pay for the line and they own it? This is a major consideration. 2. Senior concerns: This situation is beyond belief to what I believe must be a large portion of the local residents. For example: I am 78 years old. I am not retired by choice but, as a medical transcriptionist, I lost my job of many years because of advancing technology: the doctors in my clinic began entering their own chart notes into patient charts. Further innovations are going to overtake the transcriptionist's world. It is difficult for someone in their 70's to start over from scratch. However, while working I set myself up with an acceptable lifestyle.

I installed an oil furnace in my new house, propane range, and the usual electric utilities. These were designed to last basically the rest of my life; they are relatively new. Now, except for a small retirement fund (which lost \$20,000 in 2008 and hasn't recovered since), I live on my Social Security payment. I live frugally, but quite well. However, even if I wanted the gas line I could not pay for it. As a senior citizen, even though I don't want natural gas to my home, I will be required to pay for the trunk line, which I really can't afford. I am not eligible for a loan such as you mention (if you don't participate in loans, you don't receive one -- and I don't want one). As I said, I did well planning for my future, but the trunk line will break my piggy bank. I am living within my means, as many people harp on the government about, so why am I being penalized??

In summary, I think all this rush is Enstar's big rush? Why do they have all equipment in place to begin before the project is confirmed? I agree with Mayor Wythe, this thing should not be rammed down the throats of those who don't want it. Thank you, Mayor Wythe. I understand why many people eagerly anticipate a gas line. However, I think those who are not on a limited income and don't worry about gas prices rising in the near future, and don't see the value in investing in "green" energy should pay the bill themselves. Personally, now that solar panels are becoming more affordable, I have plans for installing them on my house as soon as I can pay for them, maybe even on my greenhouse, whenever I have a few sheckels in my piggy bank, but that won't be for a while. Age is not making me richer.

Thank you very much for requesting my opinion.

Marguerite McIntyre mcintyre3marguerite@gmail.com

488 Rangeview Avenue Homer, AK 99603 2335-6599

JAN 25 2013 AM11:45

TO SPECIAL ASSESSMENT DISTRICT

#### SPECIAL ASSESSMENT DISTRICT: HOMER NATURAL GAS SPECIAL ASSESSMENT DISTRICT.

I/we affirm that I/we am/are the owner(s) of the following lots in the Special Assessment District (give legal description):

	Parcel ID	Legal Description
$\checkmark$	17307118	T 6S R 13W SEC 7 SEWARD MERIDIAN HM 2005033 CRESTVIEW ESTATES SUB
V	17928013	T 6S R 13W SEC 15 SEWARD MERIDIAN HM 0700591 - RS TIETJEN SUB TRACT
•		
		· · · · ·

I/We object to the HOMER NATURAL GAS SPECIAL ASSESSMENT DISTRICT.

60 Reasons/Comments:

PROPERTY OWNER'S PRINTED NAME, SIGNATURE and DATE:

(signature) (date) (date) (signature)

(signature)

(date)

(signature)

(date)

NOTE: Please make sure that all the property owners of record print, sign and date this document. IF YOU HAVE MORE THAN ONE LOT PLEASE NOTE THIS ON THIS FORM WHEN YOU RETURN IT. OBJECTIONS WILL APPLY ONLY TO THOSE LOTS NAMED ON THIS FORM.

TO FILE AN OBJECTION COMPLETE THIS FORM AND RETURN IT TO THE OFFICE OF THE CITY CLERK BY THE DEADLINE, JANUARY 25, 2013, 5:00 P.M.

> City of Homer Office of the City Clerk 491 E. Pioneer Avenue Homer, Alaska, 99603 Ord, 13-02 - E



. :

номек, Ак 99603 Ро вох 1772

**L JAHOIM ONAA** 

۲.

			CITY OF HOMER		
		PRO	OPERTY OWNER'S		1
		STATEME	NT OF OBJECTIO	DN 👘	· · ·
		TO SPECIA	L ASSESSMENT DISTRIC	JAN 2 4 20	<b>118</b>
SPECIAL AS	SESSMENT DIST	RICT: HOMER	NATURAL GAS SPECIA		
/wo affirm	that I/wa am/ar	e the owner(c)	) of the following lots in	the Special Accessment	- Die
give legal d			of the following fors in	rue abeciai Azzessment	
Parcel ID			Legal Description		
	6S R 14W SE THE STERLING		MERIDIAN HM E1/2	NW1/4 SW1/4 NW1/	'4 N
[					
			·		
1					
 K_ I/We a	bject to the HC	OMER NATUR	AL GAS SPECIAL ASSES	SMENT DISTRICT.	
easons/Com	#		AL GAS SPECIAL ASSES	SSMENT DISTRICT.	
1	#		AL GAS SPECIAL ASSES	SSMENT DISTRICT.	
1	#		AL GAS SPECIAL ASSES	SSMENT DISTRICT.	
/ easons/Com ROPERTY O\	wner's Printer	5 # # NAME, SIGNA	ATURE and DATE:	SSMENT DISTRICT.	
/ easons/Com ROPERTY O\	wner's Printer	5 # # NAME, SIGNA	ATURE and DATE:		
/ easons/Com ROPERTY O\	wner's Printer	5 # # NAME, SIGNA		SSMENT DISTRICT.	
/ easons/Com ROPERTY O\	wner's Printer	5 # # NAME, SIGNA	ATURE and DATE:	1-22-20	
/ easons/Com ROPERTY O\	wner's Printer	5 # # NAME, SIGNA	ATURE and DATE:	<u>/- 22 - 20</u> (date)	
/ easons/Com ROPERTY O\	wner's Printer	5 # # NAME, SIGNA	ATURE and DATE:	<u>/- 22 - 20</u> (date)	
/ easons/Com ROPERTY O\	wner's Printer	5 # # NAME, SIGNA	ATURE and DATE: Co. LLC A (signature) (signature)	/- 22 - 20 (date) (date)	2/3

TO FILE AN OBJECTION COMPLETE THIS FORM AND RETURN IT TO THE OFFICE OF THE CITY CLERK BY THE DEADLINE, JANUARY 25, 2013, 5:00 P.M.

> City of Homer Office of the City Clerk 491 E. Pioneer Avenue Homer, Alaska 99603 Ord. 13-02 - E

(907) 235- 3143

JAN 2 4 2013

SPRINGFIELD, IL 62705 PO BOX 5518

NEGRO NEST HOLDING COMPANY LLC





TO SPECIAL ASSESSMENT DISTRICT

#### SPECIAL ASSESSMENT DISTRICT: HOMER NATURAL GAS SPECIAL ASSESSMENT DISTRICT.

I/we affirm that I/we am/are the owner(s) of the following lots in the Special Assessment District (give legal description):

Parcel ID Legal Description 17348008 T 6S R 14W SEC 13 SEWARD MERIDIAN HM 0750011 WEST HILL SUB LOT 5 BLK 1 I/We object to the HOMER NATURAL GAS SPECIAL ASSESSMENT DISTRICT. Reasons/Comments: \_ PROPERTY OWNER'S PRINTED NAME, SIGNATURE and DATE (signature) (date) (signature) (signature) (date) (signature) (date) Please make sure that all the property owners of record print, sign and date this NOTE:

NOTE: Please make sure that all the property owners of record print, sign and date this document. IF YOU HAVE MORE THAN ONE LOT PLEASE NOTE THIS ON THIS FORM WHEN YOU RETURN IT. OBJECTIONS WILL APPLY ONLY TO THOSE LOTS NAMED ON THIS FORM.

TO FILE AN OBJECTION COMPLETE THIS FORM AND RETURN IT TO THE OFFICE OF THE CITY CLERK BY THE DEADLINE, JANUARY 25, 2013, 5:00 P.M.

> City of Homer Office of the City Clerk 491 E. Pioneer Avenue Homer, Alaska 99603



HOWER, AK 99603 PO BOX 1115

. . . .

MOSS CHRISTOPHER V & PATRICIA L

.

44

.

JAN 25 2013 AM11:45

TO SPECIAL ASSESSMENT DISTRICT

#### SPECIAL ASSESSMENT DISTRICT: HOMER NATURAL GAS SPECIAL ASSESSMENT DISTRICT.

I/we affirm that I/we am/are the owner(s) of the following lots in the Special Assessment District (give legal description):

Parcel ID 17348024 T 6S R 14W SEC 13 SEWARD MERIDIAN HM 2007034 WEST HILL SUB PARIZEK REPLAT LOT 5-A3 BLOCK 2

I/We object to the HOMER NATURAL GAS SPECIAL ASSESSMENT DISTRICT.

nnnð Reasons/Comments: りとく ONCE 51 76 Y OWNER'S PRINTED NAME, SIGNATURE and DATE: (signature) (date) (signature) (date) (signature) (date) (signature) (date)

NOTE: Please make sure that all the property owners of record print, sign and date this document. IF YOU HAVE MORE THAN ONE LOT PLEASE NOTE THIS ON THIS FORM WHEN YOU RETURN IT. OBJECTIONS WILL APPLY ONLY TO THOSE LOTS NAMED ON THIS FORM.

TO FILE AN OBJECTION COMPLETE THIS FORM AND RETURN IT TO THE OFFICE OF THE CITY CLERK BY THE DEADLINE, JANUARY 25, 2013, 5:00 P.M.

> City of Homer Office of the City Clerk 491 E. Pioneer Avenue Homer, Alaska 99603 Ord 13-02 - F

\*

2

номер, АК 99603 Ро вох 1772

АЯИО МІКЕ



JAN 25 2013 AM11:2

TO SPECIAL ASSESSMENT DISTRICT

#### SPECIAL ASSESSMENT DISTRICT: HOMER NATURAL GAS SPECIAL ASSESSMENT DISTRICT.

I/we affirm that I/we am/are the owner(s) of the following lots in the Special Assessment District (give legal description):

7365001	T 6S R 14W SEC ESTATES SUB UN		ERIDIAN HM	0780128	EMERALD	HIGHL
×1/We	object to the HOI	IER NATURAL GA		SSESSMENT	DISTRICT	
asons/Co	mments:					
		•				
	WNER'S PRINTED	NAME, SIGNATUR	Farm DATE:			
Jupist	obliger M	049	Calle	2 -	1/25/	70(3
	- With I me		(signature)		(date)	, <u>, , , , , , , , , , , , , , , , , , </u>
OFFIC	A MOSS	lose_	(signature)		1/ <u>25</u> / (date)	201
					(2000)	
			(signature)		(date)	· • • • • • • •
			(signature)		(date)	

TO FILE AN OBJECTION COMPLETE THIS FORM AND RETURN IT TO THE OFFICE OF THE CITY CLERK BY THE DEADLINE, JANUARY 25, 2013, 5:00 P.M.

> City of Homer Office of the City Clerk 491 E. Pioneer Avenue Homer, Alaska 99603

Ord.13-02 - E



.

-

MOSS CHRISTOPHER & PATRICIA

HOMER, AK 99603 PO BOX 1115 ...•

.

.

AMENDED LOT 6

I/We object to the HOMER NATURAL GAS SPECIAL ASSESSMENT DISTRICT.

REASONS/COMMENTS: <u>PROPERTY TAX ASSESMENT TO HIGH</u>. TO EXPENSIVE TO CONVERT EQUIPMENT OVER TO CAS. JOBS ARE TEMPORARY MAINLY DURBNG CONSTRUCTION PHASE, ONS WILL NOT BE CHEAP ONLE ALL. TS ONLINE AND CONSTLUCTION PROLESS 15 COMPLETED AND DEMAND GOES UP. UN RELEABLE GAS AS ALPEADY SEEN EN ANCHORAGE - KENAL-SOLDOTNA PROPERTY TAX ASSESMENT TS A BORDEN ADDED TO ALREADY HIGH

7369012 T 6S R 14W SEC 13 SEWARD MERIDIAN HM

ARUA SHIELDS (date) (signature) (date) (signature) (date) (signature) (date)

NOTE: Please make sure that all the property owners of record print, sign and date this document. IF YOU HAVE MORE THAN ONE LOT PLEASE NOTE THIS ON THIS FORM WHEN YOU RETURN IT. OBJECTIONS WILL APPLY ONLY TO THOSE LOTS NAMED ON THIS FORM.

TO FILE AN OBJECTION COMPLETE THIS FORM AND RETURN IT TO THE OFFICE OF THE CITY CLERK BY THE DEADLINE, JANUARY 25, 2013, 5:00 P.M.

> City of Homer Office of the City Clerk 491 E. Pioneer Avenue Homer, Alaska 99603

Ord.	1;	3-(	)2	-	Ε

, · . · ť

- .×

4. -{ ,

EAGLE VIEW SUB

0840004

CITY OF HOMER **PROPERTY OWNER'S** 

SPECIAL ASSESSMENT DISTRICT: HOMER NATURAL GAS SPECIAL ASSESSMENT DISTRICTI DISTRICTI

. <sup>FL</sup> Ë

(give legal description):

STATEMENT OF OBJECTION TO SPECIAL ASSESSMENT DISTRICT

I/we affirm that I/we am/are the owner(s) of the following lots in the Special Assessment District

ESPECIES SUPPORT CLEAR TO THE ATENDENT TO THEM. IN SUPPORT OF THE ATENT ATENT

.

STEE TDS-SHEILA

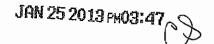


· · ·

۰ .

.

· · · · · · · ·



TO SPECIAL ASSESSMENT DISTRICT

#### SPECIAL ASSESSMENT DISTRICT: HOMER NATURAL GAS SPECIAL ASSESSMENT DISTRICT.

I/we affirm that I/we am/are the owner(s) of the following lots in the Special Assessment District (give legal description):

Parcel ID Legal Description 17369042 T 6S R 14W SEC 13 SEWARD MERIDIAN НМ 0840004 EAGLE VIEW SUB AMENDED LOT 36 17369043 T 6S R 14W SEC 13 SEWARD MERIDIAN HM 0840004 EAGLE VIEW SUB AMENDED LOT 37 I/We object to the HOMER NATURAL GAS SPECIAL ASSESSMENT DISTRICT. Reasons/Comments: WHEN FRACKING IS OUTLAWED AS 15 SHOULD BE, THE VRICE OF GAS WILL SODE. THE COST OF THIS WILL NEVER BERECOVERED IN BUR LIFETIME. NING-BE SLINES WIL ESTREY KOADS INTUTILITY, ALEMENTS, WHO A KHAM, RIGGEDIN FAVOR OF CETS 15 THE FACE OF DEMOCRACY (signature) LYWNEH. 1

(signature) (date) (signature) (date)

(signature

date

NOTE: Please make sure that all the property owners of record print, sign and date this document. IF YOU HAVE MORE THAN ONE LOT PLEASE NOTE THIS ON THIS FORM WHEN YOU RETURN IT. OBJECTIONS WILL APPLY ONLY TO THOSE LOTS NAMED ON THIS FORM.

TO FILE AN OBJECTION COMPLETE THIS FORM AND RETURN IT TO THE OFFICE OF THE CITY CLERK BY THE DEADLINE, JANUARY 25, 2013, 5:00 P.M.

> City of Homer Office of the City Clerk 491 E. Pioneer Avenue Homer, Alaska 99603 Ord. 13-02 - E



2

١

`,...\*

--

HOMER, AK 99603 PO BOX 3073

SANDERS DICK H & ROFF LYNNE



ĉ

## JAN 24 2013 AM10:47

TO SPECIAL ASSESSMENT DISTRICT

CITY OF HOMER

PROPERTY OWNER'S

#### SPECIAL ASSESSMENT DISTRICT: HOMER NATURAL GAS SPECIAL ASSESSMENT DISTRICT.

I/we affirm that I/we am/are the owner(s) of the following lots in the Special Assessment District (give legal description):

Parcel ID Legal Description 17369045 T 6S R 14W SEC 13 SEWARD MERIDIAN HM 0840004 EAGLE VIEW SUB AMENDED LOT 39

I/We object to the HOMER NATURAL GAS SPECIAL ASSESSMENT DISTRICT.

Reasons/Comments: <u>See</u> attached

PROPERTY OWNER'S PRINTED NAME, SIGNATURE and DATE:

Kathy M. Hill	Kathy M. Hill	23. January 2013
	(signature)	(date)
	(signature)	(date)
	(signature)	(date)
	(signature)	(date)

Please make sure that all the property owners of record print, sign and date this NOTE: document. IF YOU HAVE MORE THAN ONE LOT PLEASE NOTE THIS ON THIS FORM WHEN YOU RETURN IT. OBJECTIONS WILL APPLY ONLY TO THOSE LOTS NAMED ON THIS FORM.

TO FILE AN OBJECTION COMPLETE THIS FORM AND RETURN IT TO THE OFFICE OF THE CITY CLERK BY THE DEADLINE, JANUARY 25, 2013, 5:00 P.M.

> City of Homer Office of the City Clerk 491 E. Pioneer Avenue Homer, Alaska 99603 Ord.13-02 - E



ΗΙΓΓΓ ΚΥΣΗΛ Μ

\$

HOMER, AK 99603 PO BOX 1988

## KATHY HILL

P.O. Box 1988 • Homer, AK 99603

kathhill@alaska.net

(907) 235-5352

Dear Homer City Council:

I am objecting to the present proposal for a natural gas line based on the following:

- I feel that the city coffers are going to be tapped into as a result of the many defaults of payments. It is not judicial and even ethical to use our city's general fund for the advancement of a private company.
- 2. I do not feel that it is right to force a debt on a property owner.
- 3. I question the long-term availability of natural gas and its possible unknown rate hike due to supply and demand.
- 4. Our need to focus on alternative energies.
- 5. At the present time, the city does not need to be in the utility business. Sewer and water has brought enough head-aches.

I might add that when I built in 1995 I had in mind natural gas coming to my subdivision. I have 4 units that currently use propane. I am just so uneasy about all of the unknowns that are out there backed by such a hefty price tag.

Sincerely,

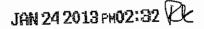
Kathy M. Hill

Kathy M. Hill

Ord.13-02 - E

.

56



TO SPECIAL ASSESSMENT DISTRICT

#### SPECIAL ASSESSMENT DISTRICT: HOMER NATURAL GAS SPECIAL ASSESSMENT DISTRICT.

I/we affirm that I/we am/are the owner(s) of the following lots in the Special Assessment District (give legal description):

Parcel ID			Legal Descrip	tion		
17372011	T 6S R 14W	SEC 14 SEWARD	MERIDIAN HM	0820009	RAVEN RIDGE	SUB LOT 7
			( <u>}</u> ;,		·	
	object to the	e HOMER NAȚUR	AL GAS SPECTAL	ASSESSM	ENT DISTRICT	
					1. 1	
		I do not be			the be	)+
intere	statd	the citize	ns (honeow	ners)	ch Houses.	-
	Ū.	_			<b>U</b>	
					•••	
	•					
				$\frown$		
PROPERTY (	OWNER'S PRIN	NTED NAME, SYGN				
Marter	ve Flym		Juline lot		1 23/13	
			(signature)		(date)	
Dar	en Hil				1-23-201	9
			( <del>si</del> gnature)		<u>/~23-204</u> (date)	
			(signature)		(date)	
			(signature)		(date)	
			.1			

NOTE: Please make sure that all the property owners of record print, sign and date this document. IF YOU HAVE MORE THAN ONE LOT PLEASE NOTE THIS ON THIS FORM WHEN YOU RETURN IT. OBJECTIONS WILL APPLY ONLY TO THOSE LOTS NAMED ON THIS FORM,

TO FILE AN OBJECTION COMPLETE THIS FORM AND RETURN IT TO THE OFFICE OF THE CITY CLERK BY THE DEADLINE, JANUARY 25, 2013, 5:00 P.M.

> City of Homer Office of the City Clerk 491 E. Pioneer Avenue Homer, Alaska 99603 Ord. 13-02 - E



.

**-** ·

*....* 

4

••• •

;

. .

TULATELO TRAMESBER LAIDARE CAL AND AND A

.

117. Or-

٠:

. .

HOMER, AK 99603

2281 SPRUCEWOOD DR

FLYUM CHARLENE LOIS

TO SPECIAL ASSESSMENT DISTRICT

#### SPECIAL ASSESSMENT DISTRICT: HOMER NATURAL GAS SPECIAL ASSESSMENT DISTRICT.

I/we affirm that I/we am/are the owner(s) of the following lots in the Special Assessment District (give legal description):

Parcel ID	Legal Description
17402402	T 6S R 13W SEC 9 SEWARD MERIDIAN HM 0002273 SKYLINE VIEW SUB LOT 4 THAT PORTION THEREOF LYING SOUTH OF DIAMOND RIDGE ROAD
	JAN 24 2013 AM11:37
	object to the HOMER NATURAL GAS SPECIAL ASSESSMENT DISTRICT.
leasons/Co /	omments: <u>Rising cost of gas</u> , <u>Shortage of gas</u> , of <u>converting to gas</u> , <u>In</u> total, you would
<u>cost</u>	
have	to own your home for 20 years to realize
Saring 1	
	OWNER'S PRINTED NAME, SIGNATURE and DATE:
Pete	Avno pot (m. 12-5-12
$m_{1}$	(signature) (date)
110115	ssaltrno (signature) (date)
	(signature) (date)
	(signature) (date)

NOTE: Please make sure that all the property owners of record print, sign and date this document. IF YOU HAVE MORE THAN ONE LOT PLEASE NOTE THIS ON THIS FORM WHEN YOU RETURN IT. OBJECTIONS WILL APPLY ONLY TO THOSE LOTS NAMED ON THIS FORM.

TO FILE AN OBJECTION COMPLETE THIS FORM AND RETURN IT TO THE OFFICE OF THE CITY CLERK BY THE DEADLINE, JANUARY 25, 2013, 5:00 P.M.

> City of Homer Office of the City Clerk 491 E. Pioneer Avenue Homer, Alaska 99603 Ord. 13-02 - E

DEC 07 2012 AM11:00



ري د

HOMER, AK 99603 PO BOX 1614

ARNO PETER J & MELISSA

TO SPECIAL ASSESSMENT DISTRICT

#### SPECIAL ASSESSMENT DISTRICT: HOMER NATURAL GAS SPECIAL ASSESSMENT DISTRICT.

I/we affirm that I/we am/are the owner(s) of the following lots in the Special Assessment District (give legal description):

Parcel ID 17402404 T 6S R 13W SEC 9 SEWARD MERIDIAN HM 0002273 SKYLINE VIEW SUB LOT 5 LYING S OF DIAMOND RIDGE RD

💢 I/We object to the HOMER NATURAL GAS SPECIAL ASSESSMENT DISTRICT.
X I/We object to the HOMER NATURAL GAS SPECIAL ASSESSMENT DISTRICT. Reasons/Comments: Where's the gas supposed to come from?
According to ENSTAR forecasted demand far exceeds
the supply and it only gets worse by 2018 - See
According to ENSTAR forecusted demand far exceeds the supply and it only gets worse by 2018-See attached ENSTAR graph (January 2013)
PROPERTY OWNER'S PRINTED NAME, SIGNATURE and DATE:
David F. Beeker David F Becker 1/23/2013
(date)
Lilen I. Bloken Eileen L. Becker 1/23/2013
(signature) (date)

(signature) (date)

NOTE: Please make sure that all the property owners of record print, sign and date this document. IF YOU HAVE MORE THAN ONE LOT PLEASE NOTE THIS ON THIS FORM WHEN YOU RETURN IT. OBJECTIONS WILL APPLY ONLY TO THOSE LOTS NAMED ON THIS FORM.

TO FILE AN OBJECTION COMPLETE THIS FORM AND RETURN IT TO THE OFFICE OF THE CITY CLERK BY THE DEADLINE, JANUARY 25, 2013, 5:00 P.M.

> City of Homer Office of the City Clerk 491 E. Pioneer Avenue Homer, Alaska 99603 Ord. 13-02 - E

#### HOWER, AK 99603 PO BOX 109

### BECKER DAVID F & EILEAN L



:



Anchorage • (907) 277-5551 Kenal Peninsula • (907) 262-9334 - P.O. Box 190288, Anchorage, Alaska 99519-0288 Mat-Su • (907) 376-7979 Toll-Free ( 877) 907-9767 www.enstarnaturalgas.com Statement of Statement State

JANUARY 2013

# System strained by coldest year since 1982.

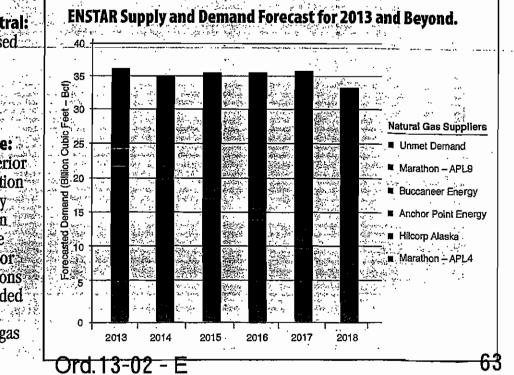
Due to the continued decline in Cook Inlet production, ENSTAR and other Southcentral electric utilities are forced to look for other energy sources to meet our customers' needs. As 2013 begins, several options have been evaluated for affordability, timeliness, and reliability, including:

Infield Drilling in Cook Inlet: This is the preferable option; however, recent results do not indicate this option will meet all of Southcentral utilities' demands beyond the winter of 2014/2015. ENSTAR has continued diligent efforts to negotiate with local producers to put new gas supplies under contract.

**On/Off-Shore Exploration:** New on-shore or off-shore exploration in Cook Inlet may be capable of meeting demand during the projected 2014/2015 gas shortfall if either or both show positive results and can be brought into production timely. However, it is likely that any new production will take 3-5 years to reach the market. **CNG/LNG imports:** Significant natural gas discoveries and production from other regions around the world have opened the possibility of importing CNG and/or LNG into Southcentral Alaska. This option has the potential to deliver gas to the Cook Inlet market at reasonable prices and may possibly meet the projected gas shortfall in 2014/2015.

For years, Southcentral Alaskans benefited from a seemingly unending, native supply of affordable natural gas. ENSTAR is working hard to find an affordable solution for the projected gas supply shortfall. It is increasingly important for all of ENSTAR customers and Southcentral residents to be aware of the energy challenges that reduced production in Cook Inlet will present in their lives.

For more information on gas supply, please visit www.enstarnaturalgas.com or visit us on Facebook.



North Slope Pipeline to Southcentral: One of the most studied and discussed solutions to Alaska's energy requirements; an in-state pipeline project will not be operational until 2020 at the earliest.

**Trucking LNG from the North Slope:** This option has been studied by Interior businesses as the most feasible solution for lowering the region's high energy costs. However, this project is still in early development, and not all of the project details have been discussed or decided. Included in these discussions is whether the project can be expanded to include deliveries to Southcentral Alaska by the projected 2014/2015 gas shortfall.

• ь

. .

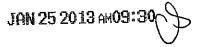
.

.

. , .

.

.



TO SPECIAL ASSESSMENT DISTRICT

#### SPECIAL ASSESSMENT DISTRICT: HOMER NATURAL GAS SPECIAL ASSESSMENT DISTRICT.

I/we affirm that I/we am/are the owner(s) of the following lots in the Special Assessment District (give legal description):

Parcel ID Legal Description

17403028 T 6S R 13W SEC 9 SEWARD MERIDIAN HM 0940059 LLOYD RACE ADDN RESUB OF LOT 3 LOT 3B

**I/We object to the HOMER NATURAL GAS SPECIAL ASSESSMENT DISTRICT.** 

Reasons/Comments: Displansed in/ the atizens' connois burden relative to NStar's (who will and the network); Unconvinced nations represents sustainably long-tom savings; Uncortain how aty of Homer can pay its share (ie, the bond); (newsed that I must pay \$3200 for a service I don't intend to use.

PROPERTY OWNER'S PRINTED NAME, SIGNATURE and DATE:

CZ CZ		1/23/2013	
An Dal	(signature)	(date)	
Muy Surdnern:	(signature)	(date)	
	(signature)	(date)	
	(signature)	(date)	

NOTE: Please make sure that all the property owners of record print, sign and date this document. IF YOU HAVE MORE THAN ONE LOT PLEASE NOTE THIS ON THIS FORM WHEN YOU RETURN IT. OBJECTIONS WILL APPLY ONLY TO THOSE LOTS NAMED ON THIS FORM.

TO FILE AN OBJECTION COMPLETE THIS FORM AND RETURN IT TO THE OFFICE OF THE CITY CLERK BY THE DEADLINE, JANUARY 25, 2013, 5:00 P.M.

> City of Homer Office of the City Clerk 491 E. Pioneer Avenue Homer, Alaska 99603 Ord. 13-02 - E



HOMER, AK 99603 1580 MISSION RD

. .

X

1.

:

.

.

ł

. 🗳

SUNDHEIM CHARLES ERIC

66

.

#### CITY OF HOMER PROPERTY OWNER'S

STATEMENT OF OBJECTION

TO SPECIAL ASSESSMENT DISTRICT

#### SPECIAL ASSESSMENT DISTRICT: HOMER NATURAL GAS SPECIAL ASSESSMENT DISTRICT.

I/we affirm that I/we am/are the owner(s) of the following lots in the Special Assessment District (give legal description):

Parcel ID Legal Description 17405027 T 6S R 13W SEC 9 SEWARD MERIDIAN ΗМ 0840037 SKYLINE VIEW SUB **TULIN ADDN NO 2 LOT 3-B** I/We object to the HOMER NATURAL GAS SPECIAL ASSESSMENT DISTRICT. City of Homer an the owner Reasons/Comments: Enstar natural gas company ines Natura private business be left up roces Taxpayer -PROPERTY OWNER'S PRINTED NAME, SIGNATURE and DATE: (signature) (signature) (signature) (date) (signature) (date)

NOTE: Please make sure that all the property owners of record print, sign and date this document. IF YOU HAVE MORE THAN ONE LOT PLEASE NOTE THIS ON THIS FORM WHEN YOU RETURN IT. OBJECTIONS WILL APPLY ONLY TO THOSE LOTS NAMED ON THIS FORM.

TO FILE AN OBJECTION COMPLETE THIS FORM AND RETURN IT TO THE OFFICE OF THE CITY CLERK BY THE DEADLINE, JANUARY 25, 2013, 5:00 P.M.

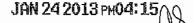
> City of Homer Office of the City Clerk 491 E. Pioneer Avenue Homer, Alaska 99603 Ord. 13-02 - E

JAN 25 2013 PM12:36



:

9 DIVAD YJAJHS



TO SPECIAL ASSESSMENT DISTRICT

#### SPECIAL ASSESSMENT DISTRICT: HOMER NATURAL GAS SPECIAL ASSESSMENT DISTRICT.

I/we affirm that I/we am/are the owner(s) of the following lots in the Special Assessment District (give legal description):

Parcel ID Legal Description

17411201 T 6S R 13W SEC 10 SEWARD MERIDIAN HM 0000587 SCENIC VIEW SUB LOT

12 Jobject for parcel # 17411201 only

X I/We object to the HOMER NATURAL GAS SPECIAL ASSESSMENT DISTRICT.

Reasons/Comments: PROPERTY OWNER'S PRINTED NAME, SIGNATURE and DATE: a d RAV E KRANICH SR 1 - 24 - R

(signature)	(date)	,
 (signature)	(date)	
 (signature)	(date)	
 (signature)	(date)	

NOTE: Please make sure that all the property owners of record print, sign and date this document. IF YOU HAVE MORE THAN ONE LOT PLEASE NOTE THIS ON THIS FORM WHEN YOU RETURN IT. OBJECTIONS WILL APPLY ONLY TO THOSE LOTS NAMED ON THIS FORM.

TO FILE AN OBJECTION COMPLETE THIS FORM AND RETURN IT TO THE OFFICE OF THE CITY CLERK BY THE DEADLINE, JANUARY 25, 2013, 5:00 P.M.

> City of Homer Office of the City Clerk 491 E. Pioneer Avenue Homer, Alaska 99603 Ord. 13-02 - E



KKANICH KAY ELDEN Sr

•

номек, AK 99603 Ро вох 715

5

·~

• `

~

. .

.

.

.

۰.

.

•

.

.

.

70

# CITY OF HOMER PROPERTY OWNER'S

# STATEMENT OF OBJECTION

TO SPECIAL ASSESSMENT DISTRICT

# SPECIAL ASSESSMENT DISTRICT: HOMER NATURAL GAS SPECIAL ASSESSMENT DISTRICT.

I/we affirm that I/we am/are the owner(s) of the following lots in the Special Assessment District (give legal description):

		Legal Description	
7411207	TRACT A THAT PORTI SEC 9 & 10 & 15 & 16	SEWARD MERIDIAN HM 00 ON COMMENCING AT THE SEC TH EAST 1320.00 FT TH NOR T TO THE POB TH NORTH 432.0	TH 416.00 TH WEST 104.
🗹 I/We	object to the HOMER I	NATURAL GAS SPECIAL ASSESS	MENT DISTRICT.
Reasons/Co	omments: <u> </u>	I afford it.	
	C		
PROPERTY	OWNER'S PRINTED NAME	e, SIGNATURE and DATE:	· · · · · · · · · · · · · · · · · · ·
	OWNER'S PRINTED NAME アドミュレ	mill &CC	1/18/2
RED	PFEIL	signature)	(date)
RED		mill &CC	/18/2 (date)  /18/2
RED	PFEIL	(signature)	(date) (date) (date)
RED	PFEIL	(signature) Rebern L. P. find	

TO FILE AN OBJECTION COMPLETE THIS FORM AND RETURN IT TO THE OFFICE OF THE CITY CLERK BY THE DEADLINE, JANUARY 25, 2013, 5:00 P.M.

YOU RETURN IT. OBJECTIONS WILL APPLY ONLY TO THOSE LOTS NAMED ON THIS FORM.

. . .

,

. ...

.

.

HOMER, AK 99603 PO BOX 1625

.

**PFEIL FREDRICK & REBECCA** L ,

.



••

 $\mathbf{\hat{s}}$ 

.

;

JAN 23 2013 PM03:

TO SPECIAL ASSESSMENT DISTRICT

### SPECIAL ASSESSMENT DISTRICT: HOMER NATURAL GAS SPECIAL ASSESSMENT DISTRICT.

I/we affirm that I/we am/are the owner(s) of the following lots in the Special Assessment District (give legal description):

Parcel ID

17411215 T 6S R 13W SEC 10 SEWARD MERIDIAN HM POR SW1/4 SE1/4 SE1/4 SE1/4 SW1/4 EXCLUDING DOT ROW

I/We object to the HOMER NATURAL GAS SPECIAL ASSESSMENT DISTRICT. 2 Separate PROPASILIE-Reasons/Comments: OWNPG many  $\gamma o v \phi c$ 

PROPERTY OWNER'S PRINTED NAME, SIG	NATURE and DATE:	
Colleen Todd	Callen Idd	1. 2313
Δ. Π.Π.	(signature)	(date) '
_ Collen Wigner - mor	ued name	
	(signature)	(date)
	(signature)	(date)
-	(signature)	(date)

NOTE: Please make sure that all the property owners of record print, sign and date this document. IF YOU HAVE MORE THAN ONE LOT PLEASE NOTE THIS ON THIS FORM WHEN YOU RETURN IT. OBJECTIONS WILL APPLY ONLY TO THOSE LOTS NAMED ON THIS FORM.

TO FILE AN OBJECTION COMPLETE THIS FORM AND RETURN IT TO THE OFFICE OF THE CITY CLERK BY THE DEADLINE, JANUARY 25, 2013, 5:00 P.M.

> City of Homer Office of the City Clerk 491 E. Pioneer Avenue Homer, Alaska 99603

Ord 13-02 - E

.

. .

· · · · · ·

.

.

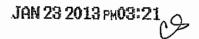
, ·

. У с.

> номер, АК 99603 2485 LARRY LN

TODD COLLEEN T





TO SPECIAL ASSESSMENT DISTRICT

#### SPECIAL ASSESSMENT DISTRICT: HOMER NATURAL GAS SPECIAL ASSESSMENT DISTRICT.

I/we affirm that I/we am/are the owner(s) of the following lots in the Special Assessment District (give legal description):

Parcel ID					🗆 Legal Des	cript	ion				
17411305	T 6S 10	R 13W	SEC 1	0 SEWARD	MERIDIAN	нм	0000587	SCENIC	VIEW	SUB	LOT
											;
											•
I/We Reasons/Co			HOMI		L GAS SPEC				а ист.	ST	)
even	1f (				Ne will		•		to		<u> </u>
afford	it.	Plu	S WE	e have	adjoinin	5	properti	es y	will	ha	ve.
to par	+ -fo	r 7	asse	esments	- Cant	Q.f.	iord M	nat ei	the	~	

PROPERTY OWNER'S PRINTED NAME, SIGNATURE and DATE:

١

(signature)	(date)
Cirlleon Wagner	1-23-13
(signature)	(date)
hor Whyn	1-23-13
/ (signature)	(date)
(signature)	(date)

NOTE: Please make sure that all the property owners of record print, sign and date this document. IF YOU HAVE MORE THAN ONE LOT PLEASE NOTE THIS ON THIS FORM WHEN YOU RETURN IT. OBJECTIONS WILL APPLY ONLY TO THOSE LOTS NAMED ON THIS FORM.

TO FILE AN OBJECTION COMPLETE THIS FORM AND RETURN IT TO THE OFFICE OF THE CITY CLERK BY THE DEADLINE, JANUARY 25, 2013, 5:00 P.M.

НОМЕК, АК 99603 2485 LARRY LN

WAGNER DENNIS L& WAGNER COLLEEN T



ŗ.

	SPECIAL AS	CITY OF HOMER PROPERTY OWNER'S STATEMENT OF OBJECTION TO SPECIAL ASSESSMENT DISTRICT JAN 2 3 2013 SSESSMENT DISTRICT: HOMER NATURAL GAS SPECIAL ASSESSMENT DISTRICT,	
	-	that I/we am/are the owner(s) of the following lots in the Special Assessment District description):	;
V	17420207		

**X** I/We object to the HOMER NATURAL GAS SPECIAL ASSESSMENT DISTRICT.

I Homer Gind R.Cu. with Reasons/Comments: My experience He sof melo city h ed. The ns la

PROPERTY OWNER'S PRINTED NAME, SIG		
Delen	Joseph Oners	01-14-13
	(signature)	(date)
Jorg C. Owens	Jere Chrishte	Quers 01-22-13
	(signature)	(date)
3		
	(signature)	(date)
	(signature)	(date)

NOTE: Please make sure that all the property owners of record print, sign and date this document. IF YOU HAVE MORE THAN ONE LOT PLEASE NOTE THIS ON THIS FORM WHEN YOU RETURN IT. OBJECTIONS WILL APPLY ONLY TO THOSE LOTS NAMED ON THIS FORM.

TO FILE AN OBJECTION COMPLETE THIS FORM AND RETURN IT TO THE OFFICE OF THE CITY CLERK BY THE DEADLINE, JANUARY 25, 2013, 5:00 P.M.



OWENS JOSEPH DAVID & JERE CHRISTINE JOINT LIVING TRUST

3705 ARCTIC BLVD ANCHORAGE, AK 99503

· •· · · · ; : 1 . . in the second second . ... : 1 · · \*.1 <sup>-</sup>· -p · ·

•

TO SPECIAL ASSESSMENT DISTRICT

# SPECIAL ASSESSMENT DISTRICT: HOMER NATURAL GAS SPECIAL ASSESSMENT DISTRICT.

I/we affirm that I/we am/are the owner(s) of the following lots in the Special Assessment District (give legal description):

Parcel ID			Legal Description	<b>A CARAGANANAN</b>	
17421041	T 06S R 13V LOT 1	V SEC 11 SEWAI	RD MERIDIAN HM 201	1037 COTTONWOOD CO	ORNER
TA I/We	-	e HOMER NATUR	RAL GAS SPECIAL ASSE	SSMENT DISTRICT.	
		we have	to pay to the	intrativence	<u>re</u> A
2. The 3. H	ey can p erés al	ready a	hortage do	gas	
4. pu	o frem	mengint	o greener -	Lechnology_	
PROPERTY	OWNER'S PRI	NTED NAME, SIGN	NATURE and DATE:		
David	Seuman	-	Ohn	1-24-20 (data)	3
			(signature)	(date)	
			(signature)	(date)	
			(signature)	(date)	
			(signature)	(date)	

NOTE: Please make sure that all the property owners of record print, sign and date this document. IF YOU HAVE MORE THAN ONE LOT PLEASE NOTE THIS ON THIS FORM WHEN YOU RETURN IT. OBJECTIONS WILL APPLY ONLY TO THOSE LOTS NAMED ON THIS FORM.

TO FILE AN OBJECTION COMPLETE THIS FORM AND RETURN IT TO THE OFFICE OF THE CITY CLERK BY THE DEADLINE, JANUARY 25, 2013, 5:00 P.M.

> City of Homer Office of the City Clerk 491 E. Pioneer Avenue Homer, Alaska 99603

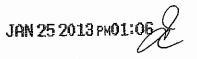
> ро вох RDO Ромер, AK 99603

> > ·

**DIVAD NAMAJS** 



•



TO SPECIAL ASSESSMENT DISTRICT

# SPECIAL ASSESSMENT DISTRICT: HOMER NATURAL GAS SPECIAL ASSESSMENT DISTRICT.

I/we affirm that I/we am/are the owner(s) of the following lots in the Special Assessment District (give legal description):

Parcel ID				s <b>Le</b> g	al Des	cripti	on.				
17501041			SEWAR				0770029	ABBOTT	SUB	TRACI	ΓΑ
<b>I/We</b> Reasons/Co		e HOME	R NATUR	AL GAS	s speci	נאר א א	ssessmen 2 mil		ст.	<u>~</u>	
City	fall	ha	le m	is	Citu	<u> </u>	inkes S	m 21	11	lears	~

nave

an

PROPERTY OWNER'S PRINTED NAME, SIGNATUR	RE and DATE:	
Michael Lee Brown		1-24-13
	(signature)	(date)
Lynum & Bou		1-24-B
	(signature)	(date)
	(signature)	(date)
· · · ·		
	(signature)	(date)

NO Services

1

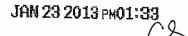
NOTE: Please make sure that all the property owners of record print, sign and date this document. IF YOU HAVE MORE THAN ONE LOT PLEASE NOTE THIS ON THIS FORM WHEN YOU RETURN IT. OBJECTIONS WILL APPLY ONLY TO THOSE LOTS NAMED ON THIS FORM.

TO FILE AN OBJECTION COMPLETE THIS FORM AND RETURN IT TO THE OFFICE OF THE CITY CLERK BY THE DEADLINE, JANUARY 25, 2013, 5:00 P.M.



**BROWN MICHAEL LEE** 

HOWER, AK 99603 PO BOX 2247



TO SPECIAL ASSESSMENT DISTRICT

#### SPECIAL ASSESSMENT DISTRICT: HOMER NATURAL GAS SPECIAL ASSESSMENT DISTRICT.

I/we affirm that I/we am/are the owner(s) of the following lots in the Special Assessment District (give legal description):

Parcel ID		Legal	Descriptio	n		
	T 6S R 14W SEC ESTATES SUB UNI	13 SEWARD MERID T 1 LOT 2 BLK 2	IAN HM	0741225	EMERALD	HIGHLAND
~ .						

🖈 I/We object to the HOMER NATURAL	GAS SPECIAL	ASSESSMENT DISTRICT.
Reasons/Comments: Public SHeur	D POT	BE TAXED TO PROVIDE
PRIVATE INFRASTRUCTURE W	ITH OUT	PUBLIC REFORENDEN VOTE
WE WILL NOT DECOVER	COST O	F GAS DEVELOPMENT
AND PRICE ARE IN QUEST	LIFE T	ME, GAS SUPPLIES
PROPERTY OWNER'S PRINTED NAME, SIGNATU	RE and DATE:	
THEODORE SCHMIDT U	undant.	Schudt 1/23/2013
	(signature)	(date)
TAMARA SCHMIDT	<u>famara</u> (signature)	(date) Schmidt 1/23/2013 (date)
	(signature)	(date)
	(signature)	(date)

NOTE: Please make sure that all the property owners of record print, sign and date this document. IF YOU HAVE MORE THAN ONE LOT PLEASE NOTE THIS ON THIS FORM WHEN YOU RETURN IT. OBJECTIONS WILL APPLY ONLY TO THOSE LOTS NAMED ON THIS FORM.

TO FILE AN OBJECTION COMPLETE THIS FORM AND RETURN IT TO THE OFFICE OF THE CITY CLERK BY THE DEADLINE, JANUARY 25, 2013, 5:00 P.M.



ро вох 65 Ро вох 65

SCHMIDT THEODORE L & TAMARA

7

.

84

TO SPECIAL ASSESSMENT DISTRICT

#### SPECIAL ASSESSMENT DISTRICT: HOMER NATURAL GAS SPECIAL ASSESSMENT DISTRICT.

I/we affirm that I/we am/are the owner(s) of the following lots in the Special Assessment District (give legal description):

PROPERTY OWNER'S PRINTED NAME, SIGNATOR	E and DATE:	
Shirlie Gribble		1513
Shill I Like	(signature)	(date)
	(signature)	(date)
·	(-1	
Deceased	(signature)	(date)
	(signature)	(date)

NOTE: Please make sure that all the property owners of record print, sign and date this document. IF YOU HAVE MORE THAN ONE LOT PLEASE NOTE THIS ON THIS FORM WHEN YOU RETURN IT. OBJECTIONS WILL APPLY ONLY TO THOSE LOTS NAMED ON THIS FORM.

TO FILE AN OBJECTION COMPLETE THIS FORM AND RETURN IT TO THE OFFICE OF THE CITY CLERK BY THE DEADLINE, JANUARY 25, 2013, 5:00 P.M.

.

.

\* ×**~**4

.

.

, <del>-</del> .

HOMER, AK 99603 PO BOX 843

**,**'

GRIBBLE RONALD 3 & SHIRLIE

• `.

. - r

. -12 <sup>1</sup> .

GCWIEIZ

۰.

TO SPECIAL ASSESSMENT DISTRICT

JAN

2013

# SPECIAL ASSESSMENT DISTRICT: HOMER NATURAL GAS SPECIAL ASSESSMENT DISTRICT,

I/we affirm that I/we am/are the owner(s) of the following lots in the Special Assessment District (give legal description):

Parcel ID 17502080 T 6S R 14W SEC 13 SEWARD MERIDIAN HM 0830121 WEST VIEW SUB UNIT 2

I/We object to the HOMER NATURAL GAS SPECIAL ASSESSMENT DISTRICT.

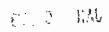
Reasons/Comments: \_\_\_\_

LOT 1

PROPERTY OWNER'S PRINTED NAME, SIG	NATURE and DATE:	11 K	
Shirlie Gribb	le	15/13	
	(signature)	(date)	
Shulie Lu	lefell	15/13	
	(signature)	(date)	
$\bigcirc$			
Deceased	(signature)	(date)	
Juan			
	(signature)	(date)	

NOTE: Please make sure that all the property owners of record print, sign and date this document. IF YOU HAVE MORE THAN ONE LOT PLEASE NOTE THIS ON THIS FORM WHEN YOU RETURN IT. OBJECTIONS WILL APPLY ONLY TO THOSE LOTS NAMED ON THIS FORM.

TO FILE AN OBJECTION COMPLETE THIS FORM AND RETURN IT TO THE OFFICE OF THE CITY CLERK BY THE DEADLINE, JANUARY 25, 2013, 5:00 P.M.



•

\_ . \_. \_

НОМЕК, АК 99603 PO BOX 843

GRIBBLE RONALD J & SHIRLIE K

1

.



JAN 23 2013 PM03:25

TO SPECIAL ASSESSMENT DISTRICT

#### SPECIAL ASSESSMENT DISTRICT: HOMER NATURAL GAS SPECIAL ASSESSMENT DISTRICT.

I/we affirm that I/we am/are the owner(s) of the following lots in the Special Assessment District (give legal description):

Parcel ID

17503030 T 6S R 14W SEC 13 SEWARD MERIDIAN HM 0820040 SKYLINE DRIVE SUB NO 5 LOT 3-A

I/We object to the HOMER NATURAL GAS SPECIAL ASSESSMENT DISTRICT.

Reasons/Comments: \_

PROPERTY OWNER'S PRINTED NAME, SIGNATURE and DATE:

nul the		
	(signature)	(date)
ShilA Hough	She thank	1-18-2013
	(signature))	(date)
	(signature)	(date)
-	(signature)	(date)

# NOTE: Please make sure that all the property owners of record print, sign and date this document. IF YOU HAVE MORE THAN ONE LOT PLEASE NOTE THIS ON THIS FORM WHEN YOU RETURN IT. OBJECTIONS WILL APPLY ONLY TO THOSE LOTS NAMED ON THIS FORM.

TO FILE AN OBJECTION COMPLETE THIS FORM AND RETURN IT TO THE OFFICE OF THE CITY CLERK BY THE DEADLINE, JANUARY 25, 2013, 5:00 P.M.

> City of Homer Office of the City Clerk 491 E. Pioneer Avenue Homer, Alaska 99603

С

HOMER, AK 99603 3733 BEN WALTERS LN STE 2

·

.

•

HOUGH MICHAEL C & SHILA A



.

、 · .

#### CITY OF HOMER PROPERTY OWNER'S

# STATEMENT OF OBJECTION

TO SPECIAL ASSESSMENT DISTRICT

JAN 24 2013 AM11:36

# SPECIAL ASSESSMENT DISTRICT: HOMER NATURAL GAS SPECIAL ASSESSMENT DISTRICT.

I/we affirm that I/we am/are the owner(s) of the following lots in the Special Assessment District (give legal description):

 Parcel ID
 Legal Description

 17503033
 T 6S R 14W SEC 13 & 24 SEWARD MERIDIAN HM 0780085 SEASCAPE

 HEIGHTS SUB LOT 3
 T 6S R 14W SEC 24 SEWARD MERIDIAN HM 0780085 SEASCAPE HEIGHTS SUB

 T 6S R 14W SEC 24 SEWARD MERIDIAN HM 0780085 SEASCAPE HEIGHTS SUB

 T 7503035

I/We object to the HOMER NATURAL GAS SPECIAL ASSESSMENT DISTRICT. ALTHOUGH I ASSUME THAT THE HAVES AD WILL PROBABLY BECOME Reasons/Comments: <u>REPLITY</u>, I SENSE PERSONAL EXPENSE FROM IN NICKEE + DIME-ING SUCH AS NON-APPROVAL OF EXISTING DRUPANE GAS PLAING, FURTHER, AT LEAST ONE PROPARTY MAY BE SUBJECT TO "SLOUGHING", F. THE ROW AT ITS BATTOM IG DISTURBED BY DITCHING. I'VE ALREADLY SUFFERED LOSS OF PROPERTY IN THE 1982 WESTHEL ROAD "IMPROVEDIENTS"

PROPERTY OWNER'S PRINTED NAME, SIGNAT	URE and DATE:	
ROSALIE J. TUPPER (	sate liepp	1-22-13
	(signature)	(date)
NOTE: Please make sure that all the pr document. IF YOU HAVE MORE THAN ON YOU RETURN IT. OBJECTIONS WILL APP	IE LOT PLEASE NOTE LY ONLY TO THOSE LO	THIS ON THIS FORM WHEN DTS NAMED ON THIS FORM.
TO FILE AN OBJECTION COMPLETE THIS FOR BY THE DEADLINE, JANUARY 25, 2013, 5:00 I		HE OFFICE OF THE CITY CLERK
· '•	ty of Homer	

\*10 TAL LOTS

City of Homer Office of the City Clerk 491 E. Pioneer Avenue Homer, Alaska 99603

Ord.13-02 - E

Ord.13-02 - E

.

. . ۰.

~

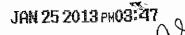
.

. .

.

.

.\*\* .



TO SPECIAL ASSESSMENT DISTRICT

#### SPECIAL ASSESSMENT DISTRICT: HOMER NATURAL GAS SPECIAL ASSESSMENT DISTRICT.

I/we affirm that I/we am/are the owner(s) of the following lots in the Special Assessment District (give legal description):

Parcel ID Legal Description

17508117 T 6S R 14W SEC 24 SEWARD MERIDIAN HM 0742008 HILLSIDE ACRES SUB TRACT 5 17710411 T 6S R 13W SEC 20 SEWARD MERIDIAN HM 0900058 HEATH STREET REPLAT LOT 40A

> T 6S R 13W SEC 20 SEWARD MERIDIAN HM 0740847 GLACIER VIEW SUB NO 2 REPLAT BLK 8-10 BLOCKS 8 9 & 10 LOT 39 BLK 9

I/We object to the HOMER NATURAL GAS SPECIAL ASSESSMENT DISTRICT.

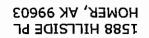
Reasons/Comments: \_

PROPERTY OWNER'S PRINTED NAME, SIGNATURE and DATE:

Suanne Luney	Suanne Finney	1-24-2013
	(signature)	(date)
Hulding	Paul Finney	1-24-2013
	(signature)	(date)
	(signature)	(date)
	(signature)	(date)

NOTE: Please make sure that all the property owners of record print, sign and date this document. IF YOU HAVE MORE THAN ONE LOT PLEASE NOTE THIS ON THIS FORM WHEN YOU RETURN IT. OBJECTIONS WILL APPLY ONLY TO THOSE LOTS NAMED ON THIS FORM.

TO FILE AN OBJECTION COMPLETE THIS FORM AND RETURN IT TO THE OFFICE OF THE CITY CLERK BY THE DEADLINE, JANUARY 25, 2013, 5:00 P.M.



FINNEY PAUL G & SUANNEY

.



.

.

TO SPECIAL ASSESSMENT DISTRICT

# SPECIAL ASSESSMENT DISTRICT: HOMER NATURAL GAS SPECIAL ASSESSMENT DISTRICT.

I/we affirm that I/we am/are the owner(s) of the following lots in the Special Assessment District (give legal description):

Parcel ID Legal Description

17508132 T 6S R 14W SEC 24 SEWARD MERIDIAN HM 0780056 HILLSIDE ACRE RESUB LOT 10 LOT 10-C

I/We object to the HOMER NATU         Reasons/Comments:		
Reasons/Comments: <u>1997/1987</u>	O USE FOR GA	FS. WE HAVE
AN ECONOMICAL HEATING	SYSTEM- TOYO	5780ES + 6000 -
WE HAVE PARCHASED	SEDERAL APPLIAN	KES RECENTLY + 44
ARE ELECTRIC - MY Hus	BAND 15 RETI	RED 4 WE CHOSE
ARE ELECTRIC - MY HUS NOT TO HAVE THE PAYME, HEAT COMPARED TO WHAT PROPERTY OWNER'S PRINTED NAME, SIG	NATURE and DATE!	
Clayton Birky CLAYTON BIRKY	Clauton Birk	u 1-25-13
	(signature)	(date)
ULELIDIA BIRKY	Vijim Buy	1-25-12 13
v · · ·	(signature)	(date)
	(signature)	(date)
	(signature)	(date)

NOTE: Please make sure that all the property owners of record print, sign and date this document. IF YOU HAVE MORE THAN ONE LOT PLEASE NOTE THIS ON THIS FORM WHEN YOU RETURN IT. OBJECTIONS WILL APPLY ONLY TO THOSE LOTS NAMED ON THIS FORM.

TO FILE AN OBJECTION COMPLETE THIS FORM AND RETURN IT TO THE OFFICE OF THE CITY CLERK BY THE DEADLINE, JANUARY 25, 2013, 5:00 P.M.



HOWEK' ¥K 88603 60 BOX 3055

ΑΙΝΙΘΑΙΑ & ΛΙΑGΙΛΙΑ

TO SPECIAL ASSESSMENT DISTRICT

## SPECIAL ASSESSMENT DISTRICT: HOMER NATURAL GAS SPECIAL ASSESSMENT DISTRICT.

I/we affirm that I/we am/are the owner(s) of the following lots in the Special Assessment District (give legal description):

	Parcel ID	Legal Description
$\checkmark$		T 6S R 13W SEC 19 Seward Meridian HM 0850120 BLUFF PARK SUB NO 4
-		LOT 1

I/We object to the HOMER NATURAL GAS SPECIAL ASSESSMENT DISTRICT.

Reasons/Comments: \_\_\_\_

PROPERTY OWNER'S PRIVED NAME, SIGNATUR	Hy	1-24-13
Greg T. Guy, Sr. Warden / St. Augustines Episcopal Church	(signature)	(date)
	(signature)	(date)
Carent Damp		(date) 1-25-13
Caren Granpe, Clerk of the Vestry St. Augustines Episcopal Church	(signature)	(date)
St. Augustines Episcopal Church		
~	(signature)	(date)

NOTE: Please make sure that all the property owners of record print, sign and date this document. IF YOU HAVE MORE THAN ONE LOT PLEASE NOTE THIS ON THIS FORM WHEN YOU RETURN IT. OBJECTIONS WILL APPLY ONLY TO THOSE LOTS NAMED ON THIS FORM.

TO FILE AN OBJECTION COMPLETE THIS FORM AND RETURN IT TO THE OFFICE OF THE CITY CLERK BY THE DEADLINE, JANUARY 25, 2013, 5:00 P.M.

1205 DENALI WAY FAIRBANKS AK 99701-4137

ł

THE EPISCOPAL DIOCESE OF ALASKA

.

,



TO SPECIAL ASSESSMENT DISTRICT

#### SPECIAL ASSESSMENT DISTRICT: HOMER NATURAL GAS SPECIAL ASSESSMENT DISTRICT.

I/we affirm that I/we am/are the owner(s) of the following lots in the Special Assessment District (give legal description):

Parcel ID

[7510065]T 6S R 13W SEC 19 SEWARD MERIDIAN HM 0970084 BLUFF PARK HARMON 17518220 PORTER 1997 ADDN LOT 6B

T 6S R 13W SEC 19 SEWARD MERIDIAN HM 2005017 WEBBER SUB BLUFF PARK REPLAT LOT 10A-1

I/We object to the HOMER NATURAL GAS SPECIAL ASSESSMENT DISTRICT.

Reasons/Comments: 1. THE FUTURE PRICE AND AVAILABILITY OF

NATURAL GAS IS BEYOND OUR CONTRAL.

2.	NIC	PILICOSOPITICAL	CY APPOSE	PHIS PUBLIC	SUBSHAY ON
			/		

A PRIVATE ENTERPRISE 3. 7415, AMOUNT OF MONIEY WOULD BE MORE WISELY DEDICATED PROPERTY OWNER'S PRINTED NAME, SIGNATURE and DATE:

DAVIO 5 CHME/DAR	anad	1/25/2013
	(signature)	(date)
Bonnie S. Jason	Bren	1/25/2013
	(signature)	/ <i>25_/20/3</i> (date)

(signature)

(signature)

(date)

(date)

Please make sure that all the property owners of record print, sign and date this NOTE: document. IF YOU HAVE MORE THAN ONE LOT PLEASE NOTE THIS ON THIS FORM WHEN YOU RETURN IT. OBJECTIONS WILL APPLY ONLY TO THOSE LOTS NAMED ON THIS FORM.

TO FILE AN OBJECTION COMPLETE THIS FORM AND RETURN IT TO THE OFFICE OF THE CITY CLERK BY THE DEADLINE, JANUARY 25, 2013, 5:00 P.M.

> City of Homer Office of the City Clerk 491 E. Pioneer Avenue Homer, Alaska 99603

Ord 13-02 - E

. .

.

العالية المراجع المراجع

and the second second

.

HOWER, AK 99603 PO BOX 424

S SCHNEIDER DAVID W & NOSAL & W DIVAD AERIDER



JAN 25 2013 AM10:03 0

TO SPECIAL ASSESSMENT DISTRICT

# SPECIAL ASSESSMENT DISTRICT: HOMER NATURAL GAS SPECIAL ASSESSMENT DISTRICT.

I/we affirm that I/we am/are the owner(s) of the following lots in the Special Assessment District (give legal description):

Parcel ID			Legal Descr	iption		
17510358	T 6S R 13W BLK 2	V SEC 19 SEWAR	D MERIDIAN H	M 2003054	DAYBREEZE F	PARK LOT 9
X 1/We	object to th	HOMER NATU	RAL GAS SPECIA	L ASSESSMI	ENT DISTRICT	•
Reasons/Co	mments:	I have ju	ost built a	new hou	ise on this	lot,
I Cho	se to he	at it usi	a Ground	Source H	rat Pump,	Now
Vouw	partine i	to pay #35	500 So my	neighbo	r can hea	twith
gas. hot	White 17 have to p	Lis their rig	600 So my	however	they wan	t I should
	•	1	NATURE and DATE	:		

Randy Arndt-BQ	(signature)	(date) 1/25/13	
́О́	(signature)	/ (date)	_
	(signature)	(date)	
	(signature)	(date)	

NOTE: Please make sure that all the property owners of record print, sign and date this document. IF YOU HAVE MORE THAN ONE LOT PLEASE NOTE THIS ON THIS FORM WHEN YOU RETURN IT. OBJECTIONS WILL APPLY ONLY TO THOSE LOTS NAMED ON THIS FORM.

TO FILE AN OBJECTION COMPLETE THIS FORM AND RETURN IT TO THE OFFICE OF THE CITY CLERK BY THE DEADLINE, JANUARY 25, 2013, 5:00 P.M.



**ҮДИАЯ ТДИЯА** 

• НОМЕК, АК 99603 PO BOX 1477

.

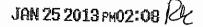
2.5

÷, 1 E . . ÷ \*\*\*\* -: • • • • , \.÷., 1.20 ٠... . . . - 15 \* = \* . . . , ۰. ·· ~`

. .

102

۰ م



TO SPECIAL ASSESSMENT DISTRICT

#### SPECIAL ASSESSMENT DISTRICT: HOMER NATURAL GAS SPECIAL ASSESSMENT DISTRICT.

I/we affirm that I/we am/are the owner(s) of the following lots in the Special Assessment District (give legal description):

Parcel ID 17511220 T 6S R 13W SEC 19 SEWARD MERIDIAN HM 0594561 HOMER ENTERPRISES INC SUB LOT 13 BLK 1

I/We object to the HOMER NATURAL GAS SPECIAL ASSESSMENT DISTRICT.

Reasons/Comments: <u>If is not</u>	right to correr me into	poying for a Service I
do not wort using three.	ts of violance against very f	Eswilly. (What actions
would you take if I refu	ised to Pay ?). I object to	Services provided at the
barnel of a gun. Do bus	iness like normal prople	on a Voluntury
besis.		· · · ·
PROPERTY OWNER'S PRINTED NAME	E, SIGNATURE and DATE:	
Gerald P. New I	the with	1-24-2013
	(signature)	(date)
		· · ·
	(signature)	(date)
	(signature)	(date)
	(signature)	(date)

NOTE: Please make sure that all the property owners of record print, sign and date this document. IF YOU HAVE MORE THAN ONE LOT PLEASE NOTE THIS ON THIS FORM WHEN YOU RETURN IT. OBJECTIONS WILL APPLY ONLY TO THOSE LOTS NAMED ON THIS FORM.

TO FILE AN OBJECTION COMPLETE THIS FORM AND RETURN IT TO THE OFFICE OF THE CITY CLERK BY THE DEADLINE, JANUARY 25, 2013, 5:00 P.M.



.

# \_. . and the second second 5.0° 5.1 and the property of the second of the state of the state of the second the se and the second and the second second second second second second second and the second second second HOMER, AK 99603 450 RANGEVIEW AVE · · · · · · · · · NEM GERALD P II · ~~· -.

.

•

JAN 25 2013 PM02:53

TO SPECIAL ASSESSMENT DISTRICT

#### SPECIAL ASSESSMENT DISTRICT: HOMER NATURAL GAS SPECIAL ASSESSMENT DISTRICT.

I/we affirm that I/we am/are the owner(s) of the following lots in the Special Assessment District (give legal description):

Parcel ID	Legal Description				
17511402	T 6S R 13W SEC 19 SEWARD M INC SUB LOT 1 BLK 2	ERIDIAN HM	0594561	HOMER	ENTERPRISES
	T 6S R 13W SEC 19 SEWARD N INC SUB LOT 2 BLK 2	IERIDIAN HM	0594561	HOMER	ENTERPRISES
🛛 I/We	object to the HOMER NATURAL	GAS SPECIAL A	SSESSMEN	T DISTRI	CT.
Reasons/Co					a
		2		<del>/</del>	
	ate enterprise	t			
	WNER'S PRINTED NAME, SIGNATU		. /	,	1 ~ ~ ~
Patric	ia A. Hayes Set	(signature)	Jayes	<u>/ / / / / / / / / / / / / / / / / / / </u>	25-2013
Clank	H Hausa	l X H			25-2013
Gieni	H. Mayes 41	(signature)	uy co	(date)	<u> </u>
		(signature)		(date)	

NOTE: Please make sure that all the property owners of record print, sign and date this document. IF YOU HAVE MORE THAN ONE LOT PLEASE NOTE THIS ON THIS FORM WHEN YOU RETURN IT. OBJECTIONS WILL APPLY ONLY TO THOSE LOTS NAMED ON THIS FORM.

TO FILE AN OBJECTION COMPLETE THIS FORM AND RETURN IT TO THE OFFICE OF THE CITY CLERK BY THE DEADLINE, JANUARY 25, 2013, 5:00 P.M.

> City of Homer Office of the City Clerk 491 E. Pioneer Avenue Homer, Alaska 99603



449 RANGEVIEW AVE

A AIJIATA9 & H NNAJO SAYAH

106

.

JAN 24 2013 AM10:59

TO SPECIAL ASSESSMENT DISTRICT

#### SPECIAL ASSESSMENT DISTRICT: HOMER NATURAL GAS SPECIAL ASSESSMENT DISTRICT.

**e**3

I/we affirm that I/we am/are the owner(s) of the following lots in the Special Assessment District (give legal description):

	Parcel ID		Legal Des	cript	lon		
/		T 6S R 13W SEC 19 SEWA SUB LOT 8 BLK 2	RD MERIDIAN	нм	0640626	HARRINGTON	HEIGHTS

☑ I/We object to the HOMER NATURAL GAS SPECIAL ASSESSMENT DISTRICT.

Reasons/Comments: This property	15 currently Va	cant but I
Reasons/Comments: This property Object to an assessmen	t to So Manig	1 people that
Can't use it.	/	
Also OWAL Parcel H.	1772 4016	
PROPERTY OWNER'S PRINTED NAME, SIGNATU	RE and DATE:	12/6/12-
DENNIS Thayte	(signature)	(date)
Jacqueline L'Inate Marque		12/6/2012
	(signature)	(date)
	(signature)	(date)
	(signature)	(date)

NOTE: Please make sure that all the property owners of record print, sign and date this document. IF YOU HAVE MORE THAN ONE LOT PLEASE NOTE THIS ON THIS FORM WHEN YOU RETURN IT. OBJECTIONS WILL APPLY ONLY TO THOSE LOTS NAMED ON THIS FORM.

TO FILE AN OBJECTION COMPLETE THIS FORM AND RETURN IT TO THE OFFICE OF THE CITY CLERK BY THE DEADLINE, JANUARY 25, 2013, 5:00 P.M.



## SINNAG ATUAHT

J

.5

319 E BAYVIEW AVE 319 E BAYVIEW AVE

· · ·

.

•

TO SPECIAL ASSESSMENT DISTRICT

#### SPECIAL ASSESSMENT DISTRICT: HOMER NATURAL GAS SPECIAL ASSESSMENT DISTRICT.

Z1

I/we affirm that I/we am/are the owner(s) of the following lots in the Special Assessment District (give legal description):

Parcel ID		<i>刘 刘</i> 蓉爱长禄		Legal Des	cript	ion.		
	T 6S R 13 SUB LOT 8		SEWARD	MERIDIAN	нм	0640626	HARRINGTON	HEIGHTS

I/We object to the HOMER NATURAL GAS SPECIAL ASSESSMENT DISTRICT.

Reasons/Comments: This property is currently Vacant,	
Nouveril a doolying to assessments heing	
made to so many people who will not	•
Keable To eseril also won face I I 17724016	•

PROPERTY OWNER'S PRINTED NAME, SIGNATURE and DATE: Jacqueline L. Thaute Hacqueline O. Charite 146/2012 (signature) (date) Dennis Thaute William 12/6/12 (signature) (date)

(signature) (date)

NOTE: Please make sure that all the property owners of record print, sign and date this document. IF YOU HAVE MORE THAN ONE LOT PLEASE NOTE THIS ON THIS FORM WHEN YOU RETURN IT. OBJECTIONS WILL APPLY ONLY TO THOSE LOTS NAMED ON THIS FORM.

TO FILE AN OBJECTION COMPLETE THIS FORM AND RETURN IT TO THE OFFICE OF THE CITY CLERK BY THE DEADLINE, JANUARY 25, 2013, 5:00 P.M.



.

۷.

.

### THAUTE JACQUELINE

HOMER, AK 99603 319 E BRYVIEW AVE

۰. · · · · · · · · .

. ~ ÷., · . .

. ٠. . ٠., • • ·... . .

ŕ

.

1

.

110

JAN 25 2013 AM11:

TO SPECIAL ASSESSMENT DISTRICT

#### SPECIAL ASSESSMENT DISTRICT: HOMER NATURAL GAS SPECIAL ASSESSMENT DISTRICT.

I/we affirm that I/we am/are the owner(s) of the following lots in the Special Assessment District (give legal description):

Parcel ID Legal Description

17512218 T 6S R 13W SEC 19 SEWARD MERIDIAN HM 2002046 HARRINGTON HEIGHTS SUB KLINKER ADDN LOT 12-A BLK 1

T 6S R 13W SEC 19 SEWARD MERIDIAN HM 0640626 HARRINGTON HEIGHTS SUB LOT 3 BLK 4

> T 6S R 13W SEC 19 SEWARD MERIDIAN HM 0640626 HARRINGTON HEIGHTS SUB LOT 4 BLK 4

1/We object to the HOMER NATURAL GAS SPECIAL ASSESSMENT DISTRICT.

Reasons/Comments: lop Ó,

PROPERTX OWNER'S PRINTED NAME, SIGNATURE and DATE:

(signature) (signature)

(signature) (date)

NOTE: Please make sure that all the property owners of record print, sign and date this document. IF YOU HAVE MORE THAN ONE LOT PLEASE NOTE THIS ON THIS FORM WHEN YOU RETURN IT. OBJECTIONS WILL APPLY ONLY TO THOSE LOTS NAMED ON THIS FORM.

TO FILE AN OBJECTION COMPLETE THIS FORM AND RETURN IT TO THE OFFICE OF THE CITY CLERK BY THE DEADLINE, JANUARY 25, 2013, 5:00 P.M.

.

. .

# 

.

. .

•

## 408 NOVIEW AVE

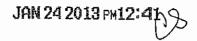
...

#### ΚΓΙΝΚΕΚ COMMUNITY PROPERTY TRUST

۰



#### CITY OF HOMER PROPERTY OWNER'S STATEMENT OF OBJECTION TO SPECIAL ASSESSMENT DISTRICT



SPECIAL ASSESSMENT DISTRICT: HOMER NATURAL GAS SPECIAL ASSESSMENT DISTRICT.

I/we affirm that I/we am/are the owner(s) of the following lots in the Special Assessment District (give legal description):

Parcel ID 17513321 T 6S R 13W SEC 19 SEWARD MERIDIAN HM 0860044 BUNNELL'S SUB NO 17 LOT 5-A-1 GAS SPECIAL ASSESSMENT DISTRICT. I/We object to the HOMER NATURAL Reasons/Comments: Sin OWD  $\partial \mathcal{O}$ Susten ther OINA 12000 RO Denty COSTS MAINTARCE PROPERTY OWNER'S PRINTED NAME, SIGNATURE and DATE: (signature) (date) (signature) (date) (signature) (date) (signature) (date)

NOTE: Please make sure that all the property owners of record print, sign and date this document. IF YOU HAVE MORE THAN ONE LOT PLEASE NOTE THIS ON THIS FORM WHEN YOU RETURN IT. OBJECTIONS WILL APPLY ONLY TO THOSE LOTS NAMED ON THIS FORM.

TO FILE AN OBJECTION COMPLETE THIS FORM AND RETURN IT TO THE OFFICE OF THE CITY CLERK BY THE DEADLINE, JANUARY 25, 2013, 5:00 P.M.

> City of Homer Office of the City Clerk 491 E. Pioneer Avenue Homer, Alaska 99603



н хиаят язиая

4009 BARTLETT ST 4009 BARTLETT ST

ø

•

.

•

,

which will be a small Fraction of construction costs, I don't care if this is how it's done or been done it's completely unfair. And unbalanced to have one party Pay and Another. Own a vauable capital beni-Fit. This is like a contractor you pay me to build a house, I'll own, maintain and pay For insurence and Rent if to you; it's completely wrong. If we have to pay for it, it should be public property owned and controlled by the City of Home. Second, A per lot Allocation of cost is not A FAIR OR equitable way to distribute the cost of this project; it is only the simplest of ensiest way and is in fact completely unfair. This is because of the wide range of size and therefore heating requirements of each property. This fact will cause some property owners to be able to Recoup their costs of this Project in one or two winter months while others will not recoup their costs for sevenal years. And for Phots with no structure needing heat they will not be able to recomp costs at all. There Fore, it would be much FATRER to Allocate costs based on a multi-Plyer of GAS used or square footage of living Space; with vacant Lots paying A base Rate, BR.OR Flat rate. Third, Government will benifit from this Project AS much As private Property corners And so should be included in the cest Allocation and contribute From CYRRENT REVEnues, not increased taxes or Fees, or should where it's adoped Fees of # 316,515 And have the Borough

Two of two

Ord.13-02 - E

. .

.

.

And OR STAKE OF ALASKA COVER the direct Construction Costs of \$180,000. This would be preferablet we all know Governments Alwags Finds A hidden way to pass costs back to the Public. · 1 are

.

.

.

.

.

•

.

			CITY OF HOME PROPERTY OWN	ER'S	īmeless H	Toys	XE	359
			TEMENT OF O	BJECTION		tomo_	× 84	180
		то	SPECIAL ASSESSME	NT DISTRICT	·			
	SPECIAL AS	SESSMENT DISTRICT:	HOMER NATURAL G	AS SPECIAL AS	SSESSMENT	DISTRICT	•	
		that I/we am/are the	owner(s) of the follow	wing lots in the	Special Asse	ssment Di	strict	
	(give legal o	description):				25 2013 P	M01:4	3 PL
	Parcel ID	-	Legal De			<u>ÓGRÓS (Z</u> SE		•
V		T 6S R 13W SEC 19 S						
レ	17515314	T 6S R 13W SEC 19 S	EWARD MERIDIAN	HM 0000049	BUNNELLS	SUB LOT !	59	
•		abiant to the HONER						
	<u> </u> ∠] I/we	object to the HOMER			ENI DISIKI	-1.		
	Reasons/Co	mments:	it afford	AT.				
	,							
		OWNER'S PRINTED NAM	E. SIGNATURE and D	ATE				
			nent	PLA	1/19	3/201	3	
	PREV	PFEIL	(signat	ure)	(date)	/		
	REBEG	CCA PFEIL	Rebuca		1/	18/20	713	
	1000		(signat		(date)			
			(signat	ure)	(date)			
			(signat	ure)	(date)			

١

NOTE: Please make sure that all the property owners of record print, sign and date this document. IF YOU HAVE MORE THAN ONE LOT PLEASE NOTE THIS ON THIS FORM WHEN YOU RETURN IT. OBJECTIONS WILL APPLY ONLY TO THOSE LOTS NAMED ON THIS FORM.

TO FILE AN OBJECTION COMPLETE THIS FORM AND RETURN IT TO THE OFFICE OF THE CITY CLERK BY THE DEADLINE, JANUARY 25, 2013, 5:00 P.M.



.

••

· • •

.

120

....

HOMER, AK 99603 PO BOX 1625

PFEIL FREDERICK W & REBECCA L

. . .

2

JAN 23 2013 PH03:39

TO SPECIAL ASSESSMENT DISTRICT

#### SPECIAL ASSESSMENT DISTRICT: HOMER NATURAL GAS SPECIAL ASSESSMENT DISTRICT.


I/we affirm that I/we am/are the owner(s) of the following lots in the Special Assessment District (give legal description):

Parcel ID Legal Description

17519015 T 6S R 13W SEC 19 SEWARD MERIDIAN HM 0970054 BOWERS SUB NO FIVE 17519016 TRACT 2-A T 6S R 13W SEC 19 SEWARD MERIDIAN HM 0970054 BOWERS SUB NO FIVE TRACT 2-B

I/We object to the HOMER NATURAL GAS SPECIAL ASSESSMENT DISTRICT.

Reasons/Comments: \_\_\_\_\_\_ PELOC k, pan



(signature) (date) (signature) (date)

(signature)

(date)

NOTE: Please make sure that all the property owners of record print, sign and date this document. IF YOU HAVE MORE THAN ONE LOT PLEASE NOTE THIS ON THIS FORM WHEN YOU RETURN IT. OBJECTIONS WILL APPLY ONLY TO THOSE LOTS NAMED ON THIS FORM.

TO FILE AN OBJECTION COMPLETE THIS FORM AND RETURN IT TO THE OFFICE OF THE CITY CLERK BY THE DEADLINE, JANUARY 25, 2013, 5:00 P.M.

PO BOX 891 POMER, AK 99603

۰.

. !

,

#### BARLING GERALDINE E



### I object to the Homer Natural Gas Special Assessment District for the following reasons:

I am seriously considering putting in Solar panels or Wind for my Utilities.

I don't feel that we, that want to use Solar or Wind, or Wood should still have to pay for the Natural Gas assessment. I believe that all of the owners should be able to choose what kind of utilities they want. Before you go forward there needs to be consideration for those that want to follow another path Thank you,

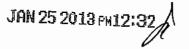
**Geraldine Barling** 

Geraldone Barling

•

ν... .

.



TO SPECIAL ASSESSMENT DISTRICT

#### SPECIAL ASSESSMENT DISTRICT: HOMER NATURAL GAS SPECIAL ASSESSMENT DISTRICT.

<sup>(</sup>I)we affirm that I/we am/are the owner(s) of the following lots in the Special Assessment District (give legal description):

Parcel ID Legal Description

17522010 T 6S R 14W SEC 23 SEWARD MERIDIAN HM 0670482 BAYCREST SUB LOT 42 17522016 T 6S R 14W SEC 23 SEWARD MERIDIAN HM 0670482 BAYCREST SUB LOT 48

 $\mathbf{M}(\mathbf{I})$  We object to the HOMER NATURAL GAS SPECIAL ASSESSMENT DISTRICT.

word to this property is unhariting Reasons/Comments:// 70 acres ease not m - OLD 61 n

PROPERTY OWNER'S PRINTED NAME, SIGNATURE and DATE:

Mary Hugan	M. Hogan	1/18/2013
	(signature)	(date)

NOTE: Please make sure that all the property owners of record print, sign and date this document. IF YOU HAVE MORE THAN ONE LOT PLEASE NOTE THIS ON THIS FORM WHEN YOU RETURN IT. OBJECTIONS WILL APPLY ONLY TO THOSE LOTS NAMED ON THIS FORM.

TO FILE AN OBJECTION COMPLETE THIS FORM AND RETURN IT TO THE OFFICE OF THE CITY CLERK BY THE DEADLINE, JANUARY 25, 2013, 5:00 P.M.

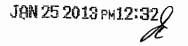
> City of Homer Office of the City Clerk 491 E. Pioneer Avenue Homer, Alaska 99603

HOMER, AK 99603 PO BOX 1457

;

ИОСАИ МАЯУ К





TO SPECIAL ASSESSMENT DISTRICT

#### SPECIAL ASSESSMENT DISTRICT: HOMER NATURAL GAS SPECIAL ASSESSMENT DISTRICT.

I/we affirm that I/we am/are the owner(s) of the following lots in the Special Assessment District (give legal description):

Parcel ID Legal Description

17522017 T 6S R 14W SEC 23 SEWARD MERIDIAN HM 0670482 BAYCREST SUB LOT 49 17522018 T 6S R 14W SEC 23 SEWARD MERIDIAN HM 0670482 BAYCREST SUB LOT 50

 $(\mathbf{I})$  We object to the HOMER NATURAL GAS SPECIAL ASSESSMENT DISTRICT.

Reasons/Comments: This property is	s on an unmaintained	Laty road	
they of the road is maintaine	d by the city but	the second half is Not.	
A am unable to get a water to	uck, propage truck	or even a fietnuck to	>
Hulf of the road is maintaine A am unable to get a water tru This property of needed, at any water on these lots.	time of The year.	Natural gas would be	
wasted on these Lots.	Γ 0	0	
PROPERTY OWNER'S PRINTED NAME, SIG			
Mary Mc Cann (Hogan)	Mittagen	// 18/2-013	
	(signature)	(date)	
_	(signature)	(date)	
· · · · · · · · · · · · · · · · · · ·	(signature)	(date)	

(signature)

(date)

NOTE: Please make sure that all the property owners of record print, sign and date this document. IF YOU HAVE MORE THAN ONE LOT PLEASE NOTE THIS ON THIS FORM WHEN YOU RETURN IT. OBJECTIONS WILL APPLY ONLY TO THOSE LOTS NAMED ON THIS FORM.

TO FILE AN OBJECTION COMPLETE THIS FORM AND RETURN IT TO THE OFFICE OF THE CITY CLERK BY THE DEADLINE, JANUARY 25, 2013, 5:00 P.M.



.

ИССЕИИ МАВУ К

HOMER, AK 99603 PO BOX 1457

and the second second

.

128

.



#### SPECIAL ASSESSMENT DISTRICT: HOMER NATURAL GAS SPECIAL ASSESSMENT DISTRICT.

I/we affirm that I/we am/are the owner(s) of the following lots in the Special Assessment District (give legal description):

 Parceli ID
 Legal Description

 17523036
 T 6S R 13W SEC 18 SEWARD MERIDIAN HM 0850032 W R BELL-MILLER SUB

 NO 2 LOT 3B-1 BLK 3
 T 6S R 13W SEC 18 SEWARD MERIDIAN HM 0850032 W R BELL-MILLER SUB

 NO 2 LOT 3B-2 BLK 3
 NO 2 LOT 3B-2 BLK 3

T/We object to the HOMER NATURAL GAS SPECIAL ASSESSMENT DISTRICT.

T/ WE OBJECT TO THE HOHER HATOINE OND OF FOLLY ADDEDONIENT DEDINET
ALTHOUGH FASSOME THAT THE HNOSAD WILL PROBABLY
Reasons/Comments: DE LUTTE REALITY, 2 SEXSE VERSONAL EXPENSE
FROM 4 NICHER & DIME-ING. SUCH AS NON-APPROVAL OF
FUISTING PROPANE GAS PIPING. FURTHER, AT LEAST ONE
APPRENTY MAY BE SUBJET TO "SLOVENING" IF THE RO
" AF ITS & ATTRAT IS BISTURALT AND AND AND LINGLE L'UF
ALREADY SUEFERED LOSS OF DRODERTY IN THE 1982 WEST HILL ROAD "IMPROVE MENT."
1000 MET HULL ROAD "IMPROVEMENT"
TYBA WODI MAL
PROPERTY OWNER'S PRINTED NAME, SIGNATURE and DATE:

	ROSALIE J. WARER Conaliceluppe (signature)	(date)
	(signature)	(date)
	(signature)	(date)
	(signature)	(date)
¥	NOTE: Please make sure that all the property owners of record document. IF YOU HAVE MORE THAN ONE LOT PLEASE NOTE TH YOU RETURN IT. OBJECTIONS WILL APPLY ONLY TO THOSE LOTS	IS ON THIS FORM WHEN
	TO FILE AN OBJECTION COMPLETE THIS FORM AND RETURN IT TO THE BY THE DEADLINE, JANUARY 25, 2013, 5:00 P.M.	OFFICE OF THE CITY CLERK

\* TOT PH 3

Ord.13-02 - E

ſ

.

· · ·

.

•

	S	$\backslash v$
( 9	X V	al
(pr	C	
( mg	SPECTAL	ASSES

#### CITY OF HOMER PROPERTY OWNER'S STATEMENT OF OBJECTION TO SPECIAL ASSESSMENT DISTRICT

PECIAL ASSESSMENT DISTRICT: HOMER NATURAL GAS SPECIAL ASSESSMENT DISTRICT.

I/we affirm that I/we am/are the owner(s) of the following lots in the Special Assessment District (give legal description):

	1261669140	Lega DES TICION
< /	17524192	T 6S R 14W SEC 24 Seward Meridian HM 2002052 LILLIAN WALLI ESTATE BAYBERRY
$\mathbf{\nabla}$		HOLLOW ADDN LOT 11

X I/We object to the HOMER NATURAL GAS SPECIAL ASSESSMENT DISTRICT. Reasons/Comments: THE COST OF THIS PROJECT VERSUS THE UN CERTAIN AVAILIBITY OF NATURAL GAS IN THE DISTANT FUTURE DOESN'T ADD UP TO BEING BENEFICIAL TO ME. ALTHOUGH I MIGHT HAVE TO PAY FOR IT, I'LL NEVER USE IT.

PROPERTY OWNER'S PRINTED NAME, SIGNATUR Michael T. Sampun	E and DATE:	1/24/13
	(signature)	(date)
	(signature)	(date)
	()	()
	(signature)	(date)
	(signature)	(date)

NOTE: Please make sure that all the property owners of record print, sign and date this document. IF YOU HAVE MORE THAN ONE LOT PLEASE NOTE THIS ON THIS FORM WHEN YOU RETURN IT. OBJECTIONS WILL APPLY ONLY TO THOSE LOTS NAMED ON THIS FORM.

TO FILE AN OBJECTION COMPLETE THIS FORM AND RETURN IT TO THE OFFICE OF THE CITY CLERK BY THE DEADLINE, JANUARY 25, 2013, 5:00 P.M.

> City of Homer Office of the City Clerk 491 E. Pioneer Avenue Homer, Alaska 99603

JAN 24 2013 AM11:35 /

HOWER, AK 99603 3625 WEST HILL RD

· · ·

• •.

•••

SAMPSON MICHAEL T



Ord.13-02 - E

		\$	PROPER	OF HOMER RTY OWNER'S OF OBJECTION SESSMENT DISTRICT	JAN 2 2 nor	
	SPECIAL AS	SESSMENT DISTR	ICT: HOMER NAT	URAL GAS SPECIAL A	SSESSMENT DISTRIC	r. 🏭
		that I/we am/are lescription):	the owner(s) of	the following lots in th	e Special Assessment O	istrict
	Parcel ID		A CONTRACTOR L	egal Description		
V		T 6S R 13W SEC 10 LOT 8A	19 SEWARD M	ERIDIAN HM 20060	60 FOREST GLEN SU	BNO
		object to the HO mments: <u>In Equil</u> <u>Mesidential</u> H will fund	able assessment lots. line owned	as special assesse a <u>l large commer</u> by private enter	MENT DISTRICT. Mal entitie page a prese (Eastar)	<u>annl</u> ac
	- 5/griall	ant ethy de l	et (12 judles	<u>(</u> ]		A HERE
	- high co	st for limeor	overs to conv	ent vs. sauThgs	recapment -	~~~~~~~~~~~~~~~~~~~~~~~~~~~~~~~~~~~~~~~
	RROPERTY C	WNER'S PRINTED	NAME, SIGNATUR	REnand(DATE:	t i	
,	Audrey-	I. Morris	C&u	den bein	1 14 13	
	$\bigcirc$			(STORALLAITE)	(date) /	
				(signature)	(date)	
				(signature)	(date)	
				(signature)	(date)	

NOTE: Please make sure that all the property owners of record print, sign and date this document. IF YOU HAVE MORE THAN ONE LOT PLEASE NOTE THIS ON THIS FORM WHEN YOU RETURN IT. OBJECTIONS WILL APPLY ONLY TO THOSE LOTS NAMED ON THIS FORM.

TO FILE AN OBJECTION COMPLETE THIS FORM AND RETURN IT TO THE OFFICE OF THE CITY CLERK BY THE DEADLINE, JANUARY 25, 2013, 5:00 P.M.

- predicted gas shortage for current customors - will we come up short? or face significant cost I due to supply/demand

PO BOX 2233 POMER, AK 99603

.

( YERGUA SIRROM



C.V. -

.....

#### CITY OF HOMER PROPERTY OWNER'S

STATEMENT OF OBJECTION

JAN 25 2013 PM04:41

TO SPECIAL ASSESSMENT DISTRICT

#### SPECIAL ASSESSMENT DISTRICT: HOMER NATURAL GAS SPECIAL ASSESSMENT DISTRICT.

I/we affirm that I/we am/are the owner(s) of the following lots in the Special Assessment District (give legal description):

 Parcel ID
 Legal Description

 17529029
 T 6S R 14W SEC 14 SEWARD MERIDIAN HM 0780010 MOUNTAIN PARK SUB

 17529068
 BLK 2 TRACT A

 T 6S R 14W SEC 13 & 14 SEWARD MERIDIAN HM 2008099 MOUNTAIN PARK

 SUB HIGHLAND ADDN LOT 4-A BLOCK 1

🔀 I/We object to the HOMER NATURAL GAS SPECIAL ASSESSMENT DISTRICT.

Reasons/Comments: 100 mu	st bote out Cor	iscience Deve the	uk
renewaple energy + C	ouseheration ale	the best solute	Tie
for every because of	the heals seriou	s theat goa	lan
		Warmin are a	
	5-0-	over	J.
PROPERTY OWNER'S PRINTED NAME, S	IGNATURE and DATE:		ノ
ROBERTA KIGHLANT	S Roberto Arhle	wh 1-24-13	
2	(signaturé)	(date)	
Robert abelisald	(signature)	<u>/-こイー13</u> (date)	
	(signature)	(date)	
	(signature)	(date)	

NOTE: Please make sure that all the property owners of record print, sign and date this document. IF YOU HAVE MORE THAN ONE LOT PLEASE NOTE THIS ON THIS FORM WHEN YOU RETURN IT. OBJECTIONS WILL APPLY ONLY TO THOSE LOTS NAMED ON THIS FORM.

TO FILE AN OBJECTION COMPLETE THIS FORM AND RETURN IT TO THE OFFICE OF THE CITY CLERK BY THE DEADLINE, JANUARY 25, 2013, 5:00 P.M.

Serious threat with the Continued usery "Fossil Faels" Que also think this is a big hisk & mancially with the predicted shortoge of gas we think the flice of zas will pise + decrease the expicted savings. "Dis will cause some people with multiples lots financial handship - they coul possibily close their property if they can't appoint the assessment. Sphere is also the failiness issue in regards to large) eppensive homes paying the same as a vacant lot. (6) Then there is the issue of land values I because of improvement to property, thus I takes. (1) The Cost of book up + appliance Change is going to be difficult for some (8) Cheep. In every encourages Continued waste. We understand the large people buildings + business would to be efit financially & somewhat enviro mentally in the short termy (though gas is still a dirty how 5400 HOW Store than Coal + and - Start bossil fuel; it is pust cleaner than Coal + and - Start fossil fuel; it is pust cleaner than Coal + and - Start We think Howen should be a leader in becoming a Cheative "green" town , Reassemble the "Climate Change" Community + start the phocess Jou Clean, perewable energy »



JAN 25 2013 PM04:42

TO SPECIAL ASSESSMENT DISTRICT

#### SPECIAL ASSESSMENT DISTRICT: HOMER NATURAL GAS SPECIAL ASSESSMENT DISTRICT.

I/we affirm that I/we am/are the owner(s) of the following lots in the Special Assessment District (give legal description):

 Parcel ID
 Legal Description

 17529029
 T 6S R 14W SEC 14 SEWARD MERIDIAN HM 0780010 MOUNTAIN PARK SUB

 17529068
 BLK 2 TRACT A

 T 6S R 14W SEC 13 & 14 SEWARD MERIDIAN HM 2008099 MOUNTAIN PARK

 SUB HIGHLAND ADDN LOT 4-A BLOCK 1

I/We object to the HOMER NATURAL GAS SPECIAL ASSESSMENT DISTRICT.

"Same as previous Comments. Reasons/Comments: \_ PROPERTY OWNER'S PRINTED NAME, SIGNATURE and DATE: chland 1-24-13 ROBERTA XighLAND

	(Signature)	(date)	
Robert Grenbald	nobert Orchifold	1-2.4-18	
	(signature)	(date)	
	(signature)	(date)	

(signature)

(date)

NOTE: Please make sure that all the property owners of record print, sign and date this document. IF YOU HAVE MORE THAN ONE LOT PLEASE NOTE THIS ON THIS FORM WHEN YOU RETURN IT. OBJECTIONS WILL APPLY ONLY TO THOSE LOTS NAMED ON THIS FORM.

TO FILE AN OBJECTION COMPLETE THIS FORM AND RETURN IT TO THE OFFICE OF THE CITY CLERK BY THE DEADLINE, JANUARY 25, 2013, 5:00 P.M.



ARCHIBALD ROBERT E & HIGHLAND ROBERTA K

HOWER, AK 99603 PO BOX 2460

.

TO SPECIAL ASSESSMENT DISTRICT

JAN 25 2013 PM04:42

#### SPECIAL ASSESSMENT DISTRICT: HOMER NATURAL GAS SPECIAL ASSESSMENT DISTRICT.

I/we affirm that I/we am/are the owner(s) of the following lots in the Special Assessment District (give legal description):

Parcel ID	Legal Descripti	on			
	T 6S R 14W SEC 13 & 14 SEWARD MERIDIAN SUB HIGHLAND ADDN LOT 4-A BLOCK 1	НМ	2008099	MOUNTAIN	PARK

**I/We object to the HOMER NATURAL GAS SPECIAL ASSESSMENT DISTRICT.** 

ANNUERIO PRIVITER MANEL OT

Same as pleavous Comments Reasons/Comments:

	HLAND Roberts Ac	bland 1-24-13
1 <u>-v-</u> A	(signature)	(date)
Robert Anchibald	Ropert Orchipped	1-21-18
	(signature)	(date)
	(signature)	(date)

(signature)

(date)

NOTE: Please make sure that all the property owners of record print, sign and date this document. IF YOU HAVE MORE THAN ONE LOT PLEASE NOTE THIS ON THIS FORM WHEN YOU RETURN IT. OBJECTIONS WILL APPLY ONLY TO THOSE LOTS NAMED ON THIS FORM.

TO FILE AN OBJECTION COMPLETE THIS FORM AND RETURN IT TO THE OFFICE OF THE CITY CLERK BY THE DEADLINE, JANUARY 25, 2013, 5:00 P.M.



ı.

.

НІСНГАИD КОВЕКТА К & АКСНІВАГD КОВЕКТ Е

-

PO BOX 2460 PO BOX 2460 ۰

JAN 25 2013 PM04:42

TO SPECIAL ASSESSMENT DISTRICT

#### SPECIAL ASSESSMENT DISTRICT: HOMER NATURAL GAS SPECIAL ASSESSMENT DISTRICT.

I/we affirm that I/we am/are the owner(s) of the following lots in the Special Assessment District (give legal description):

Parcel ID Legal Description

17529068 T 6S R 14W SEC 13 & 14 SEWARD MERIDIAN HM 2008099 MOUNTAIN PARK SUB HIGHLAND ADDN LOT 4-A BLOCK 1

🛛 I/We object to the HOMER NATURAL GAS SPECIAL ASSESSMENT DISTRICT.

Same as pheerious Reasons/Comments: \_\_\_\_

PROPERTY OWNER'S PRINTED NAME, SIGNATURE and DATE:

۰,

lavis FLLAND (signature) (date) ropert Orchil 1-21-12 Robert archipala (signature) (date) (signature) (date)

(signature)

(date)

NOTE: Please make sure that all the property owners of record print, sign and date this document. IF YOU HAVE MORE THAN ONE LOT PLEASE NOTE THIS ON THIS FORM WHEN YOU RETURN IT. OBJECTIONS WILL APPLY ONLY TO THOSE LOTS NAMED ON THIS FORM.

TO FILE AN OBJECTION COMPLETE THIS FORM AND RETURN IT TO THE OFFICE OF THE CITY CLERK BY THE DEADLINE, JANUARY 25, 2013, 5:00 P.M.

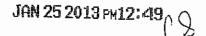


#### АТЯЗВОЯ ОИАЛНЭНИ & ЭТЯЗВОЯ ОЛАВІНСЯА

HOWER, AK 99603 PO BOX 2460

.

•



TO SPECIAL ASSESSMENT DISTRICT

### SPECIAL ASSESSMENT DISTRICT: HOMER NATURAL GAS SPECIAL ASSESSMENT DISTRICT.

I/we affirm that I/we am/are the owner(s) of the following lots in the Special Assessment District (give legal description):

Parcel ID			Legal Descr	iption		
17530001	L T 6S R 13W	SEC 19 SEWARD I	MERIDIAN H	M 0780047	RIDGEVIEW	ACRES SUB
		e HOMER NATURA				
Reasons/C	omments:	) no long ter	rm zas su	pply cont	rad 2)	Enstar
should	pay for	) no long ter - trunk 11	ne 3) 5t	ite + K	P.B. funds	should
help r	ead-ents w	conversion c	osts lacce	s ( 🐨		
	•		l l	- NC		
PROPERTY	OWNER'S PRI	NTED NAME, SIGNAT	URE and DATE	:	/ 1	
Bob S	havelson	14/100		1	124/13	
			(signature	e) /	(date)	
Mirand	a Weiss	hel	Mis.	(	24/13	
			(signature	2)	(date)	
			(signature	;)	(date)	
			(signature	e)	(date)	

NOTE: Please make sure that all the property owners of record print, sign and date this document. IF YOU HAVE MORE THAN ONE LOT PLEASE NOTE THIS ON THIS FORM WHEN YOU RETURN IT. OBJECTIONS WILL APPLY ONLY TO THOSE LOTS NAMED ON THIS FORM.

TO FILE AN OBJECTION COMPLETE THIS FORM AND RETURN IT TO THE OFFICE OF THE CITY CLERK BY THE DEADLINE, JANUARY 25, 2013, 5:00 P.M.

> City of Homer Office of the City Clerk 491 E. Pioneer Avenue Homer, Alaska 99603 Ord. 13-02 - E



HOWER, AK 99603 PO BOX 1498

IL W TREADA NORLEVAHS

.



.

TO SPECIAL ASSESSMENT DISTRICT

### SPECIAL ASSESSMENT DISTRICT: HOMER NATURAL GAS SPECIAL ASSESSMENT DISTRICT.

I/we affirm that I/we am/are the owner(s) of the following lots in the Special Assessment District (give legal description):

### Percel ID Legal Description

17530010 T 6S R 13W SEC 19 SEWARD MERIDIAN HM 0780047 RIDGEVIEW ACRES SUB LOT 18

**Ⅳ** I/We object to the HOMER NATURAL GAS SPECIAL ASSESSMENT DISTRICT.

nct Tile പ്പാ Reasons/Comments:

PROPERTY OWNER'S PRINTED NAME, SIGNATURE and DATE:

Brandy super	Brandy 3 Super	1-24-2012
	(signature)	(date)
Michael D. Super	Michael D-Super	1/24/2013
	(signature)	(date)
	(signature)	(date)
	(signature)	(date)

NOTE: Please make sure that all the property owners of record print, sign and date this document. IF YOU HAVE MORE THAN ONE LOT PLEASE NOTE THIS ON THIS FORM WHEN YOU RETURN IT. OBJECTIONS WILL APPLY ONLY TO THOSE LOTS NAMED ON THIS FORM.

TO FILE AN OBJECTION COMPLETE THIS FORM AND RETURN IT TO THE OFFICE OF THE CITY CLERK BY THE DEADLINE, JANUARY 25, 2013, 5:00 P.M.

> City of Homer Office of the City Clerk 491 E. Pioneer Avenue Homer, Alaska 99603 Ord. 13-02 - E



ł

· .

.

.

ро вох 2991 ро вох 2991

;

3

C YONAAB ABAUD

146

### CITY OF HOMER PROPERTY OWNER'S

ι·

STATEMENT OF OBJECTION

TO SPECIAL ASSESSMENT DISTRICT

### SPECIAL ASSESSMENT DISTRICT: HOMER NATURAL GAS SPECIAL ASSESSMENT DISTRICT.

I/we affirm that I/we am/are the owner(s) of the following lots in the Special Assessment District (give legal description):

Parcel	D		Legal De	scription				
175300	10 T 6S R 13 LOT 18	W SEC 19 SEWA	RD MERIDIAN	HM 0780	0047 RIC	OGEVIEW	ACRES	SUB
<u>کر ترہ</u>	Ve object to	the HOMER NATU	IRAL GAS SPEC		SSMENT			
		I do not ne ay for an as						eed,
	Y OWNER'S P D, Super	RINTED NAME, SIG	SNATURE and D			24  20	13	
Brai	rdyJ.Suf	20	(signat Barad (signat		per_	date) 1/2 date)	4/20	<u>प</u> र्

(signature)

(date)

(signature)

(date)

NOTE: Please make sure that all the property owners of record print, sign and date this document. IF YOU HAVE MORE THAN ONE LOT PLEASE NOTE THIS ON THIS FORM WHEN YOU RETURN IT. OBJECTIONS WILL APPLY ONLY TO THOSE LOTS NAMED ON THIS FORM.

TO FILE AN OBJECTION COMPLETE THIS FORM AND RETURN IT TO THE OFFICE OF THE CITY CLERK BY THE DEADLINE, JANUARY 25, 2013, 5:00 P.M.

> City of Homer Office of the City Clerk 491 E. Pioneer Avenue Homer, Alaska 99603 Ord. 13-02 - E



•

148

21 . . . ` . -- -- • \*

.

HOWER, AK 99603 PO BOX 2991

SUPER MICHAEL D

. .

### CITY OF HOMER PROPERTY OWNER'S STATEMENT OF OBJECTION TO SPECIAL ASSESSMENT DISTRICT

JAN 25 2013 AM08:32

### SPECIAL ASSESSMENT DISTRICT: HOMER NATURAL GAS SPECIAL ASSESSMENT DISTRICT.

v

I/we affirm that I/we am/are the owner(s) of the following lots in the Special Assessment District (give legal description):

Parcel ID			Legal Descript	lon		0.15 · · · ·
7530032	T 6S R 13W S LOT 32	EC 19 SEWARD I	MERIDIAN HM	0780047	RIDGEVIEW	ACRES SUB
I/We	object to the H	IOMER NATURA	GAS SPECIAL	ASSESSME		•
easons/Co	mments: <u>W</u>	e are an - too "Cost" pro t comed b	"Au electric	- "hon	net will	not be
Car	rverting -	- too "Cost" pro	hibitive	We a	are als	0 of the
0 00 7	5 \$66 - 1	F. comed 6	i a hai	Iship .	for US.	¥
age .					<u> </u>	
		ED NAME, SIGNAT				
PAUL	L Tryg.	Stad Trygsfedx	Pun Zny	×1.	1/25/2	013
5		<u> </u>	(signature)	. 1 .	(date)	
Jylvia	Mancine	Ingsted X	uporer Norcer	eduggstr.	2 1/25/2	013
			(signature)		(date)	
			(signature)		(date)	

NOTE: Please make sure that all the property owners of record print, sign and date this document. IF YOU HAVE MORE THAN ONE LOT PLEASE NOTE THIS ON THIS FORM WHEN YOU RETURN IT. OBJECTIONS WILL APPLY ONLY TO THOSE LOTS NAMED ON THIS FORM.

TO FILE AN OBJECTION COMPLETE THIS FORM AND RETURN IT TO THE OFFICE OF THE CITY CLERK BY THE DEADLINE, JANUARY 25, 2013, 5:00 P.M.

> City of Homer Office of the City Clerk 491 E. Pioneer Avenue Homer, Alaska 99603



.

-

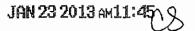
.1

.

Ord.13-02 - E

TRYGSTAD PAUL L & SYLVIA FRANCINE

HOWER, AK 99603 PO BOX 3630



TO SPECIAL ASSESSMENT DISTRICT

### SPECIAL ASSESSMENT DISTRICT: HOMER NATURAL GAS SPECIAL ASSESSMENT DISTRICT.

I/we affirm that I/we am/are the owner(s) of the following lots in the Special Assessment District (give legal description):

Parcel ID				Legal De	scrip	tion -		
	T 6S R 13W LOT 29	SEC 19 9	SEWARD	MERIDIAN	нм	0780047	RIDGEVIEW	ACRES SUB
ſ								

**I/We object to the HOMER NATURAL GAS SPECIAL ASSESSMENT DISTRICT.** 

Reasons/Comments: is war G Arde QNS SARS ∕Q,

PROPERTY OWNER'S PRINTED NAME, SIGNATURE and DATE:

r

_CeiLC. Mancheste	(signature)	hanchaster (date)	<u>l-23-13</u>
	(signature)	(date)	
	(signature)	(date)	
	(signature)	(date)	

NOTE: Please make sure that all the property owners of record print, sign and date this document. IF YOU HAVE MORE THAN ONE LOT PLEASE NOTE THIS ON THIS FORM WHEN YOU RETURN IT. OBJECTIONS WILL APPLY ONLY TO THOSE LOTS NAMED ON THIS FORM.

TO FILE AN OBJECTION COMPLETE THIS FORM AND RETURN IT TO THE OFFICE OF THE CITY CLERK BY THE DEADLINE, JANUARY 25, 2013, 5:00 P.M.

> City of Homer Office of the City Clerk 491 E. Pioneer Avenue Homer, Alaska 99603 Ord 13-02 - E



MANCHESTER CEIL CAROLE

HOMER, AK 99603 PO BOX 1651

TO SPECIAL ASSESSMENT DISTRICT

JAN 24 2013 PM03:08

### SPECIAL ASSESSMENT DISTRICT: HOMER NATURAL GAS SPECIAL ASSESSMENT DISTRICT.

Parcel ID Legal Description

17701003 T 6S R 13W SEC 17 SEWARD MERIDIAN HM S1/2 NW1/4

I/we affirm that I/we am/are the owner(s) of the following lots in the Special Assessment District (give legal description):

I/逊e object to the HOMER NATURAL (	GAS SPECIAL ASSESSMEN	IT DISTRICT.
Reasons/Comments: <u>This</u> 'Lot" is a		
homesterd parcel, totally		
and comprising approx	imately 7570 b	huff. I am_
gameans old and see no no	sibility that a	as to this parcel
gaycan ald and see no po would ever benefit me!	( If the gas even gets	there !)
PROPERTY OWNER'S PRINTED NAME, SIGNATU		
MARGARET S. ANDERSON Marg	met S: anderson	1-24-13
	(signature)	(date)
	<u> </u>	
	(signature)	(date)

(signature)	(date)	
 (signature)	(date)	
 (signature)	(date)	

NOTE: Please make sure that all the property owners of record print, sign and date this document. IF YOU HAVE MORE THAN ONE LOT PLEASE NOTE THIS ON THIS FORM WHEN YOU RETURN IT. OBJECTIONS WILL APPLY ONLY TO THOSE LOTS NAMED ON THIS FORM.

TO FILE AN OBJECTION COMPLETE THIS FORM AND RETURN IT TO THE OFFICE OF THE CITY CLERK BY THE DEADLINE, JANUARY 25, 2013, 5:00 P.M.

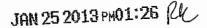
> City of Homer Office of the City Clerk 491 E. Pioneer Avenue Homer, Alaska 99603 Ord 13-02 - E



### ТЭЯАЭЯАМ ИОЗЯЭДИА

HOWER, AK 99603 PO BOX 115

`



TO SPECIAL ASSESSMENT DISTRICT

### SPECIAL ASSESSMENT DISTRICT: HOMER NATURAL GAS SPECIAL ASSESSMENT DISTRICT.

I/we affirm that I/we am/are the owner(s) of the following lots in the Special Assessment District (give legal description):

Parcel ID Legal Description

17701055 T 6S R 13W SEC 17 SEWARD MERIDIAN HM 0800074 BAYVIEW GARDENS SUB ADDN NO 3 LOT 6 BLK 9

I/We object to the HOMER NATURAL GAS SPECIAL ASSESSMENT DISTRICT.

Reasons/Comments: Disapprove of Council's method ations to to assure approval for lack of disapproval). Gas the cost on to it's customers. Ai outweigh the cost of infrastructure walgas supplies cost prohibitive for many property owners. PROPERTY OWNER'S PRINTED NAME, SIGNATURE and DATE: Frances (date)

	(signature)	(date)	
	(signature)	(date)	
•			
	(signature)	(date)	

NOTE: Please make sure that all the property owners of record print, sign and date this document. IF YOU HAVE MORE THAN ONE LOT PLEASE NOTE THIS ON THIS FORM WHEN YOU RETURN IT. OBJECTIONS WILL APPLY ONLY TO THOSE LOTS NAMED ON THIS FORM.

TO FILE AN OBJECTION COMPLETE THIS FORM AND RETURN IT TO THE OFFICE OF THE CITY CLERK BY THE DEADLINE, JANUARY 25, 2013, 5:00 P.M.

> City of Homer Office of the City Clerk 491 E. Pioneer Avenue Homer, Alaska 99603

HOMER, AK 99603 PO BOX 3247

MURPHEY FRANCES L

.



TO SPECIAL ASSESSMENT DISTRICT

### SPECIAL ASSESSMENT DISTRICT: HOMER NATURAL GAS SPECIAL ASSESSMENT DISTRICT.

I/we affirm that I/we am/are the owner(s) of the following lots in the Special Assessment District (give legal description):

Parcel ID		法法法法的法法	Legal De	escription		No Antonio Anto
17702050	T 6S R 13W TRACT A			N HM 0830078		
Reasons/Co	<b>object to the</b> mments: <u>)</u>	HOMER NA	TURAL GAS SPE	VING FOR? When then ing Endan	ENT DISTRIC What gu	T.
as sho	w price	tor ga Why ar	e we giv	ing Enstal	<u>e this</u>	1 n Frastrich
When p handl	DUBLIC MO led poor	nay has	spont? 7 at is Ens	THIS PROCES	s has e	UCH
		•	SIGNATURE and D			
MAREN	B. Benn	ett	Maun B / (signa	<u>Simult</u> ture)	(date)	24,2013
			(signa	ture)	(date)	
			(signa	ture)	(date)	
			(signa	ture)	(date)	

NOTE: Please make sure that all the property owners of record print, sign and date this document. IF YOU HAVE MORE THAN ONE LOT PLEASE NOTE THIS ON THIS FORM WHEN YOU RETURN IT. OBJECTIONS WILL APPLY ONLY TO THOSE LOTS NAMED ON THIS FORM.

TO FILE AN OBJECTION COMPLETE THIS FORM AND RETURN IT TO THE OFFICE OF THE CITY CLERK BY THE DEADLINE, JANUARY 25, 2013, 5:00 P.M.

> City of Homer Office of the City Clerk 491 E. Pioneer Avenue Homer, Alaska 99603



в изядм ттэиизв

**НОМЕР, АК 99603** PO BOX 3582

.

.

, -- - - -. . . .

. . . ÷ . .. -.

.

.

.

· .

.

.

.

· · · ·

.

•

158

JAN 24 2013 PM03:08

TO SPECIAL ASSESSMENT DISTRICT

### SPECIAL ASSESSMENT DISTRICT: HOMER NATURAL GAS SPECIAL ASSESSMENT DISTRICT.

I/we affirm that I/we am/are the owner(s) of the following lots in the Special Assessment District (give legal description):

Parcel ID Legal Description T 6S R 13W SEC 17 SEWARD MERIDIAN HM PORTION N1/2 NE1/4 SW1/4 02051 LYING S OF TR A ANDERSON 1983 ADDN & W OF KACHEMAK WAY 17702090 06S R 13W SEC 17 SEWARD MERIDIAN HM 2011017 ANDERSON 2011 SUBD LOT 1 T 06S R 13W SEC 17 SEWARD MERIDIAN HM 2011017 ANDERSON 2011 SUBD 7722003 SOL ゎ BRUHNER T 6S R 13W SEC 20 SEWARD MERIDIAN HM 0000301 GLACIER VIEW SUB NO A SUPPLEMENTAL PLAT LOT 9 BLK 3 <del>7-65 R</del> 13W SEC 17 SEWARD MERIDIAN HM 0730552 ANDERSON 1973 SUB LOT 2 BLK 5 I/Me object to the HOMER NATURAL GAS SPECIAL ASSESSMENT DISTRICT. Reasons/Comments: \_ mostly undercloped land, I do not plan touse edicknowy " istrict Rait city. provement district "is to get an improvem dfor needed ! "what is ENSTAR Daying for ?? It to when PROPERTY OWNER'S PRINTED NAME, SIGNATURE and DATE: asgaret S. anderson 1-24-13 MARGARET S. ANDERSON (signature) (date) (signature) (date) (signature) (date) (signature) (date)

# NOTE: Please make sure that all the property owners of record print, sign and date this document. IF YOU HAVE MORE THAN ONE LOT PLEASE NOTE THIS ON THIS FORM WHEN YOU RETURN IT. OBJECTIONS WILL APPLY ONLY TO THOSE LOTS NAMED ON THIS FORM.

TO FILE AN OBJECTION COMPLETE THIS FORM AND RETURN IT TO THE OFFICE OF THE CITY CLERK BY THE DEADLINE, JANUARY 25, 2013, 5:00 P.M. Office of the City Clerk 491 E. Pioneer Avenue Homer, Alaska 99603

. ..

Ø

.,

. . ....

1. mai 115 PC -116 Thi

## CITY OF HOMER PROPERTY OWNER'S

STATEMENT OF OBJECTION

TO SPECIAL ASSESSMENT DISTRICT

JAN 25 2013 PM12:36

SPECIAL ASSESSMENT DISTRICT: HOMER NATURAL GAS SPECIAL ASSESSMENT DISTRICT.

I/we affirm that I/we am/are the owner(s) of the following lots in the Special Assessment District (give legal description):

 Parcel ID
 Legal Description

 17707042
 T 6S R 13W SEC 20 SEWARD MERIDIAN HM 0830072 PIONEER VISTAS SUB

 UNIT 8 AMD LOT 11 BLK 1

I/We object to the HOMER NATURA	L GAS SPECIAL ASS	ESSMENT DISTRICT.
Reasons/Comments: We feel the	City of Home	and it's property auners
Reasons/Comments: We feel the Should not subsidize Enstar	natural gas co	mpany with taxpayer
money to install /outfit nat	ural gas lines	throughout the city.
money to install foutfit nat This funding process should	be left up to	private business not
	tax	payer funded.
PROPERTY OWNER'S PRINTED NAME, SIGNAT	URE and DATE:	,
David Shlaly		1/24/12
	(signature)	(date)
Moren Allaly		1/24/13
	(signature)	(date)
	(signature)	(date)
	(signature)	(date)

NOTE: Please make sure that all the property owners of record print, sign and date this document. IF YOU HAVE MORE THAN ONE LOT PLEASE NOTE THIS ON THIS FORM WHEN YOU RETURN IT. OBJECTIONS WILL APPLY ONLY TO THOSE LOTS NAMED ON THIS FORM.

TO FILE AN OBJECTION COMPLETE THIS FORM AND RETURN IT TO THE OFFICE OF THE CITY CLERK BY THE DEADLINE, JANUARY 25, 2013, 5:00 P.M.

> City of Homer Office of the City Clerk 491 E. Pioneer Avenue Homer, Alaska 99603 Ord. 13-02 - E

HOWER, AK 99603 212 LEE DR .,'

A NARAK & GIVAG YJAHR



·

### SPECIAL ASSESSMENT DISTRICT: HOMER NATURAL GAS SPECIAL ASSESSMENT DISTRICT.

I/we affirm that I/we am/are the owner(s) of the following lots in the Special Assessment District (give legal description):

 Parcel ID
 Legal Description

 17709201 T 6S R 13W SEC 20 SEWARD MERIDIAN HM 0000301 - RS GLACIER VIEW SUB

 NO 1 SUPPLEMENTAL PLAT LOT 4 BLK 1

 JAN 24 2013 PM12:59

### I/We object to the HOMER NATURAL GAS SPECIAL ASSESSMENT DISTRICT.

We are opposed to the City of Homer helping Enstar fund this project. We think that this is a project that should be managed and funded by Enstar at its own risk. We do not think that the city should be involved in any aspect of the management of this project. We object to the method used to get the public input on this issue by stating that "Lack of an objection will be viewed as support for the project." We think this is confusing and is worded in such a way as to insure that the SAD will be established without an adequate referendum on the issue. We think it is wrong to force property owners to pay for a project that they may not want or need. We are very concerned about clearly documented projected serious shortfalls in the gas supply for the south-central region based upon studies published by Petrotechnical Resources of Alaska and paid for by Enstar among other entities. We are also concerned about the city having no clearly identified plan for financing the repayment of a bond to build the distribution system if repayment needs to begin before any assessment funds are received.

_	SN1 -	
FRANCO VENUTI	Deflarer	01/23/2013
	(signature)	(date)
CAROLINE VENUTI	Carolin Venuti	01/23/2013
	(signature)	(date)
	(signature)	(date)

NOTE: Please make sure that all the property owners of record print, sign and date this document. IF YOU HAVE MORE THAN ONE LOT PLEASE NOTE THIS ON THIS FORM WHEN YOU RETURN IT. OBJECTIONS WILL APPLY ONLY TO THOSE LOTS NAMED ON THIS FORM.

TO FILE AN OBJECTION COMPLETE THIS FORM AND RETURN IT TO THE OFFICE OF THE CITY CLERK BY THE DEADLINE, JANUARY 25, 2013, 5:00 P.M.

> City of Homer Office of the City Clerk 491 E. Pioneer Avenue Homer, Alaska 99603

Ord.13-02 - E

### 2013-01-22 10:19 CITY CLERK'S OFFICE

l

#### CITY OF HOMER PROPERTY OWNER'S

JAN 25 2013 PM12:3

STATEMENT OF OBJECTION

TO SPECIAL ASSESSMENT DISTRICT

### SPECIAL ASSESSMENT DISTRICT: HOMER NATURAL GAS SPECIAL ASSESSMENT DISTRICT.

I/we affirm that I/we am/are the owner(s) of the following lots in the Special Assessment District (give legal description):

Parcel ID		Legal Description					
17710114	T 65 R 13W SEC 2 2 REPLAT BLOCKS			0740847	GLACIER VIEW	SUB NC	
/ <b>v</b>	object to the HOM	IER NATURAL GAS	S SPECIAL	ASSESSME	NT DISTRICT.		
leasons/Co	mments:			E			
						•••,	
$\bigcirc$	owner's printed n V HUNT	AME, SIGNATURE	and DATE:	1	01/22/13	2	
KANIS	<u>ү</u>		(signature)		(date)	<u> </u>	
Vac ++ e	D. Hunt	Lun otte	ND. blu	nt	1/22/13		
T			(signature)		(date)		
			(signature)		(date)		
			(signature)		(date)		

NOTE: Please make sure that all the property owners of record print, sign and date this document. IF YOU HAVE MORE THAN ONE LOT PLEASE NOTE THIS ON THIS FORM WHEN YOU RETURN IT. OBJECTIONS WILL APPLY ONLY TO THOSE LOTS NAMED ON THIS FORM.

TO FILE AN OBJECTION COMPLETE THIS FORM AND RETURN IT TO THE OFFICE OF THE CITY CLERK BY THE DEADLINE, JANUARY 25, 2013, 5:00 P.M.

> City of Homer Office of the City Clerk 491 E. Pioneer Avenue Homer, Alaska 99603

> . .

· · · · · · · · · ·

.

•

.



HUNT RANDY & LYNETTE D

.

516 S PRICKLY PEAR DR GLOBE, AZ 85501

.

•

· ·

"

## **Office of the City Clerk**

Jo Johnson, CMC, City Clerk Mellssa Jacobsen, CMC, Deputy City Clerk II Rence Krause, CMC, Deputy City Clerk I



491 E. Pioneer Avenue Homer, Alaska 99603 (907) 235-3130 (907) 235-8121 ext: 2224, 2226, or 2227 Fax: (907) 235-3143 Email: clerk@ci.homer.ak.us

# Fax Transmittal

TO:	Randy & Lynette Hunt	2 (1
FROM:	Jo Johnson, City Clerk	John
DATE:	January 22, 2013	/ •
	•	

SUBJECT: Statement of Objection – Natural Gas Special Assessment District

NO. OF PGS: 3, including cover sheet

Please read the instructions carefully. The Statement of Objection must be returned by January 25, 2013 at 5:00 p.m. Only original signatures will be accepted.

Please mail both pages.

Thank you.

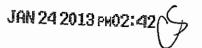
· • •

the second s

and a start of the second s A start second second

· · · · ·

.



TO SPECIAL ASSESSMENT DISTRICT

### SPECIAL ASSESSMENT DISTRICT: HOMER NATURAL GAS SPECIAL ASSESSMENT DISTRICT.

I/we affirm that I/we am/are the owner(s) of the following lots in the Special Assessment District (give legal description):

Parcel IDLegal Description17710214T 6S R 13W SEC 20 SEWARD MERIDIAN HM 0740847 GLACIER VIEW SUB NO<br/>2 REPLAT BLOCKS 8 9 & 10 LOT 17 BLK 9

**I/We object to the HOMER NATURAL GAS SPECIAL ASSESSMENT DISTRICT.** 

Reasons/Comments: We strongly oppose the gas line and are very pleased with our current utilites. We do not wish to be hooked up to the gas line and will not be purchasing new appliances in exchange for the ones we are currently relying on we also believe the cost of the gas line will not fit into our budget and would rather not be burdend by it.

PROPERTY OWNER'S PRINTED NAME, SIGNATURE and DATE:

arth	: ANthony Gilliam	24 Jan 2013
	(signature)	(date)
Beth Milliam	Beth Gilliam	Jan 24, 2013
	(signature)	(date)
,	(signature)	(date)
	(signature)	(date)

NOTE: Please make sure that all the property owners of record print, sign and date this document. IF YOU HAVE MORE THAN ONE LOT PLEASE NOTE THIS ON THIS FORM WHEN YOU RETURN IT. OBJECTIONS WILL APPLY ONLY TO THOSE LOTS NAMED ON THIS FORM.

TO FILE AN OBJECTION COMPLETE THIS FORM AND RETURN IT TO THE OFFICE OF THE CITY CLERK BY THE DEADLINE, JANUARY 25, 2013, 5:00 P.M.

> City of Homer Office of the City Clerk 491 E. Pioneer Avenue Homer, Alaska 99603 Ord. 13-02 - F



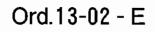
### GILLIAM ANTHONY ) & BETH A

S52 BONANZA AVE 50966 XA 99603 We strongly oppose the gas line and are very pleased with our current utilities. We do not wish to be hooked up to the gas line and will not be purchasing new appliances in exchange for ones we are currently relying on. We also believe the cost of the gas line will not fit into our budget and would rather not be burdened by it.

.

. .

JAN 24 2013 PM02:42



.

.

JAN 25 2013 PM02:11 PK

TO SPECIAL ASSESSMENT DISTRICT

### SPECIAL ASSESSMENT DISTRICT: HOMER NATURAL GAS SPECIAL ASSESSMENT DISTRICT.

I/we affirm that I/we am/are the owner(s) of the following lots in the Special Assessment District (give legal description):

Parcel ID 17710302 T 6S R 13W SEC 20 SEWARD MERIDIAN HM 0740847 GLACIER VIEW SUB NO 2 REPLAT BLOCKS 8 9 & 10 LOT 29 BLK 10

**✓** I/We object to the HOMER NATURAL GAS SPECIAL ASSESSMENT DISTRICT.

Reasons/Comments: \_\_\_\_

 $\mathbf{x}$ 

PROPERTY OWNER'S PRINTED NAME, SIGNATURE and DATE:

PAMELA BRODIE Pam	eh Brodie	JAN. 25, 2012
	(signature)	(date)
LARRY SMITH LOLA	my Durch	JAN. 25, 2013
	(signature)	(date)
	(signature)	(date)
	(signature)	(date)

NOTE: Please make sure that all the property owners of record print, sign and date this document. IF YOU HAVE MORE THAN ONE LOT PLEASE NOTE THIS ON THIS FORM WHEN YOU RETURN IT. OBJECTIONS WILL APPLY ONLY TO THOSE LOTS NAMED ON THIS FORM. THIS ONE LOT + THREE OWNED BY P. BRODIE TO FILE AN OBJECTION COMPLETE THIS FORM AND RETURN IT TO THE OFFICE OF THE CITY CLERK BY THE DEADLINE, JANUARY 25, 2013, 5:00 P.M.

City of Homer Office of the City Clerk 491 E. Pioneer Avenue Homer, Alaska 99603



i

) (\*

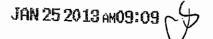
6 11

YARAD HTIME & AJEMA9 EIOOAB

HOMER, AK 99603 PO BOX 1139

•

N: 4



TO SPECIAL ASSESSMENT DISTRICT

### SPECIAL ASSESSMENT DISTRICT: HOMER NATURAL GAS SPECIAL ASSESSMENT DISTRICT.

I/we affirm that I/we am/are the owner(s) of the following lots in the Special Assessment District (give legal description):

Parcel ID		Legal Descript	ion		è (	- '
17710306 T 2	6S R 13W SEC 20 REPLAT BLOCKS 8	SEWARD MERIDIAN HM 9 & 10 LOT 25 BLK 10	0740847	GLACIER	VIEW <sup>,</sup> SUI	B NC
I/We o	bject to the HOMER	R NATURAL GAS SPECIAL	ASSESSME	NT DISTRI	ст.	
		WANT TO PAY				
エルニご	ACTPLCTN	RE, PURSUB 0	- 11	<u> </u>		
		TURSUB 0	i Terni	unve e	nergi	1—
wre	s, please.					
	-	ME, SIGNATURE and DATE:				
heistin	re. Fontaine	(11 Amta	$\sim$	1-28	5-13	
		(signature)	1	(date)	. —	
MAN J	GUCEN	(MIN/M)		1-25	-/3	
		(signature)		(date)		
		(signature)		(date)		
		(signature)		(date)		

NOTE: Please make sure that all the property owners of record print, sign and date this document. IF YOU HAVE MORE THAN ONE LOT PLEASE NOTE THIS ON THIS FORM WHEN YOU RETURN IT. OBJECTIONS WILL APPLY ONLY TO THOSE LOTS NAMED ON THIS FORM.

TO FILE AN OBJECTION COMPLETE THIS FORM AND RETURN IT TO THE OFFICE OF THE CITY CLERK BY THE DEADLINE, JANUARY 25, 2013, 5:00 P.M.

> City of Homer Office of the City Clerk 491 E. Pioneer Avenue Homer, Alaska 99603



.

.

.

.

•

## Ord.13-02 - E

HOWER, AK 99603 PO BOX 1386

GUCER OMAR JOHN & FONTAINE CHRISTENE

# JAN 25 2013 PHO2:11 A

#### CITY OF HOMER PROPERTY OWNER'S STATEMENT OF OBJECTION

TO SPECIAL ASSESSMENT DISTRICT

#### SPECIAL ASSESSMENT DISTRICT: HOMER NATURAL GAS SPECIAL ASSESSMENT DISTRICT.

I/we affirm that I/we am/are the owner(s) of the following lots in the Special Assessment District (give legal description):

Parcel IDLegal Description17710316T 6S R 13W SEC 20 SEWARD MERIDIAN HM 0740847 GLACIER VIEW SUB NO<br/>2 REPLAT BLOCKS 8 9 & 10 LOT 35 BLK 1017919207T 6S R 13W SEC 21 SEWARD MERIDIAN HM 0000839 BAY VIEW SUB LOT 78<br/>T 6S R 13W SEC 21 SEWARD MERIDIAN HM 0000839 BAY VIEW SUB LOT 77

**I/We object to the HOMER NATURAL GAS SPECIAL ASSESSMENT DISTRICT.** 

Reasons/Comments: It is a difficult decision. I am concerned about the
sing cost and decreasing availability of gas, the cost of four city lots
ncluding converting one home what boiler, the fact that little
ncluding converting one home while boiler, the fact that little owntown lots like mine must subsidize larger lots owned by wealthier people, and the process of counting non-voters as "yes."
PROPERTY OWNER'S PRINTED NAME, SIGNATURE and DATE:
PAMELA BRODIE Pamela Broche JAN. 25, 2013
(signature) (date)
(signature) (date)
(signature) (date)
(signature) (date)

NOTE: Please make sure that all the property owners of record print, sign and date this document. IF YOU HAVE MORE THAN ONE LOT PLEASE NOTE THIS ON THIS FORM WHEN YOU RETURN IT. OBJECTIONS WILL APPLY ONLY TO THOSE LOTS NAMED ON THIS FORM. THESE THREE LOTS FLUS ONE OWNED JOINTHY WITH LARRY SMITH TO FILE AN OBJECTION COMPLETE THIS FORM AND RETURN IT TO THE OFFICE OF THE CITY CLERK BY THE DEADLINE, JANUARY 25, 2013, 5:00 P.M.

... . 1. ' 17 

s ite . ha a at a s 1,4 :

٠

·..'. 1

HOMER, AK 99603 PO BOX 1139

;

<u>``</u>

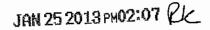
1 de

.

AJEMA9 EIGOAB



• -



TO SPECIAL ASSESSMENT DISTRICT

#### SPECIAL ASSESSMENT DISTRICT: HOMER NATURAL GAS SPECIAL ASSESSMENT DISTRICT.

I/we affirm that I/we am/are the owner(s) of the following lots in the Special Assessment District (give legal description):

	Parcel ID	Legal Description		
		T 6S R 13W SEC 20 SEWARD MERIDIAN HM 0740847 GLACIER VIEW SUB N 2 REPLAT BLK 8-10 BLOCKS 8 9 & 10 LOT 34 BLK 10		
-	🖗 I/We	object to the HOMER NATURAL GAS SPECIAL ASSESSMENT DISTRICT.		

PROPERTY OWNER'S PRINTED NAME, SIGNATURE and DATE:				
adulaide Hagale	_	1-25-13		
	(signature)	(date)		
Tobert Johnson		(-25-13		
	(signature)	(date)		
-	(signature)	(date)		
-	(signature)	(date)		

# NOTE: Please make sure that all the property owners of record print, sign and date this document. IF YOU HAVE MORE THAN ONE LOT PLEASE NOTE THIS ON THIS FORM WHEN YOU RETURN IT. OBJECTIONS WILL APPLY ONLY TO THOSE LOTS NAMED ON THIS FORM.

TO FILE AN OBJECTION COMPLETE THIS FORM AND RETURN IT TO THE OFFICE OF THE CITY CLERK BY THE DEADLINE, JANUARY 25, 2013, 5:00 P.M.



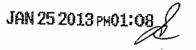
.

.

394 GRUBSTAKE AVE HOMER, AK 99603

ROBINSON ROBERT L & HAGALA ADELAIDE P

.



TO SPECIAL ASSESSMENT DISTRICT

#### SPECIAL ASSESSMENT DISTRICT: HOMER NATURAL GAS SPECIAL ASSESSMENT DISTRICT.

I/we affirm that I/we am/are the owner(s) of the following lots in the Special Assessment District (give legal description):

	Parcel ID	Le	gal Description	
2	17710319 17710320	T 6S R 13W SEC 20 SEWARD MEE 2 REPLAT BLOCKS 8 9 & 10 LOT 3		GLACIER VIEW SUB NO
	17710733	T 6S R 13W SEC 20 SEWARD MER 2 REPLAT BLOCKS 8 9 & 10 LOT 3		GLACIER VIEW SUB NO
	17710733	T 6S R 13W SEC 20 SEWARD MEF 3 LOT 9 BLK 11	RIDIAN HM 0750013	GLACIER VIEW SUB NO
		T 65 R 13W SEC 20 SEWARD MER 3 LOT 10 BLK 11	HDIAN HM 0750013	GLACIER VIEW SUB NO
				- 3 votes not
	🕅 I/We	object to the HOMER NATURAL GA	AS SPECIAL ASSESSME	NT DISTRICT. $4$ .
	Reasons/Co	mments: <u>(Sue Chard</u>	red (	
	PROPERTY (	OWNER'S PRINTED NAME, SIGNATURE	and DATE:	
 		shertson Aderhold (	(signature)	(date) ZO(3
	J. Wh	INE ADERHOLD TW	Jent	1-25-13
			(signature)	(date)
-			(signature)	(date)
•			(signature)	(date)

NOTE: Please make sure that all the property owners of record print, sign and date this document. IF YOU HAVE MORE THAN ONE LOT PLEASE NOTE THIS ON THIS FORM WHEN YOU RETURN IT. OBJECTIONS WILL APPLY ONLY TO THOSE LOTS NAMED ON THIS FORM.

TO FILE AN OBJECTION COMPLETE THIS FORM AND RETURN IT TO THE OFFICE OF THE CITY CLERK BY THE DEADLINE, JANUARY 25, 2013, 5:00 P.M.

> City of Homer Office of the City Clerk 491 E. Pioneer Avenue Homer, Alaska 99603 Ord.13-02 - E

HOMER, AK 99603 353 GRUBSTAKE AVE

À.

.

АДЕЯНОLD СОММИИТТҮ РКОРЕЯТҮ ТКИЗТ

...

.. .<sup>:</sup>

.

.



January 25, 2013

Aderhold Community Property Trust

17710319

17710320

17710733 Ar et 1/24/13; See Glacienvie Subdu No. 27 17710734 Plat # 2013-03 ItRS

Reasons/Comments (for Objection to Homer Natural Gas SAD:

- We are opposed to government subsidy of private, for-profit business regardless of the potential benefits claimed for a portion of the population via this SAD. We were in agreement with the Governor when he balked at this action and do not believe he should have withdrawn from his original position (against State subsidy of private enterprise). If this is a viable project, it should be pursued by Enstar through normal system expansion procedures.
- 2. If government were to subsidize an energy project similar to this, ownership should be retained by either the State or passed to the beneficiaries (via a co-op or other similar mechanism) and the project should benefit an entire region, if not the entire State. An example would be an LNG project where the initial transportation and processing was handled by the State and then the end product (bottled gas) could be distributed by private enterprise on a competitive basis (as Amerigas & Suburban Propane currently do).
- We are deeply concerned (as the Mayor aptly pointed out recently) regarding the City's assumption of financial liability for this project – a huge responsibility that is not guaranteed to come out well for the City.
- 4. We doubt that the predictions for pay back on investment touted in "pro" statements will materialize: the "cheap gas" that we are currently "awash in" is gone. This situation has all the components of a classic "bubble" scenario. We would support a well-planned project that is part of a long-term plan for State involvement in energy security for the entire State.
- 5. We regret that this situation was essentially pushed onto the City with a frantic timeline included in the process, forcing quick decisions by everyone involved. Equitability of the assessment scheme appears to be coming under heavy fire now and will continue to cause much serious long-term animosity between those assessed if absolute consensus isn't achieved prior to proceeding ... particularly if the glowing economic predictions that this scheme is based on don't materialize in the long run.

Endcadely ANT Ord 13-02 - 🕅

.

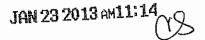
.

.

. .

·

·



TO SPECIAL ASSESSMENT DISTRICT

#### SPECIAL ASSESSMENT DISTRICT: HOMER NATURAL GAS SPECIAL ASSESSMENT DISTRICT.

I/we affirm that I/we am/are the owner(s) of the following lots in the Special Assessment District (give legal description):

17716434 T 6S R 13W SEC 20 SEWARD MERIDIAN HM 0670365 W R BENSON SUB AMENDED LOT 172 T 6S R 13W SEC 20 SEWARD MERIDIAN HM 0670365 W R BENSON SUB AMENDED LOT 171

**∐**∕ I/We object to the HOMER NATURAL GAS SPECIAL ASSESSMENT DISTRICT.

for the m set next Lr. Reasons/Comments: 5 wh 7 76 Dai 5

PROPERTY OWNER'S PRINTED NAME, SIGNATURE and DATE					
ROBERT	GORD ON	VERNON	Court Jahl	0	1/23/2013
			(signature)	(date)	
			(diametrica)		

(signature) (date) (signature) (date) (signature) (date)

NOTE: Please make sure that all the property owners of record print, sign and date this document. IF YOU HAVE MORE THAN ONE LOT PLEASE NOTE THIS ON THIS FORM WHEN YOU RETURN IT. OBJECTIONS WILL APPLY ONLY TO THOSE LOTS NAMED ON THIS FORM.

TO FILE AN OBJECTION COMPLETE THIS FORM AND RETURN IT TO THE OFFICE OF THE CITY CLERK BY THE DEADLINE, JANUARY 25, 2013, 5:00 P.M.

TALKEETNA, AK 99676 PO BOX 365

1

.

VERNON ROBERT GORDON



# Ord.13-02 - E

JAN 25 2013 AM11:32

TO SPECIAL ASSESSMENT DISTRICT

#### SPECIAL ASSESSMENT DISTRICT: HOMER NATURAL GAS SPECIAL ASSESSMENT DISTRICT.

I/we affirm that I/we am/are the owner(s) of the following lots in the Special Assessment District (give legal description):

Parcel ID 17717407 T 6S R 13W SEC 20 SEWARD MERIDIAN HM 0003415 OSCAR MUNSON SUB LOT 65

**I**/We object to the HOMER NATURAL GAS SPECIAL ASSESSMENT DISTRICT.

Reasons/Comments: There is no amount of guaranteed natural
gas production in Cook Inlet. In fact LNG is currently be
gas production in Cook Inlet. In fact LNG is currently be exported to Japan from Cook Inlet which further decreases
the amount available for Homer residents. Homer residents should NOT bear the cost of a speculative endeavor for utility ompanie
should NOT bear the cost of a speculative endeavor for utility companie
PROPERTY OWNER'S PRINTED NAME, SIGNATURE and DATE:
Gary E. Van Hooser Law E Man Jeaser 1/24/2013
(signature) / (date)
Mary K. Van Hooser Mary K. Van Hooser 1/24/2013
(dáte)
(signature) (date)

(signature)

(date)

NOTE: Please make sure that all the property owners of record print, sign and date this document. IF YOU HAVE MORE THAN ONE LOT PLEASE NOTE THIS ON THIS FORM WHEN YOU RETURN IT. OBJECTIONS WILL APPLY ONLY TO THOSE LOTS NAMED ON THIS FORM.

TO FILE AN OBJECTION COMPLETE THIS FORM AND RETURN IT TO THE OFFICE OF THE CITY CLERK BY THE DEADLINE, JANUARY 25, 2013, 5:00 P.M.

Ord 13-02 - E



VAN HOOSER GARY E & MARY K

.

.

HOWEK' FK 99603 465 OCEAN DRIVE LOOP

•

190

.

.

.

· •

.

JAN 23 2013 PH12:18

TO SPECIAL ASSESSMENT DISTRICT

#### SPECIAL ASSESSMENT DISTRICT: HOMER NATURAL GAS SPECIAL ASSESSMENT DISTRICT. I/we affirm that I/we am/are the owner(s) of the following lots in the Special Assessment District (give legal description): Legal Description Parcel ID 9/17 owners : Transfered No longer Neo 17717420 T 6S R 13W SEC 20 SEWARD MERIDIAN HM 0003415 **OSCAR MUNSON SUB** 17423 LOT 81 7718013 T 6S R 13W SEC 20 SEWARD MERIDIAN HM 0003415 OSCAR MUNSON SUB LOT 78 17718043 OSCAR MUNSON SUB T-65 R 13W-SEC 29 SEWARD MERIDIAN 0003415 -HM LOT 34-1717409 T 6S R 13W SEC 29 SEWARD MERIDIAN HM 0003415 OSCAR MUNSON SUB LOT 34 63 M I/We object to the HOMER NAT JRAL GAS SPECIAL ASSESSMENT DISTRICT. Reasons/Comments: 00 ୭୦୮ ٥A 2051 PROPERTY OWNER'S PRINTED NAME, SIGNATURE and DATE: (signature) (date) (signature) (date) (signature) (date) (signature) (date)

NOTE: Please make sure that all the property owners of record print, sign and date this document. IF YOU HAVE MORE THAN ONE LOT PLEASE NOTE THIS ON THIS FORM WHEN YOU RETURN IT. OBJECTIONS WILL APPLY ONLY TO THOSE LOTS NAMED ON THIS FORM.

TO FILE AN OBJECTION COMPLETE THIS FORM AND RETURN IT TO THE OFFICE OF THE CITY CLERK BY THE DEADLINE, JANUARY 25, 2013, 5:00 P.M.

> City of Homer Office of the City Clerk 491 E. Pioneer Avenue Homer, Alaska 99603 Ord. 13-02 - E



医化学学 化子子子 化化化化学 化分子 化分子分子 医子宫 化化学加速率 医胆管 化化学

÷

Press Care LADVETIDA

Berlins and . .

SAMOHT QJANOQ AAAMANOM

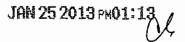
номек, AK 99603 811 осели ряіуе Loop

ня наве ини никазыны инийн авсни Феннулаан 11 ним

τ.

÷,

192



TO SPECIAL ASSESSMENT DISTRICT

#### SPECIAL ASSESSMENT DISTRICT: HOMER NATURAL GAS SPECIAL ASSESSMENT DISTRICT.

I/we affirm that I/we am/are the owner(s) of the following lots in the Special Assessment District (give legal description):

	,Parcel ID	Legal Description		
$\checkmark$		2 T 6S R 13W SEC 20 SEWARD MERIDIAN HM 2004023 OSCAR MUNSON SUB NO 22 LOT 67A		

I/We object to the HOMER NATURAL GAS SPECIAL ASSESSMENT DISTRICT.

Reasons/Comments:					
wrould like to get my server said off					
Refore ) get more expanse. I would					
Not be pooking up	anyway_				
	0 F				
PROPERTY OWNER'S PRINTED NAME, SIGNATUR	E and DATE:	$\sim$	/ /		
FRANCES C. VAN SANDT	Frances C. Va	randt	1/25/13		
	(signature)	(date)	/ /		
	(signature)	(date)			
	(-1	(1-4-2)			
	(signature)	(date)			
	(signature)	(date)			

NOTE: Please make sure that all the property owners of record print, sign and date this document. IF YOU HAVE MORE THAN ONE LOT PLEASE NOTE THIS ON THIS FORM WHEN YOU RETURN IT. OBJECTIONS WILL APPLY ONLY TO THOSE LOTS NAMED ON THIS FORM.

TO FILE AN OBJECTION COMPLETE THIS FORM AND RETURN IT TO THE OFFICE OF THE CITY CLERK BY THE DEADLINE, JANUARY 25, 2013, 5:00 P.M.

Ord 13-02 - E

· · .

· \_

.

. . .

· · · · · · · · · · · ·

HOWER, AK 99603 527 OCEAN DRIVE LOOP

VAN SANDT FRANCES C

,



# Ord.13-02 - E

#### CITY OF HOMER PROPERTY OWNER'S STATEMENT OF OBJECTION TO SPECIAL ASSESSMENT DISTRICT

SPECIAL ASSESSMENT DISTRICT: HOMER NATURAL GAS SPECIAL ASSESSMENT DISTRICT.

I/we affirm that I/we am/are the owner(s) of the following lots in the Special Assessment District (give Jegal description):

arcel #17719118 3927 Shedloud ST.

I/We object to the HOMER NATURAL GAS SPECIAL ASSESSMENT DISTRICT.

Reasons/Comments: I abject to paying for the Natural Ges ASSESSMENT
Until when or is it will be used on this Property. I do no
intend On changing over to Natural bas. Therefore to not believe I should have to Pay.

PROPERTY OWNER'S PRINTED NAME, SIGNATURE and DATE:

Eric Benson	Erec Bendon (signature)	1-24-13
	(signature)	(date)
	(signature)	(date)
·	(signature)	(date)
	(signature)	(date)

NOTE: Please make sure that all the property owners of record print, sign and date this document. IF YOU HAVE MORE THAN ONE LOT PLEASE NOTE THIS ON THIS FORM WHEN YOU RETURN IT. OBJECTIONS WILL APPLY ONLY TO THOSE LOTS NAMED ON THIS FORM.

TO FILE AN OBJECTION COMPLETE THIS FORM AND RETURN IT TO THE OFFICE OF THE CITY CLERK BY THE DEADLINE, JANUARY 25, 2013, 5:00 P.M.

City of Homer Office of the City Clerk 491 E. Pioneer Avenue Homer, Alaska 99603 JAN 24 2013 PM04:13

\* **x** 



· .

.

.

.

·

Ord.13-02 - E

JAN 24 2013 AM10:59

TO SPECIAL ASSESSMENT DISTRICT

#### SPECIAL ASSESSMENT DISTRICT: HOMER NATURAL GAS SPECIAL ASSESSMENT DISTRICT.

I/we affirm that I/we am/are the owner(s) of the following lots in the Special Assessment District (give legal description):

 Parcel ID
 Legal Description

 17724016
 T 6S R 13W SEC 17 SEWARD MERIDIAN HM 0830113 KAPINGEN-HILBISH SUB

 LOT 7-A BLK 3

 LOT 7-A BLK 3

 JUT 7-A BLK 3

We also OWN Parcel 17517,101

PROPERTY OWNER'S PRINTED NAM	E, SIGNATURE and DATE:	, ,
DENNIS Thaute	Mathant	12/6/12
	(signature)	(date)
Taraneline Lihaute	Augustine & Shaute	5105/012
( taylor ,	(signature)	(date)
	(signature)	(date)

(signature)

(date)

NOTE: Please make sure that all the property owners of record print, sign and date this document. IF YOU HAVE MORE THAN ONE LOT PLEASE NOTE THIS ON THIS FORM WHEN YOU RETURN IT. OBJECTIONS WILL APPLY ONLY TO THOSE LOTS NAMED ON THIS FORM.

TO FILE AN OBJECTION COMPLETE THIS FORM AND RETURN IT TO THE OFFICE OF THE CITY CLERK BY THE DEADLINE, JANUARY 25, 2013, 5:00 P.M.

> City of Homer Office of the City Clerk 491 E. Pioneer Avenue Homer, Alaska 99603 Ord. 13-02 - E

HOMER, AK 99603 319 E BRYVIEW AVE

## THAUTE DENNIS & JACQUELINE

;





JAN 25 2013 PM02:27

TO SPECIAL ASSESSMENT DISTRICT

#### SPECIAL ASSESSMENT DISTRICT: HOMER NATURAL GAS SPECIAL ASSESSMENT DISTRICT.

I/we affirm that I/we am/are the owner(s) of the following lots in the Special Assessment District (give legal description):

Parcel ID 17726032 T 6S R 13W SEC 17 SEWARD MERIDIAN HM 0760026 KAPINGEN SUB UNIT 3 LOT 6 BLK 4

✓ I/We object to the HOMER NATURAL GAS SPECIAL ASSESSMENT DISTRICT.

Reasons/Comments: 1 object to the City's method of deter A more fovora ossessment com Indual parcel percentage 6e o by total cost of divide fribution projec

PROPERTY OWNER'S PRINTED NAME, SIGNATURE and DATE:

Potrick J. Church	Petersk J. Church	1/24/2013
	(signature)	(date)
	(cianaturo)	(data)

(signature)	(date)	
 (signature)	(date)	
 (signature)	(date)	

NOTE: Please make sure that all the property owners of record print, sign and date this document. IF YOU HAVE MORE THAN ONE LOT PLEASE NOTE THIS ON THIS FORM WHEN YOU RETURN IT. OBJECTIONS WILL APPLY ONLY TO THOSE LOTS NAMED ON THIS FORM.

TO FILE AN OBJECTION COMPLETE THIS FORM AND RETURN IT TO THE OFFICE OF THE CITY CLERK BY THE DEADLINE, JANUARY 25, 2013, 5:00 P.M.

Ord.13-02 - E

.

and the second 

Ord.13-02 - E

TO SPECIAL ASSESSMENT DISTRICT

JAN 25 2013 PM04:43

#### SPECIAL ASSESSMENT DISTRICT: HOMER NATURAL GAS SPECIAL ASSESSMENT DISTRICT.

I/we affirm that I/we am/are the owner(s) of the following lots in the Special Assessment District (give legal description):

Parcel ID Legal Description

17726033 T 6S R 13W SEC 17 SEWARD MERIDIAN HM 0760026 KAPINGEN SUB UNIT 3 LOT 5 BLK 4

I/We object to the HOMER NATURAL GAS SPECIAL ASSESSMENT DISTRICT.
Reasons/Comments: Object to method of assessing cost -
Commercial is same as private object to fact
that a non participation is considered "yes" vote
Object to being forced to pay for something I don't want I can't afford to convert over.
PROPERTY OWNER'S PRINTED NAME, SIGNATURE and DATE:
JEFFE GROWAN JEFFFEY & GNOWAN 25 JAN
(signature) (date)
Joyclyn L. Graham Jonclyn Cah /24/13 (signature) (date)
(signature) (date)
(signature) (date)

NOTE: Please make sure that all the property owners of record print, sign and date this document. IF YOU HAVE MORE THAN ONE LOT PLEASE NOTE THIS ON THIS FORM WHEN YOU RETURN IT. OBJECTIONS WILL APPLY ONLY TO THOSE LOTS NAMED ON THIS FORM.

TO FILE AN OBJECTION COMPLETE THIS FORM AND RETURN IT TO THE OFFICE OF THE CITY CLERK BY THE DEADLINE, JANUARY 25, 2013, 5:00 P.M.



### GRAHAM JEFFREY S & JOYCLYN

HOMER, AK 99603 PO BOX 2235

. . . . . . . **.** . ۰.

202

·

.

·,

. .

• .-

. .

÷

.

JAN 25 2013 AM09:20

TO SPECIAL ASSESSMENT DISTRICT

#### SPECIAL ASSESSMENT DISTRICT: HOMER NATURAL GAS SPECIAL ASSESSMENT DISTRICT.

I/we affirm that I/we am/are the owner(s) of the following lots in the Special Assessment District (give legal description):


Parcel ID

17726036 T 6S R 13W SEC 17 SEWARD MERIDIAN HM 0760026 KAPINGEN SUB UNIT 3 LOT 2 BLK 4

I/We object to the HOMER NATURAL GAS SPECIAL ASSESSMENT DISTRICT.

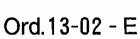
Reasons/Comments: We ARE. CAROOR all since

PROPERTY OWNER'S PRINTED NAME, SIGNATURE and DATE:



# NOTE: Please make sure that all the property owners of record print, sign and date this document. IF YOU HAVE MORE THAN ONE LOT PLEASE NOTE THIS ON THIS FORM WHEN YOU RETURN IT. OBJECTIONS WILL APPLY ONLY TO THOSE LOTS NAMED ON THIS FORM.

TO FILE AN OBJECTION COMPLETE THIS FORM AND RETURN IT TO THE OFFICE OF THE CITY CLERK BY THE DEADLINE, JANUARY 25, 2013, 5:00 P.M.



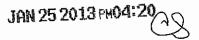


-

M AGNLI & L GIVAG ABLIWSTE

•

136 E BRYVIEW AVE 136 E BRYVIEW AVE



TO SPECIAL ASSESSMENT DISTRICT

#### SPECIAL ASSESSMENT DISTRICT: HOMER NATURAL GAS SPECIAL ASSESSMENT DISTRICT.

I/we affirm that I/we am/are the owner(s) of the following lots in the Special Assessment District (give legal description):

Parcel ID Legal Description

17727009 T 6S R 13W SEC 17 SEWARD MERIDIAN HM 0760034 ANDERSON 1976 SUB LOT 4 BLK 7

I/We object to the HOMER NATURAL GAS SPECIAL ASSESSMENT DISTRICT.

Reasons/Comments: \_\_\_\_

PROPERTY OWNER'S PRINTED NAME, S	IGNATURE and DATE:	
Daniel J. NGUIty	A. emenit	1-25-13
	(signature)	(date)
Martha K MCNUlty	Matha K MAaft	1-25-13
	(signature)	(date)
	(signature)	(date)
	(signature)	(date)

NOTE: Please make sure that all the property owners of record print, sign and date this document. IF YOU HAVE MORE THAN ONE LOT PLEASE NOTE THIS ON THIS FORM WHEN YOU RETURN IT. OBJECTIONS WILL APPLY ONLY TO THOSE LOTS NAMED ON THIS FORM.

TO FILE AN OBJECTION COMPLETE THIS FORM AND RETURN IT TO THE OFFICE OF THE CITY CLERK BY THE DEADLINE, JANUARY 25, 2013, 5:00 P.M.

> City of Homer Office of the City Clerk 491 E. Pioneer Avenue Homer, Alaska 99603 Ord 13-02 - E

421 MOUNTAIN VIEW DR HOMER, AK 99603

٠

MCNULTY DANIEL J & MARTHA K

.



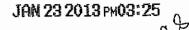
...

.

4

.

.



TO SPECIAL ASSESSMENT DISTRICT

#### SPECIAL ASSESSMENT DISTRICT: HOMER NATURAL GAS SPECIAL ASSESSMENT DISTRICT.

I/we affirm that I/we am/are the owner(s) of the following lots in the Special Assessment District (give legal description):

Parcel ID. 17730125 SEC-20 SEWARD MERIDIAN 2005095 ed? ADDN-LOT-1B=2A BLK-1-17730125CO01 2005095 LAKESIDE VILLAGE 6S R 13W SEC 20 SEWARD MERIDIAN нм 17730125C002 PART 3 KBT ADDN LOT 1B-2A BLK 1 17730125C004 T 6S R 13W SEC 20 SEWARD MERIDIAN HM 2005095 LAKESIDE VILLAGE 17730125C005 PART 3 KBT ADDN LOT 1B-2A BLK 1 T 6S R 13W SEC 20 SEWARD MERIDIAN HM 2005095 LAKESIDE VILLAGE PART 3 KBT ADDN LOT 1B-2A BLK 1 T 6S R 13W SEC 20 SEWARD MERIDIAN HM 2005095 LAKESIDE VILLAGE PART 3 KBT ADDN LOT 1B-2A BLK 1 I/We object to the HOMER NATURAL GAS SPECIAL ASSESSMENT DISTRICT. 30224 asons/Comments: 💉 a PERTY OWNER'S PRINTED NAME, SIGNATURE and DATE (date) (signature) (signature) (date) (date) sionature (signature) (date)

NOTE: Please make sure that all the property owners of record print, sign and date this document. IF YOU HAVE MORE THAN ONE LOT PLEASE NOTE THIS ON THIS FORM WHEN YOU RETURN IT. OBJECTIONS WILL APPLY ONLY TO THOSE LOTS NAMED ON THIS FORM.

TO FILE AN OBJECTION COMPLETE THIS FORM AND RETURN IT TO THE OFFICE OF THE CITY CLERK BY THE DEADLINE, JANUARY 25, 2013, 5:00 P.M.



HOUGH C MICHAEL & SHILA & KACHEMAK BAY TITLE AGENCY INC

HOMER, AK 99603 3733 BEN WALTERS LN STE 2 N

/

208

. (

# 3733 BEN WALTERS LANE, UNIT #2 HOMER, AK 99603

January 17, 2013

Honorable Mary Wythe, Mayor City of Homer 491 E. Pioneer Ave. Homer, Alaska 99603

Hand Delivered

Dear Mayor Wythe and City Council Members:

I am an owner of an office condominium unit located in the Kachemak Title Building which is located on the corner of Smokey Bay and Ben Walters. Our building has 9 assessments for the new natural gas project which total \$29,549.70.

This is a building which sits on two lots. One lot has three assessments. We also have separate assessments on our boiler room and bathrooms. The boiler room assessment is 25% of value.

We don't mind paying assessments on the two lots, even though they are coupled forever by the building. But we mind greatly in having our lots assessed along with the building that has been constructed thereon. This is a feature that has been uniquely applied to condominiums. No other buildings are assessed for a new utility, separate from the lots they occupy.

We have filed objections. Our arguments are that this is a multiple taxation of the same benefit, and that the law has been applied to create a class of owners that are different than any other type of ownership.

The assessment should be done by fot, or by value,

one pulding on one by lot, or by value, like water li

JAN 23 2013 PM03:25

Sincerely

-

.

.

.

JAN 24 2013 PH04:31

TO SPECIAL ASSESSMENT DISTRICT

#### SPECIAL ASSESSMENT DISTRICT: HOMER NATURAL GAS SPECIAL ASSESSMENT DISTRICT.

I/we affirm that I/we am/are the owner(s) of the following lots in the Special Assessment District (give legal description):

Barcel ID.

17730201 T 6S R 13W SEC 17 SEWARD MERIDIAN HM 0840005 LAKESIDE VILLAGE SUB

T 6S R 13W SEC 17 & 20 SEWARD MERIDIAN HM 0840005 LAKESIDE VILLAGE SUB AMENDED LOT 22 BLOCK 2

I/We object to the HOMER NATURAL GAS SPECIAL ASSESSMENT DISTRICT. deast. Reasons/Comments:

PROPERTY OWNER'S PRINTED NA	ME, SIGNATURE and DATE;	
SARA JACKINSKY	Jana Jochonof	1-23-2013
	(signature)	(date)

(signature)	(date)	
(signature)	(date)	
(signature)	(date)	

# NOTE: Please make sure that all the property owners of record print, sign and date this document. IF YOU HAVE MORE THAN ONE LOT PLEASE NOTE THIS ON THIS FORM WHEN YOU RETURN IT. OBJECTIONS WILL APPLY ONLY TO THOSE LOTS NAMED ON THIS FORM.

TO FILE AN OBJECTION COMPLETE THIS FORM AND RETURN IT TO THE OFFICE OF THE CITY CLERK BY THE DEADLINE, JANUARY 25, 2013, 5:00 P.M.

Ord 13-02 - E



.

•

J AAA2 YAZNIYAAL

PO BOX 1044

•

	A CONTRACT OF	
.0		
alid	CITY OF HOMER PROPERTY OWNER'S	JAN 2 4 2013
Ju NS	STATEMENT OF OBJECTION	
	TO SPECIAL ASSESSMENT DISTRICT	DISTRICT
I/we affirm th (give legal des )		
TAX ID	17730207 - Lakeside Village Sub. Amended	L17 B 2
V TAX ID	17513312 Bunnell's Sub. No. 17 L.25-A	łt.
I/	We object to the HOMER NATURAL GAS SPECIAL ASSESSMENT D	DISTRICT.
E		
Reasons/Com	ments: TO Ressible aduntanown	9780)
Reasons/ com	ments. <u>30 ( usi e c nor c cor</u>	10010
boul	10 like mare public Inf	int -
Locul Ens	to to pay and of t	int -
Locul Ensi	to to pay more of to	to do el
Locul Ensi Cost	tor to pay more of t and business to Be	fade el
Locul Ensi Cost	Ments: 30 Contract of the month of the more public To for the part of the to part of the to part of the to part of the top part of top part of the top part of top	fade d
Locul Ensi Cost	A LIFE MARE PUBLIC TO P to to pay more of to ad business to Be	fade el
Locul Enst OST PROPERTY OW	Id life male public Top to to pay more of to ad business to Be VNER'S PRINTED NAME, SIGNATURE and DATE: (signature) (date)	fade el
Locul Enst OST PROPERTY OW	A Life Mare public Top to to pay more of to ad business to Be VINER'S PRINTED NAME, SIGNATURE and DATE: (signature) (date) (date)	2013
Locul Enst OST PROPERTY OW	Id life male public Top to to pay more of to ad business to Be VNER'S PRINTED NAME, SIGNATURE and DATE: (signature) (date)	2013
Locul Enst OST PROPERTY OW	A Life Mare public Top to to pay more of to ad business to Be VINER'S PRINTED NAME, SIGNATURE and DATE: (signature) (date) (date)	2013

NOTE: Please make sure that all the property owners of record print, sign and date this document. IF YOU HAVE MORE THAN ONE LOT PLEASE NOTE THIS ON THIS FORM WHEN YOU RETURN IT. OBJECTIONS WILL APPLY ONLY TO THOSE LOTS NAMED ON THIS FORM.

TO FILE AN OBJECTION COMPLETE THIS FORM AND RETURN IT TO THE OFFICE OF THE CITY CLERK BY THE DEADLINE, JANUARY 25, 2013, 5:00 P.M.

÷

•

• ]

. .

· · · ·

Y

•

Ord.13-02 - E

JAN 25 2013 PH12:56

TO SPECIAL ASSESSMENT DISTRICT

# SPECIAL ASSESSMENT DISTRICT: HOMER NATURAL GAS SPECIAL ASSESSMENT DISTRICT.

I/we affirm that I/we am/are the owner(s) of the following lots in the Special Assessment District (give legal description):

Parcel ID Legal Description

17730213 T 6S R 13W SEC 20 SEWARD MERIDIAN HM 0840005 LAKESIDE VILLAGE SUB AMENDED LOT 11 BLK 2 T 6S R 13W SEC 20 SEWARD MERIDIAN HM 0840005 LAKESIDE VILLAGE SUB AMENDED LOT 10 BLK 2

I/We object to the HOMER NATURAL GAS SPECIAL ASSESSMENT DISTRICT.

Reasons/Comments:

tor initial costs WALED'S DOTATED NAME ST

Heather O'CONNUR The	ratte O'(onm	1-25-13
KBFPC Executive Director	(signature)	(date)
	(signature)	(date)
	(signature)	(date)
	(signature)	(date)

NOTE: Please make sure that all the property owners of record print, sign and date this document. IF YOU HAVE MORE THAN ONE LOT PLEASE NOTE THIS ON THIS FORM WHEN YOU RETURN IT. OBJECTIONS WILL APPLY ONLY TO THOSE LOTS NAMED ON THIS FORM.

TO FILE AN OBJECTION COMPLETE THIS FORM AND RETURN IT TO THE OFFICE OF THE CITY CLERK BY THE DEADLINE, JANUARY 25, 2013, 5:00 P.M.

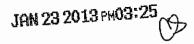
номек, AK 99603 Веи WALTERS LN

KACHEMAK BAY FAMILY PLANNING CLINIC



.

;



TO SPECIAL ASSESSMENT DISTRICT

#### SPECIAL ASSESSMENT DISTRICT: HOMER NATURAL GAS SPECIAL ASSESSMENT DISTRICT.

I/we affirm that I/we am/are the owner(s) of the following lots in the Special Assessment District (give legal description):

Parcel ID

17730224 T 6S R 13W SEC 20 SEWARD MERIDIAN HM 0840005 LAKESIDE VILLAGE SUB

17902088 T 6S R 13W SEC 16 SEWARD SW HM 2006044 CHRISTENSEN TRACTS NO 4 TRACT 1

> T 6S R 13W SEC 16 SEWARD SW HM 2006044 CHRISTENSEN TRACTS NO 4 TRACT 3

**I/We object to the HOMER NATURAL GAS SPECIAL ASSESSMENT DISTRICT.** 

Reasons/Comments:	tput if the asses	sment no
per condo un	it for KET bu	ldin, Representations
said it ropen	lot and the rece	on KBT or other
one lot but >	I unit is for a list	of who to notify
If so, I do r	ist abject - one,	abalssment per
PROPERTY OWNER'S PRINTED N	AME, SIGNATURE and DATE:	~1 ·
KAChemak Bas Zu	the agancy Inc	1-18-2013
-0110	(glgnature)	(date)
pul Hant	•	
	(signature)	(date)
Ship Jour	Shild Hough	1-18-2013
	(signature)	(date)
	(signature)	(date)

NOTE: Please make sure that all the property owners of record print, sign and date this document. IF YOU HAVE MORE THAN ONE LOT PLEASE NOTE THIS ON THIS FORM WHEN YOU RETURN IT. OBJECTIONS WILL APPLY ONLY TO THOSE LOTS NAMED ON THIS FORM.

TO FILE AN OBJECTION COMPLETE THIS FORM AND RETURN IT TO THE OFFICE OF THE CITY CLERK BY THE DEADLINE, JANUARY 25, 2013, 5:00 P.M.

> City of Homer Office of the City Clerk 491 E. Pioneer Avenue Homer, Alaska 99603



HOUGH C MICHAEL

]

3733 BEN WALTERS LN STE 2 3733 BEN WALTERS LN STE 2

1

•

•

.

JAN 23 2013 PM03:25

7730224

R.

TO SPECIAL ASSESSMENT DISTRICT

#### SPECIAL ASSESSMENT DISTRICT: HOMER NATURAL GAS SPECIAL ASSESSMENT DISTRICT.

I/we affirm that I/we am/are the owner(s) of the following lots in the Special Assessment District (give legal description):

Parcel ID Legal Description

17730224 T 6S R 13W SEC 20 SEWARD MERIDIAN HM 0840005 LAKESIDE VILLAGE SUB AMENDED LOT 2 BLK 1 17902088 T 6S R 13W SEC 16 SEWARD SW HM 2006044 CHRISTENSEN TRACTS NO 4 TRACT 1 T 6S R 13W SEC 16 SEWARD SW HM 2006044 CHRISTENSEN TRACTS NO 4

I/We object to the HOMER NATURAL GAS SPECIAL ASSESSMENT DISTRICT.

Reasons/Comments:

TRACT 3

PROPERTY OWNER'S PRINTED NAME, SIGNATURE and DATE:

mpo	inf.		
	,	(signature)	(date)
She doug	ShilA	HOUGH	1-18-2013
1		(signature)	(date)
		(signature)	(date)
		(signature)	(date)

NOTE: Please make sure that all the property owners of record print, sign and date this document. IF YOU HAVE MORE THAN ONE LOT PLEASE NOTE THIS ON THIS FORM WHEN YOU RETURN IT. OBJECTIONS WILL APPLY ONLY TO THOSE LOTS NAMED ON THIS FORM.

TO FILE AN OBJECTION COMPLETE THIS FORM AND RETURN IT TO THE OFFICE OF THE CITY CLERK BY THE DEADLINE, JANUARY 25, 2013, 5:00 P.M.

> City of Homer Office of the City Clerk 491 E. Pioneer Avenue Homer, Alaska 99603

Ord 13-02 - E



·

.

· ·

•

HOUGH C MICHAEL 3733 BEN WALTERS LN STE 2 HOMER, AK 99603

6 - S

٠

·

•

JAN 23 2013 PM12:15

TO SPECIAL ASSESSMENT DISTRICT

# SPECIAL ASSESSMENT DISTRICT: HOMER NATURAL GAS SPECIAL ASSESSMENT DISTRICT.

I/we affirm that I/we am/are the owner(s) of the following lots in the Special Assessment District (give legal description):

/			Legal Des		Strates and			
7730250	T 6S R 13W S AMENDED LOT		ARD MERIDIAN	HM 084	40005	LAKESIDE	VILLAGE	Ξ \$
K I/We	object to the I	IOMER NAT	URAL GAS SPEC	CIAL ASS	SESSME	NT DISTRI	CT.	
asons/Co	mments:							
								_
								_
								_
OPERTY	OWNER'S PRINT	ED NAME, SI	USINATURE and DA		<u></u>			
			USINATURE and D		2		22-1	
			USINATURE and Dr	hind	)er	(date)	22-1	
			Dandk	hind	) Jen	(date)		
	owner's print SchRoe SchRoe		Land f (signati	ure)	2en be	(date)	22-1 22-1	
			Dandk	ure)	2er k	(date)		
			Land f (signati	ure) ure)	ler be	(date)		

NOTE: Please make sure that all the property owners of record print, sign and date this document. IF YOU HAVE MORE THAN ONE LOT PLEASE NOTE THIS ON THIS FORM WHEN YOU RETURN IT. OBJECTIONS WILL APPLY ONLY TO THOSE LOTS NAMED ON THIS FORM.

TO FILE AN OBJECTION COMPLETE THIS FORM AND RETURN IT TO THE OFFICE OF THE CITY CLERK BY THE DEADLINE, JANUARY 25, 2013, 5:00 P.M.

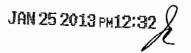


SCHROEDER DAVID & & TONNIE

HOMER, AK 99603 59155 NEWMAN CT

222

.



TO SPECIAL ASSESSMENT DISTRICT

# SPECIAL ASSESSMENT DISTRICT: HOMER NATURAL GAS SPECIAL ASSESSMENT DISTRICT.

I/we affirm that I/we am/are the owner(s) of the following lots in the Special Assessment District (give legal description):

	Parcel ID	Le	gal Descrip	tion		9848 ASTA	
V	17730257	T 6S R 13W SEC 20 SEWARD MER AMENDED LOT 17 BLK 3	IDIAN HM	0840005	LAKESIDE	VILLAGE	SUB
	⊠ 1/We	object to the HOMER NATURAL GA	S SPECIAL	ASSESSME	NT DISTRI	ст.	
	Reasons/Co	mments:					
		OWNER'S PRINTED NAME, SIGNATURE	and DATE:	ent	1/n/	/ 13	
	<u> </u>	Anorews Them	(signature)		(date)		
	Jods A	ndrews God	(Andrew) (signature)	<u> </u>	/ · // . (date)	/3	
			(signature)		(date)		
			(signature)		(date)		

NOTE: Please make sure that all the property owners of record print, sign and date this document. IF YOU HAVE MORE THAN ONE LOT PLEASE NOTE THIS ON THIS FORM WHEN YOU RETURN IT. OBJECTIONS WILL APPLY ONLY TO THOSE LOTS NAMED ON THIS FORM.

TO FILE AN OBJECTION COMPLETE THIS FORM AND RETURN IT TO THE OFFICE OF THE CITY CLERK BY THE DEADLINE, JANUARY 25, 2013, 5:00 P.M.



A IDOL & J. J. ANDREWS A JODI A

•-

Ç.

.

1001 HILLFAIR CT HOMER, AK 99603

סללירה סל איר ריאא כוריא ריאל סל אאסוטהנ

. . .

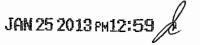
.

-

 $\sim$ 

.

224



TO SPECIAL ASSESSMENT DISTRICT

# SPECIAL ASSESSMENT DISTRICT: HOMER NATURAL GAS SPECIAL ASSESSMENT DISTRICT.

I/we affirm that I/we am/are the owner(s) of the following lots in the Special Assessment District (give legal description):

Parcel ID Legal Description

17731001 T 6S R 13W SEC 17 SEWARD MERIDIAN HM 0810013 ANDERSON 1980 SUB LOT 1 BLK 11

**I/We object to the HOMER NATURAL GAS SPECIAL ASSESSMENT DISTRICT.** 

Reasons/Comments: \_\_\_\_

PROPERTY OWNER'S PRINTED NAME, SIGNATURE and DATE (signature) (date) (date) (signature) (date) (signature) (signature) (date)

NOTE: Please make sure that all the property owners of record print, sign and date this document. IF YOU HAVE MORE THAN ONE LOT PLEASE NOTE THIS ON THIS FORM WHEN YOU RETURN IT. OBJECTIONS WILL APPLY ONLY TO THOSE LOTS NAMED ON THIS FORM.

TO FILE AN OBJECTION COMPLETE THIS FORM AND RETURN IT TO THE OFFICE OF THE CITY CLERK BY THE DEADLINE, JANUARY 25, 2013, 5:00 P.M.



.

2

}

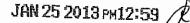
SOCHA NIKOLA LEA 562 MOUNTAIN VIEW DR HOMER, AK 99603

٦.

د. :

226

•



TO SPECIAL ASSESSMENT DISTRICT

# SPECIAL ASSESSMENT DISTRICT: HOMER NATURAL GAS SPECIAL ASSESSMENT DISTRICT.

I/we affirm that I/we am/are the owner(s) of the following lots in the Special Assessment District (give legal description):

Parcel ID			Legal Desc	ripti	on		12.4	
17731001	T 6S R 13 LOT 1 BLK	SEWARD	MERIDIAN	НМ	0810013	ANDERSON	1980	SUB
			L GAS SPECI		SSESSMEN	T DISTRICT.		
							_	

PROPERTY OWNER'S PRINTEL	D NAME, SIGNA WRE and DATE:	
James Joseph	Socha Jun Joel de	1-25-13
	(signature)	(date)

NOTE: Please make sure that all the property owners of record print, sign and date this document. IF YOU HAVE MORE THAN ONE LOT PLEASE NOTE THIS ON THIS FORM WHEN YOU RETURN IT. OBJECTIONS WILL APPLY ONLY TO THOSE LOTS NAMED ON THIS FORM.

TO FILE AN OBJECTION COMPLETE THIS FORM AND RETURN IT TO THE OFFICE OF THE CITY CLERK BY THE DEADLINE, JANUARY 25, 2013, 5:00 P.M.



. .

.

HUNDER JOSEPH

..

¢

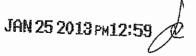
۰,

562 MOUNTAIN VIEW DR HOMER, AK 99603

.

. ..

د



TO SPECIAL ASSESSMENT DISTRICT

# SPECIAL ASSESSMENT DISTRICT: HOMER NATURAL GAS SPECIAL ASSESSMENT DISTRICT.

I/we affirm that I/we am/are the owner(s) of the following lots in the Special Assessment District (give legal description):

Parcel ID Legal Description

17731002 T 6S R 13W SEC 17 SEWARD MERIDIAN HM 0810013 ANDERSON 1980 SUB LOT 2 BLK 11

# X I/We object to the HOMER NATURAL GAS SPECIAL ASSESSMENT DISTRICT.

Reasons/Comments: \_\_\_\_\_

	•	
· · · ·		
Domes Jocha	SIGNATURE and DATA:	1-25-13
	(signature)	(date)
	(signature)	(date)
	(den a hora)	
	(signature)	(date)
	(signature)	(date)

NOTE: Please make sure that all the property owners of record print, sign and date this document. IF YOU HAVE MORE THAN ONE LOT PLEASE NOTE THIS ON THIS FORM WHEN YOU RETURN IT. OBJECTIONS WILL APPLY ONLY TO THOSE LOTS NAMED ON THIS FORM.

TO FILE AN OBJECTION COMPLETE THIS FORM AND RETURN IT TO THE OFFICE OF THE CITY CLERK BY THE DEADLINE, JANUARY 25, 2013, 5:00 P.M.

HOMER, AK 99603 562 MOUNTAIN VIEW DR

•

C SEMAC AHOOS



.

٢.

TO SPECIAL ASSESSMENT DISTRICT

# SPECIAL ASSESSMENT DISTRICT: HOMER NATURAL GAS SPECIAL ASSESSMENT DISTRICT.

I/we affirm that I/we am/are the owner(s) of the following lots in the Special Assessment District (give legal description):

Parcel ID			Lega	Descripti	on		
177 3101	5 T 6S R 13V Lot 10 BLK		EWARD MERI	DIAN HM	0810013	ANDERSON	1980 SUB
Reasons/Co	e object to th omments: <u>1</u>	e HOMER N	ATURAL GAS	SPECIAL A	SSESSMEN	T DISTRICT.	
	OWNER'S PRI		, SIGNATURE ar	nd DATE:		//-9-/2 (date)	2
			(si	gnature)		(date)	
			(si	gnature)		(date)	
			(si	gnature)		(date)	

NOTE: Please make sure that all the property owners of record print, sign and date this document. IF YOU HAVE MORE THAN ONE LOT PLEASE NOTE THIS ON THIS FORM WHEN YOU RETURN IT. OBJECTIONS WILL APPLY ONLY TO THOSE LOTS NAMED ON THIS FORM.

TO FILE AN OBJECTION COMPLETE THIS FORM AND RETURN IT TO THE OFFICE OF THE CITY CLERK BY THE DEADLINE, JANUARY 25, 2013, 5:00 P.M.

< N. fr

.

509 STERLING HWY STE 201 509 STERLING HWY STE 201

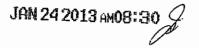
GREEN STEPHANIE LAINE

1

ţ

,





TO SPECIAL ASSESSMENT DISTRICT

## SPECIAL ASSESSMENT DISTRICT: HOMER NATURAL GAS SPECIAL ASSESSMENT DISTRICT.

I/we affirm that I/we am/are the owner(s) of the following lots in the Special Assessment District (give legal description):

Parcel ID Legal Description

17732018 T 6S R 13W SEC 20 SEWARD MERIDIAN HM 0820042 PIONEER VISTAS SUB UNIT NO 4 LOT 2 BLK 2

# I/We object to the HOMER NATURAL GAS SPECIAL ASSESSMENT DISTRICT.

•••	_
Reasons/Comments: This is a worse i deal	then "Annexation" for Homer.
Enstor should behave like another b	
own gas lines and infastructure and	have customers who want to hask
<u>VP</u> with them pay - not the entire may or may not hook up to their property OWNER'S PRINTED NAME, SIGNATURE and	e town of property onners who
PROPERTY OWNER'S PRINTED NAME SIGNATURE and	DATE. Hisnotethicelor Home (1
PROPERTY OWNERS FRINTED NAME, STONATORE and	affordable.
Margaret E. Mitchell	
	ature) (date)
Marganet E. Mitchell	1/20/13
(sign	ature) (date)
(sign	ature) (date)

(signature)

(date)

NOTE: Please make sure that all the property owners of record print, sign and date this document. IF YOU HAVE MORE THAN ONE LOT PLEASE NOTE THIS ON THIS FORM WHEN YOU RETURN IT. OBJECTIONS WILL APPLY ONLY TO THOSE LOTS NAMED ON THIS FORM.

TO FILE AN OBJECTION COMPLETE THIS FORM AND RETURN IT TO THE OFFICE OF THE CITY CLERK BY THE DEADLINE, JANUARY 25, 2013, 5:00 P.M.

HOMER, AK 99603 255 E FAIRVIEW AVE

.

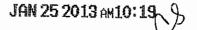
МІТСНЕЦ, МАКБАКЕТ Е



4

.

.



TO SPECIAL ASSESSMENT DISTRICT

#### SPECIAL ASSESSMENT DISTRICT: HOMER NATURAL GAS SPECIAL ASSESSMENT DISTRICT.

I/we affirm that I/we am/are the owner(s) of the following lots in the Special Assessment District (give legal description):

Parcel ID

17732025 T 6S R 13W SEC 20 SEWARD MERIDIAN HM 0820042 PIONEER VISTAS SUB UNIT NO 4 LOT 1 BLK 3

I/We object to the HOMER NATURAL GAS SPECIAL ASSESSMENT DISTRICT.

Reasons/Comments: + Worry about affording the expense of the
cost to switch to natural gas. I also Feel there is not a
reliable source at this time. IF we choose not to use
this source, the cost of the infastructure is too great.

PROPERTY OWNER'S PRINTED NAME, SIG	SNATURE and DATE:	
Maureen Wilkinson	Manahihi	1.24.13
	(signature)	(date)
	(signature)	(date)
	(signature)	(date)
	(signature)	(date)

# NOTE: Please make sure that all the property owners of record print, sign and date this document. IF YOU HAVE MORE THAN ONE LOT PLEASE NOTE THIS ON THIS FORM WHEN YOU RETURN IT. OBJECTIONS WILL APPLY ONLY TO THOSE LOTS NAMED ON THIS FORM.

TO FILE AN OBJECTION COMPLETE THIS FORM AND RETURN IT TO THE OFFICE OF THE CITY CLERK BY THE DEADLINE, JANUARY 25, 2013, 5:00 P.M.

> City of Homer Office of the City Clerk 491 E. Pioneer Avenue Homer, Alaska 99603

Ord 13-02 - E

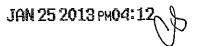
HOWER, AK 99603 277 LEE DR

. .

WILKINSON MAUREEN E



•



TO SPECIAL ASSESSMENT DISTRICT

#### SPECIAL ASSESSMENT DISTRICT: HOMER NATURAL GAS SPECIAL ASSESSMENT DISTRICT.

I/we affirm that I/we am/are the owner(s) of the following lots in the Special Assessment District (give legal description):

	Parcel ID	Legal Description		
$\checkmark$		T 6S R 13W SEC 20 SEWARD MERIDIAN HM 0820042 PIONEER VISTAS SUB UNIT NO 4 LOT 5 BLK 1		

I/We object to the HOMER NATURAL GAS SPECIAL ASSESSMENT DISTRICT.

Reasons/Comments: the chans A loca  $\alpha$ 100

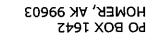
PROPERTY OW	NER'S PRINTED NAME, SI	GNATURE and DATE:	
Janet	Basel	Janekowa	1-25-13
		(signature)	(date)
Dudas	Romn	Daugher Bauth	1-2313
ļ		(Signature)	(date)
		(signature)	(date)
		(signature)	(date)

NOTE: Please make sure that all the property owners of record print, sign and date this document. IF YOU HAVE MORE THAN ONE LOT PLEASE NOTE THIS ON THIS FORM WHEN YOU RETURN IT. OBJECTIONS WILL APPLY ONLY TO THOSE LOTS NAMED ON THIS FORM.

TO FILE AN OBJECTION COMPLETE THIS FORM AND RETURN IT TO THE OFFICE OF THE CITY CLERK BY THE DEADLINE, JANUARY 25, 2013, 5:00 P.M.

> City of Homer Office of the City Clerk 491 E. Pioneer Avenue Homer, Alaska 99603

Ord.13-02 - E



.

•

,

BOWEN DOUGLAS L & JANET G

•

3,1



TO SPECIAL ASSESSMENT DISTRICT

#### SPECIAL ASSESSMENT DISTRICT: HOMER NATURAL GAS SPECIAL ASSESSMENT DISTRICT.

I/we affirm that I/we am/are the owner(s) of the following lots in the Special Assessment District (give legal description):

Parcel ID Legal Description 17732036 T 6S R 13W SEC 20 SEWARD MERIDIAN HM 0930059 PIONEER VISTAS UNIT 11 LOT 10A BLK 3

# I/We object to the HOMER NATURAL GAS SPECIAL ASSESSMENT DISTRICT.

Reasons/Comments: e 105 vme s

PROPERTY OWNER'S PRINTED NAME, SIG		
Jam + Bover	ane foren	1-25-13
	() (signature)	(date)
Doug Bourn	Dendalus L. Rowin	1-25-13
	(signature)	(date)
	(signature)	(date)
	(signature)	(date)

# NOTE: Please make sure that all the property owners of record print, sign and date this document. IF YOU HAVE MORE THAN ONE LOT PLEASE NOTE THIS ON THIS FORM WHEN YOU RETURN IT. OBJECTIONS WILL APPLY ONLY TO THOSE LOTS NAMED ON THIS FORM.

TO FILE AN OBJECTION COMPLETE THIS FORM AND RETURN IT TO THE OFFICE OF THE CITY CLERK BY THE DEADLINE, JANUARY 25, 2013, 5:00 P.M.

> City of Homer Office of the City Clerk 491 E. Pioneer Avenue Homer, Alaska 99603

Ord 13-02 - E

HOWER, AK 99603 PO BOX 1642 ٢.

·...,

BOWEN DOUG L

۰.



•

.

-

TO SPECIAL ASSESSMENT DISTRICT

# SPECIAL ASSESSMENT DISTRICT: HOMER NATURAL GAS SPECIAL ASSESSMENT DISTRICT.

I/we affirm that I/we am/are the owner(s) of the following lots in the Special Assessment District (give legal description):

Parcel ID	Legal Description		
	T 6S R 13W SEC 20 SEWARD MERIDIAN HM 0930059 PIONEER VISTAS UNIT 11 LOT 10A BLK 3		
<u>, 1</u>			

 $\ensuremath{\bigwedge}$  I/We object to the HOMER NATURAL GAS SPECIAL ASSESSMENT DISTRICT.

change aver Reasons/Comments: \_ The 15 allocat

PROPERTY OWNER'S PRINTED NAME, SIGNATURE and DATE:

Janet Bowen	benet Breeze	1-25-13
	(signature)	(date)
Douglas Bowen	Daugh L Ban	en 1-23-13
¥	(signature)	(date)
	(signature)	(date)
	(signature)	(date)

# NOTE: Please make sure that all the property owners of record print, sign and date this document. IF YOU HAVE MORE THAN ONE LOT PLEASE NOTE THIS ON THIS FORM WHEN YOU RETURN IT. OBJECTIONS WILL APPLY ONLY TO THOSE LOTS NAMED ON THIS FORM.

TO FILE AN OBJECTION COMPLETE THIS FORM AND RETURN IT TO THE OFFICE OF THE CITY CLERK BY THE DEADLINE, JANUARY 25, 2013, 5:00 P.M.

> City of Homer Office of the City Clerk 491 E. Pioneer Avenue Homer, Alaska 99603

HOMER, AK 99603 PO BOX 1642 ъ

BOWEN JANET G



Ord.13-02 - E

.

JAN 25 2013 AM11:25

# TO SPECIAL ASSESSMENT DISTRICT

# SPECIAL ASSESSMENT DISTRICT: HOMER NATURAL GAS SPECIAL ASSESSMENT DISTRICT.

I/we affirm that I/we am/are the owner(s) of the following lots in the Special Assessment District (give legal description):

Parcel IDLegal Description17901024T 6S R 13W SEC 15 SEWARD MERIDIAN HM 0990063 JACK GIST SUB LOT 317901028T 6S R 13W SEC 15 SEWARD MERIDIAN HM 2002027 JACK GIST SUB NO 217901029LOT 1-AT 6S R 13W SEC 15 SEWARD MERIDIAN HM 2002027 JACK GIST SUB NO 2LOT 1-AT 6S R 13W SEC 15 SEWARD MERIDIAN HM 2002027 JACK GIST SUB NO 2LOT 1-B

I/We object to the HOMER NATURAL GAS SPECIAL ASSESSMENT DISTRICT.

Reasons/Comments: \_\_

PROPERTY OWNER'S PRINTED NAME, SIGNATURE and DATE: (date signature (date) -B.Moss -18-13 arbitte Moss -18-13 (signature)

NOTE: Please make sure that all the property owners of record print, sign and date this document. IF YOU HAVE MORE THAN ONE LOT PLEASE NOTE THIS ON THIS FORM WHEN YOU RETURN IT. OBJECTIONS WILL APPLY ONLY TO THOSE LOTS NAMED ON THIS FORM.

TO FILE AN OBJECTION COMPLETE THIS FORM AND RETURN IT TO THE OFFICE OF THE CITY CLERK BY THE DEADLINE, JANUARY 25, 2013, 5:00 P.M.

номек, AK 99603 PO BOX 1115

e

\_

MOSS CHRISTOPHER & PAT ET AL



e

Ņ

÷

# CITY OF HOMER PROPERTY OWNER'S

STATEMENT OF OBJECTION

JAN 25 2013 PM01:56

TO SPECIAL ASSESSMENT DISTRICT

# SPECIAL ASSESSMENT DISTRICT: HOMER NATURAL GAS SPECIAL ASSESSMENT DISTRICT.

I/we affirm that I/we am/are the owner(s) of the following lots in the Special Assessment District (give legal description):

Parcel ID Legal Description

17902084 T 6S R 13W SEC 16 SEWARD MERIDIAN HM 2005001 ALM SUB NO 2 LOT 2-A 17904011 T 6S R 13W SEC 16 SEWARD MERIDIAN HM 0630495 JAMES WADDELL BOUNDARY SURVEY LOT 1-C TRACT 1

1/We object to the HOMER NATURAL GAS SPECIAL ASSESSMENT DISTRICT.

Reasons/Comments: emall of amox a Jesel income of changing

PROPERTY OWNER'S PRINTED NAME, SIGNATURE and DATE:

Marihus V.	PREUDET	Maulin V. Dimost	1-25-13	
, ,		( ) (signature)	(date)	

 (signature)	(date)	
(signature)	(date)	
 (signature)	(date)	

NOTE: Please make sure that all the property owners of record print, sign and date this document. IF YOU HAVE MORE THAN ONE LOT PLEASE NOTE THIS ON THIS FORM WHEN YOU RETURN IT. OBJECTIONS WILL APPLY ONLY TO THOSE LOTS NAMED ON THIS FORM.

TO FILE AN OBJECTION COMPLETE THIS FORM AND RETURN IT TO THE OFFICE OF THE CITY CLERK BY THE DEADLINE, JANUARY 25, 2013, 5:00 P.M.

Schamage of Sune

n.,

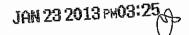
• •

.

> PO BOX 121 POMER, AK 99603

PREVOST MARILYN V





TO SPECIAL ASSESSMENT DISTRICT

# SPECIAL ASSESSMENT DISTRICT: HOMER NATURAL GAS SPECIAL ASSESSMENT DISTRICT.

I/we affirm that I/we am/are the owner(s) of the following lots in the Special Assessment District (give legal description):

Parcel ID

17902154 T 6S R 13W SEC 16 SEWARD MERIDIAN HM 2008048 STREAM HILL PARK 17902158 UNIT 2 TRACT B

T 6S R 13W SEC 16 SEWARD MERIDIAN HM 2008048 STREAM HILL PARK UNIT 2 TRACT F

I/We object to the HOMER NATURAL GAS SPECIAL ASSESSMENT DISTRICT.

Reasons/Comments:

730224

PROPERTY OWNER'S PRINTED NAME, SIGNATURE and DATE:

		(signature)	(date)
Shila Hough	She	April	1-182013
4.		(signature)	(date)
		(signature)	(date)
		(signature)	(date)

NOTE: Please make sure that all the property owners of record print, sign and date this document. IF YOU HAVE MORE THAN ONE LOT PLEASE NOTE THIS ON THIS FORM WHEN YOU RETURN IT. OBJECTIONS WILL APPLY ONLY TO THOSE LOTS NAMED ON THIS FORM.

TO FILE AN OBJECTION COMPLETE THIS FORM AND RETURN IT TO THE OFFICE OF THE CITY CLERK BY THE DEADLINE, JANUARY 25, 2013, 5:00 P.M.

> City of Homer Office of the City Clerk 491 E. Pioneer Avenue Homer, Alaska 99603

Ord.13-02 - E



.

HOUGH MICHAEL

HOWER, AK 99603 PO BOX 291

248

TO SPECIAL ASSESSMENT DISTRICT

#### SPECIAL ASSESSMENT DISTRICT: HOMER NATURAL GAS SPECIAL ASSESSMENT DISTRICT.

I/we affirm that I/we am/are the owner(s) of the following lots in the Special Assessment District (give legal description):

Parcel IDLegal Description17906221T 6S R 13W SEC 16 SEWARD MERIDIAN HM 0860096 A A MATTOX NO 6 LOT1791320716-B117913208T 6S R 13W SEC 21 SEWARD MERIDIAN HM 0610256 VIRGINIA LYN SUB LOT41T 6S R 13W SEC 21 SEWARD MERIDIAN HM 0610256 VIRGINIA LYN SUB LOT42

I/We object to the HOMER NATURAL GAS SPECIAL ASSESSMENT DISTRICT.

The City of Homer should not be involved Funding infrastructure for ENSTAR, a private Reasons/Comments: \_\_\_\_\_ natural gas company

PROPERTY OWNER'S PRINTED NAME,	SIGNATURE and DATE:	
CAROL A. SACHECK	MAN G Smalles	1-23-2013
	(signature)	(date)
	(signature)	(date)
	(signature)	(date)

(signature)

(date)

NOTE: Please make sure that all the property owners of record print, sign and date this document. IF YOU HAVE MORE THAN ONE LOT PLEASE NOTE THIS ON THIS FORM WHEN YOU RETURN IT. OBJECTIONS WILL APPLY ONLY TO THOSE LOTS NAMED ON THIS FORM.

TO FILE AN OBJECTION COMPLETE THIS FORM AND RETURN IT TO THE OFFICE OF THE CITY CLERK BY THE DEADLINE, JANUARY 25, 2013, 5:00 P.M.

. .

.

1

ł

.

Ź.

SACHECK CAROL

.



CITY OF HOMER PROPERTY OWNER'S STATEMENT OF OBJECTION TO SPECIAL ASSESSMENT DISTRICT JAN 23 2013 SPECIAL ASSESSMENT DISTRICT: HOMER NATURAL GAS SPECIAL ASSESSMENT DISTRIC I/we affirm that I/we am/are the owner(s) of the following lots in the Special Assessment District (give legal description): Parcel ID Legal Description 10020 T 6S R 13W SEC 14 SEWARD MERIDIAN нм 0731555 **CHARLES R HART &** JAMES O CAMPBELL PROPERTY TRACT 52A 7915030 T 6S R 13W SEC 22 SEWARD MERIDIAN HM THAT PORTION OF GOVT LOT 13 LYING NORTH OF KACHEMAK DRIVE parcets proporties. I/We object to the HOMER NATURAL GAS SPECIAL ASSESSMENT DISTRICT. are conservation lan escribed above Reasons/Comments: There would VA TO errer*ade*or Dievenen <u>chtw</u> CX an Im Jatua Assesmen PROPERTY OWNER'S PRINTED NAME, SIGNATURE and DATE: louw (JN) (signature) 2000 (signature) (date) (signature) (date) (signature) (date)

NOTE: Please make sure that all the property owners of record print, sign and date this document. IF YOU HAVE MORE THAN ONE LOT PLEASE NOTE THIS ON THIS FORM WHEN YOU RETURN IT. OBJECTIONS WILL APPLY ONLY TO THOSE LOTS NAMED ON THIS FORM.

TO FILE AN OBJECTION COMPLETE THIS FORM AND RETURN IT TO THE OFFICE OF THE CITY CLERK BY THE DEADLINE, JANUARY 25, 2013, 5:00 P.M.

> City of Homer Office of the City Clerk 491 E. Pioneer Avenue Homer, Alaska 99603 Ord. 13-02 - E



HOWER, AK 99603 PO BOX 4084

.

MOUW JOHN & MARIKA JOINT REVOCABLE TRUST

252

۰,

TO SPECIAL ASSESSMENT DISTRICT

#### SPECIAL ASSESSMENT DISTRICT: HOMER NATURAL GAS SPECIAL ASSESSMENT DISTRICT.

I/we affirm that I/we am/are the owner(s) of the following lots in the Special Assessment District (give legal description):

Parcel	ID							Le	gal Des	crip	tion			震度域	
179131		T 6S 28	R 1	3W :	SEC 2	1 SE	WARD	MER	<b>IDIAN</b>	НМ	0610256	VIRGINI	A LYN	SUB	LOT

I/We object to the HOMER NATURAL GAS SPECIAL ASSESSMENT DISTRICT.

Reasons/Comments: The Plan U	ill concieved at a Time when There
A	of natural gav in Cook Inlet.
	and upgrade costs un Known,

PROPERTY OV	NNER'S PRINTED N	IAME, SIGNATURE and DATE:	
Thomas	Kerns	type	1-17-13
		(signature)	(date)
Debora	Kems	_ Ouborn Verus	1-17-13
		(signature)	(date)
		(signature)	(date)
		(signature)	(date)

NOTE: Please make sure that all the property owners of record print, sign and date this document. IF YOU HAVE MORE THAN ONE LOT PLEASE NOTE THIS ON THIS FORM WHEN YOU RETURN IT. OBJECTIONS WILL APPLY ONLY TO THOSE LOTS NAMED ON THIS FORM.

TO FILE AN OBJECTION COMPLETE THIS FORM AND RETURN IT TO THE OFFICE OF THE CITY CLERK BY THE DEADLINE, JANUARY 25, 2013, 5:00 P.M.

> City of Homer Office of the City Clerk 491 E. Pioneer Avenue Homer, Alaska 99603 Ord. 13-02 - E



. . .

KERNS THOMAS R & DEBORA A

HOWER, AK 99603 PO BOX 4042

.

...

TO SPECIAL ASSESSMENT DISTRICT

#### SPECIAL ASSESSMENT DISTRICT: HOMER NATURAL GAS SPECIAL ASSESSMENT DISTRICT.

I/we affirm that I/we am/are the owner(s) of the following lots in the Special Assessment District (give legal description):

Parcel ID					Legal De	scrip	tion				
17913108		13W	SEC 2	1 SEWARD	MERIDIAN	ΗM	0610256	VIRGINIA	LYN	SUB L	LOT
	27										

I/We object to the HOMER NATURAL GAS SPECIAL ASSESSMENT DISTRICT.

Reasons/Com	ments:	The City	of Homer	should_	not	be inv	olved
							natural gas
	-					p.,	Jus-
Сотран	<i></i>						

PROPERTY OWN	IER'S PRINTED NAM	ME, SIGNATURE and DATE:		
CAROL A.	SACHECK	CANY ASMAN	1-23-2013	
		L (signature)	(date)	
		(signature)	(date)	
		(signature)	(date)	
		(signature)	(date)	

NOTE: Please make sure that all the property owners of record print, sign and date this document. IF YOU HAVE MORE THAN ONE LOT PLEASE NOTE THIS ON THIS FORM WHEN YOU RETURN IT. OBJECTIONS WILL APPLY ONLY TO THOSE LOTS NAMED ON THIS FORM.

TO FILE AN OBJECTION COMPLETE THIS FORM AND RETURN IT TO THE OFFICE OF THE CITY CLERK BY THE DEADLINE, JANUARY 25, 2013, 5:00 P.M.

> City of Homer Office of the City Clerk 491 E. Pioneer Avenue Homer, Alaska 99603 Ord. 13-02 - E



.

SACHECK CAROL A

HOMER, AK 99603 PO BOX 2032

. • .

1  $\mathcal{M}$ : , 11 -,

TO SPECIAL ASSESSMENT DISTRICT

#### SPECIAL ASSESSMENT DISTRICT: HOMER NATURAL GAS SPECIAL ASSESSMENT DISTRICT.

7

۰.

I/we affirm that I/we am/are the owner(s) of the following lots in the Special Assessment District (give legal description):

Parcel ID Legal Description

17913207 T 6S R 13W SEC 21 SEWARD MERIDIAN HM 0610256 VIRGINIA LYN SUB LOT

T 6S R 13W SEC 21 SEWARD MERIDIAN HM 0610256 VIRGINIA LYN SUB LOT 42

I/We object to the HOMER NATURAL GAS SPECIAL ASSESSMENT DISTRICT.

Reasons/Comments: The Plan is illooncieved at a Time when
There are predicted shortages of natural gas in Cookinlet.
IT I Also expensive, and Marade Costs are unknown. Fingly
This lot has no access, and is wertands, and unbuildes 4

PROPERTY OWN	ER'S PRINTED N	NAME, SIGNATURE and DATE:		
Thomas	KRMJ	Jul	1-17-13	
·		(signature)	(date)	
Debora	Herns	Debora Venz	1-17-13	
		(signature)	(date)	
		(signature)	(date)	
		(signature)	(date)	

NOTE: Please make sure that all the property owners of record print, sign and date this document. IF YOU HAVE MORE THAN ONE LOT PLEASE NOTE THIS ON THIS FORM WHEN YOU RETURN IT. OBJECTIONS WILL APPLY ONLY TO THOSE LOTS NAMED ON THIS FORM.

TO FILE AN OBJECTION COMPLETE THIS FORM AND RETURN IT TO THE OFFICE OF THE CITY CLERK BY THE DEADLINE, JANUARY 25, 2013, 5:00 P.M.

> City of Homer Office of the City Clerk 491 E. Pioneer Avenue Homer, Alaska 99603 Ord. 13-02 - E



KERNS THOMAS

номев, Ак 99603 Ро вох 4042

,

.

ŝ,

J,

۰.

.'

.

.

258

# CITY OF HOMER PROPERTY OWNER'S

STATEMENT OF OBJECTION

JAN 23 2013 PM01:08 / CK

TO SPECIAL ASSESSMENT DISTRICT

#### SPECIAL ASSESSMENT DISTRICT: HOMER NATURAL GAS SPECIAL ASSESSMENT DISTRICT.

I/we affirm that I/we am/are the owner(s) of the following lots in the Special Assessment District (give legal description):

Parcel ID 17913207 T 6S R 13W SEC 21 SEWARD MERIDIAN HM 0610256 VIRGINIA LYN SUB LOT 41 T 6S R 13W SEC 21 SEWARD MERIDIAN HM 0610256 VIRGINIA LYN SUB LOT 42

I/We object to the HOMER NATURAL GAS SPECIAL ASSESSMENT DISTRICT.

is il concreved Reasons/Comments: 0 hatura and 180 Sive 13 avad (075 ast GCLU and No

PROPERTY OWNER'S PRIM	ITED NAME, SIGNATURE and DATE: 🥜	
Thomas Ker	ns for	617-13
_	(signature)	(date)
Debora Kern	n. Debonikenz	1-17-13
	(signature)	(date)
	(signature)	(date)
	(signature)	(date)

NOTE: Please make sure that all the property owners of record print, sign and date this document. IF YOU HAVE MORE THAN ONE LOT PLEASE NOTE THIS ON THIS FORM WHEN YOU RETURN IT. OBJECTIONS WILL APPLY ONLY TO THOSE LOTS NAMED ON THIS FORM.

TO FILE AN OBJECTION COMPLETE THIS FORM AND RETURN IT TO THE OFFICE OF THE CITY CLERK BY THE DEADLINE, JANUARY 25, 2013, 5:00 P.M.

Ord 13-02 - E

.

. .

Ċ

a · 🕨

HOWER, AK 99603 PO BOX 4042

.

·

KERNS DEBORA

•



# CITY OF HOMER PROPERTY OWNER'S

STATEMENT OF OBJECTION

TO SPECIAL ASSESSMENT DISTRICT

#### SPECIAL ASSESSMENT DISTRICT: HOMER NATURAL GAS SPECIAL ASSESSMENT DISTRICT.

I/we affirm that I/we am/are the owner(s) of the following lots in the Special Assessment District (give legal description):

Parcel ID					Legal Des	cript	ion			
17914022	2 T 6S R 16	13W SE	C 21	SEWARD		нм	0840051	FRITZ SU	JB UNIT	2 L0
	object t	o the H	OMER		AL GAS SPEC		ASSESSME			
Reasons/Co	omments	: <u> </u>	_	all .	of Home	r ve	will yone s	benef. Should	pay.	
from Also	W o	od 1	<u>`</u> S	me	2 504	د ۲ <u>۰ م</u>		heat,		
PROPERTY	OWNER'S	PRINTE	d nam	1E, SIGNA	TURE and DA	TE:		10-14	-2017	
	the	AL	4	170	(signati	ıre)		(date)	-2012	
		X.	4		(signati	ıre)		(date)	~	
					(signatu	ire)		(date)		
		-			(signatu	ıre)		(date)		

NOTE: Please make sure that all the property owners of record print, sign and date this document. IF YOU HAVE MORE THAN ONE LOT PLEASE NOTE THIS ON THIS FORM WHEN YOU RETURN IT. OBJECTIONS WILL APPLY ONLY TO THOSE LOTS NAMED ON THIS FORM.

TO FILE AN OBJECTION COMPLETE THIS FORM AND RETURN IT TO THE OFFICE OF THE CITY CLERK BY THE DEADLINE, JANUARY 25, 2013, 5:00 P.M.

> City of Homer Office of the City Clerk 491 E. Pioneer Avenue Homer, Alaska 99603 Ord. 13-02 - E

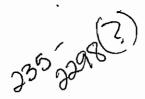


ETZWILER CHRISTOPHER D & KRISTA M

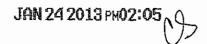
÷. •

3966 МАТТОХ RD 3966 МАТТОХ RD

UAN 2.7 2013



# CITY OF HOMER PROPERTY OWNER'S STATEMENT OF OBJECTION TO SPECIAL ASSESSMENT DISTRICT



#### SPECIAL ASSESSMENT DISTRICT: HOMER NATURAL GAS SPECIAL ASSESSMENT DISTRICT.

I/we affirm that I/we am/are the owner(s) of the following lots in the Special Assessment District (give legal description):

Parcel ID Legal Description 7919404 T 6S R 13W SEC 21 SEWARD MERIDIAN HM 0000839 BAY VIEW SUB LOT 73 919411 T 6S R 13W SEC 21 SEWARD MERIDIAN HM 0000839 BAY VIEW SUB LOT 13 T 6S R 13W SEC 21 SEWARD MERIDIAN HM 0000839 BAY VIEW SUB LOT 12 17919412 Doesn't count do to James Jean Wadland Trust asister, not objecting 1919405

**I/We object to the HOMER NATURAL GAS SPECIAL ASSESSMENT DISTRICT.** 

Reasons/Comments: Costs would cause	me to go
broke, I have a very good	oil hester +
could not afford to replace it.	
Have 2nd lot = Parcel 1791	2 tost Count
	Valid \$
PROPERTY OWNER'S PRINTED NAME, SIGNATURE and DATE:	
Barbara C. Walker	1/24/13
(signature)	(date)
· ·	
(signature)	(date)
(signature)	(date)
(signature)	(date)

NOTE: Please make sure that all the property owners of record print, sign and date this document. IF YOU HAVE MORE THAN ONE LOT PLEASE NOTE THIS ON THIS FORM WHEN YOU RETURN IT. OBJECTIONS WILL APPLY ONLY TO THOSE LOTS NAMED ON THIS FORM.

TO FILE AN OBJECTION COMPLETE. THIS FORM AND RETURN IT TO THE OFFICE OF THE CITY CLERK BY THE DEADLINE, JANUARY 25, 2013, 5:00 P.M.

Ord.13-02 - E



HOMER, AK 99603 **1206 OCEAN DR** 

Э АЯАВЯАВ ЯЭЧАМ

÷

, ·

. . .

.

.

.

.. .

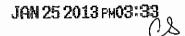
te de la construction de la construction La construction de la construction La construction de la construction

 $\dot{I}$ 

Ŷ

a. <sup>200</sup>

1



TO SPECIAL ASSESSMENT DISTRICT

#### SPECIAL ASSESSMENT DISTRICT: HOMER NATURAL GAS SPECIAL ASSESSMENT DISTRICT.

I/we affirm that I/we am/are the owner(s) of the following lots in the Special Assessment District (give legal description):

	P;	arc	el	ID								<u>.</u>		e de l	egal D	escrip	otion	N. Igra	Sec.3				
$\checkmark$	17	'92	10	09	Т	65	R	13	w	SEC	21	SEW	ARD	ME		нм	00008	39	BAY	VIEV	V SUB	LOT	157
																							Í
														_									

🕱 I/We object to the HOMER NATURAL GAS SPECIAL ASSESSMENT DISTRICT.

Reasons/Comments:	PER	Lot	15	NOT	EQUITABLE	75	PROFERIN
OUNERS.							

PROPERTY OWNER'S PRINTED NAME, SIGNATURE and DATE:

JANES V HUNTER	Jano V Hunter	1-24-13
	(signature)	(date)
MAUREEN C HUNTER	Marger C Hecter	1-24-13
· · ·	(signature)	(date)
	(signature)	(date)
	(signature)	(date)

NOTE: Please make sure that all the property owners of record print, sign and date this document. IF YOU HAVE MORE THAN ONE LOT PLEASE NOTE THIS ON THIS FORM WHEN YOU RETURN IT. OBJECTIONS WILL APPLY ONLY TO THOSE LOTS NAMED ON THIS FORM.

TO FILE AN OBJECTION COMPLETE THIS FORM AND RETURN IT TO THE OFFICE OF THE CITY CLERK BY THE DEADLINE, JANUARY 25, 2013, 5:00 P.M.

> City of Homer Office of the City Clerk 491 E. Pioneer Avenue Homer, Alaska 99603

í



1

,\*

O NABAUAM & V SAMAL ATTUUH

1407 BAY AVE 1407 BAY AVE

# CITY OF HOMER PROPERTY OWNER'S

STATEMENT OF OBJECTION

JAN 25 2013 AM11:25

TO SPECIAL ASSESSMENT DISTRICT

### SPECIAL ASSESSMENT DISTRICT: HOMER NATURAL GAS SPECIAL ASSESSMENT DISTRICT.

I/we affirm that I/we am/are the owner(s) of the following lots in the Special Assessment District (give legal description):

Parcel ID		Legal Description	
17924011	TRACT B BEGINNING	WARD MERIDIAN HM 0000587 AT THE NORTHEAST CORNER OF I H 200 FT TH EAST 200 FT TH NOR	LOT 3 TRACT B PROCEED
	object to the HOMER N	IATURAL GAS SPECIAL ASSESSME	INT DISTRICT.
PROPERTY PATRIC	OWNER'S PRINTED NAME,	SIGNATURE and DATE:	$\frac{1/25/2013}{(\text{date})}$
	TTE MOSS	(signature) (signature) (signature) (signature)	$\frac{1723}{(\text{date})}$ $\frac{1723}{172}$ $\frac{1723}{(\text{date})}$ $\frac{1723}{(\text{date})}$

NOTE: Please make sure that all the property owners of record print, sign and date this document. IF YOU HAVE MORE THAN ONE LOT PLEASE NOTE THIS ON THIS FORM WHEN YOU RETURN IT. OBJECTIONS WILL APPLY ONLY TO THOSE LOTS NAMED ON THIS FORM.

TO FILE AN OBJECTION COMPLETE THIS FORM AND RETURN IT TO THE OFFICE OF THE CITY CLERK BY THE DEADLINE, JANUARY 25, 2013, 5:00 P.M.

> City of Homer Office of the City Clerk 491 E. Pioneer Avenue Homer, Alaska 99603

Ord.13-02 - E

:



MOSS ROBERT & CHARLOTTE & MOSS CHRISTOPHER & PAT

HOMER, AK 99603 PO BOX 1115

TO SPECIAL ASSESSMENT DISTRICT

#### SPECIAL ASSESSMENT DISTRICT: HOMER NATURAL GAS SPECIAL ASSESSMENT DISTRICT.

I/we affirm that I/we am/are the owner(s) of the following lots in the Special Assessment District (give legal description):

Parcel ID 17928058 T 6S R 13W SEC 15 SEWARD MERIDIAN HM 2004063 TIETJEN SUB NO 8 TRACT H-3B

**I/We object to the HOMER NATURAL GAS SPECIAL ASSESSMENT DISTRICT.** 

Reasons/Comments: I Use very liffle for	11 field to heart our
building because I designed with so	las heated components
Also I am concentened why the s	apply of natural gas, how
long it will be available If Ensta	and for the installation of the
gas line, it would make more sense.	Also, I have not seen an EIS.
PROPERTY OWNER'S PRINTED NAME, SIGNATURE and DATE	: _ ´
Dale Rankes	- 1-25-17
(signature	) ' (date) '
(signature	) (date)
(signature	) (date)
(signature	) (date)

NOTE: Please make sure that all the property owners of record print, sign and date this document. IF YOU HAVE MORE THAN ONE LOT PLEASE NOTE THIS ON THIS FORM WHEN YOU RETURN IT. OBJECTIONS WILL APPLY ONLY TO THOSE LOTS NAMED ON THIS FORM.

TO FILE AN OBJECTION COMPLETE THIS FORM AND RETURN IT TO THE OFFICE OF THE CITY CLERK BY THE DEADLINE, JANUARY 25, 2013, 5:00 P.M.

> City of Homer Office of the City Clerk 491 E. Pioneer Avenue Homer, Alaska 99603 Ord. 13-02 - E

٠

٠

•

۰.


٩,,

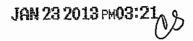
PO BOX 2888 PO BOX 2888

BANKS DALE

,







## PROPERTY OWNER'S STATEMENT OF OBJECTION

CITY OF HOMER

TO SPECIAL ASSESSMENT DISTRICT

SPECIAL ASSESSMENT DISTRICT: HOMER NATURAL GAS SPECIAL ASSESSMENT DISTRICT.

I/we affirm that I/we am/are the owner(s) of the following lots in the Special Assessment District (give legal description):

Parcel ID	Legal Description
17930048	T 6S R 13W SEC 15 Seward Meridian HM 2012043 COOPER SUB HAALAND
	ADDN LOT 7-A

☑ I/We object to the HOMER NATURAL GAS SPECIAL ASSESSMENT DISTRICT.

has been rushe	A. Parcels are no	1
<b>`</b>		- Any
· ·		Jupphy
, '		many
ATURE and DATE: Dason Herreman	1/23/13	
(signature)	(date)	
(signature)	(date)	
(signature)	(date)	_
	rs, aportments). No not cost benefic et price for the TURE and DATE: (signature) (signature)	TURE and DATE: <u>a.son</u> <u>Herreman</u> <u>1/23/13</u> (signature) (date) (signature) (date)

(signature)

(date)

NOTE: Please make sure that all the property owners of record print, sign and date this document. IF YOU HAVE MORE THAN ONE LOT PLEASE NOTE THIS ON THIS FORM WHEN YOU RETURN IT. OBJECTIONS WILL APPLY ONLY TO THOSE LOTS NAMED ON THIS FORM.

TO FILE AN OBJECTION COMPLETE THIS FORM AND RETURN IT TO THE OFFICE OF THE CITY CLERK BY THE DEADLINE, JANUARY 25, 2013, 5:00 P.M.



,

t in the second s

.

· \_•



GCW2019 .

.

.

PO BOX 2717

.2

ð 1<sub>. 14</sub> the state of the ær fri .

. -2 . . N. . . . .

с - <u>-</u>

£ .

2

the stand of the

· · · ·

.

.

2

·. · · ·

ن ، <sub>مر</sub>ې

HOWER, AK 99603

HERREMAN JASON K

#### CITY OF HOMER PROPERTY OWNER'S STATEMENT OF OBJECTION TO SPECIAL ASSESSMENT DISTRICT

TO SPECIAL ASSESSMENT DISTRICT

#### SPECIAL ASSESSMENT DISTRICT: HOMER NATURAL GAS SPECIAL ASSESSMENT DISTRICT.

I/we affirm that I/we am/are the owner(s) of the following lots in the Special Assessment District (give legal description):

Parcel ID

17931013 T 6S R 13W SEC 16 SEWARD MERIDIAN HM 0830019 MEADOW-WOOD PLACE SUB AMENDED LOT 15 BLK 1

☑ I/We object to the HOMER NATURAL GAS SPECIAL ASSESSMENT DISTRICT.

Reasons/Comments: Meadow is a ZONE that liquidity it	
We had an earthquake / My house logistical	
Cannot use Gas/	

PROPERTY OWNER'S PRINTED NAME, SIGNA	TURE and DATE:	Trustee) 1	
Coval J. Ricketts - Yotter	Conf Rickette-	Yatter 1/24/13	
	(signature)	(date) /	_

(signature)	(date)	
(signature)	(date)	
(signature)	(date)	

NOTE: Please make sure that all the property owners of record print, sign and date this document. IF YOU HAVE MORE THAN ONE LOT PLEASE NOTE THIS ON THIS FORM WHEN YOU RETURN IT. OBJECTIONS WILL APPLY ONLY TO THOSE LOTS NAMED ON THIS FORM.

TO FILE AN OBJECTION COMPLETE THIS FORM AND RETURN IT TO THE OFFICE OF THE CITY CLERK BY THE DEADLINE, JANUARY 25, 2013, 5:00 P.M.

HALIBUT COVE, AK 99603 PO BOX 6436

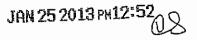
RICKETTS LEE M FAMILY TRUST

--



.

Ord.13-02 - E



TO SPECIAL ASSESSMENT DISTRICT

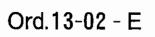
#### SPECIAL ASSESSMENT DISTRICT: HOMER NATURAL GAS SPECIAL ASSESSMENT DISTRICT.

I/we affirm that I/we am/are the owner(s) of the following lots in the Special Assessment District (give legal description):

Parcel ID	Lega	I Description	
	T 6S R 13W SEC 16 SEWARD MERII SUB AMENDED LOT 11 BLK 1	DIAN HM 0830019	MEADOW-WOOD PLACE
M			
Reasons/Co	pbject to the HOMER NATURAL GAS nments: We stready houe	1 1	ent district. chicol infrastruch
would	he better to devote	money to	developing sustained
Vironne	ntelly less damaging re.	newsple electro	ncity such as a
ar to	dol. Also Why spend a	woney an inf resource dr	restructure that
ROPERTY	WNER'S PRINTED NAME, SIGNATURE a		0
Ario	Slare(s	ignature)	(date)
_	(s	ignature)	(date)
_	(s	ignature)	(date)
	(s	ignature)	(date)

NOTE: Please make sure that all the property owners of record print, sign and date this document. IF YOU HAVE MORE THAN ONE LOT PLEASE NOTE THIS ON THIS FORM WHEN YOU RETURN IT. OBJECTIONS WILL APPLY ONLY TO THOSE LOTS NAMED ON THIS FORM.

TO FILE AN OBJECTION COMPLETE THIS FORM AND RETURN IT TO THE OFFICE OF THE CITY CLERK BY THE DEADLINE, JANUARY 25, 2013, 5:00 P.M.





.

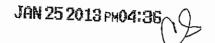
.

•

LOWE CATRIONA J

4658 TAMARA 57 HOMER, AK 99603

•



TO SPECIAL ASSESSMENT DISTRICT

#### SPECIAL ASSESSMENT DISTRICT: HOMER NATURAL GAS SPECIAL ASSESSMENT DISTRICT.

I/we affirm that I/we am/are the owner(s) of the following lots in the Special Assessment District (give legal description):

Legal Description Parcel ID 17931025 T 6S R 13W SEC 16 SEWARD MERIDIAN HM 0830019 MEADOW-WOOD PLACE SUB AMENDED LOT 27 BLK 2 I/We object to the HOMER NATURAL GAS SPECIAL ASSESSMENT DISTRICT. Reasons/Comments: PROPERTY OWNER'S PRINTED NAME, SIGNATURE and DATE: (signature) (date) Rasse (signature) (date) (signature) (date) (signature) (date)

NOTE: Please make sure that all the property owners of record print, sign and date this document. IF YOU HAVE MORE THAN ONE LOT PLEASE NOTE THIS ON THIS FORM WHEN YOU RETURN IT. OBJECTIONS WILL APPLY ONLY TO THOSE LOTS NAMED ON THIS FORM.

TO FILE AN OBJECTION COMPLETE THIS FORM AND RETURN IT TO THE OFFICE OF THE CITY CLERK BY THE DEADLINE, JANUARY 25, 2013, 5:00 P.M.

Ord 13-02 - E



SOTO MARIA V & BLANCA G

# 

۰.

. . .

JAN

TO SPECIAL ASSESSMENT DISTRICT

#### SPECIAL ASSESSMENT DISTRICT: HOMER NATURAL GAS SPECIAL ASSESSMENT DISTRIC

I/we affirm that I/we am/are the owner(s) of the following lots in the Special Assessment District (give legal description):

Parcel ID Legal Description 17936018 T 6S R 13W SEC 22 SEWARD MERIDIAN HM 0830087 SCENIC BAY SUB LOT 2

I/We object to the HOMER I	NATURAL GAS SPECIAL ASSESSI	MENT DISTRICT.	
Reasons/Comments: We Object	of to the Homer Not	ural Gas Special 1	tassnon
Ararist for a number of reak			
AUGUNT for a forcal time infra	Another with no agura	utop of low rost-i	NOTHO
n the peninsma 3) better to 2	spend the money of that	idual incentives of	efficience
in the pentingula 3) better to 2 inservation and renewables. private infrastructure.	7) we are opposed to-	the public Horac	ang of
PROPERTY OWNER'S PRINTED NAME	, SIGNALUKE and DATE:		
Marika E. Moun	Mann E. Ma	w 1/20/13	
	(signature)	(date)	
John F Moun	(signature)	(date)	_
		(uute)	
- <u>-</u>	(signature)	(date)	
<u> </u>	(signature)	(date)	

NOTE: Please make sure that all the property owners of record print, sign and date this document. IF YOU HAVE MORE THAN ONE LOT PLEASE NOTE THIS ON THIS FORM WHEN YOU RETURN IT. OBJECTIONS WILL APPLY ONLY TO THOSE LOTS NAMED ON THIS FORM.

TO FILE AN OBJECTION COMPLETE THIS FORM AND RETURN IT TO THE OFFICE OF THE CITY CLERK BY THE DEADLINE, JANUARY 25, 2013, 5:00 P.M.

> City of Homer Office of the City Clerk 491 E. Pioneer Avenue Homer, Alaska 99603 Ord. 13-02 - E

. ..

••• ••

.

.

номек, AK 99603 PO BOX 212

••••

۰.

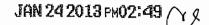
. .

.

MOUW JOHN F & MARIKA E

.





TO SPECIAL ASSESSMENT DISTRICT

#### SPECIAL ASSESSMENT DISTRICT: HOMER NATURAL GAS SPECIAL ASSESSMENT DISTRICT.

I/we affirm that I/we am/are the owner(s) of the following lots in the Special Assessment District (give legal description):

Parcel ID Legal Description

17936026 T 6S R 13W SEC 22 SEWARD MERIDIAN HM 2011036 GOLDEN CROWNED SUB

I/We object to the HOMER NATURAL GAS SPECIAL ASSESSMENT DISTRICT.

Reasons/Comments: \_\_\_\_

PROPERTY OWNER'S PRINTED NAME, SIGNATURE and DATE:					
AMY BOLLENBACH* (	ton bollentach	1-24-13			
	/(signature)	(date)			
* the Name on tax rolls	2011, 2012 and	before			
	(signature)	(date)			
15 AMY F. Bullenbach. I	am the same	Person			
	(signature)	(date)			
	(signature)	(date)			

NOTE: Please make sure that all the property owners of record print, sign and date this document. IF YOU HAVE MORE THAN ONE LOT PLEASE NOTE THIS ON THIS FORM WHEN YOU RETURN IT. OBJECTIONS WILL APPLY ONLY TO THOSE LOTS NAMED ON THIS FORM.

TO FILE AN OBJECTION COMPLETE THIS FORM AND RETURN IT TO THE OFFICE OF THE CITY CLERK BY THE DEADLINE, JANUARY 25, 2013, 5:00 P.M.

Ord.13-02 - E



ВОГГЕИВАСН АМҮ К

HOMER, AK 99603 PO BOX 3468 ł

# CITY OF HOMER PROPERTY OWNER'S

**STATEMENT OF OBJECTION** TO SPECIAL ASSESSMENT DISTRICT

JAN 24 2013 PM02:49/

SPECIAL ASSESSMENT DISTRICT: HOMER NATURAL GAS SPECIAL ASSESSMENT DISTRICT.

I/we affirm that I/we am/are the owner(s) of the following lots in the Special Assessment District (give legal description):

Parcel ID 17936027 T 6S R 13W SEC 22 SEWARD MERIDIAN HM 2011036 GOLDEN CROWNED SUB LOT 2

**I**/We object to the HOMER NATURAL GAS SPECIAL ASSESSMENT DISTRICT.

Reasons/Comments:	IT 18	NOT INMY	BEST FINANC	IAL INTEREST
RIGHT NOW	, ALSO	I HAVE	HOPE THAT	MORE EARTH.
				IN SEVERAL
VELOR				

PROPERTY OWNER'S PRINTED NAME, SIGNATURE and DATE:

·· · · · ·

(JAn 24 2013 (date) AMY BOLLENBACH\* (signature) (signature) (date) (signature) (date)

(signature)

(date)

NOTE: Please make sure that all the property owners of record print, sign and date this document. IF YOU HAVE MORE THAN ONE LOT PLEASE NOTE THIS ON THIS FORM WHEN YOU RETURN IT. OBJECTIONS WILL APPLY ONLY TO THOSE LOTS NAMED ON THIS FORM.

TO FILE AN OBJECTION COMPLETE THIS FORM AND RETURN IT TO THE OFFICE OF THE CITY CLERK BY THE DEADLINE, JANUARY 25, 2013, 5:00 P.M.

* My	Nan	ne was		C HANGED				
			Office of the City Cler	KERAM	Am	Y K_	BOLLENBACN	
PAPERS	1N	2012	491 E. Pioneer Avenu	e				
() / ) () - 2			Homer, Alaska 9960		3		. /	
+0	Amy	BOLLENBACH	1. Ord. 132027-E	E SAMO	εr	ERSO	ev.	283



;

•

, ,

HOWER, AK 99603 PO BOX 3468

- · · · ·

.

· · · \*

.

.

, BOLLENBACH AMY

.

.

284

ж.

TO SPECIAL ASSESSMENT DISTRICT

#### SPECIAL ASSESSMENT DISTRICT: HOMER NATURAL GAS SPECIAL ASSESSMENT DISTRICT.

I/we affirm that I/we am/are the owner(s) of the following lots in the Special Assessment District (give legal description):

Parcel ID

17937019 T 6S R 13W SEC 15 SEWARD MERIDIAN HM 0790104 BEAR CREEK HEIGHTS SUB LOT 3

I/We object to the HOMER NATURAL GAS SPECIAL ASSESSMENT DISTRICT.

WANT PAU Reasons/Comments: DOIN'T TO Please PURSUE INFRASTRU/JURK. SINVLES

PROPERTY OWNER'S PRINTED NAME, SIG	SNATURE and DATE:	
Christine Fontaine	( human	1-25-13
	(signature)	(date)

NOTE: Please make sure that all the property owners of record print, sign and date this document. IF YOU HAVE MORE THAN ONE LOT PLEASE NOTE THIS ON THIS FORM WHEN YOU RETURN IT. OBJECTIONS WILL APPLY ONLY TO THOSE LOTS NAMED ON THIS FORM.

TO FILE AN OBJECTION COMPLETE THIS FORM AND RETURN IT TO THE OFFICE OF THE CITY CLERK BY THE DEADLINE, JANUARY 25, 2013, 5:00 P.M.

4556 EARLY SPRING ST 4556 EARLY SPRING ST

.

.

FONTAINE CHRISTINE T



.

•

Ord.13-02 - E

.

JAN 23 2013 PM03:12

TO SPECIAL ASSESSMENT DISTRICT

# SPECIAL ASSESSMENT DISTRICT: HOMER NATURAL GAS SPECIAL ASSESSMENT DISTRICT.

I/we affirm that I/we am/are the owner(s) of the following lots in the Special Assessment District (give legal description):

Parcel :	ED.	1.1.50		Legal De	script	ion			
179380		55 R 13 B UNIT		D MERIDIAN	нм	0810033	MEADOW	WOOD	PLACE
								·	

# I/We object to the HOMER NATURAL GAS SPECIAL ASSESSMENT DISTRICT.

Reasons/Comments: I am a working (full time) mom with three
children with a very tight budget. The cost associated
with distributing natural gas to our property is well beyond
what we are able to afford, nor does it fulfill any cost
property owner's printed NAME, SIGNATURE and DATE: 9 for this project needs to be fording for this project needs to be re-evaluated before it moves forward.

	(signature)	(date)	
~ rad lice of with	$\sim$	122/13	
	(signature)	(date)	
	(signature)	(date)	
	(signature)	(date)	

NOTE: Please make sure that all the property owners of record print, sign and date this document. IF YOU HAVE MORE THAN ONE LOT PLEASE NOTE THIS ON THIS FORM WHEN YOU RETURN IT. OBJECTIONS WILL APPLY ONLY TO THOSE LOTS NAMED ON THIS FORM.

TO FILE AN OBJECTION COMPLETE THIS FORM AND RETURN IT TO THE OFFICE OF THE CITY CLERK BY THE DEADLINE, JANUARY 25, 2013, 5:00 P.M.

> City of Homer Office of the City Clerk 491 E. Pioneer Avenue Homer, Alaska 99603



......

WILSON PATRICIA K

HOWER, AK 99603 4778 ROCHELLE RD

۰.

÷

ĩ.

TO SPECIAL ASSESSMENT DISTRICT

# SPECIAL ASSESSMENT DISTRICT: HOMER NATURAL GAS SPECIAL ASSESSMENT DISTRICT.

I/we affirm that I/we am/are the owner(s) of the following lots in the Special Assessment District (give legal description):

 Parcel ID
 Legal Description

 17939023 T 6S R 13W SEC 15 SEWARD MERIDIAN HM 2004104 SCENIC VIEW SUB NO 6

 TRACT A & VACATION OF TILLY CRT TRACT A

X I/We object to the HOMER NATURAL GAS SPECIAL ASSESSMENT DISTRICT.

AB. Karl Reasons/Comments:

PROPERTY OWNER'S PRINTED NAME, SIGNATURE and DATE:

(daté) (signature) (date)

(signature)

(date)

.TAN 25 2013 PM04:42

(signature)

(date)

NOTE: Please make sure that all the property owners of record print, sign and date this document. IF YOU HAVE MORE THAN ONE LOT PLEASE NOTE THIS ON THIS FORM WHEN YOU RETURN IT. OBJECTIONS WILL APPLY ONLY TO THOSE LOTS NAMED ON THIS FORM.

TO FILE AN OBJECTION COMPLETE THIS FORM AND RETURN IT TO THE OFFICE OF THE CITY CLERK BY THE DEADLINE, JANUARY 25, 2013, 5:00 P.M.

> City of Homer Office of the City Clerk 491 E. Pioneer Avenue Homer, Alaska 99603

Ord.13-02 - E



٠

НОМЕК, АК 99603 РО ВОХ 3120

1

• •••

-

KACHEMAK BAY EQUESTRIAN ASSOCIATION INC

290

.

•

.

.

JAN 24 2013 PH02:01

TO SPECIAL ASSESSMENT DISTRICT

#### SPECIAL ASSESSMENT DISTRICT: HOMER NATURAL GAS SPECIAL ASSESSMENT DISTRICT.

I/we affirm that I/we am/are the owner(s) of the following lots in the Special Assessment District (give legal description):

Parcel ID	Legal Descriptio	n	
	RD MERIDIAN HM	0800072 BUNNELL'S SUB NO	
11 LOT 65-A			
02			{
· · ·			
I/We object to the HOMER NATURAL	GAS SPECIAL ASSE	SSMENT DISTRICT.	
Baywatch Condos is A sin Reasons/Comments: We Are bein	gle building	Containing 12 Uni	ts.
	g n ssessed		<u></u>
Seperate buildings on	12 Seperas	te lots While	-
other multivnit boildi	ngs Are b	eing Assessed	One
Fee our one building	is being	Assessed At 1	12
	building r	nta	-
PROPERTY OWNER'S PRINTED NAME, SIGNATU		н (e. Л	
Succent labores Susa	A	hurn ant	-2,01
	(signature)	(date)	
Charles C Johnson	$C \downarrow C \parallel$	1/24/13	
	(signature)	(date)	
	/		
	(signature)	(date)	
	(signature)	(date)	

NOTE: Please make sure that all the property owners of record print, sign and date this document. IF YOU HAVE MORE THAN ONE LOT PLEASE NOTE THIS ON THIS FORM WHEN YOU RETURN IT. OBJECTIONS WILL APPLY ONLY TO THOSE LOTS NAMED ON THIS FORM.

TO FILE AN OBJECTION COMPLETE THIS FORM AND RETURN IT TO THE OFFICE OF THE CITY CLERK BY THE DEADLINE, JANUARY 25, 2013, 5:00 P.M.

> City of Homer Office of the City Clerk 491 E. Pioneer Avenue Homer, Alaska 99603

Ord. 13-02 - E

•

.

Ord.13-02 - E

TO SPECIAL ASSESSMENT DISTRICT

#### SPECIAL ASSESSMENT DISTRICT: HOMER NATURAL GAS SPECIAL ASSESSMENT DISTRICT.

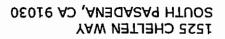
I/we affirm that I/we am/are the owner(s) of the following lots in the Special Assessment District (give legal description):

Parcel ID		Legal Description	n	
17516033CO03	T 6S R 13W SEC 19 SEW 11 LOT 65-A	ARD MERIDIAN HM	0800072 BUNNELI	'S SUB NO
■ I/We object BAy watch Reasons/Commer	Condus is A sin ts: <u>We Are being</u>	L GAS SPECIAL ASSI ngle building <u>Assessed</u> A	containing 1 sif we Ar	2 units. e 12
r	buildings on 1 - buildings are			other
our build	ling is being at building rat	Assessed A		s the
	R'S PRINTED NAME, SIGNA			
fatharne	B. Spraque	(Signature)	profue No (date)	1. <u>27,</u> 20
obert Le	uis Spraque	(signature)	(date)	1/2012
		(signature)	(date)	
		(signature)	(date)	·

NOTE: Please make sure that all the property owners of record print, sign and date this document. IF YOU HAVE MORE THAN ONE LOT PLEASE NOTE THIS ON THIS FORM WHEN YOU RETURN IT. OBJECTIONS WILL APPLY ONLY TO THOSE LOTS NAMED ON THIS FORM.

TO FILE AN OBJECTION COMPLETE THIS FORM AND RETURN IT TO THE OFFICE OF THE CITY CLERK BY THE DEADLINE, JANUARY 25, 2013, 5:00 P.M.

> City of Homer Office of the City Clerk 491 E. Pioneer Avenue Homer, Alaska 99603 Ord. 13-02 - E



٠

TRUAT YIMAA BUDAA92

· · · · ·



.

.

.

· · ·

TO SPECIAL ASSESSMENT DISTRICT

# SPECIAL ASSESSMENT DISTRICT: HOMER NATURAL GAS SPECIAL ASSESSMENT DISTRICT.

I/we affirm that I/we am/are the owner(s) of the following lots in the Special Assessment District (give legal description):

	Parcel ID			1.00	Legal Desci	riptio	<u>n</u>			
V	£7516033CO05	T 6S R 11 LOT	: 19 SE	EWARD	MERIDIAN	НМ	0800072	BUNNELL'S	SSUB	NO

↓ ↓ ↓ ↓ ↓ ↓ ↓ ↓ ↓ ↓ ↓ ↓ ↓ ↓ ↓ ↓ ↓ ↓ ↓	the HOMER NATURAL	GAS SPECIAL ASSE	SSMENT DISTRICT.
Reasons/Comments: N	Condos is A Si Ne Are being A	ngle building	SSMENT DISTRICT. E Containing 12 units E we were 12 seperation
	•		ther multiunit
beings Are	being Assesse	d one fee.	Our one building
is being Ass	essed At 1:	times +	he individual
building rat			
DAVID D	uKe 🛁	ake	1-17-2013
		(signature)	(date)
JAMES JO	ones (	1/1/ones	1-17-2013
	/	(signature)	(date)
		(signature)	(date)
		(signature)	(date)

NOTE: Please make sure that all the property owners of record print, sign and date this document. IF YOU HAVE MORE THAN ONE LOT PLEASE NOTE THIS ON THIS FORM WHEN YOU RETURN IT. OBJECTIONS WILL APPLY ONLY TO THOSE LOTS NAMED ON THIS FORM.

TO FILE AN OBJECTION COMPLETE THIS FORM AND RETURN IT TO THE OFFICE OF THE CITY CLERK BY THE DEADLINE, JANUARY 25, 2013, 5:00 P.M.

> City of Homer Office of the City Clerk 491 E. Pioneer Avenue Homer, Alaska 99603 Ord. 13-02 - E

166 W BUNNELL AVE APT 9 166 W BUNNELL AVE APT 9

.

JONES JAMES T & DUKE DAVID L

.



.

.

.

.

JAN 23 2013 PH02:02

TO SPECIAL ASSESSMENT DISTRICT

#### SPECIAL ASSESSMENT DISTRICT: HOMER NATURAL GAS SPECIAL ASSESSMENT DISTRICT.

I/we affirm that I/we am/are the owner(s) of the following lots in the Special Assessment District (give legal description):

Parcel ID

17516033CO08 T 6S R 13W SEC 19 SEWARD MERIDIAN HM 0800072 BUNNELL'S SUB NO 11 LOT 65-A

BAywatch Condos is A si Reasons/Comments: We are bein	GAS SPECIAL ASS ngle building g Assessed	ESSMENT DISTRI Containin As if we	G12 Units. Are 12
Seperate buildings on	12 SeperAt	e lots. h	hile other
multionit beings are			
being is being Assess individual building rate property owner's printed NAME, SIGNATI	$s \in \mathcal{A} + 1$ $e_{-}$ IRE and DATE: <	2 times	the
RACHEL BILDO	Hackel	Sillo	11.30.12
	(signature)	(date)	

NOTE: Please make sure that all the property owners of record print, sign and date this document. IF YOU HAVE MORE THAN ONE LOT PLEASE NOTE THIS ON THIS FORM WHEN YOU RETURN IT. OBJECTIONS WILL APPLY ONLY TO THOSE LOTS NAMED ON THIS FORM.

TO FILE AN OBJECTION COMPLETE THIS FORM AND RETURN IT TO THE OFFICE OF THE CITY CLERK BY THE DEADLINE, JANUARY 25, 2013, 5:00 P.M.

> City of Homer Office of the City Clerk 491 E. Pioneer Avenue Homer, Alaska 99603

۰. ۱

.

.

# Ord.13-02 - E

JAN 23 2013 PM02:02

TO SPECIAL ASSESSMENT DISTRICT

# SPECIAL ASSESSMENT DISTRICT: HOMER NATURAL GAS SPECIAL ASSESSMENT DISTRICT.

I/we affirm that I/we am/are the owner(s) of the following lots in the Special Assessment District (give legal description):

Parcel ID Legal Description

17516033CO12 T 6S R 13W SEC 19 SEWARD MERIDIAN HM 0800072 BUNNELL'S SUB NO 11 LOT 65-A

Baywatch Condos is Reasons/Comments: We Are	ATURAL GAS SPECIAL ASSESSI A single building co being Assessed A	MENT DISTRICT. ontaining 12 units. s.if we Are
12 seperate building	ngs on 12 seperat	e lots, while
other multiunit bui		
our one building the individual build	is heing Assessed Ding rate.	) At 12 times
PROPERTY OWNER'S PRINTED NAME,	SIGNATURE and DATE:	
DIANE SULLIVAN	Diane Sulling (signature)	/ <i>II&amp;</i> (date)
	(signature)	(date)

NOTE: Please make sure that all the property owners of record print, sign and date this document. IF YOU HAVE MORE THAN ONE LOT PLEASE NOTE THIS ON THIS FORM WHEN YOU RETURN IT. OBJECTIONS WILL APPLY ONLY TO THOSE LOTS NAMED ON THIS FORM.

TO FILE AN OBJECTION COMPLETE THIS FORM AND RETURN IT TO THE OFFICE OF THE CITY CLERK BY THE DEADLINE, JANUARY 25, 2013, 5:00 P.M.

> City of Homer Office of the City Clerk 491 E. Pioneer Avenue Homer, Alaska 99603 Ord. 13-02 - E

70 CEDAR AVE APT 1 COCOA BEACH, FL 32931

TRUAT YJIMAA NAVLIJUS



JAN 25 2013 PM12:36

TO SPECIAL ASSESSMENT DISTRICT

### SPECIAL ASSESSMENT DISTRICT: HOMER NATURAL GAS SPECIAL ASSESSMENT DISTRICT.

I/we affirm that I/we am/are the owner(s) of the following lots in the Special Assessment District (give legal description):

Parcel ID Legal Description

17716108CO03 T 6S R 13W SEC 20 SEWARD MERIDIAN HM 2001073 W R BENSON SUB NO FIVE LOT 7-A

I/We object to the HOMER NATURAL GAS SPECIAL ASSESSMENT DISTRICT.	
Reasons/Comments: We feel the City of Homer and it's property our	<u>iers</u>
Reasons/Comments: We feel the City of Homer and its property our Should not subsidize Enstar natural gas company with taxpaye	20
money to install /outfit natural gas lines throughout the Ci; This funding process should be left up to private business m taxpayer funded.	<u>ty.</u>
This funding process should be left up to private business m	of-
taxpayer funded.	
PROPERTY OWNER'S PRINTEDINAME, SIGNATURE and DATE:	
Chargen 1/24/12	
(signature) (date)	
(signature) (date)	

1

(signature)

(date)

NOTE: Please make sure that all the property owners of record print, sign and date this document. IF YOU HAVE MORE THAN ONE LOT PLEASE NOTE THIS ON THIS FORM WHEN YOU RETURN IT. OBJECTIONS WILL APPLY ONLY TO THOSE LOTS NAMED ON THIS FORM.

TO FILE AN OBJECTION COMPLETE THIS FORM AND RETURN IT TO THE OFFICE OF THE CITY CLERK BY THE DEADLINE, JANUARY 25, 2013, 5:00 P.M.

> City of Homer Office of the City Clerk 491 E. Pioneer Avenue Homer, Alaska 99603 Ord. 13-02 - E



-i

SEA GLO LLC

HOWER, AK 99603 212 LEE DR

•••



In Juneau: 319 Seward Street, Ste. 11 Juneau, AK 99801 907.586.1977 p 907.586.1061 f In Fairbanks: 3165 Riverview Drive Fairbanks, AK 99709 907.474.9463 p 907.479.9113 f

# City of Homer

# Lobbyist Report – Laying The Groundwork January 23, 2013

Overview – BUDGET PRESSUE dominates early discussions

The 28<sup>th</sup> Alaska Legislature is underway. Considering there are 6 of 20 new Senators and 11 of 40 new House members in addition to over 70 new legislative aides, this session is likely to crawl along for a few more weeks. You have undoubtedly heard that the atmosphere is generally one of congeniality and cooperation between the Governor, House & Senate leaders. In addition, Legislators appear to be cautious about the introduction of legislation prior to communications with the Administration. In other words, there's little interest in pursuing legislation that the Administration will out right oppose. Instead, they are focusing on proposals where compromise may be possible.

A significant departure from recent years, revenue shortfalls have dominated the discussion thus far in Juneau. As presented before Finance committees this week, OMB Director Rehfeld reported that budget forecasts missed the mark in 2012 because of higher than expected tax credit expenses and a drop in oil production. This drop will have a significant impact on the FY14 capital budget. Note: the Governor's new oil production tax bill (SB 21) eliminates the 20% industry tax credits but retains the exploration tax credits of up to 40%.

#### FY 14 Operating Budget (HB65) Highlights

OMB reported total <b>revenue</b> decline of -\$1.6billion as follows: FY13 (current year)	-\$928.4 million					
(fund draws being taken from the statutory budget reserve to cover deficit) FY14 projected -\$678.0 million						
	φ0/0.0 million					
OMB reported <b>spending</b> at \$14.463 billion FY13 (current year)	\$410.8 million deficit					
FY14 projected	\$508.0 million surplus					
Savings accounts balances as of June 30,2012:	\$15.70 billion					
Constitutional Budget Reserve (not accessible by Legislature)	\$10.64 billion					
Statutory Budget Reserve (accessible to Legislature)	\$ 5.24 billion					

#### FY14 Revenue Sharing

\$60 million is included in the FY14 Operating Budget. This critical municipal program is funded at the same level as current year. However, this program is currently statutorily tied to the current petroleum profits tax. The Governor's new oil tax proposal (SB 21) eliminates the progressivity and ties Revenue Sharing now to State Corporate Income tax, a much smaller revenue stream. This change has not yet been quantified but we are working to determine any future impact to Homer's Revenue Sharing base should this bill become law.

#### Retirement System Liabilities - PRS/TRS & Termination of public employees

Anderson Group (AG) has taken a lead role in remedying a problem of significant cost to the City of Homer; required termination studies and potential cost increases when adding or eliminating PRS positions. It is imperative that Homer keep an eye on this issue. It is a budgeting issues as well as one requiring legislation this session. The Governor includes a \$633.8 million deposit in FY2014. This is a significant strain on the annual budget as Alaska faces an unfunded liability of \$11 billion. We have had conversations with Senator Micciche who understands this problem first had as the Mayor of Soldotna. He will be invaluable in this debate as bills get introduced. The Administration's current practice impacts the city's finances and limits its ability to manage the budget. We are working on the introduction of both a House and Senate bill and to ensure that the outcome benefits Homer. We are scheduled to meet with with the Department of Administration Friday and prior to filing legislation.

#### FY14 Capital Budget (SB18) Highlights

The Governor has proposed a \$1.8 billion budget. The following projects are included in this budget. Our goal of course is to retain this funding and include other Homer priorities as the legislature adds their priority projects to the Governor's initial proposal.

•	(millions)
Homer Harbor	\$4.206 state matching funds
Homer – Beluga Lake Float Plane Base Study	.250
Homer East End Road Rehab mp 3.7 to 12.2	.800
Homer Lake Street Rehab	5.000
	*

The Governor indicated that he left enough revenue on the table for the Legislature to add \$500 million in their priorities. This is down from \$1.8 and \$2 million in Legislative add ons in recent years. The budget squeeze is on.

#### Legislation Highlights (see attached LBR)

Anderson Group reviews all proposed legislation on a daily basis with an eye toward potential impacts to Homer. Bills of concern are added daily to the Legislative Bill Report (LBR) and sent to you on a bi-monthly basis (the report contains direct links for real time detail). Weekly hearing notices of all bills relevant to Homer are sent to you and included in this report. The City of Homer administration and department heads review these bills. If there are concerns and a decision is made to engage on Homer's behalf, specific remedies are discussed with the City, i.e. amendments, neutrality, and/or opposition. A few bills of note thus far:

#### HB 4 Alaska Gasline Development Corporation.

There is growing support for instate gas pipelines. It is apparent however, that there may also be a divide between the goal of some legislative leaders and the Governor on WHICH pipeline. The Governor has given the producers and TransCanda until Feb. 15 to come forward with very specific details on the progress being made for the larger line from the Slope to tidewater. The Administration is also indicating their optimism for Cook Inlet discoveries. All the while, House leaders are pushing forward on Rep. Hawker & Chenault's HB 4, aka, the Bullet Line. In any event, we are likely to see sizeable appropriations to advance these efforts. What does this mean to Homer? That the Legislature is paying attention to the risks facing their constituents. The entire Railbelt is at risk, specifically Anchorage. We will be working to ensure that any proposal ensures Homer of a gas supply.

#### HB 35 Creating Low-Interest Loans for Heating Systems

This bill increases the loan amount to \$15,000 from \$7500 in last year's bill, HB312. This is authorizing legislation only and as of yet, the sponsor has not worked out a fund source, a critical piece to its practical application.

Last session AG brought this bill (HB312) to the City of Homer's attention and worked toward passage. It passed the House 38-2. Next week Anderson Group will be meeting with members of the House Energy Committee in preparation of an upcoming hearing. There are a number of new members in the House and we are committed to working with the bill sponsor, Rep. Tammie Wilson, to ensure early passage over to the Senate where it died last session. This year, however, if we can get the bill over early enough to avoid end of session chaos, passage is viewed as optimistic.

It is our understanding that CoH is working on a resolution of support and the sponsor has expressed appreciation and is eager to include it as backup in the bill packets prior to the first hearing.

#### HB 40 municipal tax exemption for certain farm structures

The bill provides as a municipal option, for a partial or total exemption of farm structures as long as 10% of an individal's income is from farming and 50% of the facility is used for that purpose. Anderson Group contacted the bill sponsor, Rep Hughes of Palmer, for background information. Apparently the bill was introduced with the intention of providing an incentive for food storage in Alaska. Staff to Rep. Hughes is working on the legislation in greater detail to answer obvious questions i.e. whether or not commercial green houses would be included. They have requested a hearing on this bill in House Community & Regional Affairs, the only committee of referral. We will be working with CoH Administration to determine the best course of action.

#### Conclusion

Thank you for the opportunity to provide you with better communication and 'real time' reporting and an improved process to the benefit of the City of Homer. Future reports will be limited to AG's specific activities and legislation of interest to the City of Homer. This report is meant to provide you with a the overview and tone with which this session will be guided toward the 90 day adjournment of April 15.

Each session takes on its own personality. This is an attempt to paint that picture while we lay the groundwork and navigate through the process to accomplish Homer's legislative priorities and goals.

Please don't hesitate to call on us at anytime should you have questions or concerns.

Linda 460-6767 Yuri 388-8611

306

.

.

	Status Date Bill Stummary Date Bill Stummary (1/16/13) Relates to the advancement of the "bullet" or "ASAP" pipeline; makes the AGDC an independent, tax exempt, public corporation of the state; provides powers deemed necessary in the development of an in- state natural gas pipeline; provides exemption of certain information from public record; provides exemption from state procurement code; provides wide authority/means for accessing capital markets; relates to the regulation of in-state gas pipelines and specifies the powers and duties of the RCA; and incorporates ANGDA to represent Alaskan entities in contracting for natural gas.	CovidSin Creates a low-interest loan program under AHFC for homeowners who improve or replace their home heating systems; loan terms: interest rate = 1%; term = 10 years; not subject to income limitations; loan amount = lesser of cost of materials and labor or \$15K.	6/(3), Maintains the "base" production tax rate of 25%; repeals "progressivity"; Limits production tax credits for CAPEX on the North Slope; provides net loss carry- forwards on North Slope leases for up to 10 years; provides for a gross revenue exclusion to incentivize future production; extends the sunset of the small producer credit; eliminates the provision requiring that tax credits be taken over two years; changes the source of funds for community revenue sharing from the progressivity component of production taxes to state income taxes.
lomer	Status D (H)RES D	(H)ENE	(S)TTP
City of Homer	Prime Sponsor Hawker	T. Wilson	Governor
	Development	Home Heating Conversion Loans	Oil & Gas Production Tax
Legislative Bill Report 1/23/2013	Hearing BillNo Short Title HB 4 In-State Gastine Corporation	<u>HB 35</u>	HB 72

Page 1 of 2

NDERSON ANDERSON

StatusElili SummaryDateBill SummaryDateBill SummaryNuffel13Authorizes AIDEA to provide financing up to \$275MMfor a natural gas liquefaction plant and affiliatedinfrastructure on the North Slope, as well as for a LNGdistribution system within the FNSB; permits AIDEA toissue up to \$150MM in bonds secured by a capitalreserve fund with moral obligation of the state, andanother \$125MM in direct financing from the SETSdevelopment fund; financing can be in the form ofloans or guarantees as permitted under SETS; limitsinterest rates to the lessor of current market rates forcommercial loans or 3%.(I/6/13)Authorizes AIDEA to provide financing up to \$275MMfor a natural gas liquefaction plant and affiliatedinfrastructure on the North Slope, as well as for a LNGdistribution system within the FNSB; permits AIDEA toissue up to \$150MM in bonds secured by a capitalreserve fund with moral obligation of the state, andanother \$125MM in direct financing trom the SETSdevelopment fund; financing can be in the form oflistribution system within the FNSB; permits AIDEA toissue up to \$150MM in bonds secured by a capitalreserve fund with moral obligation of the state, andanother \$125MM in direct financing trom the SETSdevelopment fund; financing can be in the form ofloans or guarantees as permitted under SETS; limitsinterest rates to the lessor of current market rates forcommercial loans or 3%.
City of Homer nine Status overnor (H)L&C (A)L&C (S)L&C
Relation Alder Short Title Short Give the short of th
Legislative Bill Report 1/23/2013 Bill No. HB 74 SB 23



Page 2 of 2

308

.