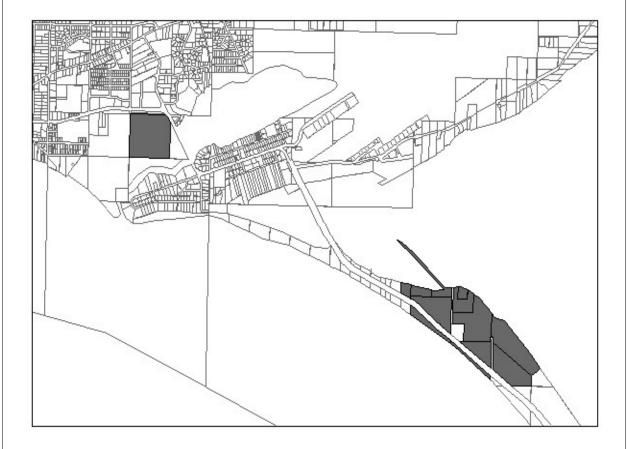
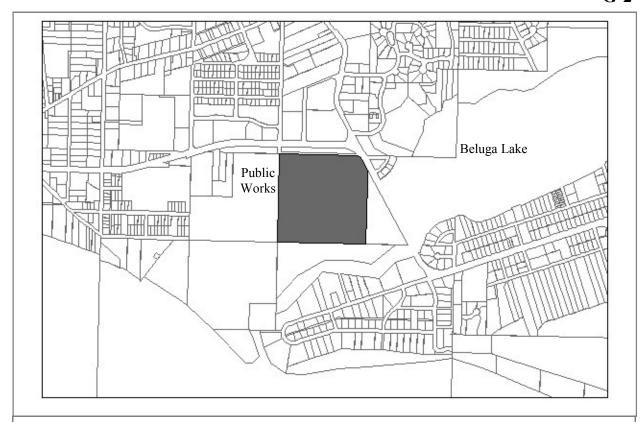
Homer Conservation Easement Lands

Existing conservation lands in Homer were mainly acquired through Exxon Valdez Oil Spill funding. Generally there are very strict easements on these lands as they were purchased to protect habitat, particularly shorebird habitat in sensitive areas. A portion of Louie's Lagoon has a conservation easement held by the Kachemak Heritage Land Trust.

Total acreage: 169.72 acres.



This section updated 11/20/2017



Acquisition History: EVOS purchase and conservation easement.

Area: 39.24 acres Parcel Number:17714006

2017 Assessed Value: \$9,900

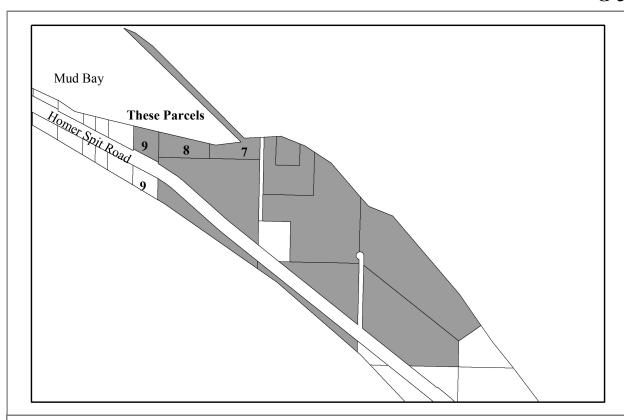
Legal Description: HM T06S R13W S20 NW1/4 SE1/4 EXC HOMER BY PASS RD

Zoning: Conservation **Wetlands:** Beluga Slough Estuary

Notes:

- Conservation Easement document recoded in Book 0275, Page 243, Homer Recording District, 4/21/98.
- Parcel is within a FEMA-mapped floodplain.
- Resolution 15-064 supported the inclusion of this land in the Western Hemisphere Shorebird Reserve Network

Finance Dept. Code: 392.0013



Acquisition History: EVOS purchase and conservation easement. Resolution 97-72 and 104.

Area: Lot 7: 7.1 acres

Lot 8: 3.94 acres Lot 9: 3.00 acres

Lot 9 S of Road: 2.16 acres (no EVOS

Conservation Easement)

2017 Assessed Value: Lot 7: \$6,800 Lot 8: \$113,300 Lot 9: \$142,400 Lot 9S: \$4,100

Legal Description: HM T06S R13W S27 GOVT LOT 7 (east) and 8 (west)

HM T06S R13W S28 THAT PORTION OF GOVT LOT 9 LYING NORTH OF HOMER SPIT RD

Zoning: Conservation—lots 7 and 8

Open Space Recreation—Lot 9

Environment: State Critical Habitat Area below

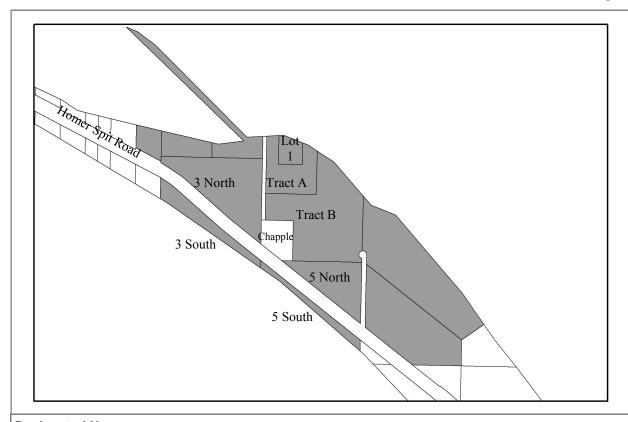
Parcel Number: 181020 02, 01, 18101023, 24

17.4 ft . mean high tide line.

Notes:

- Conservation easement recorded in Book 0275, Page 229, Homer Recording District, 4/21/98.
- Parcels are within a FEMA-mapped flood hazard area.

Finance Dept. Code:



Acquisition History: EVOS purchase and conservation easement.

Area: Total: 70.97 acres **Parcel Number:** 18102 03, 04, 05, 06, 09, 10,14

2017 Assessed Value: Total: \$281,800

Legal Description: T 6S R 13W SEC 27 SEWARD MERIDIAN HM:

- 0630660 WALTER DUFOUR SUB LOT 1, 0630060 WALTER DUFOUR SUB TRACT A
- THAT PORTION OF GOVT LOT 3 LYING NORTH OF HOMER SPIT RD
- THAT PORTION OF GOVT LOT 3 LYING SOUTH OF HOMER SPIT RD
- THAT PORTION OF GOVT LOT 5 LYING NORTH OF HOMER SPIT RD
- PORTION OF GOVT LOT 5 LYING SOUTH OF HOMER SPIT HWY
- 0770055 WALTER DUFOUR SUB TRACT B TRACT B

Zoning: Conservation

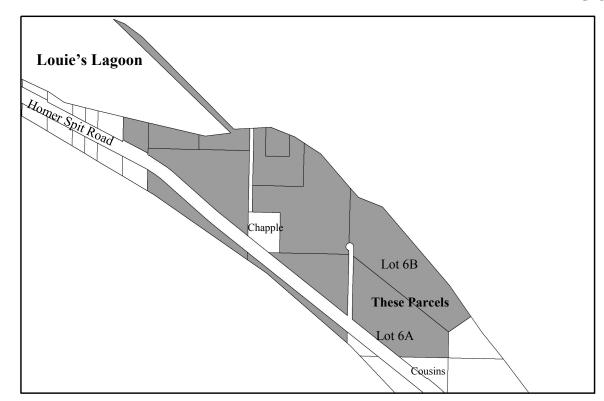
South side of lot 5 is zoned Marine Industrial, but development is restricted by the conservation easement.

Environment: State Critical Habitat Area below 17.4 ft. mean high tide line.

Notes:

- Conservation easement recorded in Book 0275, Page 222, Homer Recording District, 4/21/98.
- Deeded to the City on same date, Book 0275, Page 236, HRD.
- Parcels are within a FEMA-mapped flood hazard area.

Finance Dept. Code:



Acquisition History: EVOS purchase and conservation easement.

Area: Total: 45.47 acres Parcel Number: 181-020 - 18, 19

2017 Assessed Value: Total: \$207,500

Legal Description: HM2001008 T06S R13W S27 LOUIE'S LAGOON LOT 6-A

HM2001008 T06S R13W S27 LOUIE'S LAGOON LOT 6-B

Zoning: Conservation **Environment:** State Critical Habitat Area below

17.4 ft. mean high tide line.

Notes:

- Conservation easement recorded in Book 0275, Page 229, Homer Recording District, 4/21/98. This easement covers former Lot 6. See plat 2001-008.
- Conservation easement with Kachemak Heritage Land Trust on Lot 6B. Executed 10/4/02, document 2004-004843-0 HRD.
- Parcels are within a FEMA-mapped flood hazard area.

Finance Dept. Code: