
City Council August 10, 2015 Monday



Worksession 4:00 P.M.

Committee of the Whole 5:00 P.M.

Regular Meeting 6:00 P.M.



Cowles Council Chambers City Hall 491 E. Pioneer Avenue Homer, Alaska

Produced and Distributed by the City Clerk's Office -8/5/2015-rk





August

Monday 10th: CITY COUNCIL

Worksession 4:00 p.m., Committee of the Whole 5:00 p.m.,

and Regular Meeting 6:00 p.m.

Tuesday 11th: ECONOMIC DEVELOPMENT ADVISORY COMMISSION

Regular Meeting 6:00 p.m.

Thursday 13th: PUBLIC ARTS COMMITTEE

Worksession 4:00 p.m. and Regular Meeting 5:00 p.m.

PERMANENT FUND COMMITTEE

Regular Meeting 5:15 p.m.

Tuesday 18th: **VESSEL HAUL-OUT TASK FORCE**

Meeting 4:00 p.m.

Wednesday 19th: PLANNING COMMISSION

Worksession 5:30 p.m. and Regular Meeting 6:30 p.m.

PARKS AND RECREATION ADVISORY COMMISSION Thursday 20th:

Regular Meeting 5:30 p.m.

Monday 24th: CITY COUNCIL

Worksession 4:00 p.m., Committee of the Whole 5:00 p.m.,

and Regular Meeting 6:00 p.m.

Regular Meeting Schedule

City Council 2nd and 4th Mondays 6 p.m.

Library Advisory Board 1st Tuesday with the exception of January,

April, August and November 5:00 p.m.

Economic Development Advisory Commission 2nd Tuesday 6 p.m.

Parks and Recreation Advisory Commission 3rd Thursday with the exception of July,

December and January 5:30 p.m.

Planning Commission 1st and 3rd Wednesday 6:30 p.m.

Port and Harbor Advisory Commission 4th Wednesday 5 p.m. (May-August 6:00 p.m.)

Public Arts Committee Quarterly 2nd Thursday 5:00 p.m. Upstairs in the Conference Room
Permanent Fund Committee Quarterly 2nd Thursday 5:15 p.m.

MAYOR AND CITY COUNCILMEMBERS AND TERMS

BETH WYTHE, MAYOR - 16

FRANCIE ROBERTS, COUNCILMEMBER - 15

BRYAN ZAK, COUNCILMEMBER - 16

DAVID LEWIS, COUNCILMEMBER - 17

BEAUREGARD BURGESS, COUNCILMEMBER – 15

GUS VAN DYKE, COUNCILMEMBER – 16

CATRIONA REYNOLDS, COUNCILMEMBER - 17

City Manager, Katie Koester City Attorney, Thomas F. Klinkner

http://cityofhomer-ak.gov/cityclerk for home page access, Clerk's email address is: clerk@ci.homer.ak.us Clerk's office phone number: direct line 235-3130, other number 435-3106

HOMER CITY COUNCIL 491 E. PIONEER AVENUE HOMER, ALASKA www.cityofhomer-ak.gov



WORKSESSION 4:00 P.M. MONDAY AUGUST 10, 2015 COWLES COUNCIL CHAMBERS

MAYOR BETH WYTHE
COUNCIL MEMBER FRANCIE ROBERTS
COUNCIL MEMBER DAVID LEWIS
COUNCIL MEMBER BRYAN ZAK
COUNCIL MEMBER BEAUREGARD BURGESS
COUNCIL MEMBER GUS VAN DYKE
COUNCIL MEMBER CATRIONA REYNOLDS
CITY ATTORNEY THOMAS KLINKNER
CITY MANAGER KATIE KOESTER
CITY CLERK JO JOHNSON

WORKSESSION AGENDA

- 1. CALL TO ORDER, 4:00 P.M.
- **2. AGENDA APPROVAL** (Only those matters on the noticed agenda may be considered, pursuant to City Council's Operating Manual, pg. 5)
- **3. CANNABIS TIMELINES AND DECISIONS,** Attorney Holly Wells Joint Worksession with Cannabis Advisory Commission
- 4. COMMENTS OF THE AUDIENCE
- 5. ADJOURNMENT NO LATER THAN 4:50 P.M.

Next Regular Meeting is Monday, August 24, 2015 at 6:00 p.m., Committee of the Whole 5:00 p.m., and a Worksession 4:00 p.m. All meetings scheduled to be held in the City Hall Cowles Council Chambers located at 491 E. Pioneer Avenue, Homer, Alaska.

HOMER CITY COUNCIL 491 E. PIONEER AVENUE HOMER, ALASKA www.cityofhomer-ak.gov



COMMITTEE OF THE WHOLE 5:00 P.M. MONDAY AUGUST 10, 2015 COWLES COUNCIL CHAMBERS

MAYOR BETH WYTHE
COUNCIL MEMBER FRANCIE ROBERTS
COUNCIL MEMBER DAVID LEWIS
COUNCIL MEMBER BRYAN ZAK
COUNCIL MEMBER BEAUREGARD BURGESS
COUNCIL MEMBER GUS VAN DYKE
COUNCIL MEMBER CATRIONA REYNOLDS
CITY ATTORNEY THOMAS KLINKNER
CITY MANAGER KATIE KOESTER
CITY CLERK JO JOHNSON

COMMITTEE OF THE WHOLE AGENDA

- 1. CALL TO ORDER, 5:00 P.M.
- **2. AGENDA APPROVAL** (Only those matters on the noticed agenda may be considered, pursuant to City Council's Operating Manual, pg. 6)
- 3. REPORT ON TOWN HALL/PUBLIC INPUT ON BUDGET

Memorandum 15-138 from Assistant City Manager as backup.

Page 9

- 4. 2016 BUDGET PRIORITIES
- 5. CONSENT AGENDA
- 6. REGULAR MEETING AGENDA
- 7. COMMENTS OF THE AUDIENCE
- 8. ADJOURNMENT NO LATER THAN 5:50 P.M.

Next Regular Meeting is Monday, August 24, 2015 at 6:00 p.m., Committee of the Whole 5:00 p.m., and a Worksession 4:00 p.m. All meetings scheduled to be held in the City Hall Cowles Council Chambers located at 491 E. Pioneer Avenue, Homer, Alaska.



Administration

491 East Pioneer Avenue Homer, Alaska 99603

(p) 907-235-8121 x2222 (f) 907-235-3148

Memorandum 15-138

TO: Mayor Wythe and Homer City Council

THROUGH: Katie Koester, City Manager

FROM: Patrick Lawrence, Assistant City Manager

DATE: August 5, 2015

SUBJECT: Online Survey and Town Hall Meeting

The purpose of this memo is to share the results of the Town Hall meeting and Online Survey discussing core services and new revenue prospects with the Mayor and Council.

Town Hall:

The Town Hall meeting was held July 20th in City Hall. We had a great turn out with approximately 100 attendees. The community members in attendance were provided an opportunity to share their opinions on City provided service and City departments. Participants were broken up into 4 separate groups where they were given stickers to indicate "Level of Importance" and "Level of Service" of 51 City provided services and 12 City departments. Department representatives and Council members were present in each group in order to answer questions community members had throughout the evening. The mood of the evening was very positive and constructive. Many thoughtful comments were made by the public, City representatives, and Council members. If there was an overarching theme to the evening it was that the community enjoys and appreciates the vast majority of the services the City provides and is willing to incur new or increased taxes in order to pay for them.

The 5 most 'CRITICAL' City provided services:

- 1- Fire Services and Protection
- 2- South Peninsula Haven House (Shelter & Child Advocacy Center Investigative Interviews)
- 3- Enforcement of all City, State, and Federal laws and COH ordinances
- 4- Emergency Medical Services (Ambulances)
- 5- Winter Road Maintenance (Snow Plowing, Snow Removal, Sanding, Culvert Clearing)

The 3 revenue streams the community is most 'In Favor' of:

- 1- Introduction of a Bed Tax (71% In Favor, 81% positive response)
- 2- Raising the Sales Tax Cap from \$500 to \$1,000 (64% In Favor, 80% positive response)

3- Reinstating the Seasonal Sales Tax on Non-Prepared Foods (55% in Favor, 82% positive response)

If we solely look at positive responses and not just votes on the highest end it shifts slightly. This encompasses 'In Favor', 'Mostly in Favor', and 'Somewhat in Favor'

The 3 revenue streams with the most 'Positive' responses:

- 1- Raising the Sales Tax by 0.5% (85% positive response)
- 2- Reinstating Seasonal Sales Tax on Non-Prepared foods (82% positive response)
- 3- Introduction of a Bed Tax (81% positive response)

Online Survey:

The intent of this survey was to gather information from the public on which City-provided services are consider to be Core Services, where the public could tolerate reductions, and what, if any, new or increased taxes they would be in favor of supporting. The survey was comprised of 5 questions and was open for 4 weeks. Over that time period the survey received nearly 500 responses. As an interesting aside, this is about 40% of the total votes cast in the last municipal election. The theme from the online survey is similar to the Town Hall meeting; we like our services and are willing to incur new or increased revenue streams to support them.

Top 6 City-Provided Services

City Docidont

Non-City Resident
1- Fire and EMS
2- Police and Public Safety
8- Winter Road Maintenance
- Airport
5- Library
6-Parks and Rec
)

There were only 2 City-Provided services that 50% or more of the City residents recommended reducing. Both of these services combined represent an estimated 2% of the entire general fund.

Non City Dosidont

City Resident	Non-City Resident
1- Boards and Commissions (59%)	1- Boards and Commissions (58%)
2- City Support of Non-Profits (50%)	2- Planning and Zoning (53%)

When looking at revenue the theme was similar to the Town Hall. Nearly 91% of City Residents and 94% of Non-City Residents were in favor of seeing some form of new revenue or increasing existing taxes in order to support City-Provided services.

- 1- Introduction of a Bed Tax (65% City Resident) (69% Non-City Resident)
- 2- Ending the Seasonal Non-Prepared food Tax Holiday (47%CR) (51%NCR)

Page 3 of 3 MEMORANDUM 15-138 CITY OF HOMER

- 3- Increasing Sales Tax Cap from \$500 to \$1,000 (40%CR) (41%NCR)
- 4- Increasing Sales Tax (35%CR) (35%NCR)

We received 74 comments regarding cuts and 184 comments for additional revenue. Many of the comments are valuable and should be considered. There were a few themes that stood out: attracting new business to the area, not moving forward with new buildings and projects, increasing fines and fees library/harbor/parking/beach, increase of taxes that affect all people who use city services, sin taxes alcohol/marijuana/tobacco/junk food, and many others.

Attached:

Town Hall Meeting Dot Exercise

Town Hall Meeting Key Pad Polling

Online Survey Data; As a Whole, City Resident, Non-City Resident

CALL TO ORDER PLEDGE OF ALLEGIANCE AGENDA APPROVAL

HOMER CITY COUNCIL 491 E. PIONEER AVENUE HOMER, ALASKA www.cityofhomer-ak.gov



REGULAR MEETING 6:00 P.M. MONDAY AUGUST 10, 2015 COWLES COUNCIL CHAMBERS

MAYOR BETH WYTHE
COUNCIL MEMBER FRANCIE ROBERTS
COUNCIL MEMBER DAVID LEWIS
COUNCIL MEMBER BRYAN ZAK
COUNCIL MEMBER BEAUREGARD BURGESS
COUNCIL MEMBER GUS VAN DYKE
COUNCIL MEMBER CATRIONA REYNOLDS
CITY ATTORNEY THOMAS KLINKNER
CITY MANAGER KATIE KOESTER
CITY CLERK JO JOHNSON

REGULAR MEETING AGENDA

Worksession 4:00 p.m. and Committee of the Whole 5:00 p.m. in Homer City Hall Cowles Council Chambers.

1. CALL TO ORDER, PLEDGE OF ALLEGIANCE

Department Heads may be called upon from time to time to participate via teleconference.

2. AGENDA APPROVAL

(Addition of items to or removing items from the agenda will be by unanimous consent of the Council. HCC 1.24.040.)

3. PUBLIC COMMENTS UPON MATTERS ALREADY ON THE AGENDA

4. RECONSIDERATION

5. CONSENT AGENDA

(Items listed below will be enacted by one motion. If separate discussion is desired on an item, that item may be removed from the Consent Agenda and placed on the Regular Meeting Agenda at the request of a Councilmember.)

- A. Homer City Council unapproved Regular meeting minutes of July 27, 2015. City Clerk. Recommend adoption. *Page 27*
- B. **Memorandum 15-127,** from Mayor, Re: Appointment of Barbara Howard to the Public Safety Building Review Committee. *Page 63*

C. **Ordinance 15-30,** An Ordinance of the Homer City Council Amending the FY 2015 Operating Budget by Appropriating a 25% Match to the Waddell Road Improvement Legislative Grant in the Amount of \$357,500 From the Homer Accelerated Roads and Trail Program (HART) Fund; Authorizing the Purchase of the Waddell Property in Support of the Waddell Road Improvement Project; and Authorizing the City Manager To Execute All Appropriate Documents. City Manager/Public Works Director. Recommended dates: Introduction August 10, 2015, Public Hearing and Second Reading August 24, 2015.

Memorandum 15-134 from Public Works Director as backup.

Page 73

D. **Resolution 15-068,** A Resolution of the City Council of Homer, Alaska, Adopting the Bylaws for the Cannabis Advisory Commission. City Clerk/Cannabis Advisory Commission. **Page 79**

Memorandum 15-129 from Cannabis Advisory Commission as backup. Page 81

- E. **Resolution 15-069,** A Resolution of the City Council of Homer, Alaska, Supporting the Alaska Marine Highway System. Mayor. **Page 91**
- F. **Resolution 15-073,** A Resolution of the Homer City Council Awarding a Contract in an Amount Not to Exceed \$20,000 to Northern Economics to Prepare a Graduated Rate Structure, and Also Linear Rate Structure for Comparison, Amending the Port of Homer Terminal Tariff Moorage Rates to Incorporate a 32% Rate Increase Over Ten Years to Fund the Port and Harbor Reserves as Recommended in the Northern Economics November 2013 Rate Study; and Authorizing the City Manager to Execute the Appropriate Documents. Lewis/Port and Harbor Advisory Commission.

Page 93

Memorandum 15-137 from Port and Harbor Director as backup. *Page 95*

6. VISITORS

A. Kachemak Bay Water Trail – Dave Brann, 10 minutes.

Page 99

- 7. ANNOUNCEMENTS/PRESENTATIONS/BOROUGH REPORT/COMMISSION REPORTS
- A. Borough Report
- B. Commissions/Board Reports:

City of Homer, Alaska August 10, 2015

- 1. Library Advisory Board
- 2. Homer Advisory Planning Commission
- a. Minutes of July 15, 2015

Page 103

- 3. Economic Development Advisory Commission
- 4. Parks and Recreation Advisory Commission
- 5. Port and Harbor Advisory Commission
- 6. Cannabis Advisory Commission
- C. Thank you from Sprout Family Services

Page 109

- 8. PUBLIC HEARING(S)
- A. 2016 BUDGET PRIORITIES
- B. **Ordinance 15-26,** An Ordinance of the City Council of Homer, Alaska, Accepting and Appropriating a State of Alaska Public Library Assistance Grant for FY 2016 in the Amount of \$6,650 for Books and Library Materials, and Authorizing the City Manager to Execute the Appropriate Documents. City Manager/Library Director. Introduction July 27, 2015, Public Hearing and Second Reading August 10, 2015. **Page 115**

Memorandum 15-114 from Library Director as backup.

Page 119

- C. **Ordinance 15-27,** An Ordinance of the City Council of Homer, Alaska, Providing a Procedure for the Council to Consider Whether to Exclude Certain Properties From the Homer Natural Gas Distribution Special Assessment District. Burgess. Introduction July 27, 2015, Public Hearing and Second Reading August 10, 2015. **Page 129**
- D. **Ordinance 15-28,** An Ordinance of the Homer City Council Repealing and Reenacting Homer City Code Chapter 18.12, Municipal Property Sales, Regarding the Methods and Procedure for Disposing of Interests in Real Property Owned by the City. City Manager. Introduction July 27, 2015, Public Hearing and Second Reading August 10, 2015.

Page 177

Memorandum 15-123 from City Manager as backup.

Page 183

9. ORDINANCE(S)

A. **Ordinance 15-29,** An Ordinance of the City Council of Homer, Alaska, Amending Homer City Code 1.16.040, Disposition of Scheduled Offenses—Fine Schedule, Enacting Homer City Code Chapter 7.16, Vehicles in Beach Areas, and Repealing Homer City Code Chapter 19.16, Vehicles on Homer Spit Beach, to Restrict the Operation, Stopping and Parking of Motor Vehicles in Beach Areas. Lewis/Reynolds. Recommended dates: Introduction August 10, 2015, Public Hearing and Second Reading August 24, 2015.

Memorandum 15-130 from Deputy City Planner as backup. *Page 193*Memorandum 15-131 from Police Chief as backup. *Page 195*

10. CITY MANAGER'S REPORT

A. City Manager's Report

Page 207

- Memorandum 15-135 from Public Works Superintendent, Re: Purchase of New 10-Yard Dump Truck

 Page 213
- B. Bid Report Page 215

11. CITY ATTORNEY REPORT

12. COMMITTEE REPORT

- A. Public Arts Committee
- B. Permanent Fund Committee
- C. Employee Committee Report
- D. Public Safety Building Review Committee
- E. Vessel Haul-Out Task Force

13. PENDING BUSINESS

A. **Memorandum 15-118,** from Finance Director and Public Works Director, Re: Water and Sewer Rate Recommendations for 2015. (Postponed from July 27, 2015.)

Page 223

City of Homer, Alaska August 10, 2015

B. **Resolution 15-066,** A Resolution of the Homer City Council Establishing Conditions Under Which Benefitted Property Owners Will Be Allowed to Connect to the Proposed Kachemak Drive and Shellfish Avenue/South Slope Drive Water Mains Being Installed as Part of Homer Water Storage/Distribution Improvements (Phase I). City Manager/Public Works Director. (Postponed from July 27, 2015.) **Page 227**

Resolution 15-066(S), A Resolution of the Homer City Council Establishing Conditions Under Which Benefitted Property Owners Will Be Allowed to Connect to the Proposed Kachemak Drive And Shellfish Avenue/South Slope Drive Water Mains Being Installed as Part of Homer Water Storage/Distribution Improvements (Phase I). City Manager/Public Works Director.

Memorandum 15-117 from Public Works Director as backup. *Page 231*Memorandum 15-136 from City Manager as backup. *Page 233*

14. NEW BUSINESS

A. **Memorandum 15-128,** from City Clerk, Re: Deferred Assessment for Thom and Seymour for the Homer Natural Gas Special Assessment District. **Page 245**

15. RESOLUTIONS

A. **Resolution 15-070,** A Resolution of the Homer City Council Awarding the Contract for the Public Works Equipment Storage Building to the Firm of Steiner's North Star Construction, Inc. of Homer, Alaska, in the Amount of \$82,451 and Authorizing the City Manager to Execute the Appropriate Documents. City Clerk/Public Works Director.

Page 265

Memorandum 15-132 from Public Works Director as backup.

Page 267

B. **Resolution 15-071,** A Resolution of the Homer City Council Awarding the Contract for the Old Harbormaster Building Demolition Project to the Firm of Moore & Moore Services, Inc. of Homer, Alaska, in the Amount of \$8,300 and Authorizing the City Manager to Execute the Appropriate Documents. City Clerk. **Page 361**

Memorandum 15-133 from Port and Harbor Director as backup. *Page 363*

C. **Resolution 15-072,** A Resolution of the City Council of Homer, Alaska, Amending the Port of Homer Terminal Tariff No. 600 and the City of Homer Fee Schedule Annual Moorage Rates. Lewis/Port and Harbor Advisory Commission. Recommend public hearing on August 24, 2015. **Page 477**

City of Homer, Alaska August 10, 2015

Memorandum 15-137 from Port and Harbor Director as backup. *Page 95*

- 16. COMMENTS OF THE AUDIENCE
- 17. COMMENTS OF THE CITY ATTORNEY
- 18. COMMENTS OF THE CITY CLERK
- 19. COMMENTS OF THE CITY MANAGER
- 20. COMMENTS OF THE MAYOR
- 21. COMMENTS OF THE CITY COUNCIL
- 22. ADJOURNMENT

Next Regular Meeting is Monday, August 24, 2015 at 6:00 p.m., Committee of the Whole 5:00 p.m., and a Worksession 4:00 p.m. All meetings scheduled to be held in the City Hall Cowles Council Chambers located at 491 E. Pioneer Avenue, Homer, Alaska.

PUBLIC COMMENTS UPON MATTERS ALREADY ON THE AGENDA

RECONSIDERATION

CONSENT AGENDA

Session 15-25 a Regular Meeting of the Homer City Council was called to order on July 27, 2015 at 6:00 p.m. by Mayor Mary E. Wythe at the Homer City Hall Cowles Council Chambers located at 491 E. Pioneer Avenue, Homer, Alaska, and opened with the Pledge of Allegiance.

PRESENT: COUNCILMEMBERS: BURGESS, LEWIS, REYNOLDS, ROBERTS, VAN

DYKE, ZAK

STAFF: CITY MANAGER KOESTER

CITY CLERK JOHNSON

CITY ATTORNEY KLINKNER

ASSISTANT CITY MANAGER LAWRENCE

CITY PLANNER ABBOUD LIBRARY DIRECTOR DIXON

PERSONNEL DIRECTOR BROWNING

PORT AND HARBOR DIRECTOR HAWKINS

PUBLIC WORKS DIRECTOR MEYER

The Council met for a Worksession from 4:03 p.m. to 4:46 p.m. to view a PowerPoint and discuss Strategic Doing – R&M Consultants, Inc. – Deep Water Dock. From 5:00 p.m. to 5:53 p.m. the Council met as a Committee of the Whole to discuss Ordinance 15-19(A) and Consent and Regular Meeting Agenda items.

Department Heads may be called upon from time to time to participate via teleconference.

AGENDA APPROVAL

(Addition of items to or removing items from the agenda will be by unanimous consent of the Council. HCC 1.24.040.)

The following changes were made: **CONSENT AGENDA** - **Ordinance 15-28**, An Ordinance of the Homer City Council Repealing and Reenacting Homer City Code Chapter 18.12, Municipal Property Sales, Regarding the Methods and Procedure for Disposing of Interests in Real Property Owned by the City. City Manager. Written public comments. **Resolution 15-064**, A Resolution of the City Council of Homer, Alaska, Supporting the Inclusion of City-Owned Property in Beluga Slough Into the Eastern Hemisphere Shorebird Reserve With the Exception of the Public Works Complex. Lewis. Written public comments. **Resolution 15-065**, A Resolution of the City Council of Homer, Alaska, Supporting Responsible Dog Ownership by Installing Dog Waste Bag Dispensers at Public Buildings, Trails and Parks, and Encouraging Other Agencies and Businesses to Do the Same, and by Purchasing Individual Dog Waste Bag Dispensers to Provide to the Public and Encourage Local Businesses to Stock Baggie Supplies

and Dispensers. Roberts. Written public comments.

ANNOUNCEMENTS/PRESENTATIONS/BOROUGH REPORT/COMMISSION

REPORTS - Port and Harbor Advisory Commission Monthly Activities Report, by Commissioner Howard. PUBLIC HEARINGS - Ordinance 15-23, An Ordinance of the Homer City Council Amending Homer City Code 21.40.070, Requirements, Regarding Standards for Impervious Coverage in the Bridge Creek Watershed Protection District. Planning. Written public comments.

Mayor Wythe called for a motion for the approval of the agenda as amended.

ROBERTS/ZAK - SO MOVED.

There was no discussion.

VOTE: YES. NON OBJECTION. UNANIMOUS CONSENT.

Motion carried.

PUBLIC COMMENTS UPON MATTERS ALREADY ON THE AGENDA

Mike McCarthy, city resident, spoke on Resolution 15-066. Kachemak Drive Phase III residents met with Carey last week and the consensus is they want both water and sewer at the same time. It will be less disruption of the ground and hopefully the lines can be done with directional drilling at a cost equal to or less than trenching. He asked for an addition to the resolution to coordinate the two projects at the same time.

George Matz, Homer resident, approves of Resolutions 15-064 and 15-065. Resolution 15-064 will benefit international awareness and have impacts on visitation and funding for conservation programs. He sent the resolution to national shorebird biologists with the possibility of bringing people to the Shorebird Festival for training.

Kathy Hill, Homer resident, commented on Homer's nice appearance this summer. She asked that the existing public safety building plans be used for PR work for a new building. She opposes Ordinance 15-18 and doesn't want the HPD and HVFD dismantled.

Cheryl Tolman, Homer resident, thanked the Council for taking her request to defer assessments on split lots on Kachemak Drive via Resolution 15-063.

David Raskin, President of Friends of National Wildlife Refuge, is pleased to see the Council is adopting Resolution 15-064 as it is important for shorebirds who have seen an 80% to 90% decline of populations.

Beauregard Burgess, city resident, spoke for himself and his father on Resolution 15-066. Shellfish residents are being charged a larger amount than the City has to pay. It is not a special assessment district, but rather an improvement designed to benefit the overall cost structure of the rest of the system, to service a one million gallon water tank in his neighborhood. There is no rationale for the sewer requirement before hooking up to water since people have already installed septic systems.

Scott Adams, city resident, commented on the Public Safety Building Review Committee meeting of July 1. The building is not a well thought out plan. At the meeting they refused to change the location, design, and to discuss the cost. The money could be used for a better means than for a building that won't be built with the lack of State and local money. He asked that gas assessments be changed to July instead of September.

Ted Schmidt, city resident, expressed reservations about the public safety building. The public has been vastly ignored. He is not for the city giving away its control of any portion of the beach for any other purpose. He wants to know where the Council stands on access to the beach by private property owners. He is frustrated we are not protecting public access to beaches and letting private interest groups take control. He supports the Shorebird. Council puts money into the Chamber of Commerce to advertise and it is a conflict of interest. They are promoting one use and discounting others.

Rika Mouw, city resident, spoke on Resolution 15-066. The majority of Kachemak Drive property owners are on board for water and sewer improvements. She supports Resolutions 15-064 and 15-065 and what the Parks and Recreation Advisory Commission has done for the last seven months.

Adele Person, Homer resident, echoed Rika Mouw's comments that the Parks and Recreation Advisory Commission has done a fabulous job taking testimony over seven months from a wide array of interest groups. It will be hard to articulate a solution to the problems.

Maryann Aplin, speaking for Alaska Maritime National Wildlife Refuge, supports Resolution 15-064 and thanked the Council for their work. She appreciates the Council's support to the Chamber of Commerce to market the Shorebird Festival which brings dollars to the community.

RECONSIDERATION

A. **Ordinance 15-19(A),** An Ordinance of the Homer City Council, Amending Homer City Code Chapter 9.16 to Revise HCC 9.16.040, HCC 9.16.100, and Add HCC 9.16.110 Repealing the Seasonal Sales Tax Exemption as Applied to Certain Categories of Nonprepared Foods, Including But Not Limited to Cakes, Cookies, Ice Cream, Candy,

and Chips. Lewis. Introduction June 15, 2015, Public Hearing and Second Reading June 29, 2015. Reconsidered by Councilmember Roberts June 29, 2015.

Mayor Wythe called for a motion to reconsider Ordinance 15-19(A).

LEWIS/BURGESS – SO MOVED.

Councilmember Burgess was not present when Ordinance 15-19(A) was heard, therefore, he would like to bring it back for sake of discussion.

VOTE: YES. NON OBJECTION. UNANIMOUS CONSENT.

Motion carried.

Ordinance 15-19(A) was heard under Ordinances.

CONSENT AGENDA

(Items listed below will be enacted by one motion. If separate discussion is desired on an item, that item may be removed from the Consent Agenda and placed on the Regular Meeting Agenda at the request of a Councilmember.)

- A. Homer City Council unapproved Regular meeting minutes of June 29, 2015. City Clerk. Recommend adoption.
- B. **Memorandum 15-109,** from Mayor, Re: Appointment of Lindianne Sarno to the Cannabis Advisory Commission.
- C. **Ordinance 15-26,** An Ordinance of the City Council of Homer, Alaska, Accepting and Appropriating a State of Alaska Public Library Assistance Grant for FY 2016 in the Amount of \$6,650 for Books and Library Materials, and Authorizing the City Manager to Execute the Appropriate Documents. City Manager/Library Director. Recommended dates: Introduction July 27, 2015, Public Hearing and Second Reading August 10, 2015.

Memorandum 15-114 from Library Director as backup.

D. **Ordinance 15-28,** An Ordinance of the Homer City Council Repealing and Reenacting Homer City Code Chapter 18.12, Municipal Property Sales, Regarding the Methods and Procedure for Disposing of Interests in Real Property Owned by the City. City Manager. Recommended dates: Introduction July 27, 2015, Public Hearing and Second Reading August 10, 2015.

Memorandum 15-123 from City Manager as backup.

E. **Resolution 15-057,** A Resolution of the Homer City Council Awarding the Contract for the Waste Water Treatment Plant Clarifier Flight Refurbishment Project to the Firm of Metalizing, Inc. of Kenai, Alaska, in the Amount of \$22,863 and Authorizing the City Manager to Execute the Appropriate Documents. City Manager/Public Works Director. Recommend adoption.

Memorandum 15-111 from Public Works Director as backup.

F. **Resolution 15-058,** A Resolution of the Homer City Council Awarding the Contract for the Old Town Speed Hump Installation Project to the Firm of Gregoire Construction of Homer, Alaska, in the Amount of \$13,440 and Authorizing the City Manager to Execute the Appropriate Documents. City Manager/Public Works Director. Recommend adoption.

Memorandum 15-112 from Public Works Director as backup.

G. **Resolution 15-059,** A Resolution of the City Council of Homer, Alaska, Awarding the Contract for an Insurance Benefit Broker and Consulting Services to the Firm of Wells Fargo Insurance Services USA, Inc. of Seattle, Washington, in the Amount of \$25,000 Annually for a Three-Year Term and Authorizing the City Manager to Execute the Appropriate Documents. City Manager. Recommend adoption.

Memorandum 15-113 from Personnel Director as backup.

Moved to Resolutions.

- Н. **Resolution 15-060,** A Resolution of the Homer City Council Awarding a Sole Source Contract for the Public Works Storage Shed Foundation Installation to the Firm of Techno Metal Post Alaska of Homer, Alaska, in the Amount of \$25,063 and Authorizing the City Manager to Execute the Appropriate Documents. City Manager/Public Works Director. Recommend adoption.
- l. Resolution 15-062, A Resolution of the City Council of Homer, Alaska, Urging the Alaska Congressional Delegation to Engage in Negotiations With the U.S. Navy to Change Training Exercises in the Gulf of Alaska. Lewis. Recommend adoption.
- J. **Resolution 15-064,** A Resolution of the City Council of Homer, Alaska, Supporting the Inclusion of City-Owned Property in Beluga Slough Into the Eastern Hemisphere

08/03/15 - jj

> Shorebird Reserve With the Exception of the Public Works Complex. Lewis. Recommend adoption.

Memorandum 15-115 from Deputy City Planner as backup.

K. Resolution 15-065, A Resolution of the City Council of Homer, Alaska, Supporting Responsible Dog Ownership by Installing Dog Waste Bag Dispensers at Public Buildings, Trails and Parks, and Encouraging Other Agencies and Businesses to Do the Same, and by Purchasing Individual Dog Waste Bag Dispensers to Provide to the Public and Encourage Local Businesses to Stock Baggie Supplies and Dispensers. Roberts. Recommend adoption.

Memorandum 15-116 from Deputy City Planner as backup.

Resolution 15-066, A Resolution of the Homer City Council Establishing Conditions L. Under Which Benefitted Property Owners Will Be Allowed to Connect to the Proposed Kachemak Drive and Shellfish Avenue/South Slope Drive Water Mains Being Installed as Part of Homer Water Storage/Distribution Improvements (Phase I). City Manager/Public Works Director. Recommend adoption.

Memorandum 15-117 from Public Works Director as backup.

Moved to Resolutions.

Μ. Resolution 15-067, A Resolution of the Homer City Council Accepting an ADEC Municipal Matching Grant (MMG #40909) for the Water Storage and Distribution Improvement Project (Phase I), Accepting the Responsibility to Operate and Maintain the Improvement, Agreeing to the Terms and Conditions of the Grant, and Authorizing the City Manager to Execute the Appropriate Documents. City Manager/Public Works Director. Recommend adoption.

Moved to Resolutions.

N. Memorandum 15-118, from Finance Director and Public Works Director, Re: Water and Sewer Rate Recommendations for 2015.

Moved to New Business.

Items G, L, and M, Resolutions 15-059, 15-066, 15-067 were moved to Resolutions, Items C, D, and E. Burgess. Item N, Memorandum 15-118 was moved to New Business, Item B. Burgess.

Mayor Wythe called for a motion for the approval of the recommendations of the consent agenda as amended.

BURGESS/REYNOLDS - SO MOVED.

There was no discussion.

VOTE: YES, NON OBJECTION, UNANIMOUS CONSENT.

Motion carried.

VISITORS

A. Blue Crest Energy, Inc.

Larry Burgess, Health, Safety, and Environmental Manager for Blue Crest Energy, Inc., provided a PowerPoint of the oil drilling project six miles north of Anchor Point. They have 100% lease ownership in the Cosmopolitan Unit and over \$112M invested in the unit to date. There is an emphasis on personnel safety and environmental integrity and sensitivity. Oil is being drilled from the shore, 2 to 5 miles offshore. The 38-acre pad is complete and has a 14 ft. tall berm and 100 ft. wide portion at the bottom to minimize noise and light for the neighbors.

A new rig is being built and will be barged from Houston, Texas. There is potential for a gas well next year offshore. The first oil is anticipated in the first quarter of 2016 with an estimated 17,000 barrels of oil per day. Oil will be trucked to the Tesoro refinery. A traffic impact study shows at peak production they could have one truck per hour on the road. It is not enough to trigger changes to the highway with DOT.

Blue Crest will offer employment opportunities: 200 construction, 160 drilling, and 35 people in operations. They will start drilling in March 2016. The company has done community outreach throughout the area and has sufficient capitalization.

Mayor Wythe called for a recess at 6:58 p.m. and reconvened the meeting at 7:05 p.m.

ANNOUNCEMENTS/PRESENTATIONS/BOROUGH REPORT/COMMISSION REPORTS

A. **Mayor's Proclamation,** Hospice of Homer Day - August 8, 2015 and Hospice of Homer Week - August 2 - 8, 2015

Mayor Wythe read and presented the proclamation to Hospice of Homer Board Members Michael Hawfield, Beth Graber, and Pam Breckenridge.

B. **Borough Report**

Assembly Member Kelly Cooper reported tomorrow the Assembly will consider an ordinance to change the boundaries for the hospital service area for Seldovia, Nanwalek, and Port Graham. A public hearing was held there and the public feedback was not positive, so she will not support the ordinance. Another ordinance is to amend the north boundary for South Peninsula Hospital bringing the boundary 1.5 miles north of the Ninilchik River Bridge by Barber Drive. That would equate to \$122,000 in lost revenue if the boundary changes. She will oppose that ordinance as well. There was public hearing last week for Ninilchik residents and central area members who would be gaining that service area. No one showed up for the meeting. The Borough Health Care Task Force will be looking at ways to reduce healthcare costs, what the service areas look like, and whether there will be borough-wide hospital powers. Bill Smith is on the task force with her. If anyone would like to testify to Ordinance 2015-20 on the north boundary change, the annex office will be open tomorrow at 6:00 p.m. The Borough's Marijuana Task Force has been meeting regularly and providing input to the State. There is another group reviewing the entire tax code. Assembly Member Cooper met with Katie last week about declining revenues and how we could work together. We are looking at all the excluded groups throughout the code, senior exemptions, sales tax cap from \$500 to \$1,000, and sin tax on alcohol and cigarettes. She thanked the Council for the Town Hall meeting last week and looks forward to hearing the results.

C. Commissions/Board Reports:

1. Library Advisory Board

Terry Smith, Library Advisory Board Member, reported at the last meeting Pat Brown was elected as chair and Amy Alderfer as vice chair. The LAB is proposing a 5:30 p.m. meeting start time. The Library's summer reading program wrapped up with an ice cream social. The teen programs end this week. It has been a good summer with nearly 12,000 people in the Library last month. There were two parties to clean up the western lot and the local neighborhood is using the area appropriately now. Ms. Smith worked at the library last year as the summer hire to handle the crowds. The library is a popular place as it thrives in the summer and winter.

2. Homer Advisory Planning Commission

Minutes of June 17, 2015 a.

3. Economic Development Advisory Commission

- a. Memorandum 15-097 from Deputy City Clerk, Re: Recommendation Regarding Affordable Housing
- Memorandum 15-099 from Deputy City Clerk, Re: Recommendation Regarding Special Assessment Districts Levy of Assessment After Subdivision

Pat Brown, Economic Development Advisory Commission Chair, reported Mike Barth has resigned and taken over the position with the hockey association. The EDC is greatly concerned about the economic development of our city. The EDC was tasked by the Council to look at affordable housing. They chose to focus on building our community of those people that would move to our area and invest in it. The most popular group is young couples that would start and raise families and continue to stay in the city and utilize all the benefits. They looked at many ways to provide an incentive. They reviewed large cities and smaller ones. About 3% of the budget for a building complex is infrastructure for water, sewer, gas, and electric. An incentive would be for someone to build on undeveloped property. In the long run it would provide additional resources, a strong structure, and stable tax base for the city.

For those opposed to oil development the EDC asks them to donate their PFD to Hospice of Homer. One of our greatest resources we have is the Chamber of Commerce. We need to have our table at the international economic development conference in Anchorage. We are barely getting by with less than \$80,000 a year and it has been cut in half to about \$40,000.

Asked why the EDC was targeting new development only, Commissioner Brown answered it is undeveloped land and limiting it to families allows affordable housing. Several cities have tried one, three, and seven years' tax deferment. The program will take time to get the word out. Asked how it will affect real estate and the realtor's thoughts on the plan, Commissioner Brown answered building a new house makes it unique and attractive. The focus is not to compete with the existing housing market, but to develop idle land and provide a stable tax base down the road. High end buildings would be allowed 3% for infrastructure. The focus is not on who is building the building, it is on the building itself.

4. Parks and Recreation Advisory Commission

Robert Archibald, Parks and Recreation Advisory Commissioner, reported the commission has been dealing with the beaches. They have spent a lot of time and received a vast difference of opinions in the community to include property rights, critical habitat, and regulations on the books. The Commission's recommendations are before the Council. It is not an easy problem along with the budget constraints. The Commission recommended membership to the State Parks and Recreation Association who will be meeting here this fall. Councilmember Lewis will bring an ordinance forward at the next meeting on the beach

policy. One recommendation is to close access on Bishop's Beach to vehicles. An overwhelming majority urged the commission not to limit beach access.

5. Port and Harbor Advisory Commission

1. Port and Harbor Advisory Commission Monthly Activities Report by

Commissioner Howard.

6. Cannabis Advisory Commission

Councilmember Burgess reported the commission agreed to their bylaws, and have been monitoring State regulations. They met with the city attorney at their last meeting to go over regulations and have roughed out a timeline. There is a Worksession with the Council on August 10th. It is a good group with diverse ideas and their meetings are efficient.

PUBLIC HEARING(S)

A. **Ordinance 15-08(S),** An Ordinance of the Homer City Council Amending Subsection (C) of Homer City Code 21.50.020, Site Development Standards – Level One, and Subsection (A) of Homer City Code 21.50.030, Site Development Standards – Level Two, to Require Revegetation of Exposed, Cleared, Filled and Disturbed Soils by August 31st or Within 9 Months, Whichever Comes First. City Manager/Planning. Introduction April 13, 2015, Referred to Planning Commission April 13, 2015, Public Hearing and Second Reading July 27, 2015.

Memorandums 15-048 and 15-098 from City Planner as backup.

Mayor Wythe opened the public hearing.

Donna Aderhold, city resident, thanked Council for taking this on. She is concerned with the big evasive plant problem in the city.

Mayor Wythe closed the public hearing.

Mayor Wythe called for a motion for the adoption of Ordinance 15-08(S) by reading of title only for second and final reading.

LEWIS/BURGESS - SO MOVED.

BURGESS/VAN DYKE – MOVED TO AMEND LINES 32 THROUGH 33 THE WORDS STARTING WITH "OR RESEEDED BY THE NEXT AUGUST 31ST, WHICHEVER COMES FIRST"; I MOVE TO STRIKE THOSE WORDS FROM THE ORDINANCE.

Councilmember Burgess commented nine months from start of building is a reasonable time frame to wrap up the project and hydroseed or reseed with native vegetation. The ordinance is designed to minimize erosion and invasive species. As the ordinance is written if someone digs a hole in mid-August a week later they need to revegetate regardless of the status of their project.

Councilmember Roberts expressed opposition to the amendment as people could opt for native revegetation where they don't do anything. The ordinance says if native revegetation does not return then the next year you need to work on seeding. It is flexible enough that people will not have to reseed on August 31st.

Councilmember Burgess commented the interpretation is subjective and if brought into effect it would be a city enforcement officer who would decide.

Councilmember Reynolds commented the "or" is important because if the native vegetation hasn't taken over within nine months then you need to reseed. If you start on August 30th you have until nine months later.

City Attorney Klinkner suggested the clause on line 33 "whichever comes first" could be eliminated so the reseeding by the next August 31st is an alternative after the nine months has elapsed rather than the one that has to happen before the nine months elapses.

VOTE: (amendment) YES. BURGESS, VAN DYKE VOTE: NO. LEWIS, ROBERTS, REYNOLDS, ZAK

Motion failed.

LEWIS/BURGESS – MOVED TO AMEND TO ELIMINATE ON LINE 33 THE WORDS "WHICHEVER COMES FIRST."

There was no discussion.

VOTE: (amendment) YES. NON OBJECTION. UNANIMOUS CONSENT.

Motion carried.

Vote: (main motion as amended) YES. NON OBJECTION. UNANIMOUS CONSENT.

Motion carried.

B. **Ordinance 15-20,** An Ordinance of the City Council of Homer, Alaska, Accepting and Appropriating an Alaska Department of Environmental Conservation Municipal Matching Grant in the Amount of \$1,922,577 and Authorizing a 30% Matching Requirement From the Homer Accelerated Water And Sewer Fund (HAWSP) in the Amount of \$576,773.10 for the Purpose of Completing the Water Distribution/Storage Improvement Project and Authorizing the City Manager to Execute the Appropriate Documents. City Manager/Public Works Director. Introduction June 29, 2015, Public Hearing and Second Reading July 27, 2015.

Councilmember Burgess previously declared a conflict of interest and was recused from participation.

Mayor Wythe opened the public hearing.

Scott Adams, city resident, commented most developments for water and sewer are LIDs. If the Shellfish, South Slope, and Kachemak Drive projects are not, they should not be included in this program.

Mayor Wythe closed the public hearing.

Mayor Wythe called for a motion for the adoption of Ordinance 15-20 by reading of title only for second and final reading.

ZAK/LEWIS - SO MOVED.

The intention of Public Works was to complete the water system to remove dead ends and make it more connected. The improvement will benefit the whole water system, not just those that will be upgraded.

VOTE: YES. NON OBJECTION. UNANIMOUS CONSENT.

Motion carried.

Councilmember Burgess returned to his seat.

C. **Ordinance 15-23,** An Ordinance of the Homer City Council Amending Homer City Code 21.40.070, Requirements, Regarding Standards for Impervious Coverage in the Bridge Creek Watershed Protection District. Planning. Introduction June 29, 2015, Public Hearing and Second Reading July 27, 2015.

Memorandum 15-100 from City Planner as backup.

Mayor Wythe opened the public hearing.

Bill Smith, Homer resident, served on the Planning Commission when Bridge Creek Watershed Protection District (BCWPD) was developed. The commission put a lot of thought in how to apply scientific standards about impervious coverage and the impact on water quality. He submitted a letter to the Council stating he is in favor of a number of parts, but it is troubling to count structures as 90% impervious; that is an amount used by engineers to calculate the run-off in culverts and ditches. The ordinance misses the point in the BCWPD; we are estimating impact of water quality, not storm water run-off.

Mayor Wythe closed the public hearing.

Mayor Wythe called for a motion for the adoption of Ordinance 15-23 by reading of title only for second and final reading.

ROBERTS/REYNOLDS - SO MOVED.

BURGESS/LEWIS - MOVED TO AMEND TO REMOVE LINES 41, 42, 43, AND 44.

There will be no replacement; the ordinance will stick with the current standards.

VOTE: (amendment) YES. NON OBJECTION. UNANIMOUS CONSENT.

Motion carried.

ROBERTS/LEWIS - MOVED TO AMEND TO REINSTATE LINES 46 TO 49.

Lines 46 to 49 will become item C.

City Planner Abboud advised the Council the purpose is for lots eligible for 6.2% coverage. Currently you have to go to the Planning Commission to have your whole driveway excluded or not. There are no standards to determine who deserves 100% other than going to the Planning Commission for their vote. The ordinance gives him a defined measure he can do in his office. If someone wants to have driveway over their whole lot who is he to say no, he would tell the person you just have to have a good mitigation plan. It doesn't matter what the impervious is.

Councilmember Burgess didn't want to reinstate the stricken items as they were specific to walkways and structures. There is no reason to allow structure to be considered partially impervious. A driveway can be considered up to 50% impervious at the discretion of the Planning Commission.

Mayor Wythe asked Councilmember Burgess if he was an owner of property in the BCWPD. Councilmember Burgess answered he owns property through a company and it has been previously ruled he had no conflict.

City Planner Abboud told the Council it will be easier to define the percentages of impervious coverage for structures and driveways. Seventy percent (70%) is the usual impervious coverage for a driveway.

The letter from Bill Smith was read regarding impervious coverage on walkways and driveways.

City Planner Abboud told the Council if someone asked for 100% for a driveway he is unsure what standard to ask the applicant to prove to the Planning Commission if it is not in code.

VOTE: (amendment) YES. ROBERTS, ZAK, BURGESS, VAN DYKE

VOTE: NO. REYNOLDS, LEWIS

Motion carried.

LEWIS/ZAK - MOVED TO AMEND TO ADD LINES 41 - 44 WITH 100% IMPERVIOUS IN STRUCTURES.

Councilmember Burgess commented the Council voted to reduce runoff issues, but in the watershed which is the most critical erosion and we are trying to meet a standard of water quality, not just storm water attention. We agree structures are 100% impervious, but an arbitrary percentage figure is being selected for driveways and walkways. Currently the burden of proof is on the developer and mitigation plan, which is subjective. It should be reviewed by the Planning Commission.

City Planner Abboud advised 70% impervious is used in the standard gravel pathway which is in the engineering standard book.

Councilmember Roberts pointed out reinstating lines 41 - 44 will make it more difficult since we are putting a 70% impervious limit on driveways and pathways. In the old language that standard was not applied for calculating impervious coverage on lots smaller than 2.5 acres driveways and pathways may be partially or fully excluded. Adding the 70% impervious coverage will limit development on the lots.

Councilmember Lewis recommended his motion be voted down and we postpone the ordinance for further discussion. We should not be making amendments without the experts here to discuss this.

VOTE: (amendment) YES.

VOTE: NO. REYNOLDS, ROBERTS, VAN DYKE, ZAK, BURGESS, LEWIS

Motion failed.

LEWIS/ROBERTS - MOVED TO POSTPONE TO A WORKSESSION SO WE ARE NOT AMENDING IT ON THE FLY.

Planner Abboud can review the ordinance with the Planning Commission to see if they wish to make a change based on the Council's discussions.

Councilmember Burgess expressed opposition to the postponement. If we pass the ordinance as written it can be amended later. We don't waste the Planning Commission's work.

City Clerk Johnson advised a date certain of September 14 instead of leaving the postponement open ended.

VOTE: (postponement) YES. LEWIS, ZAK

VOTE: NO. VAN DYKE, REYNOLDS, ROBERTS, BURGESS

Motion failed.

REYNOLDS/ZAK - MOVED TO REFER TO THE PLANNING COMMISSION TO RE-PRESENT THE ORDINANCE WITH MORE DEFINITION AROUND THE IMPERVIOUS STANDARDS AND ASK THEM TO BRING IT BACK TO US AT THE SEPTEMBER 14^{TH} MEETING.

VOTE: (refer) YES. ZAK, VAN DYKE, REYNOLDS

VOTE: NO. BURGESS, LEWIS, ROBERTS

Mayor Wythe broke the tie vote with a YES vote.

Motion carried.

D. **Ordinance 15-24,** An Ordinance of the Homer City Council Enacting HCC 2.52.080, Correctional Officer Qualifications, Regarding the Qualification and Certification of City Correctional Officers. City Manager. Introduction June 29, 2015, Public Hearing and Second Reading July 27, 2015.

Memorandum 15-090 from Police Chief as backup.

Mayor Wythe opened the public hearing. In the absence of public testimony, Mayor Wythe closed the public hearing.

Mayor Wythe called for a motion for the adoption of Ordinance 15-24 by reading of title only for second and final reading.

BURGESS/LEWIS - SO MOVED.

There was no discussion.

VOTE: YES. NON OBJECTION. UNANIMOUS CONSENT.

Motion carried.

E. **Ordinance 15-25,** An Ordinance of the City Council of Homer, Alaska, Re-Appropriating the 2003 Allocation From the Alaska Department of Community and Economic Development as Fisheries Revitalization Aid for the Purpose of Refurbishing a Fish Dock Crane. City Manager/Port and Harbor Director. Introduction June 29, 2015, Public Hearing and Second Reading July 27, 2015.

Memorandum 15-089 from Port and Harbor Director as backup.

Mayor Wythe opened the public hearing. In the absence of public testimony, Mayor Wythe closed the public hearing.

Mayor Wythe called for a motion for the adoption of Ordinance 15-25 by reading of title only for second and final reading.

LEWIS/BURGESS - SO MOVED.

There was no discussion.

VOTE: YES. NON OBJECTION. UNANIMOUS CONSENT.

Motion carried.

F. **Resolution 15-061,** A Resolution of the City Council of Homer, Alaska, Selecting Option A as the Preferred Alternative for Waddell Way Road Improvements. City Manager.

Memorandum 15-106 from Planning Commission as backup.

Mayor Wythe opened the public hearing.

Donna Aderhold, city resident, is opposed to the extension of Waddell Way as a road instead of a trail due to the impacts to the Glacierview Subdivision. She appreciates the inclusion of bike lanes on both sides of the road and a sidewalk. She asked the Council to evaluate the potential for the road to increase traffic on Grubstake Avenue by people thinking that the road goes through. Signage may be needed to reduce the problem. At the Heath Street intersection there should be some transition so drivers and bicyclists know what bicyclists

are going to do since there are no amenities on Heath Street. It would be beneficial for the Council to hear from the public in an open house setting, less formal than before the Council or the Planning Commission.

Ted Schmidt, Homer resident, asked if the soil condition has been improved. He recalled about 15 years ago there was a lawsuit over HEA and the terrain was mitigated.

Mayor Wythe closed the public hearing.

Mayor Wythe called for a motion for the adoption of Resolution 15-061 by reading of title only.

ROBERTS/REYNOLDS - SO MOVED.

Councilmember Lewis asked if we will eventually punch through Grubstake to Main. We had talked about the transportation corridor going all the way through. Health Street is already a zoo from Poopdeck south. Another thru street will create a bigger mess.

The Council reviewed the maps. This is for phase 1 and each phase will require a vote.

Councilmember Reynolds noted increasing the amount of roads increases the demand for roads and increases traffic. It shifts or creates more congestion since people think they have another way through.

Option A is a lower cost and puts traffic onto Grubstake instead of on Bonanza.

VOTE: YES. LEWIS, BURGESS, ROBERTS, REYNOLDS, ZAK, VAN DYKE

Motion carried.

ORDINANCE(S)

A. **Ordinance 15-19(A),** An Ordinance of the Homer City Council, Amending Homer City Code Chapter 9.16 to Revise HCC 9.16.040, HCC 9.16.100, and Add HCC 9.16.110 Repealing the Seasonal Sales Tax Exemption as Applied to Certain Categories of Nonprepared Foods, Including But Not Limited to Cakes, Cookies, Ice Cream, Candy, and Chips. Lewis. Introduction June 15, 2015, Public Hearing and Second Reading June 29, 2015. Reconsidered by Councilmember Roberts June 29, 2015.

Reconsidered under Reconsideration.

Mayor Wythe called for a motion for the adoption of Ordinance 15-19(A) by reading of title only for second and final reading.

LEWIS/ROBERTS - SO MOVED.

The ordinance will redefine certain items not considered nonprepared food and define them as prepared food.

City Attorney Klinkner confirmed that is the effect of the ordinance. The title can be altered to define the items as prepared food; the question is whether they are taxable or not.

BURGESS/ROBERTS - MOVED TO AMEND THE TITLE AFTER THE PERIOD ON LINE 11 TO SAY "AND DEFINING THESE ITEMS AS PREPARED FOODS."

The amendment will clarify that the items are prepared food and should be taxed.

VOTE: (amendment) YES. NON OBJECTION. UNANIMOUS CONSENT.

Motion carried.

Mayor Wythe called for a recess at 8:32 p.m. and reconvened the meeting at 8:35 p.m.

ROBERTS/LEWIS - MOVED TO AMEND ORDINANCE 15-19(A) IN FOUR PLACES: ON LINE 26 REMOVE "NONPREPARED FOODS" AND REPLACE IT WITH "THESE ITEMS;" ON LINE 32 REMOVE THE WORD NONPREPARED; LINE 38 REMOVE THE WORD NONPREPARED; LINE 70 TO READ: SALES OF THE FOLLOWING "PREPARED FOOD" PRODUCTS SHALL BE"...

Attorney Klinkner reviewed the amendments and found them appropriate.

VOTE: (amendment) YES. NON OBJECTION. UNANIMOUS CONSENT.

Motion carried.

Attorney Klinkner was asked if we would be causing an issue with the Borough's Ordinance 2008-28 with the amendment on line 38 to remove "nonprepared." Attorney Klinkner answered the amendment would be fine.

VOTE: YES. ROBERTS, REYNOLDS, LEWIS, BURGESS, VAN DYKE

VOTE: NO. ZAK

Motion carried.

B. **Ordinance 15-27,** An Ordinance of the City Council of Homer, Alaska, Providing a Procedure for the Council to Consider Whether to Exclude Certain Properties From the Homer Natural Gas Distribution Special Assessment District. Burgess. Recommended dates: Introduction July 27, 2015, Public Hearing and Second Reading August 10, 2015.

Mayor Wythe declared her continued conflict of interest in natural gas line related issues and passed the gavel to Mayor Pro Tempore Roberts.

Mayor Pro Tempore Roberts called for a motion for the adoption of Ordinance 15-27 for introduction and first reading by reading of title only.

BURGESS/REYNOLDS - SO MOVED.

Councilmember Burgess brought the ordinance forward with the help of the city attorney and city manager to address exemptions that slipped through the cracks. It provides an 18-month window for parcels that are not served by natural gas who did not meet the initial criteria. They will have an opportunity to come before Council for their day in court.

VOTE: YES. NON OBJECTION. UNANIMOUS CONSENT.

Motion carried.

Mayor Pro Tempore Roberts returned the gavel to Mayor Wythe.

CITY MANAGER'S REPORT

- A. City Manager's Report
 - Memorandum 15-125 from Public Works Superintendent, Re: Dump Truck Replacement
 - Memorandum 15-122 from Public Works Director, Re: Update Cost Savings for City Buildings Switch to Natural Gas

Demand for Recovery of Preference Payments (Buccaneer)

City Attorney Klinkner sent a response to the letter soliciting re-payment of services Buccaneer incurred at the Homer Port and Harbor on June 30. In the letter, Attorney Klinkner demonstrates that the payments were for debt incurred by Buccaneer in the ordinary course of business and thus exempt. I am hopeful that many of Homer's small businesses that are affected can make the same claim. See attached letter Re: Buccaneer Resources

Interest in Re-opening West Eagle Site for Oil and Gas Exploration

The Department of Environmental Conversation sent the City notice that they have begun review of an Oil Discharge Prevention and Contingency Plan for Aurora Gas, LLC at the West Eagle site. A copy of their draft review plan will be submitted to the Clerks at City Hall on July 31 and available for public review and comment for 30 days. Yes, this is the same site Buccaneer abandoned in early 2014 twenty miles out East End Road off of Basargin. See attached letter from DEC Re: Aurora Gas, LLC Oil Discharge Prevention and Contingency Plan for Cook Inlet Area Operations.

Town Hall

We had great participation on Monday July 20 at the Town Hall, despite the beautiful weather. About 100 people attended and gave input on the level of importance and the level of service for City services. There were also some interesting responses regarding revenue generation. Staff will prepare a presentation on the Town Hall and online survey during the Committee of the Whole August 10. In the meantime, people can still share their opinion and priorities online by taking the brief 'closing the gap' survey. Survey will be open through August 4th.

Bryan Hawkins appointment to the Cook Inlet Harbor Safety Committee

Port and Harbor Director Bryan Hawkins was appointed to a 3-year term on the newly formed Cook Inlet Harbor Safety Committee (HSC). The HSC was born out of a Cook Inlet RCAC risk assessment for Cook Inlet commissioned after the Seabulk Pride grounding in 2006. The HSC is a group of industry professionals that will advise the USCG Captain of the Port on specific maritime safety issues. This management method has proven to be very effective in other major US waterways. The City is pleased to have representation on the Committee that can keep protecting Kachemak Bay and Cook Inlet a top concern given the large volume of vessel traffic and sensitive cargo it carries. See press release from Cook Inlet HSC.

Fleet Reserves

A number of emergent needs have surfaced for the fleet reserves. This is concerning, because reserves have not been funded in 3 years. In some cases, the purchase would wipe the reserve fund out. In others, there is not even enough in the fund to cover debt repayment on existing purchases. The impact of not funding the reserves is being felt, and at time when meeting the operating budget expenditures will be challenging. It would be my preference to deal with these equipment replacement issues in 2016 with the passage of a new budget. However, in some cases, it will be very expensive, inconvenient and inefficient to wait.

Dump Truck

Public Works is in desperate need of a new dump truck after their second truck they have been nursing along finally quit on them. Public Works Superintendent Gardner outlined options in the attached memo.

Amount in Public Works Fleet Reserve: Negative \$42,801 (street sweeper payment)

Ambulance

For the last few years a replacement ambulance (\$180,000) has been on the Capital Improvement Plan. The HVFD has secured partial funding from a State of Alaska Code Blue grant (\$70,000). Chief Painter was informed that Code Blue has additional funds they could put towards the ambulance (estimate not to exceed \$25,000), however they need a commitment from the City that we could come up with the remaining \$85,000 (50%).

Amount in Fire Fleet Reserve \$116,998

Police Car

08/03/15 - jj

According to best practices, the City should be buying one new vehicle annually to maintain the fleet. As you know, the City has not been able to maintain that replacement schedule in a long time; consequently the Department is running vehicles with well over 100,000 miles on them. This is almost unheard of in the public safety business. The City is replacing engines, transmissions and other major parts to keep these old vehicles on the road.

Amount in Police Fleet Reserve: \$17,031

Beach Policy Recommendations

The Parks and Recreation Advisory Commission has been working for months on Beach Policy recommendations. They presented these to the Council at the June 29th meeting. Recommendations regarding dog waste and the Western Hemisphere Shorebird Reserve have been brought forward by Councilmembers at this meeting. However, the Commission is requesting leadership from the Council on the most controversial issue, vehicle use.

The Commission's recommendation is to close the beach to vehicles. Staff can write a resolution for Council to amend the Beach Policy to do this, which would be followed by a technical ordinance at a later date from the City Attorney. If a Councilmember would like to sponsor such legislation, please let me know and staff will work on draft language.

Float Debris

This spring members of the public brought to the City's attention a number of floats that had washed up on area beaches. The floats were from the Seldovia and Homer Harbor float replacement projects. Floats were given by the contractor hired to do the replacement to members of the public who did not secure them appropriately. In response, the City placed a dumpster above the commercial barge ramp for the public to place flotation debris and encouraged people to contact the Harbormaster if disposing of large debris to coordinate proper disposal.

Recently, the City touched base with Ginny Litchfield from the Division of Habitat who has surveyed the Bay for debris. She reported that much of the debris has been cleaned up and appreciated the disposal help from the Harbor and efforts of the public and cleanup. Habitat is taking an inventory of any remaining float debris. In turn they are directing people who have brought in debris to contact the Harbormaster's office to coordinate proposer disposal. In the fall we will have an opportunity to reassess the situation. It has been a collaborative process. I appreciate the effort of Habitat and the individuals around the bay who have taken the initiative to bring the debris to a proper resting place in the landfill.

Next Time

Port and Harbor Director Hawkins has instituted policy for float replacement projects to avoid this problem in the future. All city float projects will require the contractor to:

- -Remove old floats from the Harbor for 3 weeks to kill any growth
- -Remove un-coated Styrofoam dispose of in landfill
- -Replace floatation with coated sealed billets

The contractor will be responsible for meeting these requirements or disposing of the floats in the landfill. It is a delicate balance, if floats are thrown away the Harbor gets criticized for not letting them be repurposed.

Lillian Walli Land Sale

Staff is moving forward with the necessary steps to sell the 7 City of Homer properties in the Lillian Walli subdivision. We have done title searches on the property and are waiting for them to be appraised. Estimate is that I will be able to bring a Resolution outlining the terms and conditions of the sale and initiating the process at the second meeting in August.

Open Government Software

Finance Director Li has looked into open government software as a way to provide financial data on the City website in the interest of more responsive and transparent government. Open government software is internet (cloud) based software that displays financial data on the City website.

Benefits of "OPEN DATA"

- 1. Makes government data more user friendly and intuitive for both internal and external clients
- 2. Makes data more transparent; increases efficiency for users as well as data providers; and sparks creativities for employing more ways of using data.
- 3. Promotes a higher level of engagement and trust with constituents

Director Li is proposing to contract with a firm, Socrata, for a 6-month pilot project at a promotional rate (\$3000), after which we would decide if the service is useful to the public and we have the capacity to maintain it.

City Manager Koester highlighted items in her report to include the Oil Discharge Prevention and Contingency Plan submitted by Aurora Gas, LLC for exploration on the site twenty miles out East End Road off Basargin. The plan may be viewed at the Clerk's office.

The Town Hall meeting was successful and we appreciate the participation. For public members that want to weigh in on the City's budget, the online survey is offered on the City's homepage until August 4th. To date there have been 458 responses.

City Manager Koester congratulated Harbormaster Bryan Hawkins for his appointment to the Cook Inlet Harbor Safety Committee. The committee will advise the City on large vessel traffic in Kachemak Bay and Cook Inlet. It is important that the City be represented on the committee.

There are a number of fleet needs and we have been delaying putting money in reserves. A dump truck is needed for Public Works; the truck is beyond repair. It will cost \$125,000 to

\$130,000 for a new dump truck. There is currently no funding in Public Works reserves. The Fire Department needs a new ambulance. We have half of the amount secured in State grant funding. There is need for a police car too. She is trying to delay these to the regular budget process so the Council may look at all the needs.

City Attorney Klinkner suggested financing the vehicles on a 3, 5, or 7-year plan on a taxexempt interest rate.

Councilmember Van Dyke indicated he talked to City Manager Koester earlier about the ambulance and the possibility of clubs (such as the Lions Club) purchasing the ambulance. The Lions Club bought Wrangell an ambulance due to the need. For short term needs he suggested contracting with a local to help out with a dump truck. The federal government and State of Alaska have surplus vehicles. We may be able to find the vehicles through that source.

City Manager Koester answered a dump truck rents for \$5,000 a month and may not be available this time of year. Public Works has been weighing options.

Councilmember Burgess would like more information on the open source financial data. He commended the Finance Director for bringing the item forward. He would be happy to sponsor an ordinance at the next meeting for the ambulance purchase since it is an essential service.

B. Bid Report

CITY ATTORNEY REPORT

A. City Attorney Report – June 2015

City Attorney Klinkner reported he has not received any feedback for resolution of the assessment roll for condominiums in the natural gas special assessment district.

COMMITTEE REPORT

- A. Public Arts Committee
- B. Permanent Fund Committee
- C. Employee Committee Report

- D. Public Safety Building Review Committee
- E. Vessel Haul-Out Task Force

PENDING BUSINESS

A. **Ordinance 15-18(S),** An Ordinance of the City Council of Homer, Alaska, Amending the FY 2015 Capital Budget by Appropriating \$621,500 From the General Fund Fund Balance to the Public Safety Building Project Account to Fund the New Public Safety Building to 35% Design. Mayor. Introduction May 26, 2015, Public Hearing June 29, 2015, Second Reading July 27, 2015.

Ordinance 15-18(S-2), An Ordinance of the City Council of Homer, Alaska, Amending the FY 2015 Capital Budget by Appropriating \$355,000 From the General Fund Fund Balance to the Public Safety Building Project Account to Fund the New Public Safety Building to Modified 35% Design.

Memorandum 15-007 from Public Safety Building Review Committee as backup.

Memorandum 15-074 from City Manager as backup.

Memorandum 15-124 from Public Safety Building Design Team and Public Works Director as backup.

Ordinance 15-18(S) was introduced at the May 26th meeting.

Mayor Wythe called for a motion to substitute Ordinance 15-18(S-2) for Ordinance 15-18(S).

BURGESS/LEWIS - SO MOVED.

There was no discussion.

VOTE: YES. NON OBJECTION. UNANIMOUS CONSENT.

Motion carried.

Mayor Wythe called for a motion for the adoption of Ordinance 15-18(S-2) for second and final reading by reading of title only.

ROBERTS/BURGESS - MOVED TO ADOPT.

Councilmember Burgess recognizes the controversy in taking the project to the 35% design level. The amount to bring the project to design is almost cut in half due to the Mayor and staff's work. It will get the design to the shovel-ready stage. It is an expensive project and the funding climate is bleak in a tight fiscal environment. We have already spent hundreds of

08/03/15 - jj

thousands of dollars. The public safety building is a critical need; it has been the highest project on the CIP for a year and has been on the CIP for 10 years. He will be voting for this since he does not think the present fiscal climate will go on forever. He sees it as funding our reserves. We don't need to do anything with the project. Securing federal funding is probable. Although his vote is unpopular and it is election season, members of the public don't support any funding. In the long run it is in the best interest of the community. It is the right thing to do for response times and recouping the investment we have already made.

Councilmember Lewis has not found anyone in the public that says to spend the money. Reducing the amount is great and he hopes we are not going to spend money for a dump truck, ambulance, and police car. He requested that the old school not undergo demolition until we have the funding in hand.

Councilmember Reynolds voiced her approval of moving forward to the next stage since the amount has been reduced to \$355,000.

Councilmember Van Dyke called himself the most fiscal conservative here who hates spending money. He has looked at the project in all ways. Due to the situation the most prudent thing is to approve the design and get the building when the money comes around. He will be voting for it.

Councilmember Zak commented the majority of people he has talked to have told him no. Tonight we voted to tax ice cream, cake, and cookies. We heard public testimony about future costs and being able to pay for it. Thinking of future costs from a long term strategy it would be digging a hole. Now is the time to back out. The Chairman from the Public Safety Building Review Committee told us not to do this. At the Town Hall meeting a lot of people told him the public safety building was not a good thing, the location is not good, and we should scale back. Spending \$30M now is not the right time. We are talking about taxing food, we can't replace vehicles, and we can't do the public safety building at this time.

Councilmember Roberts will be voting for the ordinance. The \$355,000 is coming from a one-time piece of money from State Revenue Sharing. It is not ready to take to the voters for bonding. We are spending energy on the old HERC building and it is extremely expensive at \$90,000 a year. The City Manager provided the energy saving costs of 60% to 70% for city buildings converted to natural gas. Without spending money on HERC and a new energy efficient building we can find a way to afford the building.

Mayor Wythe commented she is always listening when the public is speaking. There are a lot of people that never show up here. There are a lot of people interested and have support for the projects that the City moves forward to the handful that come in here in opposition. At least 30 people and their families are interested in them working in a safe environment. The prisoners don't want to be in a filthy and nasty unmaintained facility. The work that the Public Safety Building Review Committee has done is no less diligent and has a far wider reach on the impact than if someone drives their car on the beach or not. Money comes in the

most unexpected moments and ways. We have missed funding opportunities for dozens of things in the last five years as we were not ready. She doesn't find it to be a threat regarding eliminating services. If the facilities become so dilapidated that they are no long habitable you won't be able to provide the services and will be looking at alternative ways to provide the services. We have allowed this to go on long enough. The police station has been on the CIP for 20 years, as are all city facilities. You can't go on forever with duct tape and bailing wire. Pretty soon there is nothing left to weld or tape together. The committee did extensive due diligence on facilities, pricing, least cost to the community, and the public/private concept. When you have someone else build the building and you lease it you pay many times over the cost of construction and interest. She is thankful to the design team for coming forward with less cost to bring the project to 35% design. It will never get less expensive and unless we are not going to provide those services we have to find a way to make it financially feasible.

The Council discussed the cost of the project. The \$30M project is the upper end, but instead of steel and concrete it can be wood and plasterboard.

Mayor Wythe noted we have an estimate how much it costs to build an industrial building. We have no solid estimate on the cost of this and the more times we throw out \$30M to \$50M figures we are promulgating false information. The actual number will be known when we get to 35% design.

VOTE: YES. REYNOLDS, ROBERTS, VAN DYKE, BURGESS, LEWIS

VOTE: NO. ZAK

Motion carried.

NEW BUSINESS

A. **Memorandum 15-110,** from City Clerk, Re: Deferred Assessment for Youngblood, Leasure, Conroy, and Petrosius for the Homer Natural Gas Special Assessment District.

Mayor Wythe declared her continued conflict of interest in natural gas line related issues and passed the gavel to Mayor Pro Tempore Roberts.

Mayor Pro Tempore Roberts called for a motion for the approval of deferred assessment payments for the natural gas special assessment district for Youngblood, Leasure, Conroy and Petrosius.

BURGESS/LEWIS - SO MOVED.

There was no discussion.

VOTE: YES, NON OBJECTION, UNANIMOUS CONSENT.

Motion carried.

Mayor Pro Tempore Roberts returned the gavel to Mayor Wythe.

B. **Memorandum 15-118,** from Finance Director and Public Works Director, Re: Water and Sewer Rate Recommendations for 2015.

Mayor Wythe called for a motion for the approval of the recommendations of Memorandum 15-118.

LEWIS/BURGESS - SO MOVED.

As a member of the Water and Sewer Rate Task Force, Councilmember Burgess explained the rate structure the task force brought to the Council is a living document. Rates are plugged in for water and sewer funds, expenses, anticipated usage based on previous years, some added contingency for debt service, and conservation measures with a goal of a balanced budget. The water fund made a little surplus based on conservation and paid for its operating expenses; the sewer fund did not. Staff recommends keeping the rates the same, but it is not good fiscal policy to knowingly operate the enterprise at a loss. He suggested asking staff for a recommendation to increase sewer rates slightly.

ROBERTS/LEWIS - MOVED TO POSTPONE MEMORANDUM 15-118 TO THE NEXT MEETING AUGUST 10^{TH} WITH A REQUEST TO STAFF TO RUN THE RATE MODEL AND PROVIDE THE INFORMATION AS TO WHAT THE PROJECTED RATES WILL BE UNDER THE MODEL.

VOTE: YES. NON OBJECTION. UNANIMOUS CONSENT.

Motion carried.

RESOLUTIONS

A. **Resolution 15-056,** A Resolution of the City Council of Homer, Alaska, Noting the Insufficiency of the Petition for Mattox, Virginia Lyn, Fritz Subdivision Road Reconstruction and Paving Special Assessment District. City Clerk.

Councilmember Lewis declared he is a property owner in the proposed improvement district and requested excusal.

Mayor Wythe ruled Councilmember Lewis does have a conflict of interest and there was no objection from the Council. Councilmember Lewis exited his seat.

Mayor Wythe called for a motion for the adoption of Resolution 15-056 by reading of title only.

BURGESS/REYNOLDS - SO MOVED.

There was no discussion.

VOTE: YES, NON OBJECTION, UNANIMOUS CONSENT.

Motion carried.

Councilmember Lewis returned to his seat.

B. **Resolution 15-063,** A Resolution of the Homer City Council Authorizing Deferred Assessments to the Homer Natural Gas Distribution Special Assessment District for Lots That Were Split as a Result of the Construction of Kachemak Drive. Van Dyke.

Memorandum 15-119 from City Manager as backup.

Mayor Wythe declared her continued conflict of interest in natural gas line related issues and passed the gavel to Mayor Pro Tempore Roberts.

Mayor Pro Tempore Roberts called for a motion for the adoption of Resolution 15-063 by reading of title only.

VAN DYKE/LEWIS - SO MOVED.

There was no discussion.

VOTE: YES. NON OBJECTION. UNANIMOUS CONSENT.

Motion carried.

Mayor Pro Tempore Roberts returned the gavel to Mayor Wythe.

C. **Resolution 15-059,** A Resolution of the City Council of Homer, Alaska, Awarding the Contract for an Insurance Benefit Broker and Consulting Services to the Firm of Wells Fargo Insurance Services USA, Inc. of Seattle, Washington, in the Amount of \$25,000 Annually for a Three-Year Term and Authorizing the City Manager to Execute the Appropriate Documents. City Manager. Recommend adoption.

Memorandum 15-113 from Personnel Director as backup.

Mayor Wythe called for a motion for the adoption of Resolution 15-059 by reading of title only.

LEWIS/REYNOLDS - SO MOVED.

Councilmember Burgess commented the City has quite a bit of financial interaction with Wells Fargo. We deposit the vast majority of our funds with them and Wells Fargo provided a proposal when the City sought financing for the gas line. One of the strikes against their proposal was that deposit funds are leveraged in the event of a default on the loan. It is difficult to concentrate all of the City's financial services to one institution. He has had nothing but negative experience with Wells Fargo and they are not the most solvent of the large banks. Although it is for insurance services and they are the most responsive bidder he has an adverse feeling about going into business with organizations he has had negative experiences with.

City Manager Koester noted the other bid from Mercer was for \$43,000.

Councilmember Burgess noted Mercer is primarily a health care insurance provider and asked how badly we need the service.

City Manager Koester answered the Personnel Director would advocate for the expertise with benefits. It is a lot less expensive than the \$48,000 budgeted because we have a much simpler plan and are no longer self-insured. As a new city manager and the personnel director with just a year in, she requests a professional when negotiating our benefit packages to get the best deal for our employees and our city.

Councilmember Burgess asked if a shorter contract could be negotiated.

Mayor Wythe noted the RFP was for three years and it would be difficult to amend with a responsive bid.

Councilmember Roberts has no problem with Wells Fargo Insurance Services. We are no longer self-insured and she asked what they will be doing for us. It seems like we should be diminishing our need for services.

Mayor Wythe asked if our insurance carrier provides us with Affordable Care Act assistance in negotiating all of the changes in the next three to five years. If you are not shopping for new insurance, the insurance carrier should be able to provide the service without a third party.

City Manager Koester noted we are not necessarily staying with the same insurance company depending on what the bids come back at.

LEWIS - MOVED TO POSTPONE TO THE NEXT MEETING FOR KATIE TO FIND OUT MORE OF THE ANSWERS PEOPLE HAVE1.

Personnel Director Browning appeared before Council to address the questions. She indicated we could postpone it and go out for RFP, but we need to start getting bids within the next month and a half. They do a lot less than Mercer but they have relationships with insurance companies and can negotiate better deals. We want to be more creative with better solutions for employees. The Affordable Care Act is changing so much; if we miss something and get nailed with a penalty it far outweighs the cost. The City of Soldotna had Wells Fargo and they were happy with them. The group is from Seattle.

VOTE: YES. VAN DYKE, LEWIS, REYNOLDS, ROBERTS

VOTE: NO. ZAK BURGESS

Motion carried.

D. **Resolution 15-066,** A Resolution of the Homer City Council Establishing Conditions Under Which Benefitted Property Owners Will Be Allowed to Connect to the Proposed Kachemak Drive and Shellfish Avenue/South Slope Drive Water Mains Being Installed as Part of Homer Water Storage/Distribution Improvements (Phase I). City Manager/Public Works Director. Recommend adoption.

Memorandum 15-117 from Public Works Director as backup.

Councilmember Burgess declared he is a property owner in the proposed improvement district and requested excusal.

Mayor Wythe ruled Councilmember Burgess does have a conflict of interest and there was no objection from the Council. Councilmember Burgess exited his seat.

Mayor Wythe called for a motion for the adoption of Resolution 15-066 by reading of title only.

08/03/15 - jj

¹ Motion dissolved with lack of a second and the report from Personnel Director Browning.

LEWIS/REYNOLDS - SO MOVED.

ROBERTS/LEWIS - MOVED TO POSTPONE RESOLUTION 15-066 TO OUR NEXT MEETING.

Councilmember Roberts noted during the Committee of the Whole the resolution was discussed and questions need to be answered. The City Manager will find out how the people in the districts will be charged; Kachemak Drive district wants a SAD (Special Assessment District).

VOTE: YES. NON OBJECTION. UNANIMOUS CONSENT.

Motion carried.

Councilmember Burgess returned to his seat.

E. **Resolution 15-067,** A Resolution of the Homer City Council Accepting an ADEC Municipal Matching Grant (MMG #40909) for the Water Storage and Distribution Improvement Project (Phase I), Accepting the Responsibility to Operate and Maintain the Improvement, Agreeing to the Terms and Conditions of the Grant, and Authorizing the City Manager to Execute the Appropriate Documents. City Manager/Public Works Director. Recommend adoption.

Mayor Wythe called for a motion for the adoption of Resolution 15-067 by reading of title only.

LEWIS/ZAK - SO MOVED.

There was no discussion.

VOTE: YES. NON OBJECTION. UNANIMOUS CONSENT.

Motion carried.

COMMENTS OF THE AUDIENCE

Lindianne Sarno, city resident, thanked Mayor and Council for appointing her to the Cannabis Advisory Commission. The CAC needs to hear from those that want to be involved in merging of local cannabis. People may review online agendas for zoning, definition of public, and how

to encourage cannabis to emerge from the underground economy to participate in taxation and funding.

Deb Lowney, city resident, thanked Robert for the Parks and Recreation Advisory Commission report. She appreciates the two resolutions. Two-thirds of the people testified in support of limited access to the beaches. They listened to a lot of emotional testimony, science, a tremendous amount of research, and an incredible number of user groups. She felt the commission's recommendations met and addressed the needs of everyone that spoke to them.

Tom Zitzmann, city resident, produced marine life in Ziploc bags who are the stakeholders on Bishop's Beach. The beach has the spring migration of shorebirds and then the reverse of migration. Vehicles and motorized traffic are destructive to the beach; 95% to 98% of the vehicles are travelling illegally on the beach.

Ted Schmidt, city resident, commented there is a lot of disagreement on the beach policy task force. He sent out a personal poll and the majority agreed to just enforce the regulations as they stand. There is 6 to 7 miles of beach that the public can easily access. Private property owners can fend for themselves and enforce it to the mean high tide.

Scott Adams, city resident, commented at the July 1st PSBRC meeting Mr. Castner said he couldn't support a \$30M public safety building. Skagway's new building is 26,000 sq. ft. and cost 12.7M. He cautioned the expenditure since today's price of oil is \$47 a barrel, down from \$105 last summer.

COMMENTS OF THE CITY ATTORNEY

City Attorney Klinkner was no longer in attendance.

COMMENTS OF THE CITY CLERK

City Clerk Johnson announced the two council seats for the October election. Candidacy filing opens on August 3 and ends on August 17.

COMMENTS OF THE CITY MANAGER

City Manager Koester had no comments.

COMMENTS OF THE MAYOR

Mayor Wythe commented on popularity contests and politics; they could not be more divergent. Her objective is to do something to move forward and keep the community viable and sustainable. It will slide backwards if we don't maintain it. We need to provide the services and jobs; there are very few decent jobs here. It is incumbent of the Council to take the responsibility even though we are not always popular. As the descending voice in the gas line, she would much rather pay her assessment she is paying for Enstar's infrastructure to replace the fire and police station. She would pay it ten times over since it is a far superior project to building a gas line for Enstar. It is a project that is the responsibility of the citizens of Homer if they want to continue receiving the services. The property in the Western Hemisphere Shorebird Reserve Network is EVOS property purchased with funds from the Exxon Valdez oil spill. It is already preserved land and needs to be included in this other designation. She agreed with Mr. Schmidt on beach access. She has been here for forty years and can't ever remember not being able to drive down to the beach, long before there was Bishop's Beach or a road. That area and further down near Ocean Shores offered beach access. Beach access is a hot topic button. There are people that use the beaches for recreation and they need to be considerate about people that live by the beach. We managed to do that twenty years ago. It is more of a function of sharing rather than locking the beaches up.

COMMENTS OF THE CITY COUNCIL

Councilmember Reynolds was impressed with the Town Hall meeting. Patrick and Katie did a great job thinking of everything that needed to be put in place. She's impressed with all the people that participated. It has had her wheels turning and thinking a great solution is to move closer to services and increase the amount of people that live in the city. Every time you buy something locally you are contributing in sales tax. She offered her safe driving tips of following the speed limit and setting the cruise control.

Councilmember Van Dyke commented he probably surprised a lot of people by voting for spending money on the Public Safety building. His gut feel said no, but it is the most important project this town has in front of it. He is going to brief since he'd like to get home since it is his birthday. He asked Councilman Burgess to be brief.

Councilmember Burgess echoed Catriona's thanks to the people that participated in the Town Hall meeting. It is important to have that level of input from the public. On the beach policy, individual property owners are protecting their property rights. We have law enforcement, people can demarcate and fence their property, but to say the City should limit access is dubious to him. It is upon him to defend his private property. If you have a problem you can draw on the resources of public safety, law enforcement, and the legal system to help defend your rights. It is not the City's obligation to fence your property. A lot of the problems mentioned rose from lack of enforcement. Putting up a fence and gate will frustrate a large amount of people but it won't solve the problems. It will not stop kids from partying on the

beach or erosion traffic from dogs and foot traffic. His father is a PhD botanist and his mother has a master's in dendrochronology and ethnobotany. He grew up in that ecosystem of conservation mentality. After years and decades of being steep in that mentality, when you cut our citizens off from the beach you are cutting them off from the few places they are interfacing with the natural world. There are times when he goes out and has emotionally connecting moments while on the beach. For some people it's important to be in their car or on a 4-wheeler. The beach might be one of the few places to go to interface with nature. Today kids spend a lot of time indoors, on their devices. The beach is a place where they can go to blow off steam and interface with nature. Beach access is important to a lot of people and it is a treasure that should be preserved.

Councilmember Zak is trying to absorb tonight's meeting and is wondering if he's in reality. He has a real concern of where we are financially as a city. We heard a lot of comments from the public and he is shocked as to where we are going. The public safety building will only get us to 35% design; it may be on the shelf for a long time. Rather than moving in the direction of saying we have to do this as a city, there is private enterprise that could bring this to Homer. He is highly concerned about health care, the cost of equipment, and replacing reserves.

Councilmember Lewis thanked the harbor and police as to how they handled things when his steering broke. On Resolution 15-062 we had tons of people here to protest the Navy's training exercises, but to ask our delegation to negotiate a change of time there was no one here to speak. He is bringing forward an ordinance or resolution about the beach policy; whether he is for or against it he doesn't really know. We aren't cutting off people's access to the beach, just their vehicles. By walking you can enjoy the sounds of the beach. Blue Crest is coming in and will be renting hotel rooms while we worry about funding. If we would have had a bed tax in place supported by the Borough it would have brought in a lot of money. At the Town Hall meeting 79% of the people supported a bed tax.

Councilmember Roberts noted the Public Safety Building Review Committee has one member on hiatus and she would like to replace that person and get another voice on that committee so it is effective. It may be someone with a different opinion on the project. People are able to pay assessments for the gas line at any time of the year. She is anxious to see Dave's ordinance about the beaches. There are a lot of nuances in the recommended policies and four areas that can be driven on. When you go east on Bishop's Beach you are not supposed to be driving there, but there are a lot of people driving that direction. We need to find a workable solution. She appreciates Deb Lowney's testimony about how Parks and Recreation worked together to find a compromise for each person that testified. That's the same way our city council operates, by finding a find compromise. When you say it is your CIP list, it is really ours. We do not always get what we want.

ADJOURNMENT

There being no further business to come before the Council, Mayor Wythe adjourned the meeting at 10:08 p.m. The next Regular Meeting is Monday, August 10, 2015 at 6:00 p.m.,

Committee of the Whole 5:00 p.m., and a Worksession 4:00 p.m. All meetings scheduled to be held in the City Hall Cowles Council Chambers located at 491 E. Pioneer Avenue, Homer Alaska.
JO JOHNSON, MMC, CITY CLERK
Approved:



Office of the Mayor

491 East Pioneer Avenue Homer, Alaska 99603

mayor@ci.homer.ak.us (p) 907-235-3130 (f) 907-235-3143

Memorandum 15-127

TO: HOMER CITY COUNCIL

FROM: MARY E. WYTHE, MAYOR

DATE: AUGUST 4, 2015

SUBJECT: APPOINTMENT OF BARBARA HOWARD TO THE PUBLIC SAFETY BUILDING

REVIEW COMMITTEE.

Barbara Howard is appointed to the Public Safety Building Review Committee to replace outgoing member Ralph Crane.

RECOMMENDATION:

Confirm the appointment of Barbara Howard to the Public Safety Building Review Committee.

Fiscal Note: N/A



CITY OF HOMER COMMISSION, COMMITTEE, BOARD AND TASK FORCE APPLICATION FORM

CITY CLERK'S OFFICE
CITY OF HOMER

491 E. Pioneer Avenue
Homer, AK 99603
PH. 907-235-3130
FAX 907-235-3143
JUL 28 2015 PM12:06 PK
Received by the Clerk's Office

The information below provides some basic background for the Mayor and Council This information is public and will be included in the Council Information packet

Name:Barbara	Howard			Date: July 28, 2015
Physical Address	629 Rangeview	Avenue	Homer, AK	
Mailing Address	629 Rangeview	Avenue	Homer, AK	
Phone Number:	907.226.2025	Cell #:	907.299.3124	Work #:
ا Email Address	hfish@gci.net			

The above information will be published in the City Directory and within the city web pages if you are appointed by the Mayor and your appointment is confirmed by the City Council

Please indicate the commission(s), committee(s), board or other that you are interested in serving on by marking with and X or a V

COMMISSION	
	WORKSESSION PRIOR TO EACH MEETING AT 5:30 PM
ECONOMIC DEVELOPMENT ADVISORY COMMISSION	2 ND TUESDAY OF THE MONTH AT 6:00 P.M.
PARKS & RECREATION ADVISORY COMMISSION	3 RD THURSDAY OF THE MONTH AT 5:30 P.M.
PORT & HARBOR ADVISORY	4 TH WEDNESDAY OF THE MONTH
COMMISSION	OCT-APRIL AT 5:00 P.M.
	MAY – SEPTEMBER 6:00 PM
PERMANENT FUND	2 ND THURSDAY OF THE MONTH AT 5:15 P.M.
COMMITTEE	FEBRUARY, MAY, AUGUST & NOVEMBER
PUBLIC ARTS COMMITTEE	2 ND THURSDAY OF THE MONTH AT 5:00 P.M.
	FEBRUARY, MAY, AUGUST & NOVEMBER
LIBRARY ADVISORY BOARD	1 ST TUESDAY OF THE MONTH AT 5:00 P.M.
CITY COUNCIL	2 ND AND 4 TH MONDAY OF THE MONTH
	SPECIAL MEETINGS & WORKSESSIONS AT 4:00 P.M.
	COMMITTEE OF THE WHOLE AT 5:00 P.M.
	REGULAR MEETING AT 6:00 P.M.
OTHER - PLEASE DESIGNATE	Public Safety Building Task Force

I have been a resident of the city for 11 yrsmos. I have been a resident of the area foryrsmos.						
Lam presently employed at Retired						
Please list any special training, education, or background you may have which is related to your choice of commission, committee, board or task force:						
Familiar with the public building process.						
Have you ever served on a similar commission, board, committee or task force? If so please list when, where and how						
long: Planning Commission, Park & Recreation Commission, City Council, hospital board, several						
task force and committees for the city.						
Why are you interested in serving on the indicated commission, committee, board or task force? Public safety is an essential service of the city. Having adequate working conditions is vital to the						
level of safety provided and recruitment and retention of qualified personnel.						
Do you currently belong to any organizations specifically related to the area of your choice(s) you wish to serve on? No						
Please answer the following if you are applying for the Advisory Planning Commission:						
Have you ever developed real property, other than your personal residence, if so briefly describe?						
Please answer the following if you are applying for the Port & Harbor Advisory Commission:						
Do you use the Homer Port and/or Harbor on a regular basis? What is your primary use?						
CommercialRecreational						
Please include any additional information that may assist the Mayor in his/her decision making:						
When you have completed this application please review all the information and return to the City Clerk's Office . You may also email this document to clerk@cityofhomer-ak.gov or fax to 907-235-3143. Thank you for applying!						

ORDINANCE REFERENCE SHEET 2015 ORDINANCE ORDINANCE 15-30

An Ordinance of the Homer City Council Amending the FY 2015 Operating Budget by Appropriating a 25% Match to the Waddell Road Improvement Legislative Grant in the Amount of \$357,500 From the Homer Accelerated Roads and Trail Program (HART) Fund; Authorizing the Purchase of the Waddell Property in Support of the Waddell Road Improvement Project; and Authorizing the City Manager To Execute All Appropriate Documents.

Sponsor: City Manager/Public Works Director

- 1. City Council Regular Meeting August 10, 2015 Introduction
 - a. Memorandum 15-134 from Public Works Director as backup
 - b. CIP 2014-2019 East to West Transportation Corridor Project
 - c. Map

1	CITY OF HOMER
2	HOMER, ALASKA
3	City Manager/
4	Public Works Director
5	ORDINANCE 15-30
6	
7	AN ORDINANCE OF THE HOMER CITY COUNCIL AMENDING THE FY
8	2015 OPERATING BUDGET BY APPROPRIATING A 25% MATCH TO
9	THE WADDELL ROAD IMPROVEMENT LEGISLATIVE GRANT IN THE
10	AMOUNT OF \$357,500 FROM THE HOMER ACCELERATED ROADS
11	AND TRAIL PROGRAM (HART) FUND; AUTHORIZING THE PURCHASE
12	OF THE WADDELL PROPERTY IN SUPPORT OF THE WADDELL ROAD
13	IMPROVEMENT PROJECT; AND AUTHORIZING THE CITY MANAGER
14	TO EXECUTE ALL APPROPRIATE DOCUMENTS.
15	
16	WHEREAS, The City Council accepted and appropriated a Legislative Grant (Ordinance
17	14-42(S)) in the amount of \$1,430,000 for the Waddell Road Improvements; and
18	
19	WHEREAS, The grant covers design, utilities, property acquisition, and construction
20	costs for the Waddell Road Improvement project; and
21	
22	WHEREAS, The grant application indicated that a 25% match from the Homer
23	Accelerated Road and Trail Fund would be provided to facilitate the completion of the road
24	project; and
25	
26	WHEREAS, The project requires the purchase of Tract 2-A Waddell Park Subdivision
27	1985 Replat, referred to herein as the Waddell property (see Memorandum 15-134); and
28	
29	WHEREAS, The property was been determined by appraisal to have a value of
30	\$855,000; and
31	
32	WHEREAS, The aforementioned legislative grant will cover 75% (\$641,250) and the City
33	match will cover 25% (\$213,750) of the cost of the property purchase; and
34	
35	WHEREAS, The funds generated from the sale of the remaining parcel and the cabins
36	will be distributed back into the grant project account and the HART Fund in generally the
37	same proportions.

Page 2 of 3 ORDINANCE 15-30 CITY OF HOMER

38	NOW, THEREFORE, THE C	NOW, THEREFORE, THE CITY OF HOMER ORDAINS:						
39 40	Section 1 The Homer Cit	Section 1. The Hamer City Council approves the purchase of the Waddell property						
40 41	<u>section i</u> . The nomer cit	<u>Section 1</u> . The Homer City Council approves the purchase of the Waddell property.						
41 42	Expenditure:							
43	Account Number	<u>Description</u>	<u>Amount</u>					
44	160-0766	HART Fund	\$213,750					
45	151-7002	Waddell Way Road Grant	\$641,250					
46	101 1002	Waddell Way Road Grant	4011,200					
47	Section 2. The Homer Cir	ty Council hereby amends the FY 2015	Operating Budget by					
48		Section 2. The Homer City Council hereby amends the FY 2015 Operating Budget by propriating \$357,500 from the HART Program as a 25% match to the Waddell Way Road						
49	Improvement Legislative grant:							
50								
51	Expenditure:							
52	Account Number	<u>Description</u>	<u>Amount</u>					
53	160-0766	HART Fund	\$357,500					
54	_555 5.55		400.,000					
55	Section 3. This is a budg	get amendment ordinance, is not perm	nanent in nature, and					
56	shall not be codified.	,,,,,,,,,,,,,,,,,,,,,,,,,,,,,,	, , , , , , , , , , , , , , , , , , , ,					
57								
58	ENACTED BY THE CITY C	OUNCIL OF THE CITY OF HOMER, ALAS	KA, this day o					
59	2015.	,	, ,					
60								
61		CITY OF HOMER						
62								
63 64								
65		MARY E. WYTHE, MAYO	 DR					
66	ATTEST:	,						
67								
68								
69 - 20	IO IOUNCON MMC CITYCLERY							
70 71	JO JOHNSON, MMC, CITY CLERK							
71 72								
73	YES:							
74	NO:							
75	ABSTAIN:							
76	ABSENT:							

First Reading: 77 Public Hearing: 78 Second Reading: 79 Effective Date: 80 81 82 Reviewed and approved as to form: 83 84 85 86 Thomas F. Klinkner, City Attorney Mary K. Koester, City Manager 87 88 89 90 Date: _____ Date: _____

Page 3 of 3 ORDINANCE 15-30 CITY OF HOMER



Public Works 3575 Heath Street Homer, AK 99603

publicworks@cityofhomer-ak.gov (p) 907- 235-3170 (f) 907-235-3145

Memorandum 15-134

TO: Mary K. Koester, City Manager

FROM: Carey Meyer, Public Works Director

DATE: August 4, 2015

SUBJECT: Purchase of Waddell Property - Appropriating 25% Grant Match

Waddell Way Road Improvements

The City Council accepted and appropriated a Legislative Grant (Ordinance 14-42(S)) in the amount of \$1,430,000 for the Waddell Road Improvements. The grant covers design, utilities, property acquisition, and construction costs. The City indicated in the grant application that a 25% match (from the HART Fund) would be provided in support of the project.

The Council, at the July 27 meeting, approved the alignment of this project per the recommendations of the Planning Commission (connect Waddell Way to Heath Street at the Grubstake Avenue intersection).

The Waddell property (see attached map) will need to be purchased to construct the project. An appraisal of the property established the fair market value of \$855,000 (\$418,000 land; 437,000 buildings). A purchase agreement was signed with the property owner on July 29 agreeing to a purchase price equal to the appraised value. The agreement is conditioned upon the approval of the City Council. Closing is scheduled for September 8.

The cost of purchasing the property is proposed to be split between the grant and the HART Fund with the grant covering 75% of the initial cost (\$641, 250) and the HART Fund covering 25% of the initial cost (\$213,750) of the property purchase.

The Waddell Road Improvement project will only require a portion of the land being acquired. The remainder will be sold. The cabins that exist on the property will also be sold. The funds generated from the sale of the remaining parcel and the cabins will be distributed back into the grant project account and the HART Fund in generally the same proportions.

Recommendation: The City Council pass an ordinance amending the FY 2015 operating budget by appropriating \$357,500 from the Homer Accelerated Road and Trail (HART) Fund as a 25% match to the Waddell Way Road Improvement grant, approving the purchase of the Waddell property with 75%/25% split between the grant and the HART fund, and authorizing the City Manager to execute the appropriate documents.



5. East to West Transportation Corridor

Project Description & Benefit: Currently the only way for drivers to get through town is via Pioneer Avenue or the Sterling Highway. Extending Bartlett Street, putting in a road through Town Center, and acquiring and upgrading Wadell Way will provide an alternate east - west route for traffic, easing congestion and allowing drivers to more quickly and efficiently get to their desired destination. This project fulfills a major objective of the City's 2005 Transportation Plan.

Building a road through Town Center, 30 acres of undeveloped land in the heart of Homer, is the first step in opening up this prime commercial real estate. The Homer Comprehensive Plan, Town Center Development Plan and Comprehensive Economic Development Strategy all call for careful development of Town Center. The roads will be built to urban road standards and include such amenities as sidewalks, storm drains, and street lighting. Development on newly opened lots will help grow Homer's downtown business sector.

Plans & Progress: The City recently purchased a lot for the Bartlett Street extension. The City dedicates a percentage of sales tax to the HART fund for road improvement projects and has pledged over 2.1 million dollars from the fund as a match for this project.

Total Project Cost: \$8,459,000

2014 (Land Acquisition): \$1,400,000

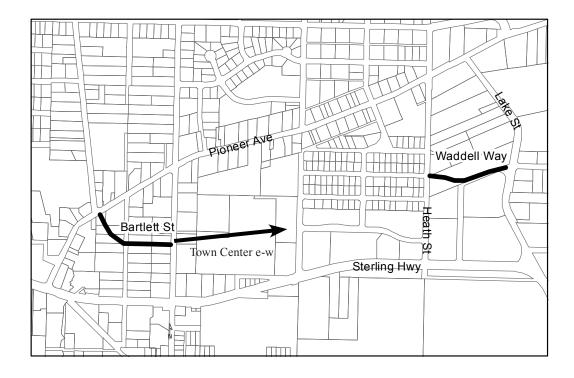
2015 (Design): \$543,000

2016 (Construction): \$5,430,000

2017 (Inspection & Contingency): \$1,086,000

State Request FY2015: \$6,344,250

(City of Homer 25% Match: \$2,114,750)





Waddell Property Purchase Map

	ITY OF HOMER	
H	OMER, ALASKA	
		City Clerk Cannabis Advisory Commissior
RFS	OLUTION 15-0	-
A RESOLUTION OF THE	CITY COUNC	IL OF HOMER, ALASKA,
		CANNABIS ADVISORY
COMMISSION.		
WHEREAS, The Cannabis Advisor	ry Commission	(CAC) was formed by the Homer City
ouncil on April 13, 2015 via Ordinance 1	L5-07(A)(S)(A);	and
		ts own basic rules relating to itself as a
ommission and prescribe how the com	mission function	ons; and
•		s that the commission considers so
	without previo	ous notice to the members and the vote
a majority; and		
MILEDEAC The hydrogeness revi	المسمط مصططناه	succeed by the CAC at their May 20 and
une 25, 2015 meetings and received u		cussed by the CAC at their May 28 and
3, 2015 meetings and received di	iiaiiiiious supp	Joil from the commission at their July
5, 2013 meeting.		
NOW, THEREFORE, BE IT RESOL	VED that the (City Council of Homer, Alaska, hereby
dopts the Cannabis Advisory Commissi		
,	,	
PASSED AND ADOPTED by the Ho	mer City Coun	cil on this 10 th day of August, 2015.
	CITY	OF HOMER
	MAR	RY E. WYTHE, MAYOR
TTECT		
TTEST:		
O JOHNSON, MMC, CITY CLERK		
O JOHNSON, MIMC, CHIT CLLRR		
Fiscal Note: N/A		



Office of the City Clerk

491 East Pioneer Avenue Homer, Alaska 99603

clerk@cityofhomer-ak.gov (p) 907-235-3130 (f) 907-235-3143

Memorandum 15-129

TO: MAYOR WYTHE AND CITY COUNCIL

FROM: CANNABIS ADVISORY COMMISSION

THRU: RENEE KRAUSE, CMC, DEPUTY CITY CLERK

DATE: JULY 29, 2015

SUBJECT: CANNABIS ADVISORY COMMISSION BYLAWS

Examples of bylaws from the Advisory Planning Commission, Parks and Recreation Advisory Commission and the Library Advisory Board were introduced at the May 28, 2015 regular meeting. The Commission selected to use the Parks and Recreation Advisory Commission bylaws as a template believing that it was close in nature to the Cannabis Advisory Commission purpose. The first draft of the Commission bylaws was reviewed and amended at the regular meeting of June 25, 2015 and following a brief discussion regarding formatting and typographical errors the Cannabis Advisory Commission members approved the draft bylaws at the regular meeting on July 23, 2015.

Attached is the final commission approved draft of the proposed bylaws and the excerpts from the minutes regarding bylaws.

Recommendation

Approve the Cannabis Advisory Commission Bylaws

CAC Memorandum to Council Cannabis Advisory Commission Bylaws July 29, 2015

Excerpt from May 28, 2015 Regular Meeting Minutes:

- E. Drafting the Cannabis Advisory Commission Bylaws
 - 1. Parks and Recreation Advisory Commission Bylaws
 - 2. Homer Advisory Planning Commission Bylaws
 - 3. Economic Development Advisory Commission Bylaws

Chair Young read the title into the record and noted that there were no recommendations from staff.

Commissioner Burgess requested clarification from the Clerk regarding procedures and process.

BURGESS/MONROE - MOVED TO USE THE PARKS AND RECREATION ADVISORY COMMISSION BYLAWS AS A TEMPLATE WITH ANY MODIFICATIONS AND BRING TO THE NEXT REGULAR MEETING FOR REVIEW FURTHER AMENDMENTS AND ADOPTION.

There was no discussion.

VOTE. YES. NON-OBJECTION. UNANIMOUS CONSENT.

Motion carried.

Excerpt from the June 25, 2015 Regular Meeting Minutes:

PENDING BUSINESS

A. Review of the Draft Bylaws

Chair Young requested a motion to bring to the floor.

BURGESS/LEWIS - SO MOVED.

There was no discussion.

VOTE. YES. NON-OBJECTION. UNANIMOUS CONSENT.

Motion carried.

Chair Young asked for any comments or discussion regarding the draft bylaws.

Commissioner Lewis wanted to keep the meeting time to 5:00 p.m. in order to reduce overtime costs and impacts to the budget. Commissioner Burgess noted that the time of the meeting was addressed on line 38.

LEWIS/ROBL - MOVED TO AMEND LINE 38 TO SHOW AS "THE FOURTH THURSDAY AT 5:00 P.M."

Discussion ensued on the commission previously voted to change the meeting time to 5:30 and did not impact the budget to any severe degree and that it actually would accommodate the commissioners work schedules and allow them to grab a bite to eat even. It was noted that Chief Robl and the City Planner were salaried.

VOTE. YES. ROBL, HARRIS, LEWIS NO. STEAD, YOUNG, JONES, BURGESS

Motion failed.

Commissioner Stead questioned where absences were addressed within the bylaws. He expressed concerns regarding the ability of a commissioner to miss any number of meetings with no action.

STEAD/- MOVED TO ADD UNDER SECTION C. REGULAR MEETINGS COMMISSIONERS ALLOWED UP TO 6 EXCUSED ABSENCES IN A YEAR AND UP TO 3 UNEXCUSED ABSENCES IN A YEAR TO RETAIN THEIR SEAT ON THE COMMISSION.

Ms. Krause pointed out line 49, which addressed notice of absences and line 149 which addressed the number of absences allowed before losing their seat on the commission unless excused. Commissioner Stead was satisfied with those quidelines and removed his motion.

BURGESS/LEWIS - MOVED TO ADOPT THE BYLAWS IN THEIR CURRENT FORM.

There was no discussion.

VOTE. YES. NON-OBJECTION. UNANIMOUS CONSENT.

Motion carried.

Excerpt from the July 23, 2015 Regular Meeting Minutes:

PENDING BUSINESS

A. Review and Approval of the Draft Bylaws for the Commission

Chair Young requested a motion to bring to the floor.

BURGESS/LEWIS -MOVED TO APPROVE THE DRAFT BYLAWS FOR THE CANNABIS ADVISORY COMMISSION.

There was a brief discussion on correcting typographical errors and formatting.

VOTE. YES. NON-OBJECTION. UNANIMOUS CONSENT.

Motion carried.

CANNABIS ADVISORY COMMISSION BYLAWS

- 1 The Cannabis Advisory Commission is established with those powers and duties as set forth in
- 2 Chapter 2, Section 78, of the Homer Municipal Code.
- 3 The Commission is established to act in an advisory capacity to the City Manager and the City Council
- 4 and shall serve as the local regulatory authority for purposes of AS 17.38 within the City.
- 5 The Commission's jurisdiction is limited to the area within the city boundaries except for those extra
- 6 territorial interests, such as trails and city properties, subject to city jurisdiction.

7

- 8 The Cannabis Advisory Commission membership will consist of nine members; five members of the
- 9 public, two members may be residents from outside the city limits, and preference shall be given to
- 10 city resident applicants; Two Council members, one member of the Homer Advisory Planning
- 11 Commission, who shall be nominated by the Mayor and confirmed by the Council, and the Chief of
- 12 Police.
- 13 Members will be appointed by the Mayor for three-year terms (except to complete terms) subject to
- 14 confirmation by the City Council.
- 15 There will be regular monthly meetings of the Commission and permanent records or minutes shall be
- 16 kept of the proceedings. The minutes will record the vote of each member upon every question. Every
- decision shall be filed in the office of the City Clerk and shall be public record open to inspection.

18 19

HISTORY

- 20 The By-laws were approved by the Cannabis Advisory Commission on July 23, 2015 and by the Homer
- 21 City Council on August 10, 2015, and shall be in effect and govern the procedures of the Commission.
- The duties and responsibilities of the Commission are:
- 23 A. Act in an advisory capacity to the City Manager and the City Council on regulatory issues in the
- 24 city. Consideration may include existing facilities, possible future developments and
- 25 recommendations on land use.
- 26 B. Consider any specific proposal, problem or project as directed by the City Council in regards to
- 27 cannabis.

28 29

BY-LAWS

- 30 A. To abide by existing Alaska State Law, Borough Code of Ordinance, where applicable, and
- 31 Homer Municipal Code.
- 32 B. To abide by Robert's Rules of Order, current edition, in so far as this treatise is consistent with
- 33 Homer Municipal Code.

34 35

REGULAR MEETINGS

- 1. The commission will meet on the fourth Thursday of the month at 5:30 p.m. with the
- 37 exception of November the commission will meet on the last Monday and December the commission
- will meet on the third Thursday of the month due to the holidays.

- 39 2. Items will be added to the agenda upon request of staff, the Commission or a
- 40 Commissioner. Agenda deadline is the Wednesday of the week preceding the meeting date at 12:00
- 41 p.m.
- 42 3. Removing items from the published agenda will be by consensus of the Commission. No items 43 may be added.
- 4. Commissioners will give the Clerk's Office or Chair a minimum of a two week notice or as soon as possible regarding their potential absence from a meeting.

46 47

COMMITTEES

- 48 1. The commission shall submit a request for approval to City Council to form special
- 49 committees. Committee membership shall include at least two Commissioners. The commission will
- 50 submit in memorandum form to Council the reason for establishing a committee, the task(s) assigned
- to the committee and the expected term for the committee plus a list of persons to be appointed to
- 52 the committee such as Council members, department personnel, or number of public in specific
- 53 sectors or with special experience preferred.
- 54 2. One committee member shall be appointed as Chair and work with the City Clerk's Office to
- 55 create the agenda and schedule of meetings so they may be advertised in accordance with Alaska
- 56 State Law and Homer City Code.
- 57 3. One committee member shall be appointed and responsible for furnishing summary notes of
- 58 all Committee meetings to the City Clerk.
- 59 4. Committees shall meet in accordance with Commission bylaws and Robert's Rules.
- 60 5. Committees will make a progress report at all commission meetings.
- 6. No committee shall have other than advisory powers.
- 62 7. Per Robert's Rules and the resolution creating the committee as established by City Council
- upon giving final report the committee is disbanded.
- 64 8. All meetings are to be conducted in City Hall where they may be recorded.

65 66

COMMISSION MEETING PUBLIC COMMENT/TESTIMONY AND AUDIENCE COMMENT TIME LIMITS

- 1. The Chair shall note for the audience's benefit that there is a three minute time limit each time there is a place in the agenda for public comment/testimony or audience comments.
- 69 2. Any individual wishing to address the Commission shall adhere to a three minute time limit. It
- 70 is the responsibility of the Chair to announce under Public Comments, public testimony on public
- 71 hearing items and Audience Comments that there is a 3 minute time limit.
- 72 3. Time limits may be adjusted by the 2 minutes up or down with the concurrence of the body in
- 73 special circumstances only such as agenda content and public attendance.

74 75

SPECIAL MEETINGS

1. Called by Chair or majority of the Commission only when required to complete time sensitive business of the commission, at the request of City Administration or City Council.

DUTIES AND POWERS OF THE OFFICERS

- 80 1. A Chair and Vice-Chair shall be selected annually (May meeting) by the appointive members.
- 81 2. The Chair shall preside at all meetings of the Commission, call special meetings in accordance
- with the by-laws, sign documents of the Commission, sees that all actions and notices are properly
- taken, and summarize the findings of the Commission for the official record.
- 3. The Vice-Chair shall perform all duties and be subject to all responsibilities of the Chair in his/her absence, disability or disqualification of office.
- 4. The Vice-Chair will succeed the Chair if he/she vacates the office before the term is completed, to complete the unexpired term. A new Vice-Chair shall be elected at the next regular meeting.

88 89

79

MOTIONS TO RECONSIDER

- 90 1. Notice of reconsideration shall be given to the Chair, Vice-Chair, if the Chair is unavailable, or 91 the Clerk's Office within forty-eight hours from the time the original action was taken.
- A member of Commission who voted on the prevailing side on any issue may move to
 reconsider the Commission's action at the same meeting or at the next regular meeting of the body
 provided the above 48-hour notice has been given.
 - 3. Consideration is only for the original motion to which it applies.

95 96 97

CONFLICT OF INTEREST

- 98 1. A member or the Commission shall disqualify himself/herself from participating in any official action in which he/she has a substantial financial interest.
 - 2. Should the Commission member not move to disqualify himself/herself after it has been established that he/she has a substantial financial interest, the Commission may move to disqualify that member by a majority vote of the body.

103104

102

100101

QUORUM; VOTING

- 105 1. Five Commission members shall constitute a quorum.
- 106 2. Five affirmative votes are required for the passage of a resolution or majority.
- 107 3. Voting will be by verbal vote, the order to be rotated. The final vote on each resolution or motion is a recorded roll call vote.
- 109 4. The City Manager and Mayor shall serve as consulting members of the Commission but shall have no vote.

111112

CONSENSUS

1. The Commission may, from time to time, express its opinion or preference concerning a subject brought before it for consideration. Said statement, representing the will of the body and meeting of the minds of the members, may be given by the presiding officer as the consensus of the body as to that subject without taking a motion and roll call vote.

117

119 **ABSTENTIONS**

- 120 1. All Commission members present shall vote unless the Commission, for special reasons,
- 121 permits a member to abstain.
- 122 2. A motion to excuse a member from voting shall be made prior to the call for the question to be
- 123 voted upon.
- 124 3. A member of the Commission requesting to be excused from voting may make a brief, oral
- statement of the reasons for the request and the question of granting permission to abstain shall be
- taken without further debate.
- 4. A member may not be permitted to abstain except upon the unanimous consensus of
- 128 members present.
- 129 5. A member may not explain a vote, may not discuss the question while the roll call vote is
- being taken and may not change his/her vote thereafter.

131132

VACANCIES

- 133 1. A Commission appointment is vacated under the following conditions and upon the
- declaration of vacancy by the Commission.
- 135 2. The Commission shall declare a vacancy when the person appointed:
- 136 A. Fails to qualify to take office within 30 days after his/her appointment;
- B. Resigns and the resignation is accepted;
- 138 C. Is physically or mentally unable to perform the duties of his/her office;
- D. Misses three consecutive regular meetings unless excused; or
- 140 E. Is convicted of a felony or of an offense involving a violation of his/her oath of office.

141 142

GENERAL ORDER OF BUSINESS

- 144 NAME OF BODY DATE OF MEETING
- 145 PHYSICAL LOCATION OF MEETING DAY OF WEEK AND TIME OF MEETING HOMER, ALASKA
- 146 MEETING ROOM
- 147 NOTICE OF MEETING
- 148 REGULAR MEETING AGENDA
- 149 1. CALL TO ORDER
- 150 2. APPROVAL OF AGENDA
- 151 3. PUBLIC COMMENTS REGARDING ITEMS ON THE AGENDA. (3 MINUTE TIME LIMIT)
- 152 4. RECONSIDERATION
- 153 5. APPROVAL OF MINUTES or CONSENT AGENDA.
- 154 6. VISITORS (Chair set time limit not to exceed 20 minutes) (Public may not comment on the
- visitor or the visitor's topic until audience comments.) No action may be taken at this time.
- 156 7. STAFF & COUNCIL REPORT/COMMITTEE REPORTS/BOROUGH REPORTS (Chair set time limit
- not to exceed 5 minutes.)
- 158 8. PUBLIC HEARING (3 MINUTE TIME LIMITS)

- 159 9. PENDING BUSINESS
- 160 10. NEW BUSINESS
- 161 11. INFORMATIONAL MATERIALS (NO ACTION MAY BE TAKEN ON THESE MATTERS, THEY MAY BE
- 162 DISCUSSED ONLY).
- 163 12. COMMENTS OF THE AUDIENCE (3 MINUTE TIME LIMIT)
- 164 13. COMMENTS OF THE CITY STAFF (not required) (Staff report may be at this time in the agenda.)
- 165 14. COMMENTS OF THE COUNCILMEMBER (If one is assigned)
- 166 15. COMMENTS OF THECHAIR
- 167 16. COMMENTS OF THE COMMISSION
- 168 17. ADJOURNMENT/NEXT REGULAR MEETING IS SCHEDULED FOR note any worksessions,
- special meetings, committee meetings etc. All meetings scheduled to be held in the Homer City Hall
- 170 Cowles Council Chambers located at 491 E. Pioneer Avenue, Homer, Alaska.

171172

PROCEDURE FOR CONSIDERATION OF AGENDAITEMS

- 173 The following procedure will normally be observed pursuant to Robert's Rules:
- 174 1. A motion is made to discuss the item OR to approve the staff recommendation. The item may
- then be discussed, amended or voted on.
- 176 2. If there are questions of staff or an appropriate audience member, a Commissioner may
- 177 request permission from the Chair to ask the question. The Chair, upon consensus approval, may
- 178 grant the request.

179180

BYLAWS AMENDED

- 181 The bylaws may be amended at any meeting of the Commission by a majority plus one vote of the
- members, provided that notice of said proposed amendment is given to each member in writing. The
- proposed amendment shall be introduced at one meeting and action shall be taken at the next
- 184 commission meeting.

185 186

TELECONFERENCE MEETINGS

- 187 1. The preferred procedure for Commission meeting is that all members be physically present at
- the designated time and location within the City for the meeting. However, physical presence may be
- waived by the Chair or Commission and a member may participate in a meeting by Teleconference
- 190 when it is not essential to the effective participation or the conduct of business at the meeting.
- 191 A Commission member participating by teleconference shall be deemed to be present at the meeting
- for all purposes. In the event the Chair participates telephonically, the Vice-Chair shall run the
- 193 meeting.

- 195 2. Teleconference procedures.
- 196 A. A Commission member who cannot be physically present for a regularly scheduled
- 197 meeting shall notify the City Clerk Office at least five days prior to the scheduled time for the meeting
- of his/her intent to appear by telephonic means of communication.

- B. The Clerk shall notify the Commission members three days prior to the scheduled time for the Commission meeting of Commission members intending to appear by teleconference.
- C. The means used to facilitate a teleconference meeting of the Commission must enable each Commission member appearing telephonically to clearly hear all other Commission members and members of the public attending the meeting as well as be clearly heard by all other Commission members and members of the public.
- D. The Clerk shall note in the attendance record all Commission members appearing telephonically.

207208 LEGISLATIVE HISTORY

Cannabis Advisory Commission established by Ordinance 15-07(A)(S)(A)

1 CITY OF HOMER 2 **HOMER, ALASKA** 3 Mayor 4 **RESOLUTION 15-069** 5 6 A RESOLUTION OF THE CITY COUNCIL OF HOMER, ALASKA 7 SUPPORTING THE ALASKA MARINE HIGHWAY SYSTEM. 8 9 WHEREAS, The Alaska Marine Highway System (AMHS) is an essential service linking 10 Alaskan communities and facilitating commerce, economic development, and access to basic 11 goods and services; and 12 13 WHEREAS, The AMHS provides alternate access to the lower 48, vital transport 14 throughout Southeast Alaska and serves as a prominent link between Alaska's Railbelt, 15 Kodiak, the Alaska Peninsula and the Aleutian Islands; and 16 17 WHEREAS, The AMHS is responsible for \$173 million in direct spending and hundreds 18 of millions more in indirect spending in Alaskan communities; and 19 20 WHEREAS, For over fifty years the M/V Tustumena has connected Homer with Kodiak 21 and other communities, fostering fishing, tourism, and other opportunities for economic 22 development in the region; and 23 24 WHEREAS, Due to the age of the M/V Tustumena and the severity of the maritime 25 conditions that it often travels in, the Alaska Department of Transportation has identified the 26 need and has begun planning processes to replace the M/V Tustumena in the next ten years; 27 and 28 29 WHEREAS, The Department of Transportation has stated that at least one mainline 30 ferry in addition to the M/V Tustumena must be replaced in the next decade; and 31 32 WHEREAS, None of the estimated \$240 million needed to replace the M/V Tustumena 33 has been identified or budgeted for the next three years in the draft FY 2016-19 Statewide 34 Transportation Improvement Program (STIP); and 35 36 WHEREAS, The \$16.5 million budgeted for "Design/Construct/Lease/Purchase 37 Ferryboats & Terminals" over the next three years in the draft FY 2016-19 STIP is not enough 38 money to fund the replacement of two vessels; and 39 40 WHEREAS, Critical Alaska Marine Highway routes have been recognized as part of the 41 National Highway System; and

Page 2 of 2 RESOLUTION 15-069 CITY OF HOMER

79

42 WHEREAS, It is a wise use of resources to leverage the federal funds that are available to the State of Alaska for capital construction projects to develop new, more efficient vessels 43 44 that will cost the State less to operate and repair while ensuring that vital linkages for 45 commerce and economic development are maintained far into the future; and 46 47 WHEREAS, Alaska DOT officials testified to the State House Finance Committee on 48 April 17, 2015 that Alaska has more federal transportation funds flowing to the State than 49 projects to spend them on. 50 51 NOW, THEREFORE, BE IT RESOLVED that the City of Homer urges the Alaska 52 Department of Transportation to include funding to continue the planning process and move 53 toward construction of a replacement for the M/V Tustumena in the FY 2016-2019 STIP. 54 55 BE IT FURTHER RESOLVED that the City/Borough of Homer recognizes the unexpected fiscal challenges facing the State and will work with the Department of Transportation to 56 57 identify ways to reduce AMHS costs and increase revenue while continuing to provide a basic 58 level of essential service to keep a key economic engine of our region running. 59 60 BE IT FURTHER RESOLVED that the City/Borough of Homer urges the Alaska State Legislature and Governor Walker to continue to recognize the importance of the Marine 61 62 Highway System during FY 2016 operating budget discussions. 63 64 PASSED AND ADOPTED by the Homer City Council this 10th day of August, 2015. 65 66 CITY OF HOMER 67 68 69 70 MARY E. WYTHE, MAYOR 71 72 ATTEST: 73 74 75 76 JO JOHNSON, MMC, CITY CLERK 77 78 Fiscal Note: N/A

CITY OF HOMER 1 2 **HOMER, ALASKA** 3 Lewis/ Port and Harbor Director 4 5 **RESOLUTION 15-073** 6 7 A RESOLUTION OF THE HOMER CITY COUNCIL AWARDING A CONTRACT IN AN AMOUNT NOT TO EXCEED \$20,000 TO NORTHERN ECONOMICS TO 8 PREPARE A GRADUATED RATE STRUCTURE, AND ALSO LINEAR RATE 9 STRUCTURE FOR COMPARISON, AMENDING THE PORT OF HOMER 10 TERMINAL TARIFF MOORAGE RATES TO INCORPORATE A 32% RATE 11 INCREASE OVER TEN YEARS TO FUND THE PORT AND HARBOR 12 RESERVES AS RECOMMENDED IN THE NORTHERN ECONOMICS 13 NOVEMBER 2013 RATE STUDY; AND AUTHORIZING THE CITY MANAGER 14 TO EXECUTE THE APPROPRIATE DOCUMENTS. 15 16 WHEREAS, The Port and Harbor Advisory Commission held a worksession on April 8, 17 2014 to review and discuss the Port and Harbor Rate Study prepared by Northern Economics; 18 19 and 20 WHEREAS, The Commission has addressed the Port and Harbor Rate Study at each of 21 their regular meetings since then, considering a square foot methodology of assessing rates 22 23 and also a straight linear method; and 24 WHEREAS, The Commission received input from large vessel owners that the square 25 foot methodology put an unfair burden on their class of vessel; and 26 27 WHEREAS, The Commission brought forward a linear rate increase and received input 28 from small vessel owners that supported considering a graduated methodology that would 29 spread the cost more fairly among vessel classes; and 30 31 32 WHEREAS, Harbor staff suggested and the Commission agreed they have done as much as they can developing a rate structure that is perceived as fair and equitable and that 33 34 Northern Economics has the experience to develop a graduated rate structure for the 35 Commission to consider. 36 37 NOW, THEREFORE, BE IT RESOLVED that the Homer City Council hereby awards a 38 contract in an amount not to exceed \$20,000 to Northern Economics to prepare a graduated rate structure, and also linear rate structure for comparison, amending the Port of Homer 39 Terminal Tariff Moorage Rates to incorporate a 32% rate increase over ten years to fund the 40 Port and Harbor Reserves as recommended in the Northern Economics November 2013 Rate 41

Study and authorizing the City Manager to execute the appropriate documents.

Page 2 of 2 RESOLUTION 15-073 CITY OF HOMER

43	PASSED AND ADOPTED by the Homer City Council on this 10 th day of August, 2015.
44	
45	CITY OF HOMER
46	
47	
48	
49	MARY E. WYTHE, MAYOR
50	ATTEST:
51	
52	
53	·
54	JO JOHNSON, MMC, CITY CLERK
55	
56	Fiscal Note: \$20,000 funded under account 400.600
57	

Port and Harbor



4350 Homer Spit Road Homer, AK 99603

port@cityofhomer-ak.gov (p) 907-235-3160 (f) 907-235-3152

Memorandum 15-137

TO: MAYOR BETH WYTHE & HOMER CITY COUNCIL

FROM: BRYAN HAWKINS, PORT DIRECTOR/HARBORMASTER

DATE: AUGUST 5, 2015

SUBJECT: HOMER HARBOR RATE INCREASE & CONTRACT FOR NORTHERN ECONOMICS

As you know, the Port and Harbor Advisory Commission has been hard at work the past year on the subject of harbor moorage rates and fee structure, with a goal of sustainable and equitable rates for Homer Harbor's operations and maintenance.

Resolution 15-072 responds to Northern Economics' 2013 harbor rate study recommending the moorage fees in the harbor be increased by 32% in one year. The commission decided that this increase needed to be implemented over a longer period; it is recommended the increase be implemented over ten years at a rate of 3.2% per year, plus the annual CPI increase for inflation-proofing.

Further, the commission's secondary goal regarding rates has to do with equitability and the application of the fee structure to harbor users. Our current fee structure is a per linear foot model. The commission first studied and discussed a square foot model, but after much input from large vessel owners that a square foot model was unfair, they ultimately decided against it. The commission then began looking into a graduated linear method for applying the rates to harbor users. After much discussion over the past several meetings, the commission agreed by vote to contract with Northern Economics to assist the Port and Harbor Advisory Commission and staff in developing a graduated moorage rate structure, accompanied by a linear method version for comparison.

Resolution 15-072 recommends changes to the terminal tariff in support of the work being accomplished by the Port and Harbor Advisory Commission. Original implementation dates suggested by the commission had rate increases and a new rate structure taking place within this year. Harbor staff recommended adjusted implementation dates so changes could be transitioned into our normal budget cycle. Staff also discovered that the current Marina billing software would not support a different billing method (graduated linear). As this software is out of date and falling further and further behind in supplying our needs, Harbor Staff has been working on a replacement software program and hope to have new billing software in place sometime in 2016; because of this software issue staff recommends a new rate model being implemented after January 1, 2017.

Recommendation

Approve Resolution 15-073 which approves a short-term contract with Northern Economics, not to exceed \$20,000, for the purpose of developing a graduated rate model for moorage rates, as well as a comparison in the linear rate method; approve the recommendation by the Port and Harbor Advisory Commission to increase moorage rates in the harbor by 3.2% per year plus the annual CPI adjustment for the next ten years; and approve Resolution 15-072 which amends the Homer Terminal Tariff to reflect the moorage rate increases per the outlined implementation schedule.

VISITORS

Kachemak Bay Water Trail Project Receives 2015 Project Excellence Award

In exciting news, the NPS Alaska Rivers, Trails and Conservation Assistance (RTCA) program is happy to announce that a recent RTCA project, the Kachemak Bay Water Trail, has been selected to receive a 2015 Project Excellence Award from the Society of Outdoor Recreation Professionals.

The Kachemak Bay Water Trail is a 125-mile water trail that inspires exploration and wise stewardship of the natural treasure that is Kachemak Bay. It extends from Homer, north to the head of the Bay and back along the south side to Seldovia. For more information about the Kachemak Bay Water Trail, and to plan your own visit, see the trail website at http://www.kachemakbaywatertrail.org/

Creating the water trail was a true collaborative process. It began in 2011, when Dave Brann, a Homer trails advocate, came up with the idea of a water trail connecting communities around Kachemak Bay. Dave rallied others and soon established a committee of ten enthusiastic community volunteers to lead the planning process. Recognizing that it would be a major undertaking and additional expertise was needed, the committee requested and received assistance from RTCA staff, who provided overall guidance and hands-on help throughout the three year planning process.

Multiple other entities also were instrumental in making the Kachemak Bay Water Trail a reality, including (to name a few): the Cities of Homer and Seldovia and associated parks and recreation committees, Homer and Seldovia Chambers of Commerce, Alaska State Parks, Alaska Chapter of the American Society of Landscape Architects, Kachemak Bay Wooden Boat Society, Kenai Peninsula Borough, NOAA – National Ocean Service/Kasitsna Bay Laboratory, Alaska Trails, Kachemak Bay National Estuarine Research Reserve, and Friends of Kachemak Bay State Park.

On June 6, 2014, two ribbon cutting ceremonies, one in Homer and one in Seldovia, inaugurated the Kachemak Bay Water Trail. At each site, a brass plaque was unveiled commemorating the trail as a Department of the Interior's America's Great Outdoors project. Of the value of collaboration and partnerships, Dave Brann said: "Ideas are just ideas until people, organizations and agencies come together in partnership to make something great happen. The power of a partnership is demonstrated in the realization of the Kachemak Bay Water Trail."

The Society of Outdoor Recreation Professionals is the nation's leading association of outdoor recreation and related professionals. Michael Bradley, SORP Awards Committee Chair, wrote, "Each year, the SORP Board of Directors presents this prestigious award to select individuals and/or planning teams contributing to exemplary outdoor recreation projects. SORP believes the efforts by the Kachemak Bay Water Trail Association for the Kachemak Bay Water Trail is worthy of recognition." The award will be formally presented at the National Outdoor Recreation Conference on April 14, 2015.



Pat Pourchot, Special Assistant to the Secretary of the Interior for Alaska Affairs (left) and Dave Brann (right) celebrate the Kachemak Bay Water Trail ribbon cutting with RTCA's Heather Rice (left) and Lisa Holzapfel (right). Photo:NPS

ANNOUNCEMENTS PRESENTATIONS BOROUGH REPORT COMMISSION REPORTS

Session 15-11, a Regular Meeting of the Homer Advisory Planning Commission was called to order by Chair Stead at 6:30 p.m. on July 15, 2015 at the City Hall Cowles Council Chambers located at 491 E. Pioneer Avenue, Homer, Alaska.

PRESENT: COMMISSIONERS BRADLEY, ERICKSON, HIGHLAND, STEAD, STROOZAS, VENUTI

ABSENT: BOS

STAFF: CITY PLANNER ABBOUD

DEPUTY CITY CLERK JACOBSEN PUBLIC WORKS DIRECTOR MEYER

Approval of Agenda

Chair Stead called for a motion to approve the agenda.

HIGHLAND/BRADLEY SO MOVED

ERICKSON/HIGHLAND MOVED TO HEAR NEW BUSINESS AT THE BEGINNING OF THE AGENDA.

There was discussion it would come after public comments.

VOTE: (Amendment) NON OBJECTION: UNANIMOUS CONSENT.

Motion carried.

There was no further discussion on the agenda as amended.

VOTE: NON OBJECTION: UNANIMOUS CONSENT

Motion carried.

Public Comment

The public may speak to the Planning Commission regarding matters on the agenda that are not scheduled for public hearing or plat consideration. (3 minute time limit).

There was no discussion.

New Business

A. 5460 Clearwater Mitigation Plan - BCWPD

City Planner Abboud reviewed the staff report.

Chair Stead invited the applicant to talk to the Commission about his mitigation plan.

Mark Hemstreet questioned the reseeding requirement. He explained they won't be breaking ground until August and they are supposed to reseed disturbed soil by August 31st, which they could do, but anticipate doing more dirt work in the spring. He addressed the two retention ponds that will collect water from the gutter and footer drains and also serve to intercept drainage from the driveway and downward slope of the lot.

Chair Stead asked if there is any plan to interconnect the two water retention areas. Mr. Hemstreet said there isn't a plan for that. Chair Stead explained that only one area is being used by the drains from the house so the second area down slope is only going to drain what's on the driveway. Interconnecting them would better utilize both of them.

Commissioner Highland brought up the reseeding question. City Planner Abboud commented staff would need to make sure he contains his site and use the most common sense for the situation. Planning staff will do site visits in the fall and when it's complete.

ERICKSON/VENUTI MOVED TO ACCEPT THE STAFF REPORT ALLOWING THE MITIGATION PLAN FOR THE HEMSTREET PROPERTY.

There was brief discussion about adding a requirement that the retention ponds be interconnected. City Planner Abboud commented that each pond would hold the required amount of water, but it would work better and have more safety net by connecting them.

VENUTI/HIGHLAND MOVED TO AMEND TO REQUIRE THAT BOTH RETENTION PONDS BE INTERCONNECTED.

There was no discussion.

VOTE: (amendment) NON OBJECTION: UNANIMOUS CONSENT

Motion carried.

There was no further discussion on the motion as amended.

VOTE: NON OBJECTED: UNANIMOUS CONSENT

Motion carried.

Reconsideration

Adoption of Consent Agenda

All items on the consent agenda are considered routine and non-controversial by the Planning Commission and are approved in one motion. There will be no separate discussion of these items unless requested by a Planning Commissioner or someone from the public, in which case the item will be moved to the regular agenda and considered in normal sequence.

A. Approval of Minutes of June 17, 2015

Chair Stead called for a motion to approve the consent agenda.

HIGHLAND/VENUTI SO MOVED.

There was no discussion.

VOTE: NON OBJECTION: UNANIMOUS CONSENT

Motion carried.

Presentations

Reports

A. Staff Report PL 15-49, City Planner's Report

City Planner Abboud reviewed the staff report.

There was brief comment about the Sterling Highway and Main Street intersection improvements and the need for crosswalks along the bypass, particularly near the Chamber of Commerce and Islands and Ocean Visitor Center. It was also pointed out that the vegetation at the corner of Pioneer and the Sterling Highway creates a dangerous situation for vehicles trying to turn either direction.

Public Hearings

Testimony limited to 3 minutes per speaker. The Commission conducts Public Hearings by hearing a staff report, presentation by the applicant, hearing public testimony and then acting on the Public Hearing items. The Commission may question the public. Once the public hearing is closed the Commission cannot hear additional comments on the topic. The applicant is not held to the 3 minute time limit.

A. Staff Report PL 15-50 CUP 15-02 Equipment Storage at 3575 Heath Street

City Planner Abboud reviewed the staff report.

Public Works Director Meyer was present for questions.

Chair Stead opened the public hearing. There were no comments and the hearing was closed.

Commissioner Erickson questioned the importance of this project in light of the city budget. She struggles with why they are doing this now. City Planner Abboud commented that he understands her concern, but it isn't part of the CUP application process.

HIGHLAND/BRADLEY MOVED TO ADOPT STAFF REPORT PL 15-50 CUP 15-02 FOR AN EQUIPMENT STORAGE SHED AT 3575 HEATH STREET WITH STAFF RECOMMENDATIONS AND FINDINGS.

There was no discussion.

VOTE: YES: STEAD, HIGHLAND, VENUTI, STROOZAS, BRADLEY

NO: ERICKSON

Motion carried.

B. Staff Report PL 15-51 CUP 15-03 Spit Restroom 4166 Homer Spit Road

City Planner Abboud reviewed the staff report.

Public Works Director Meyer talked about the setback issue prompting the need for the CUP application. He explained this project is being funded with cruise ship head tax monies and reviewed the list of projects that have been completed with those funds. He explained the layout of the narrow lot and an overview of orientation and materials for the restroom.

Chair Stead commented about orientation related to the trail and the overhang. Public Works Director Meyer explained there is a concrete path around the outside of the restroom so it can be easily accessed without having to walk into the gravel lot.

Commissioner Erickson questioned if it would be possible to install an electrical outlet on the restroom to accommodate cruise ship passengers in electric wheelchairs who need to plug in to charge the batteries. Public Works Director Meyer commented they could take that into consideration.

In response to other questions, Mr. Meyer explained that the funds are from the \$6 million the city received previously, not from this year's head tax funds. He also explained that in the winter time there will likely be one door left open for use and the rest will remain locked until spring/summer.

Chair Stead opened the public hearing. There were no comments and the hearing was closed.

ERICKSON/STROOZAS MOVED TO ADOPT STAFF REPORT PL 15-51 CUP 15-03 FOR RESTROOM AT 4166 HOMER SPIT ROAD WITH STAFF RECOMMENDATIONS AND FINDINGS AND TO ADDING THERE IS AN ELECTRICAL OUTLET FOR THE HANDICAP TO RECHARGE THEIR WHEELCHAIR.

There was no discussion.

VOTE: NON OBJECTION: UNANIMOUS CONSENT

Motion carried.

Plat Consideration

A. Staff Report PL 15-52 High Tide Replat Preliminary Plat

City Planner Abboud reviewed the staff report.

There was no applicant present and no public comment.

ERICKSON/BRADLEY MOVED TO ADOPT STAFF REPORT PL 15-50 AND APPROVE HIGH TIDE REPLAT PRELIMINARY PLAT WITH STAFF COMMENTS AND RECOMMENDATIONS.

There was no discussion.

VOTE: NON OBJECTION: UNANIMOUS CONSENT

Motion carried.

Pending Business

A. Staff Report PL 15-48 General Commercial 1 Land Availability

City Planner Abboud reviewed the staff report.

Discussion ensued:

- There is GC1 land but it is expensive and hard to create something that will make money year round
- There isn't any place to expand it to but could designate another area as GC1
- There are places to build businesses in Homer
- If another area is designated, what would be displaced
- When it has been proposed in other areas, property owners have objected to it
- Amending the sign ordinance would help business owners
- There isn't any place to go, we have to create a new GC1 and take it from someplace else

Informational Materials

- A. Reappointment of Roberta Highland to the HAPC
- B. Reappointment of Don Stead to HAPC
- C. City Manager Report June 29, 2015

Comments of the Audience

Members of the audience may address the Commission on any subject. (3 minute time limit)

None

Comments of Staff

Deputy City Clerk Jacobsen commented that Commissioners were emailed an invitation to the community meeting to talk about the city budget on July 20 and that there is a survey on line to provide feedback as well.

City Planner Abboud followed up encouraging the group to participate in the survey and attend the meeting.

Comments of the Commission

Commissioner Stroozas commented that the July 4th parade was the biggest in 21 years with 50 floats and a phenomenal crowd. He thanked the sponsors and people in the community who make things work the way they do.

Commissioner Venuti suggested that Homer needs a marching band or military band for the parade. He said it was an interesting meeting.

Commissioner Erickson said she did the budget survey on line. After submitting it she had the idea about combining the city fire and EMS with KESA and putting winter road maintenance out to bid for side roads.

Commissioner Bradley commented that she participated in past parades on a float with the Kenia Peninsula Orchestra. It was a good meeting tonight.

Commissioner Highland had no comment.

Chair Stead noted the reappoint of Commissioner Highland and himself to the Commission.

Adjourn

There being no further business to come before the Commission, the meeting adjourned at 8:19 p.m. The next regular meeting is scheduled for August 5, 2015 at 6:30 p.m. in the City Hall Cowles Council Chambers. A worksession will be held at 5:30 p.m.

MELISSA JACOBSEN, CMC, DEPUTY CITY CLERK	
Annroyed:	

Where families develop and grow.



491 E. Pioneer Ave. Homer, AK 99603

July 27, 2015

JUL 3 1 2015

Dear Mayor Wythe & Homer City Council Members,

Thank you so much for allocating funds to support non-profits on our community. Sprout Family Services (Sprout) was a recipient of the City of Homer Grants Program through the Homer Foundation and the support was invaluable!

Sprout operates with mission to promote the healthy development of children and families. We do that through coaching and educating parents, coordinating community services for families, and providing therapeutic services to help children develop. Raising children can be really hard work so we join with families to help them flourish and grow. ALL young children and their parents can benefit from the menu of comprehensive child development services Sprout offers our community. However, currently, Sprout has 340 children enrolled in one or more service.

With the volatility of the state budget, the last several weeks for non-profits has been rough. We are experiencing first hand a concept of entering into an "Age of Uncertainty." With so many of us dependent on state dollars, the City of Homer Grants Program administered by the Homer Foundation is a breath of fresh air. Sprout was awarded a grant for \$3000 this year to use to support our operations. This grant was truly a gift and we are so thankful. We were able to focus on a new program that we are offering called "Three Plus", a Pediatric Therapy program.

Starting a new project is time consuming and financially demanding so the support of the City of Homer grant was incredible. We now have an up and running program, offering pediatric Speech Language Pathology and Occupational Therapy to children ages 3-5 in the comfort of their homes, schools or community! The added benefit of this service is that it also has created a source of unrestricted income for Sprout so that we can maintain our programming if state dollars are cut or eliminated. Many thanks City of Homer for helping move Sprout towards sustainability!

Jillian Lush, Executive Director Sprout Family Services



PUBLIC HEARING(S)

CITY OF HOMER PUBLIC HEARING NOTICE CITY COUNCIL MEETING

2016 Budget Priorities, Ordinances 15-26, 15-27, and 15-28

A **public hearing** is scheduled for **Monday, August 10, 2015** during a Regular City Council Meeting. The meeting begins at 6:00 p.m. in the Homer City Hall Cowles Council Chambers located at 491 E. Pioneer Avenue, Homer, Alaska.

2016 Budget Priorities

Ordinances 15-26, 15-27, and 15-28 internet address:

http://www.cityofhomer-ak.gov/ordinances

Ordinance 15-26, An Ordinance of the City Council of Homer, Alaska, Accepting and Appropriating a State of Alaska Public Library Assistance Grant for FY 2016 in the Amount of \$6,650 for Books and Library Materials, and Authorizing the City Manager to Execute the Appropriate Documents. City Manager/Library Director.

Ordinance 15-27, An Ordinance of the City Council of Homer, Alaska, Providing a Procedure for the Council to Consider Whether to Exclude Certain Properties From the Homer Natural Gas Distribution Special Assessment District. Burgess.

Ordinance 15-28, An Ordinance of the Homer City Council Repealing and Reenacting Homer City Code Chapter 18.12, Municipal Property Sales, Regarding the Methods and Procedure for Disposing of Interests in Real Property Owned by the City. City Manager.

▶▶ ****** ◄ ◀

All interested persons are welcomed to attend and give testimony. Written testimony received by the Clerk's Office prior to the meeting will be provided to Council.

** Copies of proposed Ordinances, in entirety, are available for review at Homer City Clerk's Office. Copies of the proposed Ordinances are available for review at City Hall, the Homer Public Library, and the City's homepage - http://clerk.ci.homer.ak.us. Contact the Clerk's Office at City Hall if you have any questions. 235-3130, Email: clerk@ci.homer.ak.us or fax 235-3143.

Jo Johnson, MMC, City Clerk

Jo Johnson

Publish: Homer News: August 6, 2015

ORDINANCE REFERENCE SHEET 2015 ORDINANCE ORDINANCE 15-26

An Ordinance of the City Council of Homer, Alaska, Accepting and Appropriating a State of Alaska Public Library Assistance Grant for FY 2016 in the Amount of \$6,650.00 for Books and Library Materials, and Authorizing the City Manager to Execute the Appropriate Documents.

Sponsor: City Manager/Library Director

- 1. City Council Regular Meeting July 27, 2015 Introduction
 - a. Memorandum 15-114 from Library Director as backup
 - b. Alaska Public Library Assistance Grant Agreement FY2016
- 2. City Council Regular Meeting August 10, 2015 Public Hearing and Second Reading
 - a. Memorandum 15-114 from Library Director as backup
 - b. Alaska Public Library Assistance Grant Agreement FY2016

1 2		CITY OF HOMER HOMER, ALASKA			
3			City Manager	r/	
4			Library Directo		
5		ORDINANCE 15-2			
6					
7	AN ORDINA	NCE OF THE CITY COUNCI	L OF HOMER, ALASKA,		
8	ACCEPTING	AND APPROPRIATING A STA	ATE OF ALASKA PUBLIC		
9	LIBRARY AS	SISTANCE GRANT FOR FY 20	16 IN THE AMOUNT OF		
10	\$6,650.00	FOR BOOKS AND LIBRA	ARY MATERIALS, AND		
11	AUTHORIZIN	NG THE CITY MANAGER	TO EXECUTE THE		
12	APPROPRIA [*]	TE DOCUMENTS.			
13					
14	WHEREAS, The City	submitted an application fo	r the Alaska Public Library Assistanc	e	
15	Grant for books and library	/ materials; and			
16					
17	•	te awarded the grant in the	amount of \$6,650.00, requiring a loca	al	
18	match of \$7,000.00; and				
19					
20	WHEREAS, The match of \$7,000.00 was included in the 2015 budget.				
21					
22	NOW, THEREFORE, T	HE CITY OF HOMER ORDAINS	:		
23	0 11 4 7 11	611 6 111 1			
24			ots and appropriates a State of Alask		
25	-	rant in the amount of \$6,650	0.00 for books and library materials a	IS	
26	follows:				
27	Dovernue				
28	Revenue:				
29 30	Account	Description	Amount		
30 31	<u>Account</u> 100-030-4507	<u>Description</u> State of Alaska Public Libra	<u>Amount</u>		
32	100-030-4307	Assistance Grant	\$6,650.00		
33		Assistance Grant	\$6,650.00		
34	Soction 2 The City	Managor is authorized to eve	cute the appropriate documents.		
35	Section 2. The City	Manager is authorized to exe	cute the appropriate documents.		
36	Section 3 This is a h	udget amendment ordinance	e, is temporary in nature, and shall no	٦ŧ	
37	be codified.	adget amenament ordinance	e, is temporary in nature, and snatt no	,,	
38	be coamea.				
39	ENACTED BY THE HO	MER CITY COUNCIL this	day of, 2015.		
40			, 2010.		
41					
42					

Page 2 of 2 ORDINANCE 15-26 CITY OF HOMER

3		CITY OF HOMER
4		
5		
6		
7		MARY E. WYTHE, MAYOR
8		
9		
0	ATTEST:	
1		
2		
3		
4	JO JOHNSON, MMC, CITY CLERK	
5		
6		
7	YES:	
8	NO:	
9	ABSENT:	
0	ABSTAIN:	
1		
2	First Reading:	
3	Public Hearing:	
4	Second reading:	
5	Effective Date:	
6		
7	Reviewed and approved as to form:	
8		
9 0	Mary K. Koester, City Manager	Thomas F. Klinkner, City Attorney
1	Mary K. Koester, City Mariager	momas F. Killikher, City Attorney
2	Date:	Date:
3		
4		
5		
6		



Homer Public Library

500 Hazel Avenue Homer, AK 99603

library@cityofhomer-ak.gov (p) (907)-235-3180 (f) (907)-235-3136

Memorandum 15-114

TO: Mayor and Council

THROUGH: Katie Koester, City Manager

FROM: Ann Dixon, Library Director

DATE: July 10, 2015

SUBJECT: Alaska Public Library Assistance Grant Award and Budget Revision

Each year the Homer Public Library applies for the Alaska Public Library Assistance Grant, a matching grant funded by the State of Alaska. As in past years, we were awarded the grant. When we applied for the grant, the amount offered and requested was \$7,000. However, the State Library, which administers the grant, has reduced that amount to \$6,650 because not enough money was appropriated to fully fund the grants. In that case, each grant to qualifying libraries is reduced proportionally.

The Homer Public Library is obligated to match at the original amount of \$7,000. The funds are intended to be spent on books and library materials. Our current book budget meets the \$7,000 requirement.

I have revised the budget, as requested by the Alaska State Library. The agreement is ready to be approved and signed. It must be received by the State Library by September 1 in order to receive this year's award.

RECOMMENDATION: Approve Ordinance 15-26 accepting the Alaska Public Library Assistance Grant.



Department of Education & Early Development

DIVISION OF LIBRARIES, ARCHIVES & MUSEUMS Alaska State Library

344 West Third Ave. STE 125
 Anchorage, Alaska 99501-2338
 Main: 907.269-6570
 Fax: 907.269-6580

Linda S. Thibodeau, Director

July 1, 2015

Ann Dixon Homer Public Library 500 Hazel Avenue Homer, AK 99603

Dear Ann,

The total Public Library Assistance grant for FY2016 for the Homer Public Library will be \$6,650. Although the State Library has reduced the grant, your library may NOT reduce the amount of local match, \$7,000.

The reason that we will not be able to fund grant requests at \$7,000 is that the grant line in the State Library's budget has not been fully funded for some years. Since the money appropriated is not sufficient to fully fund the grants, regulations require that we: "reduce each grant proportionally."

In order to receive your grant check as soon as possible, please:

- Return the enclosed grant agreement and budget revision as soon as you can. Two different people (the librarian and the appropriate legal authority) must sign the grant agreement, since it is a legal document committing your library to certain obligations in return for receiving the public library assistance grant. Once we have your agreement and budget revision, we will start mailing out grant checks.
- Please review your original grant budget and revise that budget to show how you plan to spend the lower amount of the grant. For libraries without branches, show how you plan to spend \$6,650, rather than the \$7,000 you requested on the grant application. We have included a copy of the budget from your original grant application and a budget revision form. This budget revision form should be submitted with your grant agreement.
- As you fill out the budget revision form, please remember that the library MUST spend at least \$3,500 on the Collection (Library Materials). Of this \$3,500, each library may include UP TO a total of \$500 for Electronic Materials and Online Services. We have broadened the definition of Electronic Materials and Online Services to include: Internet Service Provider (ISP) fees, OCLC license fees, and database access or purchase fees.

PLAG Cover letter Page two of two July 1, 2015

The FY2016 Public Library Assistance grant year starts July 1, 2015. Librarians and officials should carefully note and follow the regulations governing the administration of this grant. To remain eligible for the grant, the library MUST:

- Submit by September 1, 2016 the following legally required reports for FY2016: Final Grant Report, Technology Report, and Annual Public Library Report.
- Spend at least \$3,500 on library materials and online services.
- Be open at least 10 hours per week for 48 weeks.
- Schedule some evening and weekend hours each week.
- Have trained paid or volunteer staff on duty in the library during all open hours.
- Combined school/public libraries must take special care to not use grant money or local funds
 used as matching money for school library purposes. This includes purchasing school-type library
 materials (books, magazines, etc.)

Each library director is required to attend at least 6 hours of continuing education during the current two year cycle, which includes FY2015 and FY2016 (July 2014 through June 2016). If you attended continuing education during FY2015, do be sure to record that training on your FY2015 public library annual report.

The State Library audits the records of selected libraries at the end of the grant year and reclaims any grant funds not properly accounted for. Also, any portion of this grant money not spent or encumbered by June 30, 2016 must be returned to the State Library. Please call or write if you have questions. You may contact me at: alex.pock@alaska.gov Thank you.

Sincerely,

Alex Pock

Grants Administrator

Alu Pod

Alaska Public Library Assistance Grant Agreement FY2016

This agreement made and entered into this second day of July 2015, by and between the **Alaska State Library**, hereafter referred to as the Grantor; and the **Homer Public Library** hereafter referred to as the Grantee.

Whereas, the State of Alaska has appropriated funds for public library assistance; and whereas, the application of the Grantee for a grant for public library assistance has been approved. NOW THEREFORE, for and in consideration of the mutual covenants herein contained the parties hereto agree as follows:

The Grantor will agree to:

- 1. Furnish funds in the amount of \$6,650.
- 2. Provide advisory services in furtherance of the grant project.

The Grantee will agree to:

- 1. Expend local funds of at least \$7,000 for project purposes. Funds may be expended only for public library purposes and must be clearly attributable to public library services and operations.
- 2. Provide at least the following services free to residents of the municipality or community:
- Establish and maintain a collection of books and other materials for loan;
- Provide access to interlibrary loans;
- · Provide reading or other educational programs for children; and
- · Provide reference information.
- 3. Abide by the conditions set forth in its application and approved by the Grantor, including:
 - The number and timing of open hours;
 - The existing and ongoing educational requirements for the library director.
- 4. Expend at least \$3,500 on library materials and online services for each outlet.
- 5. Have trained staff on duty in the library during the scheduled open hours.
- 6. Submit a Final Grant and Technology Report and Public Library Annual Report by September 1, 2016.
- 7. Maintain accurate records for auditing purposes.
- Return any grant funds unexpended or unencumbered by June 30, 2016, and all funds for which there is no proper accounting.
- 9. Repay any portion of grant funds that have not actually been matched by local funds over the course of the grant period.
- 10. Receive prior approval from the Grantor for any line item change that exceeds 10% of the line item, except that no prior approval is required for:
 - Line item changes of less than \$100; or
 - Line item changes that add funds to library materials.

The source of funding for this agreement is as follows:

State Sources \$6,650

By accepting this award or agreement, the grantee may become subject to the audit requirements of State of Alaska Administrative code 2 AAC 45.010. As a result, the grantee may be required to provide for an audit and to permit independent auditors to have access to their records and financial statements. The grantee should consult with an independent auditor for assistance in determining audit requirements for each fiscal year.

The undersigned understands and agrees to the conditions of this agreement. Both signatures are required.

For the Library		For the Legal Entity	For the Legal Entity		
ann her	lon	•			
Signature		Signature			
Library Direc	tor 7/10/2015	5			
Title	Date	Title	Date		

PLEASE MAKE A PHOTOCOPY OF THE SIGNED AGREEMENT FOR YOUR RECORDS RETURN BY SEPTEMBER 1, 2014 TO: GRANTS ADMINISTRATOR, ALASKA STATE LIBRARY, 344 WEST THIRD AVENUE, SUITE 125, ANCHORAGE, AK 99501

PUBLIC LIBRARY ASSISTANCE GRANT FY2016 **Budget Revision**

Budget Summary	Local Funds for	Grant Funds	Total Project
	Project	Requested	Budget
a. Personnel	12/4/2019 1971		
Salaries and Wages (Actual funds)	\$388,864	0	\$388,864
2. Benefits	\$250,360	0	\$250,360
3. Value of Volunteer Labor	757 w 3007	Not applicable	
b. Collection (Library Materials)			
1. Books in Print Format	\$43,812	\$6,650	\$50,462
2. Subscriptions in Print Format	\$ 6,211	0	\$ 6,211
3. Audiovisuals	\$13,000	0	\$13,000
4. Electronic (Digital) Materials and Online		0	
Services (No computers or e-readers.)	\$10,977		\$10,977
5. Initial \$500 Spent on Internet Service			
Provider (ISP) Fees. (Report remaining ISP	\$ 500	0	\$ 500
fees on line c-6. No computers or e-readers.)	1,500,000,000,000		
6. Other Materials such as Microforms,			
Computer Software for Patron Use, Games	\$0	\$0	\$0
and Toys. (No computers or e-readers.)	20		
c. Other Expenditures			
1. Building Operations	\$76,067	0	\$76,067
2. Furniture, Equipment, Computers, E-Readers	\$ 6,758	0	\$ 6,758
3. Travel	\$ 7,300	0	\$ 7,300
4. Supplies	\$10,470	0	\$10,470
5. Services (Do NOT include internet service			
provider fees on this line.)	\$29,080	0	\$29,080
6. Internet Service Provider Fees paid beyond			
\$500 total. (List first \$500 of ISP fees on	\$ 6,000	0	\$ 6,000
line b-5 above.)			
7. All Other Unreported Expenditures.	\$ 5,462	0	\$ 5,462
d. Total	\$854,861	\$6,650	\$861,511

As Americed for Library Name	
Signature:	Date
Approved:	Date
For the Alaska State Library	

- 1. The Alaska State Library must approve any change of more than 10% to any budget line on your original grant application. Please show the entire revised budget in the budget summary above.
- 2. Changes of less than \$100 to any line item or any change that adds funds to amounts budgeted for library materials (lines B1 through B6) do NOT need to be approved by the State Library, even if the change is more than 10%.
- 3. The librarian should sign this form, then fax it to 907-269-6580 or mail it to Alaska State Library, 344 West Third Avenue, Suite 125, Anchorage, AK 99501 or send a scanned copy to: Alex.Pock@alaska.gov
- 4. The grants administrator at the Alaska State Library will sign this form and return it to you.
- 5. Keep the signed copy of this budget revision with your original grant application. Questions? Call 1-800-776-6566!

FY2016 ALASKA PUBLIC LIBRARY ASSISTANCE GRANT APPLICATION

DUI	E: April	1, 2015							
1.	Libra	ry Name:	Hon ———	ner Public	Library				
2.	Stree	et, City, ZIP:	_ 500	Hazel Ave.	, Homer, A	K 99603			
3.	Head	d Librarian:	Ar	n Dixon		4.	Phone N	o: <u>907-435</u>	-3151
5.	Fax I	No:	90	7-235-313	86	6.	E-mail:	adixon@	ci.homer.ak.us
7.	Mail	ing address i	f award is do	ne as paper	check:				100 0
8.	Sche	dule of Hou	s Library Wi	ll Be Open (N	lote any sea:	sonal library	schedule	e changes you exp	ect this year):
	Sun	Mon	Tues	Wed	Thurs	Fri	Sat	Total Hours Per Week	
	То	10 To 6	10 To 8	10 To 6	10 To 8	10 To 6	10 To	6 52	52
9.	9. If the library will be open fewer than 52 weeks, which weeks will your library be closed?								
10.	 Number of branch libraries and/or bookmobiles: Please fill out the enclosed Branch Library or Bookmobile Application Addendum Page and attach to the grant application. Currently applies just to Anchorage, Barrow, Fairbanks, Juneau, Kotzebue, and Naknek. 								
11.	Budge	t Summary:				Local I	latch	Public Library Assistance Grant Funds Requested	Total Project Budget
a.	Person	inel						. dilus nequesteu	
			ges (Actual f	unds)		\$388	3,864	0	\$388,864
	2. Ben	efits				\$250	,360		\$250,360

11.	Budget Summary:	Local Funds	Public Library	Total Project
		for Match	Assistance Grant	Budget
_	Paraner al		Funds Requested	
a.	Personnel			
	Salaries and Wages (Actual funds)	\$388,864	0	\$388,864
	2. Benefits	\$250,360		\$250,360
	3. Fair Value Rate for Volunteer Labor (#12 below)		Not Applicable	
b.	Collection (Library Materials)			
	Books in Print Format	\$43,812	\$7,000	\$50,812
	Subscriptions in Print Format	\$ 6,211	0	\$ 6,211
	3. Audiovisuals	\$13,000	0	\$13,000
	4. Electronic (Digital) Materials and Online Services			V==/000
	(No computers or e-readers)	\$10,977	0	\$10,977
	5. Initial \$500 Spent on Internet Service Provider			¥==,=:
	(ISP) Fees (Expends. up to \$500 and no computers)	\$ 500	0	\$500
	6. Microforms, Computer Software for Patron Use,			•
	Games and Toys (No computers or e-readers)	\$0	0	0
c.	Other Expenditures			
	Building Operations	\$76,067	0	\$76,067
	2. Furniture, Equipment, Computers & E-Readers	\$ 6,758	0	\$ 6,758
	3. Travel	\$ 7,300	0	\$ 7,300
	4. Supplies	\$10,470	0	\$10,470
	5. Services (Do NOT include internet service provider	7=5,		\$10,470
	fees on this line)	\$29,080	0	\$29,080
	6. Internet Service Provider Fees Paid Beyond \$500 Total	+,		423,000
	(List initial \$500 of ISP fees on Line b-5 above)	\$ 6,000	0	\$ 6,000
	7. All Other Unreported Expenditures	\$ 5,462	0	\$ 5,462
d.	Total	\$854,861	0	\$861,861

Note: If Local Funds for Match column totals \$7,000 or more, you should request \$7,000 in 6200 Funds Requested column.

FY2016 Alaska Public Library Assistance Grant Application Page 2

Fair Value Rate for Volunteer Labor: If your library is claiming volunteer labor as part of the local match, please note the number of volunteer hours you expect to accrue during FY2016 and the hourly rate claimed. You may only claim up to the total number of hours that the library is open for the entire year. (For the hourly rate, see Personnel on page 6 in the enclosed packet. In FY2016, the hourly rate has increased substantially.)
and the chelosed pucket. In F12016, the hourly rate has increased substantially.)

Total Volunteer Hours:	times	Hourly Rate: \$	=	Fair Value Rate for Volunteer Labor \$

- 13. Every public library that receives the Alaska public library assistance grant is required by law to provide four basic library services. Please answer the following questions for each of these four required services, even if you do not plan to use grant funds for that service.
 - a. Provide a collection of books and other materials for loan How will this your library collections be increased or improved? What activities will you undertake to achieve your objectives? Will staff receive training in this service area? How will you evaluate improvements to your library collections? Please be specific.

The Public Library Assistance Grant will be used to purchase books for the Homer Public Library. Fiction and nonfiction in the adult, young adult and juvenile collections will be updated and expanded to provide accurate and current materials for patrons. Worn-out but still popular titles will be replaced.

Guided by our recently updated collection development policy, and utilizing a variety of reviewing resources, library staff will evaluate, select and purchase books to meet the interests and needs of the Homer community.

Collection development staff receives on-going training in their areas of acquisitions, through webinars, online classes, and attendance at library workshops and conferences.

In 2014 HPL added 4,299 print volumes and withdrew 4,403, for a total book count of 39,954 print volumes. A PLAG grant of \$7,000 should enable us to add at least 280 books at \$25/book.

b. Provide access to interlibrary loan (ILL) services – How will ILL service be increased or improved? What activities will you undertake to achieve your objectives? Will staff receive training in this service area? Do you plan to use the 800# ILL and Reference Backup Service in Anchorage to provide ILLs to your patrons? (See box below.) How will you evaluate improvements to ILL services? Please be specific.

In 2014 HPL borrowed 322 items and loaned 492. Increasing and improving our collection enables us to decrease our borrowing and to serve as a lending resource for other libraries. Library staff continues to use CLIO software to manage ILL requests, as well as to determine borrowing trends, which assists collection development staff in selecting purchases. No one was able to attend the Northwest Interlibrary Loan and Resource Sharing Conference in 2014 but we hope to this year. Both staff members who process Interlibrary Loans receive on-going training as it is available through OCLC. We have used the 800# ILL and Reference service this past year and will continue to do so when we need help. This past year we have facilitated several major research projects involving multiple ILL requests from out-of-state sources.

Did you know that the State Library gives the Anchorage Public Library a grant every year to provide you with interlibrary loan and reference backup services for your patrons? If you need help with ILL, call the helpful ladies at 1-800-261-2838! (Please do NOT give this number to your patrons. Only library staff or library volunteers may use this number.)

FY2016 Alaska Public Library Assistance Grant Application Page 3

c. Provide reference services – How will reference services be increased or improved? What activities will you undertake to achieve your objectives? Will staff receive training in this service area? Do you plan to use the 800# ILL and Reference Backup Service in Anchorage to provide reference answers to your patrons? (See box below.) How will you evaluate improvements to reference services? Please be specific.

HPL provides reference services using print, electronic, and community resources. We answer questions and provide information by telephone, e-mail, and instant messaging. Staff continually evaluates titles in both print and electronic formats. We track use of these resources by staff and patrons to determine levels of use. For example, our previous online encyclopedia was not being used much so we are changed to a different product. We have subscribed to *America's News* for one year to test its usefulness to staff and patrons.

Patrons continue to request print reference materials, especially for maps, atlases, financial resources, how-to, and Alaskana materials. We are generally able to answer most questions to the satisfaction of our patrons but will utilize the Anchorage 800# when we cannot. Twice a year we collect data on reference questions to measure frequency, type, and method of request.

Don't forget that you can call the Anchorage Public Library for help with the reference questions you get from your patrons. The State Library gives Anchorage a grant every year so you can call the helpful ladies at 1-800-261-2838! (Please do NOT give this number to your patrons. Only library staff or library volunteers may use this number.)

d. Provide reading and/or educational programs for children – How will children's programs be increased or improved? What activities will you undertake to achieve your objectives? Will staff receive training in this service area? How will you evaluate improvements to children's programming? For combined school public libraries, what programs are you planning for pre-school children? Please be specific.

HPL has three year-round programs for children: Preschool Story Hour, Small Fry Storytime for children under two years, and the Summer Reading Program. In 2014, 3,707 patrons attended story times, up from 3,043 in 2013. Attendance at Summer Reading Program events was 844, a modest increase from the previous year at 818. In 2014 our Youth Services Librarian position was increased to full-time, enabling us to increase our story times to three per week, add monthly special events, and conduct outreach activities. The youth librarian has also focused on collection development.

Both our Youth Services Librarian and I attended Every Child Ready to Read training in October. She participates in online training, attends AKLA, and conducts training for others in early childhood media. Library staff and Friends of the Homer Library board members regularly review our children's programming. We solicit ideas, suggestions, and community participation in programs and events for children. Participation numbers and patron feedback are important factors in our evaluation.

Note: This grant application is a legal document committing your library to a specific course of action. This application MUST have two signatures from two different people.

For the Legal Entity:

	•	une zegai zintity.	
Ann D	IXON	To Johnson	
Print or Type Nan	ne	Print or Type Name	
ann	Mexon	Solin	
Signature		Signature	
Director	3/20/2015	City Manager	3/20/15
Title	Date	Title/	Date

ORDINANCE REFERENCE SHEET 2015 ORDINANCE ORDINANCE 15-27

An Ordinance of the City Council of Homer, Alaska, Providing a Procedure for the Council to Consider Whether to Exclude Certain Properties From the Homer Natural Gas Distribution Special Assessment District.

Sponsor: Burgess

- 1. City Council Regular Meeting July 27, 2015 Introduction
 - a. Ordinance 13-02 as backup
 - b. Resolutions 12-076, 13-090, 14-092(A), 15-005, 15-012, 15-016, and 15-017 as backup
- 1. City Council Regular Meeting August 10, 2015 Public Hearing and Second Reading
 - a. Ordinance 13-02 as backup
 - b. Resolutions 12-076, 13-090, 14-092(A), 15-005, 15-012, 15-016, and 15-017 as backup

1	CITY OF HOMER
2	HOMER, ALASKA
3	Burges
4	ORDINANCE 15-27
5 6 7 8	AN ORDINANCE OF THE CITY COUNCIL OF HOMER, ALASKA, PROVIDING A PROCEDURE FOR THE COUNCIL TO CONSIDER WHETHER TO EXCLUDE CERTAIN PROPERTIES FROM THE
9 10	HOMER NATURAL GAS DISTRIBUTION SPECIAL ASSESSMENT DISTRICT.
11 12 13	WHEREAS, By Ordinance 13-02, adopted February 11, 2013, the City created the Home Natural Gas Distribution Special Assessment District ("District"); and
14	
15 16 17 18	WHEREAS, By Resolution 12-076, adopted August 27, 2012, the City previously had adopted criteria for excluding from the District properties that would not receive any benefit from the improvement in the District; and
19 20 21 22 23	WHEREAS, By Resolution 13-090, adopted September 9, 2013, Resolution 14-092(A) adopted September 8, 2014, Resolution 15-005, adopted January 12, 2015, Resolution 15-012 adopted March 9, 2015, and Resolution 15-016, adopted March 16, 2015, the City amended the preliminary assessment roll for the District to exclude certain properties from the District under the criteria in Resolution 12-076; and
2425262728	WHEREAS, By Resolution 15-017, adopted March 23, 2015, the City confirmed th assessment roll for the District, and from the date of the adoption of Resolution 15-017, property owner that objected to an assessment had 30 days to appeal the assessment to th Superior Court under HCC 17.04.130; and
2930313233	WHEREAS, Notwithstanding the expiration of the appeal period under HCC 17.04.130 the Council finds that it would be equitable to allow an additional time period in whic properties may be excluded from the District under the criteria and the procedure in thi ordinance.
34 35 36	NOW, THEREFORE, THE CITY OF HOMER ORDAINS:
37 38 39 40	Section 1. Procedure for exclusion from District. A. Either a person who owns property in the District or a Council member may appl to the City to have the property excluded from the District under either of the followin grounds:
41 42	1. The property does not benefit from the improvement under the criteria i Resolution 12-076; or

2. ENSTAR has informed the owner of the property owner that under the terms of the ENSTAR Tariff a main extension will be required to provide natural gas service to the property.

The Council will not consider applications to exclude property from the District on any grounds other than those stated above. Grounds for exclusion that the Council will not consider include without limitation that the assessment imposes economic hardship on the property owner, that the property owner has no present plan to develop the property, and that the property owner has no present plan to obtain natural gas service to the property.

- B. To obtain an exclusion of property from the District, the property owner or Council member must submit a written application for the exclusion of the property to the City Clerk no later than the date specified in Section 3 of this ordinance. The application must state the name, address and telephone number of the property owner, identify the property by legal description, street address and Kenai Peninsula Borough tax parcel number, and include a statement of the specific facts that the applicant believes would support exclusion of the property from the District under either of the grounds for exclusion in subsection A of this section.
- C. The City Clerk will return an incomplete application under subsection B of this section to the applicant, with a description of the missing information. If the City Clerk finds that an application has all of the information required by that subsection, the City Clerk will schedule a public hearing on the application before the Council on a first come, first served basis. The hearing shall be at a regular Council meeting on a date that will allow the City Clerk to give at least 15 days' written notice of the hearing by mail to the applicant, and the property owner if the property owner is not the applicant. At the hearing, the applicant will have the burden of proving that the property satisfies either of the grounds for exclusion from the District in subsection A of this section.
- D. In addition to the property satisfying one of the grounds for exclusion in subsection A of this section, approval of an exclusion of property from the District is subject to the Council's determination that after the exclusion there will be sufficient funds available from the assessment of properties in the District and other sources to satisfy the City's obligations to the Kenai Peninsula Borough ("Borough") under the Loan Agreement between the City and the Borough for the financing of the cost of the improvement in the District.
- E. At the conclusion of the hearing, the Council will take one of the following actions, in its sole discretion:
 - 1. Adopt or reject a resolution excluding the property from the District; or
 - 2. Continue the hearing to allow the applicant time to provide additional information in support of the application.
 - F. The decision of the Council on an application is final and non-appealable.

<u>Section 2</u>. <u>Assessment payments must be current; refund</u>. The City Clerk will not accept an application, and the Council will not consider or act on an application, unless the property that is the subject of the application is, and remains, current in the payments on its assessment in the District. If the Council adopts a resolution excluding a property from the

District [without interest] to the record owner of the property as of the effective date of the resolution. Section 3. Limitation on time to apply for exclusion. The City Clerk will not accept an application, and the Council will not consider or act on an application, to exclude property from the District unless the application is complete and submitted to the City Clerk on or before the date that is 18 months after the effective date of this ordinance. <u>Section 4.</u> This ordinance is not permanent in nature, and shall not be codified. ENACTED BY THE CITY COUNCIL OF HOMER, ALASKA, this _____ day of ___, 2015. CITY OF HOMER MARY E. WYTHE, MAYOR ATTEST: JO JOHNSON, MMC, CITY CLERK YES: NO: ABSTAIN: ABSENT: First Reading: Public Hearing: Second Reading: Effective Date:

District, the City shall refund all payments made for the property on its assessment in the

134 Fiscal Note: Unknown at this time.

1 CITY OF HOMER 2 HOMER, ALASKA 3 City Manager 4 ORDINANCE 13-02 5 6 AN ORDINANCE OF THE CITY COUNCIL OF HOMER, 7 ALASKA CREATING THE CITY OF HOMER NATURAL 8 GAS DISTRIBUTION SPECIAL ASSESSMENT DISTRICT, 9 APPROVING THE IMPROVEMENT PLAN FOR THE 10 DISTRICT, AND AUTHORIZING THE CITY MANAGER TO 11 PROCEED WITH THE IMPROVEMENT. 12 13 WHEREAS, On July 23, 2012 the Council adopted Resolution 12-069 initiating a special 14 assessment district for a natural gas distribution system in the City; and 15 16 WHEREAS, On September 24, 2012, the Council adopted Resolution 12-081 accepting and approving the improvement plan submitted by the City Manager for the proposed natural gas 17 18 distribution system special assessment district; and 19 20 WHEREAS, Notice of a public hearing on the improvement plan has been published at 21 least twice in a newspaper of general circulation in the City, and mailed via certified mail to 22 every record owner of real property in the proposed district not less than 60 days before the 23 hearing; and 24 25 WHEREAS, The Council conducted public hearings on the improvement plan on January 26 14, and January 28, 2013; and 27 28 WHEREAS, Owners of real property that would bear 50 percent or more of the assessed 29 cost of the improvement did not file timely written objections to the improvement plan with the 30 City Clerk. 31 32 NOW, THEREFORE, THE CITY OF HOMER ORDAINS: 33 34 Section 1. The natural gas distribution system in the City that is proposed in the 35 improvement plan will improve the public health, safety and welfare, and is necessary and of 36 benefit to the properties to be assessed. 37 38 Section 2. Owners of real property that would bear 50 percent or more of the assessed 39 cost of the improvement did not file timely written objections to the improvement plan with the 40 City Clerk 41 42 Section 3. There is hereby created the City of Homer Natural Gas Distribution Special 43 Assessment District ("District"). The improvement that is to be constructed in the District shall 44 be as described in the improvement plan and illustrated in Exhibit B to this ordinance. The 45 properties that are to be assessed for the improvement are described in Exhibit A to this 46 ordinance.

47	Section 4. The estimated cost of the improvement is \$16,875,551. Seventy-five percent
48	(75%) of the cost of the improvement will be assessed against the properties in the District. The
49	estimated amount of the assessments is \$3,283.30 per lot.
50	
51	Section 5. The improvement shall be constructed in two phases. Phase I construction
52	shall commence in 2013 and Phase II construction shall commence in 2014. The two phases are
53	illustrated in Exhibit B to this resolution.
54 55	Section 6. The City Manager is sutherized to preced with the improvement, regetiete
55 56	Section 6. The City Manager is authorized to proceed with the improvement, negotiate for the sale of a special assessment bond or other financing for the construction of the
57	improvement for Council approval, and take such other actions that are necessary to accomplish
58	the improvement in accordance with the improvement plan upon financing approval by the
59	Council.
60	
61	Section 7. Upon the completion of Phase II of the construction of the improvement, an
62	amount equal to the actual total improvement cost not paid from grant funds, divided by the total
63	number of properties within the District shall be assessed against each property within the
64	District. The City Clerk shall prepare a final assessment roll assessing to each property in the
65	District the amount determined under this section. The proposed assessment roll for the District
66	shall be prepared and presented in accordance with HCC 17.04.070.
67	Cartian 9. The same in the same in the District and Distr
68 60	<u>Section 8</u> . The special assessments against properties in the District are liens on those properties and are prior and paramount to all liens except municipal real property tax liens and
69 70	may be enforced as provided for the enforcement of municipal real property tax liens.
71	may be emoreed as provided for the emoreement of municipal real property tax heris.
72	Section 9. This ordinance is not permanent in nature, and shall not be codified.
73	
74	ENACTED BY THE CITY COUNCIL OF HOMER, ALASKA, this 11th day of
75	February, 2013.
76	
77	CITY OF HOMER
78	
7 9	\mathcal{A}
80	Druneis W Rollis
81	FRANCIE ROBERTS, MAYOR
82	PRO TEMPORE
83	
84	
	126

ATTEST: 90 JOHNSON, CMC, CITY CLERK YES: 6 NO: & ABSTAIN: & ABSENT: 4 First Reading: 1/28/13
Public Hearing: 2/11/13 Second Reading: 2/11/13 Effective Date: 2/12/13 Reviewed and approved as to form: Walt E. Wrede, City Manager Thomas F. Klinkner, City Attorney

Page 3 of 3 ORDINANCE 13-02 CITY OF HOMER

Date: 2-20-13

1 CITY OF HOMER 2 HOMER, ALASKA 3 City Manager 4 **RESOLUTION 12-076** 5 6 A RESOLUTION OF THE CITY COUNCIL OF HOMER. 7 APPROVING CRITERIA EXCLUSION 8 PARCELS WITHIN THE CITY LIMITS THAT WILL NOT BE 9 DIRECTLY SERVED BY NATURAL GAS DISTRIBUTION 10 MAINS CONSTRUCTED UNDER THE **PROPOSED** 11 NATURAL GAS SPECIAL ASSESSMENT DISTRICT. 12 WHEREAS, The Homer City Council recently adopted Resolution 12-069 which 13 14 initiated a special assessment district to provide a natural gas distribution system within the City 15 and authorized the City Manager to prepared the proposed improvement plan; and WHEREAS, Step one in preparing an improvement plan is defining the scope of the 16 project and where distribution mains will be constructed because that has a direct bearing on 17 18 construction schedules, the total project cost, and the ultimate assessment cost per property owner; and 19 WHEREAS, Decisions about where the pipe will be constructed and which lots will be 20 served directly as part of the assessment district have significant financial and political 21 implications and it is important to establish objective criteria for making those decisions that can 22 be communicated to the public; and 23 WHEREAS, It is the intent of the City Council that the proposed special assessment 24 25 district will provide the funds necessary to construct gas distribution mains in City streets and 26 that only properties that directly benefit from the improvement with frontage along streets containing mains will be included in the assessment district and be assessed; and 27 WHEREAS, There are parcels within the City limits that, for economic or policy reasons, 28 29 should not be served directly or have a main extended to them at this time as part of the 30 assessment district improvement plan; and WHEREAS, Owners of parcels that are excluded from the assessment district 31 improvement plan have the option of petitioning the Council for inclusion in the assessment 32 district or working with Enstar directly for service at a later time using the approved main 33 34 extension process approved by the Regulatory Commission of Alaska. 35 NOW, THEREFORE, BE IT RESOLVED that the Homer City Council finds that it is

beneficial and in the public interest to establish a clear set of exclusion criteria to determine

36

39

40

41

42

43

44

45

46

47

48

49

50

51 52

53

54

55

61 62 63

which parcels within the City limits will not be directly served by gas distribution mains constructed under the special assessment improvement plan.

BE IT FURTHER RESOLVED that the Council hereby adopts the following set of exclusion criteria:

- Undeveloped rural areas, parcels, or subdivisions which have no developed road access, no homes or businesses, and no city utilities.
- Parcels where a run of more than ½ mile is necessary in order to serve one or just a few customers. (With the possible exception of the Spit)
- Lots that have severe constraints for development such as steep slope, tideland, or other physical reasons.
- Lots that do not border a dedicated public right of way.
- Lots with legal restrictions on their development, such as conservation easements or designated park lands.

BE IT FURTHER RESOLVED that a preliminary map showing the proposed location of parcels which would be excluded from direct service and gas main extension under these criteria and the assessment district improvement plan was presented with this resolution and is incorporated herein.

PASSED AND ADOPTED by the Homer City Council this 27th day of August, 2012.

CITY OF HOMER

AMES C. HORNADAY, MAYOR

ATTEŚT:

65 OF HNSON, CMC, CITY CLERK 66

Fiscal Note: N/A

69

67 68

1	CITY OF HOMER				
2	HOMER, ALASKA				
3	City Clerk				
4	RESOLUTION 13-090				
5					
6	A RESOLUTION OF THE HOMER CITY COUNCIL AMENDING THE				
7	PRELIMINARY ASSESSMENT ROLL FOR THE HOMER NATURAL				
8	GAS SPECIAL ASSESSMENT DISTRICT BY EXEMPTING CERTAIN				
9	PROPERTIES AND MAKING AMENDMENTS FOR RECORDED				
10	PROPERTY PLAT ACTIONS THROUGH AUGUST 27, 2013.				
11					
12	WHEREAS, Council adopted Ordinance 13-02 on February 11, 2013 creating the City				
13	Homer Natural Gas Distribution Special Assessment District; and				
14					
15	WHEREAS, Upon adoption of Ordinance 13-02, certain properties were exempted from				
16	the special assessment district including lands that changed through a platting action				
17	recorded on or prior to January 28, 2013, and additional lands that were exempt from the				
18	district because of criteria in Resolution 12-076; and				
19					
20	WHEREAS, Updates to the preliminary assessment roll will be presented to Coun				
21	twice a year for the life of the project; and				
22					
23	WHEREAS, Between January 28 and August 27, 2013 one additional property				
24	exempted and lot line vacations and new lots created by platting actions are outlined of				
25	Attachment A; and				
26					
27	NOW, THEREFORE, BE IT RESOLVED that the Homer City Council hereby amends the				
28	preliminary assessment roll for the Homer Natural Gas Special Assessment District b				
29	exempting certain properties and making amendments for recorded property plat action				
30	through August 27, 2013 as outlined on Attachment A, a copy of which is attached and				
31	incorporated herein.				
32					
33	PASSED AND ADOPTED by the Homer City Council this 9 th day of September, 2013.				
34					
35					
36 37					
J/					

CITY OF HOMER FRANCIE ROBERTS, MAYOR PRO TEMPORE ATTEST: JO JOHNSON, MMC, CITY CLERK Fiscal Note: N/A

Page 2 of 2 RESOLUTION 13-090 CITY OF HOMER

August 2013 Changes to the Preliminary Assessment Roll for the Homer Natural Gas Special Assessment District

New Exen	npt Lots			
			Reason for Change from Preliminary	
Parcel ID	Owner	Legal Description	Assessment Roll Resolution 12-081	
17520011	Laukitis Living Trust	T 6S R 13W SEC 19 SEWARD MERIDIAN HM THAT PTN OF GL 6 BEGIN AT INTERSECTION S LINE OLSEN LN & EAST LINE SEC 19 TH NWLY ALONG SOUTH LINE OLSEN LN 100 FT TO POB TH CONTINUE ALONG SAID LINE 62 FT TH SOUTH 135 FT M/L TH SELY ALONG KACHEMAK BAY 50 FT M/L TH NORTH 125 FT M/L TO POB	Lot is difficult to develop due to bluff location and limited usable uplands.	
Recorded	Platting Actions			
Lot line vac	ation			
Parcel ID	Owner	New Legal Description	Notes	Old Parcel & Legal Description
7 47 567 15	Homer Independent	HM 2013015 Forest Glen Subdivision 2013 Replat Lot	Lot lines combined. Three assessments will be levied on the new lot, one each for the	17526009, 17526010, 17526011 Forest Glen
17526028	Baptist Church	1A	original three lots.	Sub Unit 1 Block 1 Lots 1, 2, 3
17511223	Sharon Selby	HM 2013006 Homer Enterprises Inc Sub 2013 Replat Lot 8A Block 1	Lot lines combined. Former lot 10 was already exempted from the district see Memorandum 13-17. The remaining two parcels, lots 8 and 9, were combined with lot 10 to create one large lot (now called 8A). The original lots 8 & 9 each had an assessment. This new lot, 8A, will be assessed for the original two assessments.	17511208, 17511209 Homer Enterprises Inc Sub Lot 8 Block 1, and Lot 9 Block 1.
New Lots cr	eated			
Parcel ID	Owner	New Legal Description	Notes	Old Parcel & Legal Description
17513349	Christian Community Church	HM 2013010 Bunnells Sub No 23 Lot A-2	Original lot split into two lots. This parcel is new and an additional assessment will be levied.	17513340 Bunnell's Sub No. 19 Tract A
17513348	Christian Community Church	HM 2013010 Bunnells Sub No 23 Lot A-1	Original lot split into two lots. This parcel is the existing lot. One assessment will be due for this lot.	17513340 Bunnell's Sub No. 19 Tract A
17410019	Todd Hoppe	HM 2013009 Paradise South Sub 2012 Lot 3-B1	Original lot split into two lots. This parcel is the existing lot. One assessment will be due for this lot.	17410003 Paradise South Sub No 4 Lot 3-B Block 1
17410020	Todd Hoppe	HM 2013009 Paradise South Sub 2012 Lot 3-B2	Original lot split into two lots. This parcel is new and an additional assessment will be levied.	17410003 Paradise South Sub No 4 Lot 3-B Block 1

1 CITY OF HOMER 2 **HOMER, ALASKA** 3 City Clerk 4 RESOLUTION 14-092(A) 5 6 A RESOLUTION OF THE HOMER CITY COUNCIL AMENDING THE PRELIMINARY ASSESSMENT ROLL FOR THE HOMER NATURAL 7 8 GAS SPECIAL ASSESSMENT DISTRICT BY EXEMPTING CERTAIN 9 PROPERTIES AND MAKING AMENDMENTS FOR RECORDED 10 PROPERTY PLAT ACTIONS THROUGH AUGUST 27, 2013. 11 WHEREAS, Council adopted Ordinance 13-02 on February 11, 2013 creating the City of 12 Homer Natural Gas Distribution Special Assessment District; and 13 14 WHEREAS, Upon adoption of Ordinance 13-02, certain properties were exempted from 15 the special assessment district including lands that changed through a platting action 16 recorded on or prior to January 28, 2013, and additional lands that were exempt from the 17 district because of criteria in Resolution 12-076; and 18 19 20 WHEREAS, Updates to the preliminary assessment roll will be presented to Council 21 twice a year for the life of the project; and 22 23 WHEREAS, Between August 27, 2013 and July 28, 2014 four additional properties are exempted and lot line vacations and new lots created by platting actions are outlined on 24 25 Attachment A; and 26 WHEREAS, A number of lots are exempted and because of engineering and 27 construction changes they are not served. 28 29 NOW, THEREFORE, BE IT RESOLVED that the Homer City Council hereby amends the 30 preliminary assessment roll for the Homer Natural Gas Special Assessment District by 31 exempting certain properties and making amendments for recorded property plat actions 32 through July 28, 2014 as outlined on Attachment A, a copy of which is attached and 33 incorporated herein. 34 35 PASSED AND ADOPTED by the Homer City Council this 8th day of September, 2014. 36 37 38 CITY OF HOMER 39 40 41 42

Page 2 of 2 RESOLUTION 14-092(A) CITY OF HOMER

43 ATTEST:

44

45

46 47

JO JOHNSON, MMC, CITY CLERK

48

49 Fiscal Note: N/A

Attachment A to Recolution 14-0926)

September 2014 Changes to the Preliminary Assessment Roll for the Homer Natural Gas Special Assessment District

Current as of 7/28/14

New Exempt Lots	pt Lots			
Parcei ID	Owner	Legal Description	Reason for Change from Preliminary Assessment Roll Resolution 12-081	
		T 6S R 14W SEC 13 SEWARD MERIDIAN HM 2001078	The property does not have access to gas. No	
17357079	17357079 Kristine Holderied	HOMER CITY LIMITS	line was run on Diamond Ridge, to access this property.	
17507014	Eugene and Patricia 17507014 Mangiardi	T 6S R 14W SEC 23 SEWARD MERIDIAN HM 0760075	Lot is not developable, steep coastal bluff.	
		T 6S R 14W SEC 23 SEWARD MERIDIAN HM 0670482	Lot is not developable; steep coastal bluff.	
1/27701/	1/5/2017 Mary McCann	BAYCREST SUB LOT 49	\$6600 value from KPB tax assessor.	
17701075	17701075 Linda Drummond	T 6S R 13W SEC 17 SEWARD MERIDIAN HM 2000070 BAYVIEW GARDENS ADDN # 8 LOT 84	Gas line is across a large canyon from the buildable area of property. Gas line will have to come across orivate land to seve the lot	
Gas Line n	ot constructed to pro	Gas Line not constructed to properties - Properties excluded from assessment	ı	
17928028	17928028 David A Yenney	T 6S R 13W SEC 15 SEWARD MERIDIAN HM 0750042 TIETJEN RESUB OF TRACTS G & H TRACT G-3	Helen Circle is an undeveloped Right of Way and no gas line was constructed to these lots.	
17928026	17928026 David A Yenney	T 6S R 13W SEC 15 SEWARD MERIDIAN HM 0750042 TIETJEN RESUB OF TRACTS G & H TRACT G-1	Helen Circle is an undeveloped Right of Way and no gas line was constructed to these lots.	
17928027	17928027 David A Yenney	T 6S R 13W SEC 15 SEWARD MERIDIAN HM 0750042 TIETJEN RESUB OF TRACTS G & H TRACT G-2	Helen Circle is an undeveloped Right of Way and no gas line was constructed to these lots.	
Joshua Co 17730287 Malchoff	Joshua Cooper and Sabrina Malchoff	Joshua Cooper and Sabrina T 65 R 13W SEC 20 SEWARD MERIDIAN HM 0800054 D D.G. Court is an undeveloped right of way and Malchoff G ACRES SUB LOT 26-8	D.G. Court is an undeveloped right of way and no gas line was constructed to these lots.	
Joshua Co 17730288 Malchoff	Joshua Cooper and Sabrina Malchoff	Joshua Cooper and Sabrina T 6S R 13W SEC 20 SEWARD MERIDIAN HM 0800054 D D.G. Court is an undeveloped right of way and Malchoff G ACRES SUB LOT 26-A	D.G. Court is an undeveloped right of way and no gas line was constructed to these lots.	
17324142	17324142 Daniel and Brenda Farren	T 6S R 13W SEC 18 SEWARD MERIDIAN HM 0860023 WESTWOOD ESTATES SUB AMENDED LOT 33	Westwood Ave is not constructed in this focation and no gas line was constructed in the right of way.	
17324143	17324143 Daniel and Brenda Farren	T 6S R 13W SEC 18 SEWARD MERIDIAN HM 0860023 WESTWOOD ESTATES SUB AMENDED LOT 34	Westwood Ave is not constructed in this location and no gas line was constructed in the right of way.	
17324144	17324144 Daniel and Brenda Farren	T 6S R 13W SEC 18 SEWARD MERIDIAN HM 0860023 WESTWOOD ESTATES SUB AMENDED LOT 3S	Westwood Ave is not constructed in this focation and no gas line was constructed in the right of way.	
17913310	17913310 John Mitchell	T 6S R 13W SEC 21 SEWARD MERIDIAN HM 0610256 VIRGINIA LYN SUB LOT 49	Virginia Lynn Way is not constructed in this location and no utilites are present. No gas line was constructed.	

Page 1 of 3

September 2014 Changes to the Preliminary Assessment Roll for the Homer Natural Gas Special Assessment District

			Virginia Lynn Way is not constructed in this	
17913308	17913308 John Mitchell	I 65 K 13W SEC 21 SEWARD MERIDIAN HM 0610256 VIRGINIA LYN SUB LOT 51	location and no utilities are present. No gas	
			Meninia live Maria	
		T 65 R 13W SEC 21 SEWARD MERIDIAN HM 0610356	location and no utilities are constructed in this	
17913309	17913309 John Mitchell	VIRGINIA LYN SUB LOT 50	line was constructed.	
			Virginia Lynn Way is not constructed in this	
		T 6S R 13W SEC 21 SEWARD MERIDIAN HM 0610256	location and no utilites are present. No gas	
17913307	17913307 John Mitchell	VIRGINIA LYN SUB LOT 52	line was constructed.	
			Virginia Lynn Way is not constructed in this	
	Thomas and Debora Kerns,	Thomas and Debora Kerns, T 6S R 13W SEC 21 SEWARD MERIDIAN HM 0610256	location and no utilites are present. No gas	
17913207	17913207 Carol Sachek	VIRGINIA LYN SUB LOT 41	line was constructed.	
			Virginia Lynn Way is not constructed in this	
	Thomas and Debora Kerns,	Thomas and Debora Kerns, T 6S R 13W SEC 21 SEWARD MERIDIAN HM 0610256	location and no utililites are present. No gas	
17913208	17913208 Carol Sachek	VIRGINIA LYN SUB LOT 42	line was constructed.	
			Virginia Lynn Way is not constructed in this	A CONTRACTOR OF THE PROPERTY AND A CONTRACTOR OF THE PROPERTY
		T 6S R 13W SEC 21 SEWARD MERIDIAN HM 0610256	location and no utilites are present. No gas	
17913209	17913209 David and Susan Hanson	VIRGINIA LYN SUB LOT 43	line was constructed.	
			Virginia Lynn Way is not constructed in this	
		T 6S R 13W SEC 21 SEWARD MERIDIAN HM 0610256	location and no utilites are present. No gas	
17913210	17913210 David and Susan Hanson	VIRGINIA LYN SUB LOT 44	line was constructed.	
			Virginia Lynn Way is not constructed in this	
		T 6S R 13W SEC 21 SEWARD MERIDIAN HM 0610256	location and no utilites are present. No gas	
17913211	17913211 David and Susan Hanson	VIRGINIA LYN SUB LOT 45	line was constructed.	
,			Virginia Lynn Way is not constructed in this	
		T 6S R 13W SEC 21 SEWARD MERIDIAN HM 0610256	location and no utilites are present. No gas	
17913311	17913311 David and Susan Hanson	VIRGINIA LYN SUB LOT 48	line was constructed.	
			Virginia Lynn Way is not constructed in this	
	:		location and no utilites are present. No gas	
1/913312	1/913312 David and Susan Hanson	VIRGINIA LYN SUB LOT 47	line was constructed.	
Recorded	Recorded Platting Actions			
Vac	ation			
Parcel ID	Owner	New Legal Description	Notes	Old Parcel & Legal Description
			Two assessments for this lot. Two lots were	
		T 6S R 13W SEC 18 SEWARD MERIDIAN HM 2013047	combined into one lot after the preliminary	17324164, 17324165, Wintergreen Sub Lot 5
17324168	17324168 Atz Kilcher	WINTERGREEN SUBDIVISION 2013 REPLAT LOT 5-A-1	assessment roll was approved.	Replat Lots 5-A and 5-B
			Four assessments for this parcel. Four parcels	17348011 West Hill Sub Lot 1 Blk 1, 17502023
	Velton, Samual and	T 6S R 14W SEC 13 SEWARD MERIDIAN HM 2013035	were combined into one lot after the	Emerald Highland Estates Sub Unit 1 Lot1 Blk 1,
17348027	17348027 Jonathan Cason	WEST HILL SUBD CASON 2013 ADDN LOT 1A	preliminary assessment roll was approved.	17502037 long legal, 17502083 Long legal

September 2014 Changes to the Preliminary Assessment Roll for the Homer Natural Gas Special Assessment District

			Two assessments for this lot. Two lots were	The state of the s
17710742	17710742 David Whitmire	Glacierview Whitmire Lot 4A	assessment roll was approved.	LV10/25, LV10/30 Glacier View Sub No.3 Lots 4 & S. Block 11
		T GC B 13W CEC 15 CEWARD MEDINIAN UM 2012042	There are 1 - 1 - 1 - 1 - 1 - 1 - 1 - 1 - 1 - 1	
		SCENIC VICIN CID SCENIC CROWS ADDR NO 4 2042	THE ELECTRICAL CONTROL OF THE PROPERTY OF THE	
17074036	17074036 Hamon H-11	SEEME VIEW 308 SEEME GROVE AUDIN NO 1 2013	combined into one lot after the preliminary	Sub Scenic Grove Addn No 1 Lot 2, Lot 1 & lot 2-
2017647	Termon name	NEPLAN LOI 2-A-1	assessment roll was approved.	A Tract B
			Two assessments for this lot. Two lots were	
		T 6S R 13W SEC 20 SEWARD MERIDIAN HM 2013042	combined into one lot after the preliminary	
17720318	17720318 Melvyn Strydom	GLACIER VIEW SUB 2013 REPLAT LOT 6A-1	assessment roll was approved.	17720316, 17720317 long legals
			Two assessments for this lot. Two lots were	
			combined into one lot after the preliminary	17420313, 17420314 Rumley Collie Sub No 6
17420318	17420318 East End Mini Storage LLC	RUMLEY-COLLIE SUB SEVEN TRACT BC	assessment roil was approved.	Tracts B and C
New Lots created	eated			
Parcel ID	Owner	New Legal Description	Notes	Old Parcel & Legal Description
		T 6S R 13W SEC 21 SEWARD MERIDIAN HM 2013032	sessment for this lot. Parent parcel was	17917227 Bayveiw Sub No 3 Replat of Lots 54 &
179177230	179177230 Bruce Petska	BAY VIEW SUBD #3 2012 ADDN LOT 1-A2		55 Lot 1-A
		T 6S R 13W SEC 21 SEWARD MERIDIAN HM 2013032	One assessment for this lot. Parent parcel was	17917227 Bavvelw Sub No 3 Replat of Lots 54 &
17917729	17917729 Bruce Petska	BAY VIEW SUBD #3 2012 ADDN LOT 1-A1	split into two lots	55 Lot 1-A
		T 6S R 13W SEC 19 SEWARD MERIDIAN HM 2013044	One assessment for this lot. Parent parcel was	17512320 Harrington Heights 2009 Lot 9-A
17512323	17512323 Koegh Robert Fox Plan	HARRINGTON HEIGHTS 2013 REPLAT LOT 9-A-2	split into two lots	Block 3
		T 6S R 13W SEC 19 SEWARD MERIDIAN HM 2013044	One assessment for this lot. Parent parcel was	17512320 Harrington Heights 2009 Lot 9-A
17512322	17512322 Koegh Robert Fox Plan	HARRINGTON HEIGHTS 2013 REPLAT LOT 9-A-1		Block 3
Parcel and L	Parcel and Legal Description Changes; no change in the	; no change in the number of assessments		
Parcel ID	Owner	New Legal Description	Notes	Old Parcel & Legal Description
17712030	17712030 Point of View LLC	T 6S R 13W SEC 20 SEWARD MERDIAN HM 2013054 YAH SURE SUB 2013 LOT 1A	One assessment. No change in number of assessments. Change in property lines resulted in a new parcel number and legal description	
		T 6S R 13W SEC 20 SEWARD MERDIAN HM 2013054	1 7	
17712031	17712031 Coastal Ventures LLC	YAH SURE SUB 2013 LOT 2A	in a new parcel number and legal description	17712024 Yah Sure Sub Lot 2
17719233	17719233 Dragonfly LLC	T 6S R 13W SEC 20 SEWARD MERIDIAN HM 2013052 NILS O SVEDLUND SUB 2013 REPLAT LOT 6-A-1	One assessment. No change in number of assessments. Change in property lines resulted in a new narrel number and least description	17710225 Nije O Stadland Sub No 7 as 6.8
			One Assessment. No change in number of	
17719234	17719234 City of Homer	T 65 R 13W SEC 20 SEWARD MERIDIAN HM 2013052 NILS O SVEDLUND SUB 2013 REPLAT LOT 7-A	ulted	17719209 Long legal
			-1	

CITY OF HOMER HOMER, ALASKA City Clerk **RESOLUTION 15-005** A RESOLUTION OF THE HOMER CITY COUNCIL AMENDING THE PRELIMINARY ASSESSMENT ROLL FOR THE HOMER NATURAL GAS SPECIAL ASSESSMENT DISTRICT BY EXEMPTING CERTAIN PROPERTIES AND MAKING AMENDMENTS FOR RECORDED PROPERTY PLAT ACTIONS THROUGH JANUARY 5, 2015. WHEREAS, Council adopted Ordinance 13-02 on February 11, 2013 creating the City of Homer Natural Gas Distribution Special Assessment District; and WHEREAS, Upon adoption of Ordinance 13-02, certain properties were exempted from the special assessment district including lands that changed through a platting action recorded on or prior to January 28, 2013, and additional lands that were exempt from the district because of criteria in Resolution 12-076; and WHEREAS, Updates to the preliminary assessment roll will be presented to Council twice a year for the life of the project; and WHEREAS, Between July 28, 2014 and January 5, 2015 one additional property is exempted and lot line vacations and new lots created by platting actions are outlined on Attachment A. NOW, THEREFORE, BE IT RESOLVED that the Homer City Council hereby amends the preliminary assessment roll for the Homer Natural Gas Special Assessment District by exempting certain properties and making amendments for recorded property plat actions through January 5, 2015 as outlined on Attachment A, a copy of which is attached and incorporated herein. PASSED AND ADOPTED by the Homer City Council this 12th day of January, 2015. CITY OF HOMER MOUL EWYSE MARY E, WYTHE, MAYOR

Page 2 of 2 RESOLUTION 15-005 CITY OF HOMER

43 ATTEST:

44 45

45 46

JO JOHNSON, MMC, CITY CLERK

47 48

49 Fiscal Note: N/A

January 2015 Changes to the Preliminary Assessment Roll for the Homer Natural Gas Special Assessment District

Attachment A

New Exempt Lots	not Lots			
Cileored	, and a		Reason for Change from Preliminary	
rarcel ID	Owner		Assessment Roll Resolution 12-081	
17404013	Marvin and Paula Tretkoff	T 6S R 13W SEC 9 SEWARD MERIDIAN HM E1/2 SW1/4 17404013 Marvin and Paula Tretkoff NE1/4 PORTION S OF SKYLINE DR	Very steep lot with very limited development potential	
18103404LH1	18103404LH1 City of Homer	Former Alsska Ferry Adventure Lesco	Lease has expired, lease lot is no longer part of the KPB tax roll. Base lot still has an	
			assessment due.	
Recorded	Recorded Platting Actions			
vaca	ntion			
Parcel ID	Owner	New Legal Description	Notes	Old Parcel & Legal Description
			No tax ID number assigend as of 1/5/2015.	
			This action vacated a common property line.	17501066, 17501067 Lots 2D and 2E, Bidarka
	Tracey Knutsen	Lot 2D1 Bidarka Heights Unit 3 Knutson Replat	Two assessments are due.	Hieghts Unit 3 Inama Addition
	Courth Doning of the		No tax ID number assigend as of 1/5/2015.	17730255, Lakeseide Village Sub Amended Lot
	Health Services	Lot 128-1 Block 3 Lakeside Village Sub 2014 Replat	This action vacated a common property line. Two assessments are due.	15 Blk 3, 17730295 Lakeside Village Subd No 7
			No tax ID number assigned as of 1/5/2015	
			This action vacated a common property line.	17359402, 17359403 Lot 2 and 3 RIV 6 Barrison
	William Jarrett Jr	Lot 2A Blk 6 Bayview Gardens 2014 Addn	Two assessments are due.	Gardens Sub Addn 1
s cre	aated			
Parcel ID	Owner	New Legal Description	Notes	Old Parcel & Legal Description
4			KPB amended the tax ID of the lot based on lease information. Lease is now tied to lot 50.	
18103403	18103403 City of Homer port lot	Homer Spit Amended Lot 49	Lot 49 has a separate assessment.	
17701009	17701009 City of Homer	Barnett Sub Quiet Creek Addition 2014 Tract A2	One assessment due	17701082 Barnett Sub Quiet Creek Addn Tract A
	Compass Rose Properties		No tax ID number assigend as of 1/5/2015.	
	IIC	Lot F-1A Tietjen Sub Compass Addn	One assessment due.	17928010 Tietjen Sub Tract F-1
	Compass Rose Properties		No tax ID number assigend as of 1/5/2015.	
	נונכ	Lot F-18 Tietjen Sub Compass Addn	One assessment due.	17928010 Tietjen Sub Tract F-1
	Compass Rose Properties		No tax ID number assigend as of 1/5/2015.	
		Lot F-1C Hetjen Sub Compass Addn	One assessment due.	17928010 Tietjen Sub Tract F-1
	Kurt St. Jean	Lot 1-A2 Vineyard Estates 2014 Addn	No tax ID number assigend as of 1/5/2015. One assessment due.	17702086 Vinevard Estates Replat 2005 Lot 1-A
	Kurt St. Jean	Lot 1-A1 Vineyard Estates 2014 Addn	igend as of 1/5/2015.	17700086 Vinavard Estates Boolet 2005 Let 1 A
	Stephen Rollins	Lot 4A Forest Glen Sub Unit 2 2014 Replat	igend as of 1/5/2015.	17527003 Exect 6 los 6:4 Lists 1 2 1 2 1
				1/32/002 rolest gien sub Unit 2 Lot 4

January 2015 Changes to the Preliminary Assessment Roll for the Homer Natural Gas Special Assessment District

Attachment A

		מבי בובי ויפותים ספי	or sic notice instructed day openial Assessifient District	
	Stephen Rollins		gend as of 1/5/2015.	
		Cot 4B rolest giell oud Unit 2 2014 Replat	One assessment due.	17527002 Forest Glen Sub Unit 2 Lot 4
			No tax ID number assigend as of 1/5/2015.	
	Stephen Rollins	Lot 4C Forest Glen Sub Unit 2 2014 Replat	One assessment due.	17527002 Forest Glen Sub Unit 2 Lot 4
	_			
arcel and L	egal Description Changes;	Parcel and Legal Description Changes; no change in the number of assessments		
arcel ID	Owner		Notes	Old Parcel & Legal Description
			Shifting of common lot line. No change in	17512306 HM 0640626 Harrington Unight 6.1
17512324	17512324 Marsha Korpi	Harrington Heights 2014 Replat Lot 3A		10+3 Block 2
			ine. No change in	17512317 HM 2002066 Harrington holyhtr
17512325	17512325 Ken Bergman	Harrington Heights 2014 Replat Lot 1-A1		Bergman Addn 10+1-A RIV 2
17400034			Shifting of common lot line. No change in	
1/409031	17409031 Doug and Sandra Stark	Paradise Heights Sub 2013 Replat Lot 14B-1	number of assessments	17409024 Paradisa Haights Bash Bash Lat 14B
				TV 402024 Lal adise Heights Fair Nesdo Lot 140 i

Parcel and Parcel ID 17906109 Initiatives

17409023 Paradise Heights Park Resub Lot 14A

17906101 Mattox Sub Lot 19 excluding DOT

ROW

Shifting of common lot line. No change in

number of assessments.

Shifting of common lot line. No change in

number of assessments.

Shifting of common lot line. No change in

number of assessments.

Paradise Heights Sub 2013 Replat Lot 14A-1

Mattox Sub 2014 Lot 18-A1

Kenai Peninsula Housing

17906108 Initiatives

17409030 Doug and Sandra Stark

Kenai Peninsula Housing

Mattox Sub 2014 Lot 19-A1

19-A

17906104 Mattox Sub Birch Terrace Replat Lot

17409024 Paradise Heights Park Resub Lot 148

New Exem	npt Lots			
TTOW EXCIT			Reason for Change from Preliminary	
Parcel ID	Owner	Legal Description	Assessment Roll Resolution 12-081	
Tarcerib	OWIICI	T 6S R 13W SEC 9 SEWARD MERIDIAN HM E1/2 SW1/4	Very steep lot with very limited development	
17/0/013	Marvin and Paula Tretkoff	NE1/4 PORTION S OF SKYLINE DR	potential	
17404013	Iviai viii aiiu i auia i ietkoii	NEI/41 OKTION 3 OF SKILINE DK	Lease has expired, lease lot is no longer part of	
			the KPB tax roll. Base lot still has an	
101024041 111	City of Homer	Former Alaska Ferry Adventure Lease	assessment due.	
16103404LH1	City of Homei	Torrier Alaska Ferry Auventure Lease	assessment due.	
Recorded	Platting Actions			
Lot line vaca	Ition			
Parcel ID	Owner	New Legal Description	Notes	Old Parcel & Legal Description
			No tax ID number assigend as of 1/5/2015.	
			This action vacated a common property line.	17501066, 17501067 Lots 2D and 2E, Bidarka
	Tracey Knutsen	Lot 2D1 Bidarka Heights Unit 3 Knutson Replat	Two assessments are due.	Hieghts Unit 3 Inama Addition
	,		No tax ID number assigend as of 1/5/2015.	17730255, Lakeseide Village Sub Amended Lot
	South Peninsula Behavioral		This action vacated a common property line.	15 Blk 3, 17730295 Lakeside Village Subd No 7
	Health Services	Lot 12B-1 Block 3 Lakeside Village Sub 2014 Replat	Two assessments are due.	Lot 12B Blk 3
			No tax ID number assigend as of 1/5/2015.	
			This action vacated a common property line.	17359402, 17359403 Lot 2 and 3 Blk 6 Bayview
	William Jarrett Jr	Lot 2A Blk 6 Bayview Gardens 2014 Addn	Two assessments are due.	Gardens Sub Addn 1
New Lots cre	eated			
Parcel ID	Owner	New Legal Description	Notes	Old Parcel & Legal Description
			KPB amended the tax ID of the lot based on	
			lease information. Lease is now tied to lot 50.	
18103403	City of Homer port lot	Homer Spit Amended Lot 49	Lot 49 has a separate assessment.	
				17701082 Barnett Sub Quiet Creek Addn Tract
17701009	City of Homer	Barnett Sub Quiet Creek Addition 2014 Tract A2	One assessment due	A
	Compass Rose Properties		No tax ID number assigend as of 1/5/2015.	
	LLC	Lot F-1A Tietjen Sub Compass Addn	One assessment due.	17928010 Tietjen Sub Tract F-1
	Compass Rose Properties		No tax ID number assigend as of 1/5/2015.	
	LLC	Lot F-1B Tietjen Sub Compass Addn	One assessment due.	17928010 Tietjen Sub Tract F-1
	Compass Rose Properties		No tax ID number assigend as of 1/5/2015.	
	LLC	Lot F-1C Tietjen Sub Compass Addn	One assessment due.	17928010 Tietjen Sub Tract F-1
			No tax ID number assigend as of 1/5/2015.	
	Kurt St. Jean	Lot 1-A2 Vineyard Estates 2014 Addn	One assessment due.	17702086 Vineyard Estates Replat 2005 Lot 1-A
			No tax ID number assigend as of 1/5/2015.	
	Kurt St. Jean	Lot 1-A1 Vineyard Estates 2014 Addn	One assessment due.	17702086 Vineyard Estates Replat 2005 Lot 1-A
			No tax ID number assigend as of 1/5/2015.	
	Stephen Rollins	Lot 4A Forest Glen Sub Unit 2 2014 Replat	One assessment due.	17527002 Forest Glen Sub Unit 2 Lot 4

			·	
			No tax ID number assigend as of 1/5/2015.	
	Stephen Rollins	Lot 4B Forest Glen Sub Unit 2 2014 Replat	One assessment due.	17527002 Forest Glen Sub Unit 2 Lot 4
			No tax ID number assigend as of 1/5/2015.	
	Stephen Rollins	Lot 4C Forest Glen Sub Unit 2 2014 Replat	One assessment due.	17527002 Forest Glen Sub Unit 2 Lot 4
Parcel and	Legal Description Changes	; no change in the number of assessments		
Parcel ID	Owner	New Legal Description	Notes	Old Parcel & Legal Description
			Shifting of common lot line. No change in	17512306 HM 0640626 Harrington Heights Sub
1751232	4 Marsha Korpi	Harrington Heights 2014 Replat Lot 3A	number of assessments	Lot 3 Block 3
			Shifting of common lot line. No change in	17512317 HM 2002066 Harrington heights
1751232	5 Ken Bergman	Harrington Heights 2014 Replat Lot 1-A1	number of assessments	Bergman Addn Lot 1-A Blk 3
			51.50	
			Shifting of common lot line. No change in	
1740903	1 Doug and Sandra Stark	Paradise Heights Sub 2013 Replat Lot 14B-1	number of assessments	17409024 Paradise Heights Park Resub Lot 14B
			Shifting of common lot line. No change in	
1740903	O Doug and Sandra Stark	Paradise Heights Sub 2013 Replat Lot 14A-1	number of assessments.	17409023 Paradise Heights Park Resub Lot 14A
	Kenai Peninsula Housing		Shifting of common lot line. No change in	17906101 Mattox Sub Lot 19 excluding DOT
1790610	8 Initiatives	Mattox Sub 2014 Lot 18-A1	number of assessments.	ROW
	Kenai Peninsula Housing		Shifting of common lot line. No change in	17906104 Mattox Sub Birch Terrace Replat Lot
1790610	9 Initiatives	Mattox Sub 2014 Lot 19-A1	number of assessments.	19-A

CITY OF HOMER HOMER, ALASKA City Clerk **RESOLUTION 15-012** A RESOLUTION OF THE CITY COUNCIL OF HOMER, ALASKA, AMENDING THE PRELIMINARY ASSESSMENT ROLL FOR THE HOMER NATURAL GAS SPECIAL ASSESSMENT DISTRICT BY EXEMPTING ONE PROPERTY AND CORRECTING ERRORS IN THE ASSESSMENT ROLL. WHEREAS, Council adopted Ordinance 13-02 on February 11, 2013 creating the City of Homer Natural Gas Distribution Special Assessment District; and WHEREAS, Since the adoption of Ordinance 13-02, the Council has taken several actions to delete properties from the preliminary assessment roll that it found would not be benefited by the improvement, and to correct other errors in the preliminary assessment roll; and WHEREAS, The Council finds that it is necessary to amend the preliminary assessment roll as provided herein to exempt one property that will not be benefited by the improvement, and to correct other errors in the preliminary assessment roll. NOW, THEREFORE, BE IT RESOLVED that the City Council of Homer, Alaska, hereby amends the preliminary assessment roll for the Homer Natural Gas Special Assessment District by exempting one property and correcting other errors in the assessment roll, as shown on Attachment A, a copy of which is attached and incorporated herein. PASSED AND ADOPTED by the Homer City Council on this 9th day of March, 2015. CITY OF HOMER ATTEST: OHNSON, MMC, CITY CLERK Fiscal Note: N/A

Attachment A

March 9, 2015 Changes to the Preliminary Assessment Roll for the Homer Natural Gas Special Assessment District

Now Evennt Lots	-to-			
ואבא בצפווומר	LOUS			
Parcel ID	Owner	Legal Description	Reason for Change from Preliminary Assessment Roll Resolution 12-081	
17402412	Carol Griswold	Skyline View Sub Lot 1 Lying South of Diamond Ridge Road	Very steep lot with very limited development potential (landowner request)	
Corrections				
Parcel ID	Owner	Legal Description	Notes	Change in assessment amount/Action to be taken
			This lot is a common element in a condo	
			development and should not be assessed, per	Remove this tax ID from the assessment roll, and
1//30224	Micheal and Shila Hough	Lakeside Village Sub Amended Lot 2 Blk 1	legal council	remove assessment.
			Change in assessment amount from one full	
177310710001	The state of the s		assessment per unit, to one assesment for the	
1//310250001	Micheal and Shila Hough	T 6S R 13W SEC 20 Seward Meridian HM 2007003 KACHE building, split among the three units.	Ebuilding, split among the three units.	\$1,079.05
			Change in assessment amount from one full	
			assessment per unit, to one assesment for the	Change assessment amount from \$3,237.14 to
1//31025C002	Micheal and Shila Hough	T 6S R 13W SEC 20 Seward Meridian HM 2007003 KACHE	Meridian HM 2007003 KACHE building, split among the three units.	\$1,079.05
			Change in assessment amount from one full	_
			assessment per unit, to one assesment for the	Change assessment amount from \$3,237.14 to
17731025C003	Ken Castner	T 6S R 13W SEC 20 Seward Meridian HM 2007003 KACHE	Meridian HM 2007003 KACHE building, split among the three units.	
			Staff did not catch this error until preparing the	
			final assessment roll. This parcel was part of a	
			plat recorded in December 2012, which	
			vacated common lot lines, creating one large	
	Kenneth and Roseleen		parcel. This parcel has been elminated and	Remove this tax ID from the assessment roll, and
17419204	Moore	Former Puffin Acres Sub Lot 1 Block 1	should be removed from the assessment roll.	remove assessment.
,			The Kenai Peninsula Borough is now assessing	
			this as a boardwalk lease. The assessment	
			dictrict dos not include assessments for this	
	(Boatyard Burger		type of lease without real property attached to	type of lease without real property attached to Remove this tax ID from the assessment roll. and
17420317LH1	Restaurant)		j.	remove assessment.
			This parcel is leased, and the lease holder pays.	
			Right now there are two assessments for the	
			same piece of real estate; there should only be	same piece of real estate; there should only be Remove this tax ID from the assessment roll, and
18103425	City of Homer	CITY OF HOMER PORT INDUSTRIAL SUB NO 2 LOT 13B	1 in total. (Snug Harbor Lease)	remove assessment.
			This parcel is leased, and the lease holder pays.	
			Right now there are two assessments for the	
			same piece of real estate; there should only be	same piece of real estate; there should only be Remove this tax ID from the assessment roll, and
18103240	City of Homer	HOMER SPIT SUB NO 5 LOT 21	1 in total. (SVT Lease)	remove assessment.
			I'lls lease is no longer on the tax roll. Staff did	
	-		not catch this error until preparing the final	
			assessment roll. This was a lease inside of the	
17040770117			Homer Airport Terminal, and should not have	Remove this tax ID from the assessment roll, and
7	A bay vending		been included in the assessment district.	remove assessment.

Page 1 of 10

Attachment A

March 9, 2015 Changes to the Preliminary Assessment Roll for the Homer Natural Gas Special Assessment District

17305408	Scott Turner	T 6S R 13W SEC 9 SEWARD MERIDIAN HM 0940013 KELLY RANCH ESTATES SUB LOT 8 BLK 1	This lot does not have access to gas. It does not Remove this tax ID from the assessment roll, and have road access and is north of Bridge Creek. remove assessment.	he assessment roll, and
17305409	William Williams	T 6S R 13W SEC 9 SEWARD MERIDIAN HM 0940013 KELLY RANCH ESTATES SUB LOT 9 BLK 1	This lot does not have access to gas. it does not Remove this tax ID from the assessment roll, and have road acrees and is north of Bridge Cook	he assessment roll, and

		ALLENTION	CITY	41.00	ZIPCODE	STATE ZIPCODE COUNTRY Assessed Value Count Assessment	Count Assessme	int Corrected Legal Description
17516033C001 RANDLE NORMAN L	AN L	166 W BUNNELL AVE APT 1	HOMER	¥	60966	\$93,300.00	1 \$3,237.	T 6S R 13W SEC 19 Seward Meridian HM 0810021 BAY \$3,237.14 WATCH CONDOMINIUMS UNIT 101
17516033CO02 JOHNSON CHARLES C	LESC	PO BOX 293	HOMER	ΑK	99603	\$82,400.00	1 \$3,237.	T 6S R 13W SEC 19 Seward Meridian HM 0810021 BAY \$3,237.14 WATCH CONDOMINIUMS UNIT 102
17516033CO03 SPRAGUE FAMILY TRUST	Y TRUST	1525 CHELTEN WAY	SOUTH PASADENA	క	91030	\$82,400.00	1 \$3,237.	T 65 R 13W SEC 19 Seward Meridian HM 0810021 BAY \$3,237.14 WATCH CONDOMINIUMS UNIT 103
17516033C004 RYCKMAN ARLINE	Æ	1325 BELUGA CT	HOMER	¥	80966	\$82,400.00	1 \$3,237.	T 6S R 13W SEC 19 Seward Meridian HM 0810021 BAY \$3,237.14 WATCH CONDOMINIUMS UNIT 104
JONES JAMES T & DUKE 17516033C005 DAVID L	& DUKE	166 W BUNNELL AVE APT 9	HOMER	ΑK	80966	\$82,400.00	1 \$3,237.	T 6S R 13W SEC 19 Seward Meridian HM 0810021 BAY \$3,237.14 WATCH CONDOMINIUMS UNIT 105
17516033CO06 MORETH PATRICIA S	S AIC	PO BOX 305	HOMER	¥	80966	\$82,400.00	1 \$3,237.	T 65 R 13W SEC 19 Seward Meridian HM 0810021 BAY \$3,237.14 WATCH CONDOMINIUMS UNIT 106
17516033CO07 SPELL BENJAMIN DAVID	Y DAVID	166 W BUNNELL AVE APT 2	HOMER	AK	69603	\$92,700.00	1 \$3,237.3	T 6S R 13W SEC 19 Seward Meridian HM 0810021 \$3,237.14 BAV WATCH CONDOMINIUMS UNIT 201
BILBO RACHEL M 17516033C008 DECLARATION OF TRUST	A F TRUST	166 W BUNNELL AVE APT 4	HOMER	ΑĶ	89603	\$83,300.00	1 \$3,237.2	T 65 R 13W SEC 19 Seward Meridian HM 0810021 BAY \$3,237.14 WATCH CONDOMINIUMS UNIT 202
17516033CO09 GUTIERREZ R SCOTT	то	166 W BUNNELL AVE	HOMER	AK	69603	\$83,300.00	1 \$3,237.3	T 6S R 13W SEC 19 Seward Meridian HM 0810021 BAY \$3,237.14 WATCH CONDOMINIUMS UNIT 203
17516033C010 BARTILSON JAMES	83	166 W BUNNELL AVE # 204	HOMER	AK	80966	\$83,300.00	1 \$3,237.1	T 6S R 13W SEC 19 Seward Meridian HM 0810021 BAY \$3,237.14 WATCH CONDOMINIUMS UNIT 204
17516033CO11 SWEENEY ADRIENNE W	NNE W	135 W BUNNELL AVE	HOMER	AK	99603	\$83,300.00	1 \$3,237.1	T 6S R 13W SEC 19 Seward Meridian HM 0810021 BAY \$3,237.14 WATCH CONDOMINIUMS UNIT 205
17516033CO11 SWEENEY ALEXANDER JJF	NDERJI	135 W BUNNELL AVE	HOMER	AK	99603	\$83,300.00	1 \$3,237.1	T 6S R 13W SEC 19 Seward Meridian HM 0810021 BAY \$3,237.14 WATCH CONDOMINIUMS UNIT 205
17516033CO12 SULLIVAN FAMILY TRUST	YTRUST	70 CEDAR AVE APT 1	СОСОА ВЕАСН	۳.	32931	\$83,300.00	1 \$3,237.1	T 6S R 13W SEC 19 Seward Meridian HM 0810021 BAY \$3,237.14 WATCH CONDOMINIUMS UNIT 206
17516052CO01 INLET TRADING POST LLC	OSTLLC	106 W BUNNELL AVE	HOMER	¥	809603	\$253,400.00	1 \$3,237.1	T 6S R 13W SEC 19 Seward Meridian HM 2011002 INLET \$3,237.14 TRADING POST CONDOMINIUMS UNIT 1
17516052CO02 SAVORY LOVE LLC	U	PO BOX 2311	HOMER	AK	99603	\$55,600.00	1 \$3,237.1	T 6S R 13W SEC 19 Seward Meridian HM 2011002 INLET \$3,237.14 TRADING POST CONDOMINIUMS UNIT 2
17516056CO01 MARQUARDT KAREN A	RENA	3430 MAIN ST APT E	HOMER	AK	99603	\$124,700.00	1 \$3,237.1	T 6S R 13W SEC 19 Seward Meridian HM 2008081 CHAMBERLAIN & WATSON OLD TOWN CO TTAGES ADD \$3,237.14 AMD UNIT 1

				AND COMPANIES AND LAND	21015	TILLUNE LON	CLIY STATE ZIPCODE COUNTRY Assessed_Value Count Assessment	ount Asse	assment Corrected Legal Description
17516056C00	MEARES INVESTMENT COMPANY LIMITED 17516056CO02 PARTNERSHIP		PO BOX 9	ESTER	¥	99725	\$172,800.00	1. \$3	T 6S R 13W SEC 19 Seward Meridian HM 2008081 CHAMBERLAIN & WATSON OLD TOWN CO TTAGES ADD \$3,237.14 AMD UNIT 2
17516056C00	17516056CO03 SWEENEY ADRIENNE W		135 W BUNNELL AVE	HOMER	¥	99603	\$172,700.00	1. \$3	T 6S R 13W SEC 19 Seward Meridian HM 2008081 CHAMBERLAIN & WATSON OLD TOWN CO TTAGES ADD \$3,237.14 AMD UNIT 3
17516056C00	17516056CO03 SWEENEY ALEXANDER J Jr	1	135 W BUNNELL AVE	HOMER	¥	609663	\$172,700.00	1. \$3	T 6S R 13W SEC 19 Seward Meridian HM 2008081 CHAMBERLAIN & WATSON OLD TOWN CO TTAGES ADD \$3,237.14 AMD UNIT 3
17516056C004	17516056CO04 CLAPP JAIME LYNN		PO BOX 4034	HOMER	¥	69603	\$168,500.00	-1 \$3	T 6S R 13W SEC 19 Seward Meridian HM 2008081 CHAMBERLAIN & WATSON OLD TOWN CO TTAGES ADD \$3,237.14 AMD UNIT 4
17516056C004	17516056CO04 CLAPP KELLY		PO BOX 4034	HOMER	¥	69603	\$168,500.00	1 \$3,	T 6S R 13W SEC 19 Seward Meridian HM 2008081 CHAMBERLAIN & WATSON OLD TOWN CO TTAGES ADD \$3,237.14 AMD UNIT 4
17516056C005	17516056CO05 STEPHENS MARJORIE G		3459 MAIN ST APT 5	HOMER	¥	99603	\$140,700.00	1 \$3,	T 6S R 13W SEC 19 Seward Meridian HM 2008081 CHAMBERLAIN & WATSON OLD TOWN CO TTAGES ADD \$3,237.14 AMD UNIT 5
17516056C006	17516056CO06 MARQUARDT KURT D		2205 LINCOLN AVE	ANCHORAG	¥	99517	\$107,100.00	1 53,	T 6S R 13W SEC 19 Seward Meridian HM 2008081 CHAMBERLAIN & WATSON OLD TOWN CO TTAGES ADD \$3,237.14 AMD UNIT 6
17516056C007	17516056CO07 BOLING MICHAEL TODD		203 W PIONEER AVE STE	HOMER	¥	69603	\$174,300.00	1 \$3,2	T 6S R 13W SEC 19 Seward Meridian HM 2008081. CHAMBERLAIN & WATSON OLD TOWN CO TTAGES ADD \$3,237.14 AMD UNIT 7
17516056CO07	17516056C007 BOLING BETH		203 W PIONEER AVE STE	HOMER	¥	60966	\$174,300.00	1 \$3,2	T 6S R 13W SEC 19 Seward Meridian HM 2008081 CHAMBERLAIN & WATSON OLD TOWN CO TTAGES ADD \$3,237.14 AMD UNIT 7
7516056C008	17516056CO08 MILLER GARY		5201 E NORTHERN LIGHTS BLVD UNIT 4N	ANCHORAG	¥	99508	\$143,400.00	1 \$3,2	T 6S R 13W SEC 19 Seward Meridian HM 2008081 CHAMBERLAIN & WATSON OLD TOWN CO TTAGES ADD \$3,237.14 AMD UNIT 8
7516056C008	17516056COD8 MILLER SUSAN	9	5201 E NORTHERN LIGHTS BLVD UNIT 4N	ANCHORAG	AK	80266	\$143,400.00	1 \$3,2	T 6S R 13W SEC 19 Seward Meridian HM 2008081 CHAMBERLAIN & WATSON OLD TOWN CO TTAGES ADD \$3,237.14 AMD UNIT 8
7701082CO01	17701082CO01 NELSON TRUST THE	STEPHEN E & JANICE L NELSON TRUSTEES	PO BOX 992	PASO	5	93447	\$446,200.00	1 \$3,2	T 6S R 13W SEC 17 Seward Meridian HM 2005045 QUIET \$3,237.14 CREEK COMMUNITY PHASE 1 UN IT 702
17701082CO02	LOCKWOOD HARLOW TRUST		602 PALLADIUM DR E	JOUET		60435	\$428,600.00	1 \$3,2	T 6S R 13W SEC 17 Seward Meridian HM 2005045 QUIET \$3,237.14 CREEK COMMUNITY PHASE 1 UN IT 704

FERENTH MARY ANN 706 QUIET CREEK DR 190463 1844,700.00 18427144 184					SINIE SILVONE	STATE COUNT ASSESSED VAIUE COUNT ASSESSED	Junt Assessment Corrected Legal Description
6 FRANK WILLIAME E & GALLS FO BOX 1749 ROCKPORT TX 78381 \$443,000.00 1 \$3,237.14 5 FORRESTER FAMILY TRUST FO BOX 877 HOMER AX 59603 \$465,900.00 1 \$3,237.14 5 FORRESTER FAMILY TRUST S2A QUIET CREEK DR HOMER AX 59603 \$465,900.00 1 \$3,237.14 7 RICHARDAN GALL M S2A QUIET CREEK DR HOMER AX 59603 \$465,900.00 1 \$3,237.14 7 RICHARDAN GALL M S2A QUIET CREEK DR HOMER AX 59203 \$465,000.00 1 \$3,237.14 7 RICHARDAN GALL MACHIS DR MIRAGE CA 32270 \$465,000.00 1 \$3,237.14 7 RICHARDAN L MACHIS GROUND L AX 772 GS-6043 \$470,000.00 1 \$3,237.14 8 CREDT LWICH LA RASA USA FEDERAL PO BOX 837 GOODLAND F. 34140 \$474,300.00 1 \$3,237.14 ALASKA USA FEDERAL PO BOX 837 GOODLAND F. 34140 \$474,300.00 1 \$3,237.14 GEEDIT U	17701082CO0	3 GRIFFITH MARY ANN	706 QUIET CREEK DR# 706			\$434,700.00	T 6S R 13W SEC 17 Seward Meridian HM 2005045 QUIET \$3,237.14 CREEK COMMUNITY PHASE 1 UN IT 706
6 AMMERNAN GALM 99 603 \$440,000.00 1 \$3,237.14 5 AMMERNAN GALL M 924 QUIET CREEK DR HOMER AK 99 603 \$465,900.00 1 \$3,237.14 7 TRUST TRUST 119 MISSION HILLS DR HOMER AK 99 603 \$465,000.00 1 \$3,237.14 7 TRUST TRUST 119 MISSION HILLS DR HOMER AK 99 603 \$465,000.00 1 \$3,237.14 7 TRUST TRUST 119 MISSION HILLS DR HOMER AK 99 603 \$465,000.00 1 \$3,237.14 7 TRUST TRUST 7 7526-0043 \$470,300.00 1 \$3,237.14 \$470,300.00 1 \$3,237.14 7 MATHERSHIP RANCH BLVD N RANCH RAND RANCH RAND RANCH RAND \$474,300.00 1 \$3,237.14 6 FULER DAVID L PO BOX 837 GOODLAND FL 34140 \$474,300.00 1 \$3,237.14 8 EERY TRUST FO BOX 837 GOODLAND FL 34140 \$474,300.00 1 \$3,237.14 8 GEBT UNION F 34140 \$474,300.00 1 \$3,237.14 ALASK U USA FEDERAL	17701082CO0	4 FRANK WILLIAM E & GAIL S	PO BOX 1749			\$432,800.00	T 6S R 13W SEC 17 Seward Meridian HM 2005045 QUIET \$3,237.14 CREEK COMMUNITY PHASE 1 UN IT 708
S AMMERMAN ROBERT L 924 QUIET CREEK DR HOMER AK 99603 \$465,900.00 1 \$3,237.14 NROBA LEO & BEYERLEY 119 MISSION HILLS DR HOMER AK 99603 \$465,000.00 1 \$3,237.14 1 FUNST 119 MISSION HILLS DR RANCHO CA 92270 \$466,100.00 1 \$3,237.14 1 FULLE FERMAL NATIONAL MORTG PO BOX 650043 DALLAS TX 77526-0043 \$470,300.00 1 \$3,237.14 NEAL FAMILY LIMITED SB00 LAKEWOOD LAKEWOOD ARACH BLUD N RANCH BLUD N RANCH BLUD N \$450,000.00 1 \$3,237.14 DAVIDHIZAR FAMILY TRUST 511 KNOLL CIR SOLDOTNA AK 99669 \$469,600.00 1 \$3,237.14 FULLER DAVID L PO BOX 837 GOODLAND FL 34,40 \$474,300.00 1 \$3,237.14 CREDIT UNION ALASKA USA FEDERAL 4000 CREDIT UNION DR E A 99503 \$476,300.00 1 \$3,237.14 GREDT UNION ALASKA USA FEDERAL 4000 CREDIT UNION DR E A 99503 \$454,700.00 1 \$3,237.14 ZATZ DANIEL	7701082CO0	5 FORRESTER FAMILY TRUST	PO BOX 371			\$440,000.00	T 6S R 13W SEC 17 Seward Meridian HM 2005045 QUIET \$3,237.14 CREEK COMMUNITY PHASE 1 UN IT 710
NICOTAL EO & BEYFRLEY 119 MISSION HILLS DR HOMER AK 99603 5465,000.00 1 53,237.14	7701082CO0	6 AMMERMAN ROBERT L	924 QUIET CREEK DR			\$465,900.00	T 6S R 13W SEC 17 Seward Meridian HM 2006075 QUIET \$3,237.14 CREEK COMMUNITY LLC PHASE 2 UNIT 924
NEALER LAMINONALEO & BEVERLEY 119 MISSION HILLS OR MIRAGE CA 92270 \$466,100.00 1 \$3,237.14	7701082CO0	5 AMMERMAN GAIL M	924 QUIET CREEK DR			\$465,900.00	T 6S R 13W SEC 17 Seward Meridian HM 2006075 QUIET \$3,237.14 CREEK COMMUNITY LLC PHASE 2 UNIT 924
NEAL FAMILY LIMITED S800 LAKEWOOD LAKEWOOD S422,000.00 S3,237.14	701082C00;	NIKORA LEO & BEVERLEY 7 TRUST	119 MISSION HILLS DR			\$466,100.00	T 6S R 13W SEC 17 Seward Meridian HM 2006075 QUIET \$3,237.14 CREEK COMMUNITY LLC PHASE 2 UNIT 926
DAVIDHIZAR FAMILY TRUST SANCH BLVD N RANCH FL 34240 \$452,000.00 1 \$3,237.14	701082CO08	3 FEDERAL NATIONAL MORTG	PO BOX 650043			\$470,300.00	T 6S R 13W SEC 17 Seward Meridian HM 2006075 QUIET \$3,237.14 CREEK COMMUNITY LLC PHASE 2 UNIT 928
FULLER DAVID HIZAR FAMILY TRUST S11 KNOLL CIR SOLDOTNA AK 99669 \$469,600.00 1 \$3,237.14	701082CO05	NEAL FAMILY LIMITED PARTNERSHIP	S800 LAKEWOOD RANCH BLVD N	0		\$452,000.00	T 6S R 13W SEC 17 Seward Meridian HM 2006075 QUIET \$3,237.14 CREEK COMMUNITY ILC PHASE 2 UNIT 930
FULLER DAVID L PO BOX 837 GOODLAND FL 34140 \$474,300.00 1 \$3,237.14 FULLER JOAN A PO BOX 837 GOODLAND FL 34140 \$474,300.00 1 \$3,237.14 ALASKA USA FEDERAL 4000 CREDIT UNION DR E AK 99503 \$475,100.00 1 \$3,237.14 BEERY TRUST PO BOX 195 EXETER CA 93221 \$473,800.00 1 \$3,237.14 ALASKA USA FEDERAL 4000 CREDIT UNION DR E AK 99503 \$454,700.00 1 \$3,237.14 ALASKA USA FEDERAL 4000 CREDIT UNION DR E AK 99503 \$459,200.00 1 \$3,237.14 ZATZ DANIEL 3430 MAIN ST STE C HOMER AK 99603 \$126,200.00 1 \$3,237.14	701082CO10	DAVIDHIZAR FAMILY TRUST	511 KNOLL CIR	SOLDOTNA		\$469,600.00	T 6S R 13W SEC 17 Seward Meridian HM 2006075 QUIET \$3,237.14 CREEK COMMUNITY LLC PHASE 2 UNIT 932
FULLER JOAN A PO BOX 837 GOODLAND FL 34140 \$474,300.00 1 \$3,237,144 ALASKA USA FEDERAL ANCHORAG ANCHORAG \$9503 \$476,100.00 1 \$3,237,144 BEERY TRUST PO BOX 195 EXETER CA 99503 \$473,800.00 1 \$3,237,144 ALASKA USA FEDERAL AO00 CREDIT UNION DR E AK 99503 \$454,700.00 1 \$3,237,144 ALASKA USA FEDERAL ANCHORAG ANCHORAG S454,700.00 1 \$3,237,144 ALASKA USA FEDERAL ANCHORAG ANCHORAG S469,200.00 1 \$3,237,144 CREDIT UNION ANCHORAG BASON \$469,200.00 1 \$3,237,144 ZATZ DANIEL ANGO CREDIT UNION DR ANGON ANGON 1 \$3,237,144 ANGON ANGON ANGON ANGON ANGON ANGON 1 \$3,237,144	701082CO11	FULLER DAVID L	PO BOX 837	GOODLAND FI		\$474,300.00	T 6S R 13W SEC 17 Seward Meridian HM 2007088 QUIET \$3,237.14 CREEK COMMUNITY LLC PHASE 3 UNIT 812
ALASKA USA FEDERAL ANCHORAG ANCHORAG S9503 \$476,100.00 1 \$3,237.14 BEERY TRUST PO BOX 195 EXETER CA 93221 \$473,800.00 1 \$3,237.14 ALASKA USA FEDERAL CREDIT UNION ANCHORAG ANCHORAG \$454,700.00 1 \$3,237.14 ALASKA USA FEDERAL CREDIT UNION ANCHORAG ANCHORAG \$469,200.00 1 \$3,237.14 ZATZ DANIEL 3430 MAIN ST STE C HOMER AK 99603 \$126,200.00 1 \$3,237.14	701082CO11	FULLER JOAN A	PO BOX 837	GOODLAND FI		\$474,300.00	T 6S R 13W SEC 17 Seward Meridian HM 2007088 QUIET \$3,237.14 CREEK COMMUNITY LLC PHASE 3 UNIT 812
ALASKA USA FEDERAL ALOGO CREDIT UNION DR E AK 99503 \$469,200.00 I \$3,237.14 ALASKA USA FEDERAL ALOGO CREDIT UNION DR E AK 99503 \$126,200.00 I \$3,237.14 ALASKA USA FEDERAL ALOGO CREDIT UNION DR E AK 99503 \$126,200.00 I \$3,237.14	701082CO12		4000 CREDIT UNION DR	ANCHORAG		\$476,100.00	T 6S R 13W SEC 17 Seward Meridian HM 2007088 QUIET \$3,237.14 CREEK COMMUNITY LLC PHASE 3 UNIT 814
ALASKA USA FEDERAL ANCHORAG ANCHORAG \$454,700.00 1 \$3,237.14 ALASKA USA FEDERAL ANCHORAG ANCHORAG \$469,200.00 1 \$3,237.14 CREDIT UNION ANCHORAG AK 99503 \$469,200.00 1 \$3,237.14 ZATZ DANIEL 3430 MAIN ST STE C HOMER AK 99603 \$126,200.00 1 \$3,237.14	701082CO13	BEERY TRUST	PO BOX 195			\$473,800.00	T 6S R 13W SEC 17 Seward Meridian HM 2009011 QUIET \$3,237.14 CREEK COMMUNITY LLC PHASE 4 AMENDED UNIT 816
ALASKA USA FEDERAL ANCHORAG ANCHORAG SAG9,200.00 1 \$3,237.14 CREDIT UNION A 4000 CREDIT UNION DR E AK 99503 \$469,200.00 1 \$3,237.14 ZATZ DANIEL 3430 MAIN ST STE C HOMER AK 99603 \$126,200.00 1 \$3,237.14 NORTH GULF OCEANIC 1 1 1 1 1 1	701082CO14		4000 CREDIT UNION DR	NCHORAG		\$454,700.00	T 6S R 13W SEC 17 Seward Meridian HM 2009011 QUIET \$3,237.14 CREEK COMMUNITY LLC PHASE 4 AMENDED UNIT 818
ZATZ DANIEL 3430 MAIN ST STE C HOMER AK 99603 \$126,200.00 1 \$3,237.14 NORTH GULF OCEANIC 1 \$3,237.14 \$3,237.14	101082CO15	ALASKA USA FEDERAL CREDIT UNION	4000 CREDIT UNION DR	NCHORAG		\$469,200.00	T 6S R 13W SEC 17 Seward Meridian HM 2009011 QUIET \$3,237.14 CREEK COMMUNITY LLC PHASE 4 AMENDED UNIT 820
NORTH GULF OCEANIC	16108CO01	ZATZ DANIEL	3430 MAIN ST STE C	OMER		\$126,200.00	T 6S R 13W SEC 20 Seward Meridian HM 2002010 OLD 1 \$3,237.14 TOWN PROFESSIONAL CENTER UNI T 1
17716108C002 SOCIETY 3430 MAIN \$T STE B1 HOMER AK 99603 \$126,000.00 1 \$3,237.14 T	16108CO02		3430 MAIN ST STE B1			\$126,000.00	T 6S R 13W SEC 20 Seward Meridian HM 2002010 OLD 1 \$3,237.14 TOWN PROFESSIONAL CENTER UNIT 2

			AUTOMORPHICAL STREET	W. O. W. C. C.	CANADA CONTRACTOR CONT	THE COURT WASHINGTON AND THE COURT ASSESSMENT		
7716108COO	17716108CO03 SEA GLO LLC	212 LEE DR	HOMER	¥	99603	\$155,300.00	1 \$3,237.1	T 6S R 13W SEC 20 Seward Meridian HM 2002010 OLD \$3,237.14 TOWN PROFESSIONAL CENTER UNI T 3
7716108CO0	17716108CO04 POSO ANNE M	PO BOX 1133	HOMER	¥	89603	\$151,500.00	1 \$3,237.1	T 6S R 13W SEC 20 Seward Meridian HM 2002010 OLD \$3,237.14 TOWN PROFESSIONAL CENTER UNI T 4
17716108CO05		27712 N DESIERTO DR	RIO VERDE	¥	85263	\$170,400.00	1 \$3,237.1	T 6S R 13W SEC 20 Seward Meridian HM 2002010 OLD \$3,237.14 TOWN PROFESSIONAL CENTER UNI T 5
7727051CO0	17727051C001 WATSON JENNIFER	360 E INTERNATIONAL AIRPORT RD APT 1	ANCHORAG E	¥	99518	\$254,100.00	1 \$3,237.1	T 6S R 13W SEC 17 Seward SW HM 2006047 MOUNTAIN \$3,237.14 VIEW CONDOMINIUMS WEST PHASE 2 UNIT 1
727051C00	17727051CO01 WATSON BRIAN	360 E INTERNATIONAL AIRPORT RD APT 1	ANCHORAG	¥	99518	\$254,100.00	1 \$3,237.1	T 6S R 13W SEC 17 Seward SW HM 2006047 MOUNTAIN \$3,237.14 VIEW CONDOMINIUMS WEST PHASE 2 UNIT 1
727051C002	17727051CO02 WALDVOGEL ETHAN R	159 MOUNTAIN VIEW DR UNIT B	HOMER	ΑK	£0966	\$254,300.00	1 \$3,237.1	T 6S R 13W SEC 17 Seward SW HM 2006047 MOUNTAIN \$3,237.14 VIEW CONDOMINIUMS WEST PHASE 2 UNIT 2
727052C001	LAFOND PAUL P 17727052COO1 REVOCABLE TRUST #2	171A MOUNTAIN VIEW DR	HOMER	AK	£0966	\$254,000.00	1 \$3,237.1	T 6S R 13W SEC 17 Seward Meridian HM 2005024 \$3,237.14 MOUNTAIN VIEW CONDOMINIUMS WEST PHASE 1 UNIT 1
727052C002	17727052C002 ANDERSON CYNTHIA LYNN	171 MOUNTAIN VIEW DR#B	HOMER	AK	80966	\$257,600.00	1 \$3,237.1	T 6S R 13W SEC 17 Seward Meridian HM 2005024 \$3,237.14 MOUNTAIN VIEW CONDOMINIUMS WEST PHASE 1 UNIT 2
727052C002	17727052CO02 ANDERSON DAVID NELS	171 MOUNTAIN VIEW DR#B	HOMER	AK	809663	\$257,600.00	1 \$3,237.1	T 6S R 13W SEC 17 Seward Meridian HM 2005024 \$3,237.14 MOUNTAIN VIEW CONDOMINIUMS WEST PHASE 1 UNIT 2
727066CO01	17727066C001 WILD REGULA	A 4611 JUNEAU ST APT 21 E	ANCHORAG E	AK	99503	\$147,300.00	1 \$3,237.1	T 6S R 13W SEC 17 Seward Meridian HM 2007036 HIGH \$3,237.14 TIDE CONDOMINIUMS UNIT 1
17727066C002	KONDAK DOUGLAS J & MARGARIDA V	PO BOX 113	HOMER	AK	80966	\$147,300.00	1 \$3,237.1	T 6S R 13W SEC 17 Seward Meridian HM 2007036 HIGH \$3,237.14 TIDE CONDOMINIUMS UNIT 2
727066CO03	17727066C003 LAVRAKAS JAMES EDWARD	PO BOX 1459	HOMER	¥	99603	\$166,700.00	1 \$3,237.1	T 6S R 13W SEC 17 Seward Meridian HM 2007036 HIGH \$3,237.14 TIDE CONDOMINIUMS UNIT 3
727066CO03	17727066CO03 LAVRAKAS RUTH ANN	PO BOX 1459	HOMER	¥	809663	\$166,700.00	1 \$3,237.1	T 6S R 13W SEC 17 Seward Meridian HM 2007036 HIGH \$3,237.14 TIDE CONDOMINIUMS UNIT 3
727066CO04	KONDAK DOUGLAS J & 17727066C004 MARGARIDA V	PO BOX 113	HOMER	¥	89603	\$166,700.00	1 \$3,237.1	T 6S R 13W SEC 17 Seward Meridian HM 2007036 HIGH \$3,237.14 TIDE CONDOMINIUMS UNIT 4
730124CO01	17730124CO01 PIETSCH JOEL	PO BOX 392	HOMER	AK	99603	\$147,400.00	1 \$3,237.1	T 6S R 13W SEC 20 Seward Meridian HM 0790140 BELUGA \$3,237.14 PROFESSIONAL CENTER CONDO MINIUMS UNIT 1
730124CO01	17730124C001 PIETSCH TIA	PO BOX 392	HOMER	ΑK	80966	\$147,400.00	1 \$3,237.1	T 6S R 13W SEC 20 Seward Meridian HM 0790140 BELUGA \$3,237.14 PROFESSIONAL CENTER CONDO MINIUMS UNIT 1
17730124C002	PIETSCH JOEL DAVID & TIA SYLANCE	PO BOX 392	HOMER	AK	80966	\$144,300.00	1 \$3.237.1	T 6S R 13W SEC 20 Seward Meridian HM 0790140 BELUGA

		THE PROPERTY OF THE PARTY OF TH	5 C C C C C C C C C C C C C C C C C C C	SIAIC	CIPCUDE LO	UIT SIAIE ZIPCODE COUNTRY Assessed Value Count Assessment	e Count Assessme	Int Corrected Legal Description
7730124CO03	ANVIL CREEK INVESTMENT 17730124CO03 COMPANY LLC	PO BOX 2882	KENAI	¥	99611	\$161,200.00	0 1 \$3,237.	T 6S R 13W S PROFESSION
SPR 17730124C004 INC	SPROUT FAMILY SERVICES INC	3691 BEN WALTERS LN STE 4	HOMER	¥	89603	\$132,200.00		T 6S R 13W SEC 20 Seward Meridian HM 0790140 BELUGA \$3,237.14 PROFESSIONAL CENTER CONDO MINIUMS UNIT 4
17902090CO1	GARDENER BROOK	1876 TRITON CT UNIT B	HOMER	¥	99603	\$134,400.00	-	T 6S R 13W SEC 16 Seward Meridian HM 2007095 TRITON \$3,237.14 COURT CONDOMINIUMS UNIT 1
17902090CO1	GARDENER DANIEL M Jr	1876 TRITON CT UNIT B	HOMER	¥	99603	\$134,400.00		T 6S R 13W SEC 16 Seward Meridian HM 2007095 TRITON \$3,237.14 COURT CONDOMINIUMS UNIT 1
17902090C02	TYLER CHRISTY R	PO BOX 3668	HOMER	Ą	99603	\$138,100.00	н	T 6S R 13W SEC 16 Seward Meridian HM 2007095 TRITON \$3,237.14 COURT CONDOMINIUMS UNIT 2
17902090C02	TYLER JEFFREY J	PO BOX 3668	HOMER	ΑK	99603	\$138,100.00		T 6S R 13W SEC 16 Seward Meridian HM 2007095 TRITON \$3,237.14 COURT CONDOMINIUMS UNIT 2
17915047C01	IRELAND COLETTE P	PO BOX 3464	HOMER	AK	80966	\$194,300.00		T 6S R 13W SEC 22 Seward Meridian HM 2008015 \$3,237.14 KACHEMAK BAY CONDOMINIUMS UNIT 13A-1
17915047C02	IRELAND COLETTE P	PO BOX 3464	HOMER	¥	99603	\$200,200.00	Н	T 6S R 13W SEC 22 Seward Meridian HM 2008015 \$3,237.14 KACHEMAK BAY CONDOMINIUMS UNIT 13A-2
918113C001	17918113CO01 ARNOLD PATRICIA ANN	3479 CANDINGS SI API	HOMER	AK	99603	\$85,600.00	н	T 6S R 13W SEC 21 Seward Meridian HM 0800088 THE 53,237.14 LANDINGS CONDOMINIUMS UNIT 01
17918113C002	MERSHON CHRISTY L BUZUNIS GARY R &	PO BOX 1677	HOMER	AK	99603	\$91,500.00	-	T 6S R 13W SEC 21 Seward Meridian HM 0800088 THE \$3,237.14 LANDINGS CONDOMINIUMS UNIT 02
LOUELL 17918113CO03 TRUST	LOUELLA FAMILY 2002 TRUST	PO BOX 39376	NINICHIK	¥	99639	\$24,000.00	· · · · ·	T 6S R 13W SEC 21 Seward Meridian HM 0800088 THE \$3,237.14 LANDINGS CONDOMINIUMS UNIT 03
918113C004	17918113C004 MANUEL MARY H	6721 CROOKED TREE DR	ANCHORAG	¥	99507	\$23,200.00		T 65 R 13W SEC 21 Seward Meridian HM 0800088 THE 53,237.14 LANDINGS CONDOMINIUMS UNIT 04
918113C005	17918113C005 MARTIN BRITTNEY R	PO BOX 604	HOMER	AK	99603	\$45,700.00	H	T 6S R 13W SEC 21 Seward Meridian HM 0800088 THE \$3,237.14 LANDINGS CONDOMINIUMS UNIT 05
918113C005	17918113C005 MARTIN JEROMY S BUZUNIS GARY R &	PO BOX 604	HOMER	AK	609663	\$45,700.00	A	T 6S R 13W SEC 21 Seward Meridian HM 0800088 THE \$3,237.14 LANDINGS CONDOMINIUMS UNIT 05
17918113C006	LOUELLA FAMILY 2002 TRUST MARITIME HELICOPTERS	PO BOX 39376	NINICHIK	¥	68966	\$77,400.00		T 6S R 13W SEC 21 Seward Meridian HM 0800088 THE \$3,237.14 LANDINGS CONDOMINIUMS UNIT 06
17918113C007	INC	3520 FAA RD	HOMER	AK	80966	\$85,700.00	H	T 6S R 13W SEC 21 Seward Meridian HM 0800088 THE \$3,237.14 LANDINGS CONDOMINIUMS UNIT 07
17918113CO08 MDIC LLC	MDIC LLC	PO BOX 615	HOMER	AK	80966	\$91,300.00	۲,	T 6S R 13W SEC 21 Seward Meridian HM 0800088 THE \$3,237.14 LANDINGS CONDOMINIUMS UNIT 08
17918113C009 WALTON INDY	WALTON INDY	38725 GAVIN CIR	SOLDOTNA	AK	69966	\$87,100.00	, ⁴⁴	T 65 R 13W SEC 21 Seward Meridian HM 0800088 THE \$3,237.14 LANDINGS CONDOMINIUMS UNIT 21
918113C009	17918113C009 WALTON STEPHANIE	38725 GAVIN CIR	SOLDOTNA	AK	69966	\$87,100.00	п	T 6S R 13W SEC 21 Seward Meridian HM 0800088 THE \$3,237.14 LANDINGS CONDOMINIUMS UNIT 21
918113C010	17918113C010 CLARK LIEU THI VO	226 DELTA DR	MANDEVILL	4	70448	\$90,800.00	н	T 6S R 13W SEC 21 Seward Meridian HM 0800088 THE \$3,237.14 LANDINGS CONDOMINIUMS UNIT 22
918113C010	17918113C010 CLARK TRAVIS P	226 DELTA DR	MANDEVILL	4	20448	00 000 000	٠,	T 6S R 13W SEC 21 Seward Meridian HM 0800088 THE

The Box 39376 Ninilchik AK 99639 \$22,400.00 1	Parcel_ID		ATTENTION ADDRESS	CITY	STATE	ZIPCODE	COUNTRY	Assessed Value	Dunt Assessment	of December
DEVAREY MICHAEL 484 KLONDIKE AVE HOMER AK 99603 \$21,900.00 1 2 DEVAREY MACHAEL 484 KLONDIKE AVE HOMER AK 99603 \$21,900.00 1 3 SCHIPPER LUKE M 11888 DRAKE RD LANSING IA \$2151 \$47,200.00 1 4 ALSKA SHOW FRUST PO BOX 4103 HOMER AK 99603 \$51,000.00 1 5 KLASEN SHOW FRUST PO BOX 4103 HOMER AK 99603 \$51,000.00 1 6 KLASEN SHOW FRUST PO BOX 1845 HOMER AK 99603 \$51,000.00 1 MESHLOS PO BOX 2214 HOMER AK 99603 \$115,000.00 1 MESHLOS PO BOX 1845 HOMER AK 99603 \$115,000.00 1 MESHLOS PO BOX 1845 HOMER AK 99603 \$115,500.00 1 MIRMAN BONALD JACK PO BOX 2204 HOMER AK 99603 \$115,500.00 1 SHRINGER AMY A PO BOX 8205 HOMER <td>17918113C011</td> <td>BUZUNIS GARY R & LOUELLA FAMILY 2002 TRUST</td> <td>PO BOX 39376</td> <td>NIN IN</td> <td>*</td> <td>00000</td> <td></td> <td>200</td> <td>T 6S R 13W SE</td> <td>eridian HM 0800088 THE</td>	17918113C011	BUZUNIS GARY R & LOUELLA FAMILY 2002 TRUST	PO BOX 39376	NIN IN	*	00000		200	T 6S R 13W SE	eridian HM 0800088 THE
2 DEVANEY MICHAEL L 484 ALONDIKE AVE HOMER HOMER HOMER AK 99603 \$21,900.00 1 2 DEVANEY KAREN S 484 ALONDIKE AVE HOMER HOMER HOMER AK 99603 \$21,900.00 1 ALASKA SHOW TRUST PO BOX 4103 HOMER HOMER AK 99603 \$55,100.00 1 ALASKA SHOW TRUST PO BOX 4103 HOMER HOMER AK 99603 \$55,100.00 1 5 KLABEN SUZANINE 325 DOLCHOK LIN KENALA S9611 \$55,100.00 1 6 KLABEN SUZANINE 325 DOLCHOK LIN KENALA MA 99603 \$51,700.00 1 6 KLABEN SUZANINE 325 DOLCHOK LIN KENAL MA 99603 \$51,700.00 1 6 KLABEN OLOHOR LIN KENAL HOMER AK 99603 \$5135,000.00 1 6 MEMAN NACH OLOHOR LIN PO BOX 2214 HOMER AK 99603 \$5135,000.00 1 6 MIEMAN RONALD JACK PO BOX 2214 HOMER AK 99603 \$5135,000.00 1 6 HARDINGE	4		0/665 YOU OL	NINICHIK	AK	99639		\$22,400.00	\$3,237.14	UNIT 23
DEVANEY KAREN S 484 KLONDIKE AVE HOMER AK 99603 \$21,900.00 1 1 ALASKA SHOW TRUST FO BOX 4103 HOMER AK 99603 \$87,200.00 1 1 ALASKA SHOW TRUST FO BOX 4103 HOMER AK 99603 \$87,200.00 1 1 ALASKA SHOW TRUST FO BOX 4103 HOMER AK 99603 \$85,100.00 1 1 ALASKA SHOW TRUST FO BOX 2637 HOMER AK 99603 \$85,100.00 1 1 ALASKA SHOW TRUST FO BOX 2637 HOMER AK 99603 \$102,700.00 1 MEISHON JOSHUA K & PO BOX 2637 HOMER AK 99603 \$102,200.00 1 MEISHON JOSHUA K & PO BOX 2637 HOMER AK 99603 \$102,200.00 1 MEISHON JOSHUA K & PO BOX 2636 HOMER AK 99603 \$102,200.00 1 MEISHON JOSHUA K & PO BOX 2636 HOMER AK 99603 \$133,000.00 1 MICHANA BONERTHIS JAGU GARRA ANY A PO BOX 266 HOMER	7918113C012	DEVANEY MICHAEL L	484 KLONDIKE AVE	HOMER	ΑK	60966		\$21,900.00	T 6S R 13W SEC 21 Seward Meridian HM 0800088 THE 53,237.14 LANDINGS CONDOMINIUMS UNIT 24	eridian HM 0800088 THE UNIT 24
S COLIPPER LUKE M 158B DRAKE RD LANSING IA 52151 \$47,200.00 1 A ALASEA SNOW TRUST PO BOX 4103 HOMER AK 99603 \$85,100.00 1 5 KLABEN PAUL E 325 DOLCHOK LN KENAL AK 99603 \$85,100.00 1 6 KLABEN PAUL E 325 DOLCHOK LN KENAL AK 99603 \$85,100.00 1 6 MARISHON JOSHULA K & LOS E PERROPTISKY RO BOX 2637 HOMER AK 99603 \$102,700.00 1 MISHAN NANCY PO BOX 2637 HOMER AK 99603 \$102,300.00 1 NIEMAN RONALD JACK PO BOX 2214 HOMER AK 99603 \$1135,900.00 1 NIEMAN RONALD JACK PO BOX 265 HOMER AK 99603 \$1135,000.00 1 NIEMAN RONALD JACK PO BOX 69 HOMER AK 99603 \$1135,000.00 1 SHINGER AMY PO BOX 69 HOMER AK 99603 \$1135,000.00 1 SHINGER AMY PO BOX	7918113C012	DEVANEY KAREN S	484 KLONDIKE AVE	HOMER	ΑK	80966		\$21,900.00	T 6S R 13W SEC 21 Seward Meridian HM 0800088 THE 53,237.14 LANDINGS CONDOMINIUMS UNIT 24	eridian HM 0800088 THE
ALASKA SNOW TRUST	7918113C013	SCHIPPER LUKE M	1588 DRAKE RD	LANSING	⊴	52151	7 - 0. 0. 0. 0. 0. 0. 0. 0. 0. 0. 0. 0. 0.	\$47,200.00		eridian HM 0800088 THE
KLABEN PAULE 325 DOLCHOK LN KENAL AK 99611 \$88,100.00 1 SMABEN SUZANNE 335 DOLCHOK LN KENAL 99611 \$85,100.00 1 SMATH B RUSSELL RD STE 43 RENTON WA 99638 \$92,700.00 1 MEISHON JOSHUA K & PO BOX 2214 HOMER AK 99638 \$102,700.00 1 MEISHON JOSHUA K & PO BOX 2214 HOMER AK 99603 \$103,100.00 1 NIEMAN NANCY PO BOX 2214 HOMER AK 99603 \$1135,900.00 1 NIEMAN RONALD JACK PO BOX 220 HOMER AK 99603 \$1135,900.00 1 NIEMAN RONALD JACK PO BOX 220 HOMER AK 99603 \$1135,000.00 1 NIEMAN RONALD JACK PO BOX 69 HOMER AK 99603 \$1135,000.00 1 JUNNG TRUST PO BOX 69 HOMER AK 99603 \$1135,000.00 1 SHRINGER AMY A PO BOX 855 HOMER AK 99603	918113C014	ALASKA SNOW TRUST	PO BOX 4103	HOMER	AK	99603		\$87.200.00		eridian HM 0800088 THE
SAMERH SUZANNE 325 DOLCHOK LIN KENAI AK 99611 585,100.00 1 14201 SE PETROVITSKY KENTON WA 99633 5102,700.00 1 14201 SE PETROVITSKY KENTON WA 99633 5102,700.00 1 1 1 1 1 1 1 1 1	918113C015	KLABEN PAUL E	325 DOLCHOK LN	KENAI	¥	99611		\$85,100.00	1	eridian HM 0800088 THE
MERSHON JOSHUA K & PO BOX 2637 HOMER AK 99603 \$102,700.00 1 MERSHON JOSHUA K & PO BOX 2214 HOMER AK 99603 \$102,700.00 1 MESILLE C PO BOX 2214 HOMER AK 99603 \$103,100.00 1 MIEMAN NONALD JACK PO BOX 1845 HOMER AK 99603 \$103,100.00 1 MIEMAN RONALD JACK PO BOX 1845 HOMER AK 99603 \$1155,500.00 1 MIEMAN RONALD JACK PO BOX 1845 HOMER AK 99603 \$1155,500.00 1 MIEMAN RONALD JACK PO BOX 1845 HOMER AK 99603 \$1155,500.00 1 MIEMAN RONALD JACK PO BOX 1845 HOMER AK 99603 \$1155,000.00 1 MICK DONALD D & DIANE J665 BOB ATWOOD CIR E AK 99603 \$1135,000.00 1 SHOLTON RITA N	918113C015	KLABEN SUZANNE	325 DOLCHOK LN	KENAI	¥	99611		\$85,100.00	1	eridian HM 0800088 THE
MERSHON JOSHUA K & PO BOX 2637 HOMER HOMER AK POBGO 39603 \$102,700.00 1 NIEMAN NANCY PO BOX 2214 HOMER AK POBGO 39603 \$102,700.00 1 NIEMAN NANCY PO BOX 1845 HOMER AK POBGO \$100,00 1 OATES ROBERT PO BOX 520 HOMER AK POBGO \$153,00.00 1 NIEMAN RONALD JACK PO BOX 1845 HOMER AK POBGO \$155,500.00 1 NIEMAN RONALD JACK PO BOX 1845 HOMER AK POBGO \$155,500.00 1 NIEMAN RONALD D. & DIANE F 1363 BAY AVE APT 3 HOMER AK POBGO \$155,500.00 1 SHOLTON RITA N 1665 BOB ATWOOD CIR E AK POBGO \$138,000.00 1 SPRINGER AMY A PO BOX 2765 HOMER AK POBGO \$138,000.00 1 HOGGON MARIENA R PO BOX 2765 HOMER AK POBGO \$141,000.00 1 MICKS JOHN E & KLIMOW 141,000 RM ROPERTIES AK POBGO 1 SUSAN S 1441,000 RM ROPERTIES AK POBGO 1 SHANDOR CIR R AK POBGO 1 2	918113C016	SMITH B RUSSELL	14201 SE PETROVITSKY RD STE A3	RENTON	WA	98058		\$42 700 00	ì	eridian HM 0800088 THE
NIEMAN NANCY	918113C017	MESILLE C	PO BOX 2637	HOMER	¥	80966	ĺ	\$102,700.00		eridian HM 0800088 THE
OATES ROBERT PO BOX 1845 HOMER AK 99603 \$102,300.00 1 OATES ROBERT PO BOX 220 HOMER AK 99603 \$135,500.00 1 WICK DONALD D. & DIANE F 1363 BAY AVE APT 3 HOMER AK 99603 \$155,500.00 1 WICK DONALD D. & DIANE F 1363 BAY AVE APT 3 HOMER AK 99603 \$155,500.00 1 HARDING MARY ANN PO BOX 69 HOMER AK 99603 \$135,000.00 1 SPRINGER AMY A PO BOX 855 HOMER AK 99603 \$138,000.00 1 SPRINGER AMY A PO BOX 855 HOMER AK 99603 \$138,000.00 1 HODGDON MARLENA R PO BOX 3765 HOMER AK 99603 \$186,000.00 1 MICKS JOHN E & KLIMOW 1441 GWENN DR E AK 99503 \$186,000.00 1 MICKS JOHN E & KLIMOW 1441 GWENN DR E AK 99503 \$435,600.00 1 MICKS JOHN E & KLIMOW 3135	320218C001	NIEMAN NANCY	PO BOX 2214	HOMER	Ą	60966		\$103,100.00		aridian HM 2007020 BAY
DATES ROBERT PO BOX 520 HOMER AK 99603 \$135,900.00 1 NIEMAN RONALD JACK PO BOX 1845 HOMER AK 99603 \$155,500.00 1 WICK DONALD D & DIANE F 1363 BAY AVE APT 3 HOMER AK 99603 \$155,500.00 1 LIVING TRUST PO BOX 69 HOMER AK 99603 \$135,900.00 1 SHOLTON RITA N 1665 BOB ATWOOD CIR E AK 99603 \$138,000.00 1 SPRINGER AMY A PO BOX 855 HOMER AK 99603 \$138,000.00 1 BROWNING RYAN E PO BOX 2765 HOMER AK 99603 \$185,300.00 1 MICKS JOHIN E & KLIMOW 1441 GWENN DR ANCHORAG S186,000.00 1 5435,600.00 1 SUSAN S AKLIMOW AKCHEMAK DR HOMER AK 99603 \$188,000.00 1 COGNICOM PROPERTIES 3135 KACHEMAK DR HOMER AK 99603 \$388,000.00 1	320218C002	NIEMAN RONALD JACK	PO BOX 1845	HOMER	AK	80966		\$102,300.00		eridian HM 2007020 BAY
WICK DONALD DACK PO BOX 1845 HOMER AK 99603 \$155,500.00 1 WICK DONALD D & DIANE F 1363 BAY AVE APT 3 HOMER AK 99603 \$155,500.00 1 HARDING MARY ANN PO BOX 69 HOMER AK 99603 \$135,900.00 1 SHOLTON RITA N 1665 BOB ATWOOD CIR E AK 99603 \$138,000.00 1 SPRINGER AMY A PO BOX 855 HOMER AK 99603 \$138,000.00 1 BROWNING RYAN E PO BOX 2765 HOMER AK 99603 \$185,300.00 1 MICKS JOHN E & KLIMOW 1441 GWENN DR A 99603 \$186,000.00 1 SUSAN S 1441 GWENN DR E AK 99603 \$135,600.00 1 COGNICOM PROPERTIES 1LLC AK 99603 \$388,000.00 1	321006C001	OATES ROBERT	PO BOX 520	HOMER		99603		\$135,900.00	T 6S R 13W SEC 21 Seward Meridian HM 0850131 1 \$3,237.14 INTERLUDE CONDOMINIUM PHASE 1 UN IT A1	aridian HM 0850131 HASE 1 UN IT A1
HARDING D & DIANE F 1363 BAY AVE APT 3 HOMER AK 99603 \$155,500.00 1 HARDING MARY ANN	321006C002	NIEMAN RONALD JACK	PO BOX 1845	HOMER		99603		\$155,500.00	T 6S R 13W SEC 21 Seward Meridian HM 0850131 53,237.14 INTERLUDE CONDOMINIUM PHASE 1 UN IT A2	eridian HM 0850131 HASE 1 UN IT A2
HOMER AK 99603 \$135,900.00 1	21006C003	WICK DONALD D & DIANE F	1363 BAY AVE APT 3	HOMER		99603		\$155,500.00	T 6S R 13W SEC 21 Seward Meridian HM 0850131 1 \$3,237.14 INTERLUDE CONDOMINIUM PHASE 1 UN IT A3	ridian HM 0850131 HASE 1 UN IT A3
SHOLTON RITA N J665 BOB ATWOOD CIR E ANCHORAG S138,000.00 1 SPRINGER AMY A PO BOX 855 HOMER AK 99603 \$138,000.00 1 BROWNING RYAN E PO BOX 2765 HOMER AK 99603 \$185,300.00 1 HODGDON MARLENA R PO BOX 3626 HOMER AK 99603 \$186,000.00 1 MICKS JOHN E & KLIMOW ANCHORAG AK 99503 \$186,000.00 1 SUSAN S 1441 GWENN DR E AK 99515 \$435,600.00 1 COGNICOM PROPERTIES 3135 KACHEMAK DR HOMER AK 99603 \$388,000.00 1	21006C004	HAKDING MARY ANN LIVING TRUST	PO BOX 69	HOMER		99603		\$135 900 00		ridian HM 0850131
SPRINGER AMY A PO BOX 855 HOMER AK 99603 \$138,000.00 1 BROWNING RYAN E PO BOX 2765 HOMER AK 99603 \$185,300.00 1 HODGDON MARLENA R PO BOX 3626 HOMER AK 99603 \$186,000.00 1 MICKS JOHN E & KLIMOW ANCHORAG ANCHORAG \$141 GWENN DR E AK 99515 \$435,600.00 1 COGNICOM PROPERTIES 3135 KACHEMAK DR HOMER AK 99603 \$388,000.00 1	21006CO05	SHOLTON RITA N	1665 BOB ATWOOD CIR	:		99517		\$138,000.00		ridian HM 0850131
BROWNING RYAN E PO BOX 2765 HOMER AK 99603 \$185,300.00 1 HODGDON MARLENA R PO BOX 3626 HOMER AK 99603 \$186,000.00 1 MICKS JOHN E & KLIMOW ANCHORAG ANCHORAG \$435,600.00 1 SUSAN S 1441 GWENN DR E AK 99515 \$435,600.00 1 COGNICOM PROPERTIES 3135 KACHEMAK DR HOMER AK 99603 \$388,000.00 1	21006C006	SPRINGER AMY A	PO BOX 855	HOMER		80966		\$138,000.00		ridian HM 0850131 HASE 1 UN IT A6
HODGDON MARLENA R PO BOX 3626 HOMER AK 99603 \$186,000.00 1 MICKS JOHN E & KLIMOW ANCHORAG ANCHORAG \$435,600.00 1 SUSAN S 1441 GWENN DR E AK 99515 \$435,600.00 1 COGNICOM PROPERTIES 3135 KACHEMAK DR HOMER AK 99603 \$388,000.00 1	30037C001	BROWNING RYAN E	PO BOX 2765	HOMER		809663		\$185,300.00	T 6S R 13W SEC 15 Seward Meridian HM 2007054 CLOVER 53,237.14 CONDOMINIUMS UNIT 1	ridian HM 2007054 CLOVE
MICKS JOHN E & KLIMOW ANCHORAG SUSAN S 1441 GWENN DR E AK 99515 \$435,600.00 1 COGNICOM PROPERTIES 3135 KACHEMAK DR HOMER AK 99603 \$388,000.00 1	30037C002	HODGDON MARLENA R	PO BOX 3626	HOMER		80966		\$186,000.00	T 6S R 13W SEC 15 Seward Meridian HM 2007054 CLOVER \$3,237.14 CONDOMINIUMS UNIT 2	ridian HM 2007054 CLOVEI
COGNICOM PROPERTIES 1335 KACHEMAK DR HOMER AK 99603 \$388,000,00 1		MICKS JOHN E & KLIMOW SUSAN S	1441 GWENN DR	ANCHORAG		99515		\$435,600.00	T 7S R 13W SEC 1 Seward Meridian HM 2001017 LANDS \$3,237.14 END LODGES CONDOMINIUMS UN IT 1	dian HM 2001017 LANDS UN IT 1
		COGNICOM PROPERTIES LLC	3135 KACHEMAK DR	HOMER		99603		\$388,000.00	T 75 R 13W SEC 1 Seward Meridian HM 2001017 LANDS \$ \$3,237.14 END LODGES CONDOMINIUMS UN IT 2	dian HM 2001017 LANDS
CORAL CORAL 33143 \$435,600.00 1	03449CO03	DE MIKI DINA CHUNG TRUST	6930 TULIPAN CT	CORAL		33143		\$435,600.00	T 75 R 13W SEC 1 Seward Meridian HM 2001017 LANDS 1 \$3.237.14 END LODGES CONDOMINITING IN TRA	dian HM 2001017 LANDS

			4	21715		COCHINA	STATE STATE COUNTY ASSESSED VAILE COUNT ASSESSMENT	UNIT MASSESSI	ment Corrected Legal Description
MIKI R 18103449CO03 TRUST	MIKI ROBERTO ALEJANDRO TRUST	6930 TULIPAN CT	CORAL	Z	33143		\$435,600.00	1 \$3,23	T 75 R 13W SEC END LODGES C
8103449C004	18103449C004 THE GORDONS LLC	1068 W FIREWEED LN STE A	ANCHORAG	AK	99503		\$370,100.00	1 \$3,23	T 75 R 13W SEC 1 Seward Meridian HM 2003007 LANDS \$3,237.14 END LODGES CONDOMINIUMS PHA SE 2 UNIT 4
KAC 18103449CO05 LLC	KACHEMAK BAY RETREAT LLC	1430 K ST	ANCHORAG	¥	99501		\$583,100.00	1 \$3,23	T 7S R 13W SEC 1 Seward Meridian HM 2003007 LANDS \$3,237.14 END LODGES CONDOMINIUMS PHA SE 2 UNIT 5
HALL JARI 18103449CO06 VIRGENE	HALL JARED A & HANNA VIRGENE	4747 POTTER CREST CIR	ANCHORAG	AK	99516		\$458,200.00	1 \$3,23	T 7S R 13W SEC 1 Seward Meridian HM 2003007 LANDS \$3,237.14 END LODGES CONDOMINIUMS PHA SE 2 UNIT 6
18103449CO07	MINK PHILIP & ANNA LIVING TRUST	18310 POTTER BLUFF CIR	ANCHORAG	AK	99516	1 1 1 1 1 1 1 1 1 1 1 1 1 1 1 1 1 1 1	\$373,100.00	1 \$3,23	T 7S R 13W SEC 1 Seward Meridian HM 2005009 LANDS \$3,237.14 END LODGES CONDOMINIUMS PHA SE 3 UNIT 7
COX GERAL 18103449CO08 CYNTHIA A	COX GERALD F & LEMERE	48 AVON CIR	NEEDHAM	MA	02494		\$588,400.00	1 \$3,23	T 7S R 13W SEC 1 Seward Meridian HM 2005009 LANDS \$3,237.14 END LODGES CONDOMINIUMS PHA SE 3 UNIT 8
DESANNC 18103449CO09 WILLIAM	DESANNOY MICHAEL WILLIAM	BOX 547	NESTOR	NO	POXIK	CANADA	\$458,200.00	1 \$3,237	T 7S R 13W SEC 1 Seward Meridian HM 2005009 LANDS \$3,237.14 END LODGES CONDOMINIUMS PHA SE 3 UNIT 9
18103449CO10 LE NHU-Y T	LE NHU-Y T	PO BOX 1283	BARROW	AK	99723		\$380,900.00	1 \$3,237	T 75 R 13W SEC 1 Seward Meridian HM 2006002 LANDS \$3,237.14 END LODGES CONDOMINIUMS PHA SE 4 UNIT 10
8103449CO11	18103449CO11 KOCH CINDY C	1100 SW 27TH ST	RENTON	WA	98057		\$583,200.00	1 \$3,237	T 7S R 13W SEC 1 Seward Meridian HM 2006002 LANDS \$3,237.14 END LODGES CONDOMINIUMS PHA SE 4 UNIT 11
8103449C011	18103449CO11 KOCH HANS G	1100 SW 27TH ST	RENTON	WA	98057		\$583,200.00	1 \$3,237	T 7S R 13W SEC 1 Seward Meridian HM 2006D02 LANDS \$3,237.14 END LODGES CONDOMINIUMS PHA SE 4 UNIT 11
18103449C012 LE HIEU T	LE HIEU T	PO BOX 91059	ANCHORAG	Y S	60566		\$454,300.00	1 \$3,237	T 7S R 13W SEC 1 Seward Meridian HM 2006002 LANDS \$3,237.14 END LODGES CONDOMINIUMS PHA SE 4 UNIT 12
18103449CO13	THURSTON JAMES & JANET JOINT REVOCABLE TRUST	PO BOX 6469	HALIBUT	¥ Y	80966		\$411,100.00	1 \$3,237	T 7S R 13W SEC 1 Seward Meridian HM 2006012 LANDS \$3,237.14 END LODGES CONDOMINIUMS PHA SE 5 UNIT 13
1034490014	18103449C014 CSV ALASKA LLC	400 MACHELLE DR	CARY		60013		\$521,200.00	1 \$3,237	T 7S R 13W SEC 1 Seward Meridian HM 2006012 LANDS \$3,237.14 END LODGES CONDOMINIUMS PHA SE 5 UNIT 14
103449C015	18103449CO15 THE GORDONS LLC	1068 W FIREWEED LN STE A	ANCHORAG	AK 9	99503		\$398,400.00	1 \$3,237	T 7S R 13W SEC 1 Seward Meridian HM 2006012 LANDS \$3,237.14 END LODGES CONDOMINIUMS PHA SE 5 UNIT 15
103449CO16	18103449CO16 GORDON MICHAEL W	PO BOX 2939	HOMER	AK 9	99603		\$725,100.00	1 \$3,237	T 7S R 13W SEC 1 Seward Meridian HM 2007069 LANDS \$3,237.14 END LODGES CONDOMINIUMS PHA SE 7 UNIT 16
103449C016	18103449CO16 GORDON MICHELLE M	PO BOX 2939	HOMER	AK 9	80966		\$725,100.00	1 \$3,237	T 7S R 13W SEC 1 Seward Meridian HM 2007069 LANDS \$3,237.14 END LODGES CONDOMINIUMS PHA SE 7 UNIT 16
103449CO17	18103449CO17 STASER JEFFREY B	2203 SORBUS WAY	ANCHORAG	AK 9	99508		\$340,400.00	1 \$3,237.	T 7S R 13W SEC 1 Seward Meridian HM 2007012 LANDS 53.237.14 END LODGES CONDOMINIUMS PHA SE 6 LINIT 17

		COUNTY	-	STATE	ZIPCODE COUR	STATE ZIPCODE COUNTRY Assessed_Value Count Assessment	e Count /	Assessment Corrected Legal Description
18103449CO1	18103449CO17 STASER KAREN K	2203 SORBUS WAY	ANCHORAG	¥	99508	\$340,400.00	6	T 7S R 13W SEC 1 Seward Meridian HM 2007012 LANDS \$3,237.14 END LODGES CONDOMINIUMS PHA SE 6 UNIT 17
8103449C01	18103449CO18 LAWSON LARRY BARTLEY JEFREY J	2490 S WOODWORTH LOOP STE 449	PALMER	¥	99645	\$503,900.00		T 7S R 13W SEC 1 Seward Meridian HM 2007012 LANDS \$3,237.14 END LODGES CONDOMINIUMS PHA SE 6 UNIT 18
AMENI 18103449CO19 TRUST	AMENDED REVOCABLE 9 TRUST	PO BOX 945	ANCHOR	AK	99556	\$403,000.00	п	T 75 R 13W SEC 1 Seward Meridian HM 2007012 LANDS \$3,237.14 END LODGES CONDOMINIUMS PHA SE 6 UNIT 19
8103449C02	OUZINKIE NATIVE 18103449CO20 CORPORATION	PO BOX 89	OUZINKIE	AK 8	99644	\$367,500.00	н	T 7S R 13W SEC 1 Seward Meridian HM 2008073 LANDS \$3,237.14 END LODGES CONDOMINIUMS PHA SE 8 UNIT 20
3103449C02	18103449C021 HOLLOWAY RAY A	3001 WIDGEON LN APT	ANCHORAG E	AK	80266	\$545,500.00	п	T 7S R 13W SEC 1 Seward Meridian HM 2008073 LANDS \$3,237.14 END LODGES CONDOMINIUMS PHA SE 8 UNIT 21
103449CO2	18103449CO21 SLEZEWSKI MICHELLE L	3001 WIDGEON LN APT	ANCHORAG	AK 9	99508	\$545,500.00	. 7	T 7S R 13W SEC 1 Seward Meridian HM 2008073 LANDS \$3,237.14 END LODGES CONDOMINIUMS PHA SE 8 UNIT 21
103449C02	FREEMAN HOLDINGS OF 18103449CO22 ARKANSAS LLC	6700 SW TOPEKA BLVD # 610	TOPEKA	SZ SZ	66619	\$413,700.00	1	T 7S R 13W SEC 1 Seward Meridian HM 2008073 LANDS \$3,237.14 END LODGES CONDOMINIUMS PHA SE 8 UNIT 22
103449COG.	18103449COG1 HOLLOWAY RAY A	3001 WIDGEON LN APT	ANCHORAG	AK 9	99508	\$36,700.00	н	T 7S R 13W SEC 1 Seward Meridian HM 2009003 LANDS \$3,237.14 END LODGES CONDOMINIUMS PHA SE 9 UNIT G-1
103449COG	18103449COG1 SLEZEWSKI MICHELLE L	3001 WIDGEON LN APT 3	ANCHORAG	AK 9	99508	\$36,700.00	· · · · · · · · · · · · · · · · · · ·	T 7S R 13W SEC 1 Seward Meridian HM 2009003 LANDS \$3,237.14 END LODGES CONDOMINIUMS PHA SE 9 UNIT G-1
103449COG	18103449COG2 GORDON MICHAEL W	PO BOX 2939	HOMER	AK	99603	\$40,900.00		T 7S R 13W SEC 1 Seward Meridian HM 2009003 LANDS \$3,237.14 END LODGES CONDOMINIUMS PHA SE 9 UNIT G-2
103449COG	18103449COG2 GORDON MICHELLE M	PO BOX 2939	HOMER	AK 6	809663	\$40,900.00	··· ਜ	T 75 R 13W SEC 1 Seward Meridian HM 2009003 LANDS \$3,237.14 END LODGES CONDOMINIUMS PHA SE 9 UNIT G-2
103449COG	18103449COG3 LAWSON LARRY	2490 S WOODWORTH LOOP STE 449	PALMER	AK 96	99645	\$40,900.00	· ·	T 7S R 13W SEC 1 Seward Meridian HM 2009003 LANDS \$3,237.14 END LODGES CONDOMINIUMS PHA SE 9 UNIT G-3
.03449COG4	FREEMAN HOLDINGS OF 18103449COG4 ARKANSAS LLC	6700 SW TOPEKA BLVD # 610	TOPEKA	KS	6199	\$40,900.00		T 7S R 13W SEC 1 Seward Meridian HM 2009003 LANDS \$3,237.14 END LODGES CONDOMINIUMS PHA SE 9 UNIT G-4
103449COGS	MINK PHILIP & ANNA 18103449COG5 LIVING TRUST	18310 POTTER BLUFF CIR	ANCHORAG E A	AK 96	99516	\$40,900.00		T 7S R 13W SEC 1 Seward Meridian HM 2009003 LANDS \$3,237.14 END LODGES CONDOMINIUMS PHA SE 9 UNIT G-5
.03449COG6	18103449COG6 SLEZEWSKI MICHELLE L	3001 WIDGEON LN APT	ANCHORAG	AK 95	99508	\$36,700.00	4	T 7S R 13W SEC 1 Seward Meridian HM 2009003 LANDS \$3,237.14 END LODGES CONDOMINIUMS PHA SE 9 UNIT G-6
.03449COG6	18103449COG6 HOLLOWAY RAY A	3001 WIDGEON LN APT	ANCHORAG E A	AK 99	80266	\$36,700.00	H	T 75 R 13W SEC 1 Seward Meridian HM 2009003 LANDS \$3,237.14 END LODGES CONDOMINIUMS PHA SE 9 UNIT G-6

1 **CITY OF HOMER** 2 **HOMER, ALASKA** 3 City Clerk 4 **RESOLUTION 15-016** 5 A RESOLUTION OF THE CITY COUNCIL OF HOMER, ALASKA, 6 7 AMENDING THE PRELIMINARY ASSESSMENT ROLL FOR THE HOMER NATURAL GAS SPECIAL ASSESSMENT DISTRICT BY 8 9 EXEMPTING PROPERTIES AND CORRECTING ERRORS IN THE 10 ASSESSMENT ROLL. 11 WHEREAS, Council adopted Ordinance 13-02 on February 11, 2013 creating the City of 12 Homer Natural Gas Distribution Special Assessment District; and 13 14 WHEREAS, Since the adoption of Ordinance 13-02, the Council has taken several 15 actions to delete properties from the preliminary assessment roll that it found would not be 16 benefited by the improvement, and to correct other errors in the preliminary assessment roll; 17 18 and 19 WHEREAS, The Council finds that it is necessary to amend the preliminary assessment 20 roll as provided herein to exempt properties that will not be benefited by the improvement, 21 22 and to correct other errors in the preliminary assessment roll. 23 NOW, THEREFORE, BE IT RESOLVED that the City Council of Homer, Alaska, hereby 24 amends the preliminary assessment roll for the Homer Natural Gas Special Assessment 25 District by exempting properties and correcting other errors in the assessment roll, as shown 26 on Attachment A, a copy of which is attached and incorporated herein. 27 28 PASSED AND ADOPTED by the Homer City Council on this 16th day of March, 2015. 29 30 31 CITY OF HOMER 32 FRANCIE ROBERTS, 35 MAYOR PRO TEMPORE 36 37 38 INSON, MMC, CITY CLERK 39 40 Fiscal Note: N/A 41

March 16, 2015 Changes to the Assessment Roll for the Homer Natural Gas Special Assessment District

ъ Е	New Exempt Lots		
Owner Colleen Todd Colleen T			Reason for Change from Preliminary
Colleen Todd O17 Price Marital II Trust Kachemak Heritage Land O17 Trust Majik Enterprises (Keith O22 Spizzirri)		:	Assessment Roll Resolution 12-081, and
ge Land ompson		egal Description	exemption from assessment
ge Land ompson (Keith			Property is inaccessible from legal access of
ge Land ompson			East End Road - a creek/drainage lies between
ge Land ompson (Keith			the road and the usable property. Physical
ge Land ompson			access, and gas would be more likely from
ge Land ompson (Keith		T 6S R 13W SEC 10 SEWARD MERIDIAN HM POR SW1/4 Larry Lane, which would require moving	Larry Lane, which would require moving
ust ge Land ompson (Keith		SE1/4 SE1/4 SE1/4 SW1/4 EXCLUDING DOT ROW	property lines or granting an easement.
ge Land ompson (Keith	_	T 6S R 13W SEC 27 SEWARD MERIDIAN HM THAT	
ge Land ompson (Keith	,	PORTION OF THE W1/2 OF GOVT LOT 11 LYING NORTH	Property is mostly tidal beach and would be
ge Land ompson (Keith		DF HOMER SPIT RD	very difficult to develop
ge Land ompson (Keith			Property has Sterling Highway frontage but is
ge Land ompson (Keith			steep and inaccessible to development from
ge Land ompson (Keith			that area. Physical access is more likely from
ge Land ompson (Keith			the north, along Sunshine Drive. Sunshine
Ompson (Keith	emak Heritage Land	T 6S R 14W SEC 14 SEWARD MERIDIAN HM E1/2 SE1/4	Drive is an undeveloped right of way and gas is
ompson (Keith		SE1/4 & E1/2 W1/2 SE1/4 SE1/4	not available.
(Keith	_	T 6S R 13W SEC 9 SEWARD MERIDIAN HM 0790124	Lot is very steep and has a large ravine.
ompson (Keith	_	HIGH CLIFFS SUB 1979 AMENDED LOT 2	Development will be very difficult (average
(Keith	; ;		slope 37% with no obvious building site under
(Keith	99 Bonnie (Stark) Thompson		25%)
(Keith			Lot is very steep and has a smaller ravine.
(Keith			Development will be very difficult (average
(Keith		T 6S R 13W SEC 9 SEWARD MERIDIAN HM 0790124	slope 37% with no obvious building site under
terprises (Keith		HIGH CLIFFS SUB 1979 AMENDED LOT 3	25%)
terprises (Keith		T 6S R 13W SEC 14 SEWARD MERIDIAN HM 0731555	
14:0// 000:0000		CHARLES R HART & JAMES O CAMPBELL PROPERTY	
		RACT 53	Not served per Enstar
	Majik Enterprises (Keith T	T 6S R 13W SEC 14 SEWARD MERIDIAN HM GOVT LOT	
17910019 Spizzirri) 50			Not served per Enstar

March 16, 2015 Changes to the Assessment Roll for the Homer Natural Gas Special Assessment District

		T 6S R 13W SEC 10 SEWARD MERIDIAN HM 0810055	
		SCENIC VIEW MARY A ALLEN 1981 SUB PARCEL A-4	-
17411120	17411120 Scott Dickerson	TRACT A LOT 36-A	Undevelopable lot - creek drainage area
		T 6S R 13W SEC 10 SEWARD MERIDIAN HM 0810055	
		SCENIC VIEW MARY A ALLEN 1981 SUB PARCEL A-4	
17411121	17411121 Scott Dickerson	TRACT A LOT 35-A	Undevelopable lot - creek drainage area
		T 6S R 13W SEC 9 SEWARD MERIDIAN HM PORTION N	small, steep parcel on East Hill Road not
17405031	17405031 Renee Janke	OF EAST HILL RD SW1/4 SW1/4 NW1/4 NE1/4 SW1/4	developable, assessed value \$100.00
		T 6S R 13W SEC 17 SEWARD MERIDIAN HM 0830053	
		SUBDIVISION OF THE H LATHAM PROPERTY ROBERT	
		HOEDEL 1983 TR B DEED OF RECORD BOUNDARY	steep undevelopable tract the existing road
17702071	17702071 AK DOT & PF	SURVEY LOT B-1	location of East Hill Road
		T 6S R 14W SEC 24 SEWARD MERIDIAN HM 0000000	small tract, undevelopable given the road
17507004	17507004 AK DOT & PF	DAVID L BEAR 1954 BOUNDARY SURVEY TRACT 2	location and terrain
		T 6S R 13W SEC 11 SEWARD MERIDIAN HM 0900040	
17421038	17421038 Jane Wiebe	GJOSUND TRACTS THREE SUB TRACT B1	Not served per Enstar
	Stream Hill Park	T 6S R 13W SEC 16 SEWARD MERIDIAN HM 2008048	
17902154	17902154 Homeowners Association	STREAM HILL PARK UNIT 2 TRACT B	park
		T 6S R 13W SEC 19 SEWARD MERIDIAN HM 0440049	
17515215	17515215 Homer Council on the Arts		Not developable
		T 6S R 13W SEC 29 SEWARD MERIDIAN HM 0003415	
17717705	17717705 Findlay Abbott	OSCAR MUNSON SUB LOT 42	Not developable
		T 6S R 14W SEC 15 SEWARD MERIDIAN HM PTN OF	
		SE1/4 NE1/4 LYING NORTH OF STERLING HWY & NW OF	
17316016	17316016 Larene Rogers	ROGERS LOOP (FORMERLY OLD STERLING HWY)	Part of original homestead
		T 6S R 14W SEC 14 SEWARD MERIDIAN HM PTN OF	
		SW1/4 NW1/4 LYING NORTH OF ROGERS LOOP	
17316023	17316023 Larene Rogers	(FORMERLY OLD STERLING HWY)	Part of original homestead
		T 6S R 14W SEC 14 SEWARD MERIDIAN HM PTN OF	
		SW1/4 NW1/4 LYING SOUTH OF ROGERS LOOP	
17316024	17316024 Larene Rogers	(FORMERLY OLD STERLING HWY)	Part of original homestead

171

1 **CITY OF HOMER** 2 **HOMER, ALASKA** 3 City Clerk 4 **RESOLUTION 15-017** 5 6 A RESOLUTION OF THE HOMER CITY COUNCIL CONFIRMING THE 7 ASSESSMENT ROLL, ESTABLISHING DATES FOR PAYMENT OF 8 SPECIAL ASSESSMENTS AND ESTABLISHING DELINQUENCY, 9 PENALTY, AND INTEREST PROVISIONS FOR THE HOMER 10 NATURAL GAS SPECIAL ASSESSMENT DISTRICT. 11 12 WHEREAS, In compliance with Homer City Code Chapter 17, Improvement Districts, the Homer City Council initiated a Homer Natural Gas Special Assessment District on July 23, 13 2012 via Resolution 12-069 assessing all parcels equally that benefited from the natural gas 14 15 distribution system; and 16 17 WHEREAS, Public hearings were held on January 14 and 28, 2013 to hear objections to 18 the formation of such district; and 19 20 WHEREAS, The objection deadline for written protests was January 25, 2013 and Owners of real property that would bear 50 percent or more of the assessed cost of the 21 improvement did not file timely written objections to the improvement plan with the City 22 23 Clerk; and 24 WHEREAS, Ordinance 13-02 was adopted by the Council on February 11, 2013 creating 25 26 the Homer Natural Gas Special Assessment District; and 27 28 WHEREAS, The Homer Natural Gas Special Assessment District was completed by 29 Enstar; and 30 31 WHEREAS, All assessment per parcel corrections deemed necessary have been made and a final assessment roll was prepared and public hearings were scheduled for March 9 and 32 33 16, 2015; and 34 35 WHEREAS, All record property owners within the district were mailed notice of their right to object, the website link to the final assessment roll, and notice of the March 9th and 36 37 16th public hearings; and 38 39 WHEREAS, The final assessment roll as presented by the City Clerk and reviewed and corrected where necessary and attached hereto as Attachment A, is hereby confirmed as the 40 official assessment roll for the Homer Natural Gas Special Assessment District and the Mayor 41 and Clerk shall be directed to sign same. 42

Page 2 of 3 RESOLUTION 15-017 CITY OF HOMER

NOW, THEREFORE, BE IT RESOLVED THAT ON OR BEFORE 5:00 p.m. on July 1, 2015, all assessments in the Homer Natural Gas Special Assessment District shall become due and payable in full. All assessments not paid in full by this date shall be considered delinquent and in default and shall have added a penalty of ten percent (10%) which penalty and principal amount of the assessment shall both draw interest at a rate of three percent (3%) per annum until paid. Should default occur, the City of Homer will institute a civil action for a foreclosure of the assessment lien. Foreclosure shall be against all property on which assessments are in default. All costs including collection and legal fees resulting from such action, shall be added and incorporated into the assessed amount due plus interest and penalties and shall be reimbursed from the proceeds of foreclosure sale of the assessed real property; and

BE IT FURTHER RESOLVED that an optional ten (10) year payment plan is offered whereby the assessment may be paid in ten (10) equal yearly installments plus interest of four percent (4%) on the unpaid balance of the assessment. The first such installment shall be due and payable without interest on or before 5:00 p.m. July 1, 2015 and each installment thereafter shall be due on or before July 1st of each year, plus interest on the unpaid balance of the assessment. If any annual installment payment is not received when due, the entire outstanding principal amount of the assessment shall be in default and shall be immediately due and payable. The entire outstanding assessment principal (including the annual installment) shall have added a penalty of ten percent (10%) on the outstanding principal. The principal and penalty shall draw interest at the rate of fifteen percent (15%) per annum until paid. Should default occur, the City will institute civil action for foreclosure of the assessment lien. Foreclosure shall be against all property on which assessments are in default. All costs including collection and legal fees resulting from such action shall be added and incorporated into the assessed amount due plus interest and penalties, and shall be reimbursed from the proceeds of foreclosure sale of the assessed real property.

PASSED AND ADOPTED by the Homer City Council on this 23rd day of March, 2015.

CITY OF HOMER

ATTEST:

ဗ်ဝ ဗ်ဝHNSON, MMC, CITY CLERK

 Page 3 of 3 RESOLUTION 15-017 CITY OF HOMER

85 Fiscal Note: Total project costs are \$12,359,388; 3,788 assessments = \$3,262.77 per parcel.

ORDINANCE REFERENCE SHEET 2015 ORDINANCE ORDINANCE 15-28

An Ordinance of the Homer City Council Repealing and Reenacting Homer City Code Chapter 18.12, Municipal Property Sales, Regarding the Methods and Procedure for Disposing of Interests in Real Property Owned by the City.

Sponsor: City Manager

- 1. City Council Regular Meeting July 27, 2015 Introduction
 - a. Memorandum 15-123 from City Manager as backup
- 2. City Council Regular Meeting August 10, 2015 Public Hearing and Second Reading
 - a. Memorandum 15-123 from City Manager as backup

1 2	CITY OF HOMER HOMER, ALASKA	City Manager
3 4	ORDINANCE 15-28	City Mariager
5 6 7 8 9	AN ORDINANCE OF THE HOMER CITY COUNCIL REPEALING AND REENACTING HOMER CITY CODE CHAPTER 18.12, MUNICIPAL PROPERTY SALES, REGARDING THE METHODS AND PROCEDURE FOR DISPOSING OF INTERESTS IN REAL PROPERTY OWNED BY THE CITY.	
11 12	THE CITY OF HOMER ORDAINS:	
13 14 15 16	Section 1. Homer City Code Chapter 18.12, Municipal Property Sales, is reenacted to read as follows:	repealed and
17	Chapter 18.12	
18	DISPOSAL OF REAL PROPERTY	
19	Sections:	
20	18.12.010 Powers.	
21	18.12.020 Real property disposal procedure.	
22	18.12.030 Appraisal.	
23	18.12.040 Disposal for fair market value.	
24	18.12.050 Exempted disposals of real property.	
25	18.12.060 Easements, rights-of-way and other public areas.	
26	18.12.070 Proceeds of sale of foreclosed properties.	
27 28	18.12.010 Powers.	
29	The city has the power to sell, donate, exchange or make other dispos	sitions of real
30	property or interests in real property, subject to the requirements in this chapter	•
31 32	18.12.020 Real property disposal procedure.	
33	a. A proposal to dispose of real property owned by the city may be initiat	ed by the city
34	manager or the council, or in response to a request received from any person.	ou o,o o.e,
35	b. The disposal of real property shall be authorized by ordinance. The or	dinance shall
36	include a finding that the property is no longer required for a public use, and	
37	such terms and conditions of the disposal as the council shall determine. For	
38	the city acquired through foreclosure, the ordinance shall include the inform	
39	adopted under the procedure required by HCC 18.06.042.	
40	c. Notice of any proposed disposal of real property shall be posted	on the city's
41	website for at least two consecutive weeks before the ordinance authorizing th	e transaction

is considered by the city council in final reading, in addition to any other notice required by the Alaska Statutes.

- d. Real property shall be sold at public auction or by an invitation for competitive sealed bids or proposals, except when the council finds it is advantageous to the city to sell real property by another method, including without limitation lotteries, over-the-counter sales or sole source negotiations.
- e. The city manager shall conduct and close the disposal in accordance with the terms of the authorizing ordinance, including executing all necessary documents. The city manager may execute a deed for real property sold by the city only upon receipt of full payment and compliance with all terms and conditions of the conveyance. Conveyance shall be quitclaim deed.

18.12.030 Appraisal.

Before disposing of any real property whose most recent assessment by the Kenai Peninsula Borough is greater than fifty thousand dollars, the city shall obtain an appraisal of the fair market value or the property from a competent independent appraiser, performed not more than twelve months before the date of the disposal; provided that no appraisal is required in any of the following situations:

- a. The property is being sold at public auction, by competitive sealed bid, or some other form of competitive bid or proposal process open to the public;
 - b. The property is being conveyed in a transaction authorized by HCC 18.12.050;
- c. The council has authorized the disposal of the property for less than fair market value in accordance with HCC 18.12.040; or
- d. The council has determined that the fair market value of the property can be reasonably determined through other means.

18.12.040 Disposal for fair market value.

The sale price for a disposal of real property shall not be less than fair market value unless the council finds in the ordinance authorizing the transaction that a lower price would be in the best interest of the city.

18.12.050 Exempted disposals of real property.

The city may dispose of real property without complying with the provisions of HCC 18.12.020 (c) and (d), and 18.12.040, to any of the following:

- a. The United States, the State of Alaska, a political subdivision of the State, or an agency of any of these entities.
 - b. A public utility for use in providing a public utility service.
- c. An organization that the United States Internal Revenue Service recognizes as an organization described in Section 501(c)(3) of the Internal Revenue Code of 1986, to be used solely for the organization's exempt purpose.
- d. The owner or owners of contiguous property, of a parcel that contains an area less than the minimum required for improvement under applicable zoning or that cannot

reasonably be improved without violating setback or yard requirements because of its shape or topography.

18.12.060 Easements, rights-of-way and other public areas.

- a. The city may reserve from any conveyance of real property any easement or right-of-way that the council finds to be required for existing or future public purposes. The effect of any such reservation shall be considered in determining the fair market value of the property.
- b. The vacation of streets, alleys or other public areas, and the disposition of title to the vacated area, is governed by Chapter 20.70 of the Kenai Peninsula Borough Code of Ordinances.

18.12.070 Proceeds of sale of foreclosed properties.

- a. Subject to subsection (b) of this section, the proceeds of a sale of foreclosed real property shall be applied first to the cost of collection with the remainder divided between the Kenai Peninsula Borough and the City in proportion to the respective municipal taxes and assessments against the property at the time of foreclosure.
- b. The former record owner is entitled to the proceeds of a sale of foreclosed real property that has been held by the City for less than 10 years after the close of the redemption period and never designated to be retained for a public purpose pursuant to HCC 18.06.042, in excess of the sum of the following:
 - 1. The amount of unpaid taxes and assessments.
- 2. The amount equal to taxes and assessments that would have been levied after foreclosure if the property had continued in private ownership.
- 3. Penalty, interest, and costs to the Kenai Peninsula Borough and City of foreclosing and selling the property.
- 4. Costs to the Borough and City of maintaining and managing the property that exceed amounts received by the Borough and City for use of the property.
- c. If the former record owner is entitled to a portion of the proceeds of sale under subsection (b) of this section, the City shall provide the former record owner with written notice of the amount of the excess and the manner in which to submit a claim therefor. The notice is sufficient if mailed to the former record owner at the owner's last address of record. The City shall remit the excess to the former record owner on presentation of a proper claim, provided that a claim that is not filed until after six months from the date of sale is forever barred.

Section 2. This Ordinance is of a permanent and general character and shall be included in the City Code.

ENACTED BY THE CITY COUNCIL OF HOMER, ALASKA, this ____ day of August, 2015.

Page 4 of 4 ORDINANCE 15-28 CITY OF HOMER

126		CITY OF HOMER	
127			
128			
129			
130		MARY E. WYTHE, MAYOR	
131			
132	ATTEST:		
133			
134			
135			
136	JO JOHNSON, MMC, CITY CLERK		
137			
138	AVEC.		
139	AYES:		
140	NOES:		
141	ABSTAIN:		
142	ABSENT:		
143	F: . B . I:		
144	First Reading:		
145	Public Hearing:		
146	Second Reading:		
147	Effective Date:		
148			
149			
150	Reviewed and approved as to form:		
151			
152	Manul Vacator City Managar	Thomas F. Klinkney City Attagray	_
153	Mary K. Koester, City Manager	Thomas F. Klinkner, City Attorney	
154 155	Date:	Date:	
156	Ducc	Date	_
-50			



Office of the City Manager 491 East Pioneer Avenue

Homer, Alaska 99603

citymanager@cityofhomer-ak.gov (p) 907-235-8121 x2222 (f) 907-235-3148

Memorandum 15-123

TO: Honorable Mayor Wythe and Homer City Council

FROM: Katie Koester, City Manager

DATE: July 22, 2015

Comparison of Current Municipal Land Sale Code and Ordinance 15-28 SUBJECT:

During the Land Allocation Plan review process, Council directed staff to work on revisions to the City's procedure for selling land to make land sales less cumbersome and therefore more likely. The table below outlines the changes between current Municipal Land Sales City Code 18.2 and the new proposed ordinance.

CURRENT 18.12	NEW 18.12
Appraisal	Appraisal
Good for 6 months	Good for 12 months
Can't sell for less than appraised value	Can sell for less than appraised value if to a non-profit,
Appraisal necessary if over \$1,000 in value	public utility or owner of contiguous property if certain conditions apply
	Don't need an appraisal if:
	-Under \$50,000 KPB assessed value
	-Council authorizes less than fair market value in
	ordinance
	-Council determines fair market value can be
	determined a different way
Sale to government exempt from	Same
appraisal/price floor	
Public purpose	Public purpose
Council must pass resolution stating there is	Council must include in ordinance authorizing
no public purpose for land	transaction that municipal purpose no longer exists
Notice	Notice
Public notice required in newspaper and	Public notice required on City website 2 weeks before
posted in 3 public places 30 days prior to	Ordinance authorizing transaction passes
public sale	

Procedure	Procedure
Council passes resolution authorizing terms	Sale can be initiated by City Manager, Council, or
and conditions of sale	Council on behalf of an individual (sealed bid or
Sealed bid or auction sale	auction sale). Process is initiated by ordinance with
Council approves sale at next regular meeting	terms and conditions of sale in ordinance.
following sale	City Manager can execute final land sale agreement
	according to terms of the Ordinance (does not have to
	come back to Council).
Foreclosed property	Same
If a property was acquired by the City	
through foreclosure less than 10 years	
before the date of sale, the former	
owner is entitled to a portion of the	
sale after all unpaid taxes and	
assessments are collected.	

ORDINANCE(S)

ORDINANCE REFERENCE SHEET 2015 ORDINANCE ORDINANCE 15-29

An Ordinance of the City Council of Homer, Alaska, Amending Homer City Code 1.16.040, Disposition of Scheduled Offenses—Fine Schedule, Enacting Homer City Code Chapter 7.16, Vehicles in Beach Areas, and Repealing Homer City Code Chapter 19.16, Vehicles on Homer Spit Beach, to Restrict the Operation, Stopping and Parking of Motor Vehicles in Beach Areas.

Sponsor: Lewis/Reynolds

- 1. City Council Regular Meeting August 10, 2015 Introduction
 - a. Memorandum 15-130 from Deputy City Planner as backup
 - b. Memorandum 15-131 from Police Chief as backup
 - c. Map

CITY OF HOMER **HOMER, ALASKA**

Lewis/Reynolds

3

THE CITY OF HOMER ORDAINS:

4

1

2

5

6 7

13 14

15 16

17 18 19

20

ORDINANCE 15-29

AN ORDINANCE OF THE CITY COUNCIL OF HOMER, ALASKA, AMENDING HOMER CITY CODE 1.16.040, DISPOSITION OF SCHEDULED OFFENSES—FINE SCHEDULE, ENACTING HOMER CITY CODE CHAPTER 7.16, VEHICLES IN BEACH AREAS, AND REPEALING HOMER CITY CODE CHAPTER 19.16, VEHICLES ON HOMER SPIT BEACH, TO RESTRICT THE OPERATION, STOPPING AND PARKING OF MOTOR VEHICLES IN BEACH AREAS.

Section 1. Subsection (c) of Homer City Code 1.16.040, Disposition of scheduled offenses—fine schedule, is amended by adding new lines to read as follows:

		Fine		
Code Section	Description of Offense	1st offense	2nd offense	3rd & subsequent offenses
7.16.020	Motor vehicle in beach area	\$25	\$250	\$500
7.04.030	Motor vehicle on storm berm	\$25	\$250	\$500

21 22

Section 2. Homer City Code Chapter 7.16, Vehicles in Beach Areas, is enacted to read as follows:

24 25

26

27

28

29

30

31

32

33

23

7.16.010 Definitions.

In this chapter:

"Beach area" means all of the following, whether publicly or privately owned: submerged land, tideland, and the zone of sand, gravel and other unconsolidated materials that extends landward from the elevation of mean high water to the place where there is a marked change in material or physiographic form.

"Berm" means a natural, linear mound or series of mounds in a beach area composed of sand, gravel, or both, generally paralleling the water at or landward of the elevation of mean high water.

 "Motor vehicle" means a device in, upon, or by which a person or property may be transported or drawn upon or immediately over land, that is self-propelled except by human or animal power.

"Storm berm" means a berm formed by the upper reach of storm wave surges or the highest tides. Storm berms generally include an accumulation of seaweed, driftwood, and other waterborne materials. A beach area may have more than one storm berm.

"Submerged land" means land covered by tidal water from the elevation of mean low water seaward to the corporate boundary of the city.

"Tideland" means land that is periodically covered by tidal water between the elevation of mean high water and mean low water.

7.16.020 Operating, stopping or parking of motor vehicles in beach areas prohibited; Exceptions.

- a. Except as provided in subsections b and c of this section, no person may operate, stop or park a motor vehicle within or upon any beach area.
- b. A person may operate, stop or park a motor vehicle from October 1 until the following March 31 within and upon the beach area bounded on the west by a line extending south from the westernmost point on Ocean Drive Loop and on the east by a line extending southwest from the centerline of the mouth of the Fishin' Hole.
- c. An owner of property immediately adjacent to a beach area may operate, stop and park a motor vehicle within or upon a beach area as is reasonably necessary to maintain the owner's property, in accordance with the terms of a permit issued for that purpose by the chief of police.

7.16.030 Operating, stopping or parking of motor vehicles on storm berms prohibited. No person may operate, stop or park a motor vehicle upon a storm berm.

7.16.040 Impoundment authorized.

A vehicle that is stopped or parked in violation of this chapter may be impounded as provided in HCC Chapter 7.08.

Section 3. Homer City Code Chapter 19.16, Vehicles on Homer Spit Beach, is repealed.

<u>Section 4</u>. This Ordinance is of a permanent and general character and shall be included in the City Code.

Page 3 of 3 ORDINANCE 15-29 CITY OF HOMER

70		L OF THE CITY OF HOMER, ALASKA, this $__$	day of
71	2015.		
72		CITY OF HOMED	
73		CITY OF HOMER	
74 75			
75 76			
77		MARY E. WYTHE, MAYOR	
78		, -	
79	ATTEST:		
80			
81			
82			
83	JO JOHNSON, MMC, CITY CLERK		
84			
85			
86	AYES:		
87	NOES:		
88	ABSTAIN:		
89	ABSENT:		
90			
91 92	First Reading:		
93	Public Reading:		
94	Second Reading:		
95	Effective Date:		
96			
97			
98	Reviewed and approved as to form:		
99			
100			
101			
102	Mary K. Koester, City Manager	Thomas F. Klinkner, City A	ttorney
103	Dete	D-4	
104	Date:	Date:	



Planning

491 East Pioneer Avenue Homer, Alaska 99603

Planning@ci.homer.ak.us (p) 907-235-3106 (f) 907-235-3118

Memorandum 15-130

TO: Mayor Wythe and Homer City Council

THROUGH: Katie Koester, City Manager

FROM: Julie Engebretsen, Deputy City Planner

DATE: August 3, 2015

SUBJECT: Ordinance to close beaches to vehicles

Summary

Currently, three beach areas are closed to vehicles. The proposed ordinance would close the remainder of Homer beaches to vehicles, with one exception. Vehicles would be allowed on the beach seasonally in the winter, October 1 to March 31, in the Mariner Park area, down the west side of the Spit. See ordinance for description of boundaries. Additionally, landowners of beachfront property would still have the right to access their land to perform maintenance on their property, using a permit system.

Permit System

A simple permit system for beachfront landowners has been suggested by Chief Robl. A landowner would call or visit Dispatch, and let them know they plan to work on their land that day. They could pick up a key to the gate at Bishop's Beach. Dispatch could keep track of license plate numbers for the day, so that if there are any complain calls, dispatch will know if the vehicles are legitimately on the beach.

<u>Implementation</u>

There are three locations where the ordinance would change existing conditions.

- 1. Bishop's Beach. A gate would be installed at the driveway to the beach. A budget ordinance is needed for the gate. The effective date of the ordinance should coincide with the gate installation.
- 2. Mariner Park. This beach access could be managed by creating a driveway, and blocking it off in the summer. The rest of the area along the berm could be lined with driftwood. Ideally, a minor berm could be created and allowed to establish beach grass, like the landscaping next to the Spit Trail. Signage is also needed. A budget ordinance may be required.
- 3. Airport Beach Access/Area 1. The city originally placed rocks at the bottom of the access road when the beach policy was adopted in the early 2000's. At that time, the City may have thought it owned the land. A recent title report has proved the City does not own the land it belongs to the State, and may be airport lands. Generally speaking, this beach area is much less of a problem than it historically has been a lot fewer illegal campers and parties. If

Page 2 of 2 MEMORANDUM 15-130 CITY OF HOMER

physical access needs to be further limited now or in the future, staff could contact the State to investigate some options, such as a gate, or install more rocks. A budget ordinance may be needed in the future.



4060 HEATH STREET HOMER, AK 99603-7609

EMERGENCY 911 TELEPHONE (907) 235-3150 TELECOPIER (907) 235-3151

Memorandum 15-131

DATE:

July 7, 2015

TO:

City Manager Koester

FROM:

Mark Robl, Chief of Police

SUBJECT:

Beach Enforcement Regulations

The Parks and Rec Commission has recommended closing Homer's Beaches to vehicle use most of the year, with limited vehicle use of some beaches for coal gathering during the fall and winter months. They have suggested utilizing the Kachemak Critical Habitat Area (KBCHA), regulations as an enforcement tool.

The Critical Habitat Area Designations are utilized by the Alaska Department of Fish and Game, Division of Habitat to protect and preserve habitat areas deemed to be especially crucial to the perpetuation of fish and wildlife. The laws associated with the enforcement of these regulations are promulgated in the section of statutes relating to fish and game enforcement. The enforcement of this section is the responsibility of the state. We have never taken enforcement action in this area and I strongly suggest we do not do so.

The City has some options it could consider if it chooses to implement the commission's recommendations. First; we could block off all access points to the beaches and only allow access through controlled gates to property owners and maintenance personnel. Second; I recommend we modify HCO 19.16.030, Use of Vehicles Prohibited, to include all other beach areas we want to prohibit vehicle use on. This could include all beaches within the city limits and will provide a proper enforcement tool for use by the police department.

If council decides to restrict beach access, I recommend the city contact the state and request enforcement of the KBCHA regulations. Council should be aware the state has issued a permit to allow motorized vehicle use of some of our beach areas for 2015. (See Special Area Permit 15-V-005-GP-SA, attached.) This permit authorizes vehicle use in the KBCHA between Miller's Landing and the Fox River Trail, between Anchor Point and Bidarki Creek and two other areas in Kachemak Bay. This permit is reissued every year and has been for over ten years.

Any plan involving permits to use beach areas for varied purposes results in more work for someone in the city work force. Given our current budget situation and staffing issues, we are ill-equipped to handle any options council chooses requiring significant staff time. We could make a limited permit system work for the specific purpose of allowing land owners to access their private property. We could structure it similar to the burn permit system which is easy for the users and takes very minimal staff time. Restricting vehicle access to



Department of Fish and Game

DIVISION OF HABITAT Kenai Peninsula Office

514 Funny River Road Soldolna, Alaska 99669-8255 Main; 907.714.2475 Fax: 907.260.5992

SPECIAL AREA PERMIT 15-V-0005-GP-SA

ISSUED: December 16, 2014 EXPIRES: December 31, 2015

General Public:

Re: Kachemak Bay Critical Habitat Area - Limited Off-road Use of Motorized Vehicles

In response to public need for access within and through the Kachemak Bay Critical Habitat Area (KBCHA), the Alaska Department of Fish and Game (ADF&G), Division of Habitat has determined that both the public interest and the proper protection of fish and wildlife and their habitat would be served through issuance of a General Permit (5 AAC 95.770) authorizing certain off-road motorized vehicle use in the KBCHA. This general permit authorizes the use of any off-road wheeled and tracked vehicles, 10.000 pounds or less gross vehicle weight, on all unvegetated KBCHA tidelands below mean high tide within four corridors: (1) between Anchor Point and Bidarki Creek: (2) between Miller's Landing and the Fox River Trail; (3) between Martin River and Bear Cove; and. (4) between Seldovia and the portion of Kasitsna Bay, west of the entrance to Jakalof Bay (see enclosed map). Motorized vehicle use in these corridors is for the purpose of providing normal personal and recreational transit within and through the KBCHA.

The KBCHA was created pursuant to AS 16.20.590 to protect and preserve habitat areas especially crucial to the perpetuation of fish and wildlife, and to restrict all other uses not compatible with that primary purpose. This activity is not expected to adversely impact important habitat values.

In accordance with 5 AAC 95.770, the department hereby issues a Special Area Permit to the general public for off-road use of motorized vehicles in the KBCHA subject to the following stipulations:

- 1. The off-road use of vehicles greater than 10,000 pounds gross vehicle weight, and the use of construction equipment, including tracked or excavating equipment are <u>not</u> included in this authorization.
- 2. Harassment of wildlife, including any activity that displaces wildlife, is prohibited, excepting legal and permitted hunting, fishing, and gathering of fish and game.

2

Issued: December 16, 2014 Expires: December 31, 2015

- 3. No vehicle shall be operated below the ordinary high water line (vegetation line) of any river, lake, or stream specified to contain anadromous fishes.
- 4. No fuel shall be stored, nor vehicles leaking fuels, oils, hydraulic, or cooling fluids shall be operated on the tidelands of the KBCHA.

The vehicle owner and the operator are responsible for the actions of persons who participate in the approved activity. For any activity that requires an individual Special Area Permit, as identified in 5 AAC 95.20, the individual shall notify the Division of Habitat, at the above letterhead address or telephone number, and obtain written approval in the form of an individual Special Area Permit prior to commencement of the activity. Any action that increases the project's overall scope or that negates, alters, or minimizes the intent or effectiveness of any stipulation contained in this permit will be deemed a significant deviation from the approved plan. The final determination as to the significance of any deviation and the need for a permit amendment is the responsibility of the Division of Habitat. Therefore, it is recommended you consult the Division of Habitat immediately when a deviation from the approved plan is being considered.

This letter constitutes a permit issued under the authority of 5 AAC 95. Please be advised that this determination applies only to activities regulated by the Division of Habitat. This determination does not relieve you of your responsibility to secure other permits; state, federal, or local. You are still required to comply with all other applicable laws.

In addition to the penalties provided by law, this permit may be terminated or revoked for failure to comply with its provisions or failure to comply with applicable statutes and regulations. The permittee shall mitigate any adverse effect upon fish or wildlife, their habitat, or any restriction or interference with public use that the commissioner determines may be expected to result from, or which actually results from, the permittee's activity, or which was a direct result of the permittee's failure to: 1) comply with a permit condition or a provision of 5 AAC 95; or 2) correct a condition or change a method foreseeably detrimental to fish and wildlife, or their habitat.

You shall indemnify, save harmless, and defend the department, its agents, and its employees from any and all claims, actions or liabilities for injuries or damages sustained by any person or property arising directly or indirectly from permitted activities or your performance under this permit. However, this provision has no effect if, and only if, the sole proximate cause of the injury is the department's negligence.

This permit decision may be appealed in accordance with the provisions of AS 44.62.330-630.

Issued: December 16, 2014 Expires: December 31, 2015

Sincerely,

Sam Cotten, Acting Commissioner

By:

Ginny Litchfield

Kenai Peninsula Area Manager ADF&G, Habitat Division

Enclosures: Maps

cc:

KRC File

By email only:

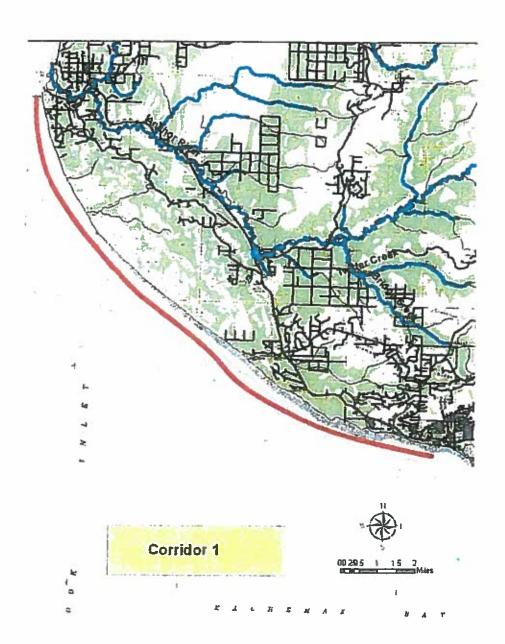
AWT Homer

ADF&G Homer, Anch.

COE - KFO

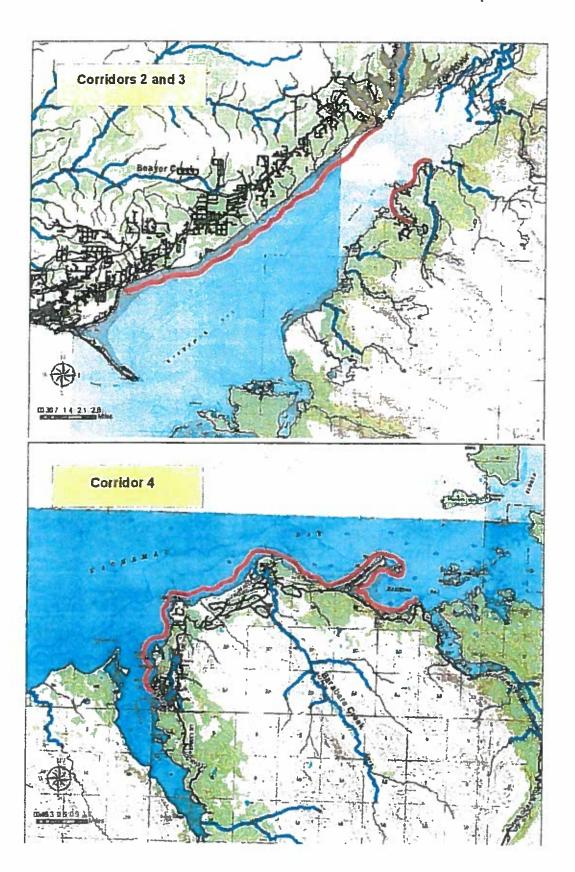
4

Issued: December 16, 2014 Expires: December 31, 2015



5

Issued: December 16, 2014 Expires: December 31, 2015



Title 5. Fish and Game

Chapter 95 . Fish and Game Habitat

Section 420. Activities requiring a special area permit

5 AAC 95.420. Activities requiring a special area permit

- (a) No person or governmental agency may engage in the following uses or activities within a special area without first obtaining a special area permit following the procedures of 5 AAC 95.700 5 AAC 95.760:
- (1) construction, placement, or continuing use of any improvement, structure, or real property within a special area:
- (2) destruction of vegetation;
- (3) detonation of an explosive other than a firearm;
- (4) excavation, surface or shoreline altering activity, dredging, filling, draining, or flooding:
- (5) natural resource or energy exploration, development, production, or associated activities;
- (6) water diversion or withdrawal;
- (7) off-road use of wheeled or tracked equipment unless the commissioner has issued a general permit under 5 AAC 95.770;
- (8) waste disposal, placement, or use of a toxic substance;
- (9) grazing or animal husbandry; and
- (10) any other activity that is likely to have a significant effect on vegetation, drainage, water quality, soil stability, fish, wildlife, or their habitat, or which disturbs fish or wildlife other than lawful hunting, trapping, fishing, viewing, and photography.
- (b) The commissioner makes the final determination as to whether a specific activity is subject to the provisions of this chapter.

History: Eff. 6/5/86, Register 98

Authority: AS 16.05.020

AS 16,05,050

AS 16.05.251

AS 16.05.255

AS 16.20.060

AS 16.20.094

AS 16.20.096

AS 16.20.162

AS 16.20.530





DISCLAIMER: The data displayed herein is neither a legally recorded map nor survey an should only be used for general reference purposes. Kenai Peninsula Borough assume no liability as to the accuracy of any data displayed herein. Original source document should be consulted for accuracy verification.



CITY MANAGER'S REPORT



Office of the City Manager

491 East Pioneer Avenue Homer, Alaska 99603

citymanager@cityofhomer-ak.gov (p) 907-235-8121 x2222 (f) 907-235-3148

City Manager's Report

TO: Mayor Wythe and Homer City Council

FROM: Katie Koester, City Manager

DATE: August 10, 2015

SUBJECT: City Manager's Report

ADOT and Pioneer Avenue; Reduced Plowing This Winter

Alaska Department of Transportation and Public Facilities (ADOT) central region staff met with me, City Planner Abboud and Public Works Director Meyer to discuss Pioneer Avenue Rehabilitation. Pioneer Avenue Rehabilitation is included in the Statewide Transportation Improvement Plan (STIP). In 2014 ADOT informed the City Council that, due to funding reasons, they were not able to construct the rehabilitation of Pioneer to the original standard that had been proposed: widened roadway, five foot bike lanes, new drainage, sidewalks, lighting, landscaping and pedestrian safety improvements. A revised project was proposed that the Council supported but could not accept ownership of (Resolution 14-063(A)). Council asked for the revised scope to include painted pedestrian walkway islands and LED walkway signs. ADOT has come back to City staff requesting the City take over maintenance of Pioneer in exchange for some of these improvements. Staff maintained that the position established in Resolution 14-063(A), that proposed improvements for the revised scope, which primarily consist of painted lines, are not sufficient to warrant taking over maintenance of Pioneer Avenue. Pioneer is an expensive road to maintain, the City receives \$36,000 from the State just for winter maintenance of Pioneer. ADOT still plans on proceeding with a resurfacing project under the revised scope proposed in 2014.

DOT staff also highlighted cuts in their Maintenance and Operations budget that would impact the timeline for plowing major roads. They warned that the less traveled roads such as East End, West Hill, and East Hill could take longer to get to, depending on the severity of the snow event.

Response Agreements for Increased Tanker Traffic Contingency Planning

Fire Chief Painter met with representatives from Resolve Marine Salvage and Firefighting and T & T Salvage. As part of their contingency planning for the increase in tanker traffic and the possibility of the LNG project they have asked that all fire departments with coastal access sign a consent agreement so that they can list HVFD as a potential resource in case of a vessel fire. In turn they are offering training opportunities, mostly, which can be of some benefit, especially if the LNG project moves forward. Once operational, there could be LNG tankers traversing Kachemak Bay every 16 hours or so, not to mention the existing vessel traffic. The

Page 2 of 2 CITY MANAGER'S REPORT August 10, 2015

City attorney has reviewed the agreement and has no issues with it. HVFD can only commit what resources are available at the time. This partnership is consistent with City of Homer's prioritization of safety in Kachemak Bay (See copies of response agreements, attached).

Flood Insurance

The Planning Department is working with FEMA and the National Floodplain Management Program to reduce flood insurance rates for home and business owners in Homer. Through a series of efforts from the Planning Department, Fire Department and Public Works that include planning, outreach and mitigation, City of Homer reduces the risk from flood damage. As a result, areas of the City receive a lower insurance score which translates into a discount on flood insurance. With flood insurance becoming more standard for many mortgages, this represents an important 'behind the scenes' way City services directly help residents.

Dump Truck

In the last City Manager's report I brought to your attention three urgent vehicle needs: a dump truck for Public Works, an ambulance for the Fire Department and a patrol car for the Police Department. It is my preference to deal with these needs in the context of the 2016 budget when we have a better idea of revenue. However, the purchase of a replacement dump truck cannot wait until 2016; the Public Works Department needs it in the summer for road maintenance projects. In the winter, it becomes a sander for sanding roads and repairing water mains. Furthermore, a new dump truck is 6-9 months out. Public Works has investigated options which are detailed in the attached memo. I would like to bring to the Council an ordinance at the next meeting authorizing the purchase of the dump truck for \$150,000. This would have to come out of the general fund fund balance (current balance \$5.7M) as there is a negative balance in the Public Works fleet reserve account. However, we do have the option to finance the vehicle. I am concerned that financing just puts the issue off to future operating budgets. Also, we would be paying 2-3% interest while we have money sitting in the bank making minimal interest.

Enc:

Response agreements with Resolve Marine Salvage and Firefighting and T & T Salvage Resolution 14-063(A)

Memorandum 15-135 from Public Works Superintendent Gardner

Consent Agreement For Vessel Response Plan

This agreement is entered into in accordance with 33 Code of Federal Regulations ("CFR") Part 155, Salvage and Marine Firefighting Requirements: Vessel Response Plans for Oil; Final Rule dated Wednesday, December 31, 2008 ("Regulation").

Specifically, 33 CFR Part 155 mandates a vessel owner or operator to ensure, by contract or other approved means, that adequate response resources are available to respond to firefighting related incidents with a potential or actual fire, to prevent loss of life, damage or destruction of the vessel, or damage to the marine environment. 33 CFR Part 155 prohibits a vessel from conducting oil transport or transfer operations unless it has a response plan meeting these regulations. Accordingly, the parties agree and acknowledge the vessel plan holder benefits from the local public service fire department's consent.

The Homer Volunteer Fire Department (HVFD) of the City of Homer, Alaska, is a fire department with the ability to respond to marine fires within its jurisdiction. Based on the HVFD response to fires, including marine fires within its jurisdiction, HVFD gives its consent to be listed in Vessel Response Plans as a responsive public sector fire responder within HVFD's jurisdiction. By giving consent, it is agreed and understood the HVFD is not obligated in any way to respond to a casualty under this Agreement and neither the undersigned vessel plan holder nor resource provider will require the HVFD to make such a response. Any response is at the sole discretion of the HVFD. The HVFD shall retain full operational control of its activities during the duration of its response as per the USCG Area Contingency Plan and local standard operating guidelines. The parties recognize that, after responding to a marine fire, the HVFD may seek reimbursement for its response expenses from the benefiting vessel.

Whenever the HVFD responds to a marine fire, the undersigned plan holder or resource provider may dispatch its privately-hired commercial firefighting personnel and equipment to the scene of a vessel fire within 24 hours, unless it is evident that, after consultation with the HVFD, such resources are not necessary. Should privately hired commercial fire response be dispatched to the scene, command and control of the response will remain with the HVFD unless such control is relinquished by the HVFD, at HVFD's sole discretion.

The HVFD may, from time to time, be invited to participate in drills and exercises directly related to marine fire response. If HVFD personnel are available to attend, the HVFD will be reimbursed for such attendance at rates mutually agreeable to both parties in advance. The Homer Volunteer Fire Department will respond as outlined by the current USCG Area Contingency Plan and will respond based on mutual aid requests made by or through regional mutual aid groups or by local mutual aid understandings.

This agreement may be terminated by either party by giving the other party thirty (30) days written notice of such termination.

City of Homer,	Resolve Marine Group, as Resource Provide
By: Later Koestes	Ву:
Name: Katie Koesfer	Name:
Title: Coty Manager Date: 8.3.15	Title:
Date: 8-3-15	Date:

Consent Agreement For Vessel Response Plan

This agreement is entered into in accordance with 33 Code of Federal Regulations ("CFR") Part 155, Salvage and Marine Firefighting Requirements: Vessel Response Plans for Oil; Final Rule dated Wednesday, December 31, 2008 ("Regulation").

Specifically, 33 CFR Part 155 mandates a vessel owner or operator to ensure, by contract or other approved means, that adequate response resources are available to respond to firefighting related incidents with a potential or actual fire, to prevent loss of life, damage or destruction of the vessel, or damage to the marine environment. 33 CFR Part 155 prohibits a vessel from conducting oil transport or transfer operations unless it has a response plan meeting these regulations. Accordingly, the parties agree and acknowledge the vessel plan holder benefits from the local public service fire department's consent.

The Homer Volunteer Fire Department (HVFD) of the City of Homer, Alaska, is a fire department with the ability to respond to marine fires within its jurisdiction. Based on the HVFD response to fires, including marine fires within its jurisdiction, HVFD gives its consent to be listed in Vessel Response Plans as a responsive public sector fire responder within HVFD's jurisdiction. By giving consent, it is agreed and understood the HVFD is not obligated in any way to respond to a casualty under this Agreement and neither the undersigned vessel plan holder nor resource provider will require the HVFD to make such a response. Any response is at the sole discretion of the HVFD. The HVFD shall retain full operational control of its activities during the duration of its response as per the USCG Area Contingency Plan and local standard operating guidelines. The parties recognize that, after responding to a marine fire, the HVFD may seek reimbursement for its response expenses from the benefiting vessel.

Whenever the HVFD responds to a marine fire, the undersigned plan holder or resource provider may dispatch its privately-hired commercial firefighting personnel and equipment to the scene of a vessel fire within 24 hours, unless it is evident that, after consultation with the HVFD, such resources are not necessary. Should privately hired commercial fire response be dispatched to the scene, command and control of the response will remain with the HVFD unless such control is relinquished by the HVFD, at HVFD's sole discretion.

The HVFD may, from time to time, be invited to participate in drills and exercises directly related to marine fire response. If HVFD personnel are available to attend, the HVFD will be reimbursed for such attendance at rates mutually agreeable to both parties in advance. The Homer Volunteer Fire Department will respond as outlined by the current USCG Area Contingency Plan and will respond based on mutual aid requests made by or through regional mutual aid groups or by local mutual aid understandings.

This agreement may be terminated by either party by giving the other party thirty (30) days written notice of such termination.

City of Homer,	T & T Salvage, as Resource Provider
By: Hate Westy	Ву:
Name: Katie Koester	Name:
Date: 8.3.15	Title:
Date: 8.3.15	Date:

1 CITY OF HOMER 2 **HOMER, ALASKA** 3 Mayor 4 RESOLUTION 14-063(A) 5 6 A RESOLUTION OF THE CITY COUNCIL OF HOMER, ALASKA, EXPRESSING SUPPORT FOR THE ALASKA DEPARTMENT OF 7 8 TRANSPORTATION AND PUBLIC FACILITIES (ADOT/PF) 9 PIONEER AVENUE REHABILITATION PROJECT SCOPE OF 10 WORK AND PROVIDING SPECIFIC COMMENTS. 11 12 WHEREAS, Alaska Department of Transportation and Public Facilities (ADOT/PF) 13 Central Region planners and engineers visited the City Administration on May 23, 2014 to 14 discuss State Transportation Improvement Program (STIP) Amendment Number 9 and 15 specifically, a proposed scope of work for the Pioneer Avenue Rehabilitation Project; and 16 17 WHEREAS, The City had proposed a STIP project for Pioneer Avenue that included a 18 widened roadway, five foot bike lanes on either side of the road, a reconstructed drainage system, new sidewalks, new lighting, landscaping, and pedestrian safety improvements 19 (described as a 3R project); and 20 21 22 WHEREAS, DOT/PF informed the City that the formula for distributing federal highway funds has changed resulting in significantly less money for community roads, that the 23 \$10,164,000 price tag for the City request was unaffordable, and that if the City stood firm on 24 its request, it could set the project back years and possibly jeopardize funding altogether; and 25 26 27 WHEREAS, DOT/PF has proposed a scaled back, \$3,498,000 project that attempts to 28 incorporate some of the City's requests; particularly with respect to bike lanes and pedestrian safety (described as a 1R project); and 29 30 WHEREAS, DOT/PF's proposal includes narrowing the driving lanes and the center turn 31 lane to 10 feet, adding 4.5 foot bike lanes on either side of the road, adding pedestrian refuges, - 32 repaving, and adding a stop control beacon at the intersection of Pioneer and Main; and 33 34 WHEREAS, If this project were accepted by the City, design could start late this year 35 36 with construction potentially taking place in 2016; and

37

75

WHEREAS, DOT/PF stated that limited drainage work could be done as part of this 38 project however, major systematic upgrades would require more funds than they had available 39 and waiting for those funds could set the project back years; and 40 41 WHEREAS, DOT/PF indicated further that it was willing to wait for the City to raise 42 funds on its own from other sources to do drainage work and sidewalk and lighting upgrades 43 but if it took too long, the existing money could be jeopardized and moved to another project; 44 45 and 46 47 WHEREAS, The City indicated to ADOT/PF that it was not inclined to assume ownership responsibility for Pioneer Avenue unless the roadway and right-of-way is widened, 48 and some the major drainage issues were addressed first. 49 50 51 NOW, THEREFORE, BE IT RESOLVED that the Homer City Council hereby expresses its 52 support for ADOT/PF's Pioneer Avenue Rehabilitation Project Scope of Work. 53 BE IT FURTHER RESOLVED that the Council offers the following specific comments for 54 consideration: 55 The pedestrian walkway islands be painted into the road as opposed to raised 56 platforms. 57 The State consider putting in flashing LED walkway signs and push button activation at 58 crosswalk signs. 59 60 PASSED AND ADOPTED BY THE HOMER CITY COUNCIL this 9th day of June, 2014. 61 62 and the second second CITY OF HOMER 64 1001 1 65 66 67 68 ATTEST: 69 70 71 Ø∕JOHNSON, MMC, CITY CLERK 72 73 Fiscal Note: N/A 74

CITY OF HOMER PUBLIC WORKS DEPARTMENT

Dan Gardner, PW Superintendent 3575 Heath St. Homer, Alaska 99603

 $\begin{array}{ccc} & \text{Fax:} & (907)235\text{-}3145 \\ \text{EMAIL:} & \underline{dgardner@ci.homer.ak.us} \end{array}$

Telephone: (907)235-3170

Memorandum 15-135

To: Katie Koester, City Manager

From: Dan Gardner, Public Works Superintendent

Date: August 4, 2015

Subject: Purchase of New 10-Yard Dump Truck

As you know, our thirty-four year old dump truck has been taken out of service as of four weeks ago. This is due to extensive frame damage that is cost prohibitive to repair. Feelers were put out to multiple companies in an attempt to obtain repair estimates. No one was willing to take on the work, but one did estimate that the cost would be \$50,000 were they to take on the project. This would not make sense to do on a vehicle this old.

This vehicle is considered a necessity to our work fleet. Without it, we are left with only one truck. We often use both truck simultaneously, and one backs up the other when it is down for repairs or maintenance. In the winter, one has the large sander unit installed, which leaves the other truck for hauling snow, hauling waste excavation and fill material for repairs, and other hauling needs that arise. In the summer and fall, simultaneous operations of ditching, culvert replacements, water/sewer repairs, fire hydrant repairs, etc. require the use of two trucks.

To purchase a new truck and dump body, we can take advantage of the State's purchase contract which gives us about a \$27,000 savings when compared to normal retail for the same truck. This makes buying new rather than used attractive because the city isn't paying that depreciation to a used truck owner. We have looked hard at some used trucks, and even sent our road foreman and head mechanic to look at one on the peninsula, but it would not be a wise decision due to the age of the vehicle and the costs to get it set up properly for us. Most available used vehicles that would be reasonable choices are located in the lower 48, and would require sending personnel to survey the truck and costly shipping expenses. Many of these used vehicles rival or meet the cost of a new vehicle under the State's purchase contract.

We currently have a quote for \$149,989 for a new Mack truck through the State's purchase contract complete with new dump body from Construction Machinery Industrial, in Anchorage. I am requesting approval to make this purchase as soon as possible.

Page 2 of 2 MEMORANDUM 15-135 CITY OF HOMER

The City could pay for the truck outright through reserve funds, or obtain a lease/loan. Through Construction Machinery, we can obtain a lease purchase with approximately \$18,000 down payment, and 60 monthly payments of around \$2,300 with an interest rate of 2.833%.

This request is <u>not</u> for an upgrade, but for maintaining the existing fleet and maintenance needs.



Office of the City Clerk

491 East Pioneer Avenue Homer, Alaska 99603

clerk@cityofhomer-ak.gov (p) 907-235-3130 (f) 907-235-3143

Memorandum

TO: MAYOR AND CITY COUNCIL

FROM: MELISSA JACOBSEN, CMC, DEPUTY CITY CLERK

DATE: August 4, 2015

SUBJECT: BID REPORT

RFP AMBULANCE BILLING AND COLLECTION SERVICES - Sealed proposals for Ambulance Billing and Collection Services will be received at the Office of the City Clerk, City Hall, City of Homer, 491 East Pioneer Avenue, Homer, Alaska, until 3:00 p.m., Tuesday, August 25, 2015, at which time they will be publicly opened and read. The time of receipt will be determined by the City Clerk's time stamp. Proposals received after the time fixed for the receipt of the proposals shall not be considered. All proposers must submit a City of Homer Plan Holders Registration form to be on the Plan Holders List and to be considered responsive. Plan Holder Registration forms and Request for Proposal Specifications are available online at http://www.cityofhomer-ak.gov/rfps

ITB 2015 CAMP FEE COLLECTION CABIN – SURPLUS SALE - The City of Homer is selling the camp fee collection cabin that is located at 3735 Homer Spit Road. This 3-sided log cabin was constructed in 1999 on location. The building and its decking sit on 16 creosote pilings that are approximately six feet in overall length. The building purchase will include the entire structure, porch, roofing, bathroom fixtures, sink cabinet, and pilings. The handicap access ramp and any furniture currently in the building is not included. All proposers must submit a City of Homer Plan Holders Registration form to be on the Plan Holders List and to be considered responsive. Plan Holder Registration forms and Request for Proposal Specifications are available online at http://www.cityofhomer-ak.gov/rfps

ITB CITY OF HOMER JANITORIAL SERVICES - The City of Homer is requesting bids to contract for janitorial services for the following buildings: Airport Terminal – 7 x Week, City Hall – 4 x Week, Harbormaster Office – 4 x Week, Library – 6 x Week, Police Department – 5 x Week, Port Maintenance – 2 x Week, Public Works Department – 5 x Week, STP Ops Building – 2 x Week. The bidder may bid to provide services for one or all of the buildings; however, a contract for each building may be awarded separately. Each contract will be for a one (1) year term January 1, 2016 through December 31, 2016, and may be extended for two (2) consecutive one (1) year terms by mutual consent of the City and the Contractor. Bids must be submitted no later than 2:00 p.m. on September 3, 2015 to the Homer City Clerk's Office at which time they will be publicly opened and read. The time of receipt will be determined by the City Clerk's time stamp. Bids received after the time fixed for the receipt of the bids shall not be considered. All bidders must submit a City of Homer Plan Holders Registration form to be on the Plan Holders List and to be considered responsive. Plan holder registration forms and Plans and Specifications are available online at http://www.cityofhomer-ak.gov/rfps

CITY ATTORNEY REPORT

COMMITTEE REPORTS

PENDING BUSINESS



Finance Department

491 East Pioneer Avenue Homer, Alaska 99603

finance@cityofhomer-ak.gov (p) 907-235-8121 (f) 907-235-3140

Memorandum 15-118

TO: Mayor Wythe and Homer City Council

FROM: John Li, Finance Director and Carey Meyer, Public Works Director

THROUGH: Katie Koester, City Manager

DATE: July 21, 2015

SUBJECT: Water and Sewer Rate Recommendations for 2015

Pursuant to HCC 14.08.080 and 14.04.040 water and sewer rates shall be reviewed annually and amended as necessary.

- 1. 2014 is the first year the *Consumption Based Rate Model* took effect. Comparing the actual revenues and the projected revenues, the overall (water & sewer together) actual is higher than overall projected (budgeted) by \$109,063 (\$180,499 -\$71,436 see CAFR page 70). However, the actual Water Revenue is higher than projected by \$363,394 (\$182,895 + \$180,499 Audit page 70) and the actual Sewer Revenue is lower than projected by \$254,331 (Audit page 70). Projected values are dependent on two main factors: the consumption level in which there was a conservation factor built in during the creation the current model and the accuracy of the model-capture of the newly established billing class (the Lift Station Zone) by the billing system. With the actual data from 2014 and part of 2015, the 2016 projections could be more realistic.
- 2. In fiscal year 2014, Water & Sewer Operations result in an actual surplus of \$63,932. Please see FY 2014 Audited Financials (CAFR page 72). Backing out the investment income and the non-budgeted special assessment revenue, Water and Sewer Operations still have a \$23,073 surplus.
- 3. During 2015 budgeting process, Public Works had done an extensive review on personnel allocations between Water & Sewer Special Revenue Fund and the Public Works functions. From January through June, each of the past six months of 2015 is showing an average of 13% per month labor cost reduction relative to the respective month of 2014 as the result of the reorganization. It translated to a total of \$100,000 reduced labor cost (S, W, & B) for the first half of the year, which is in line with the budgeted expectations.

Page 2 of 2 MEMORANDUM 15-118 CITY OF HOMER

Based on the above three reasons, the <u>Consumption Based Rate Model</u> at the current rate level may prove to be sufficient to achieve the original objectives the Council set out to accomplish.

RECOMMENDATION: Approve Memorandum 15-118 to maintain water and sewer rates at their current level.

City of Homer, Alaska

Utility Special Revenue Fund Schedule of Revenues, Expenditures and Changes in Fund Balance - Budget and Actual

Year Ended December 31, 2014	Budget	Actual	Variance
Revenues			
Sales taxes	\$ 1,200,000	\$ 1,247,502	\$ 47,502
Intergovernmental:			
Capital grants	-	302,864	302,864
State of Alaska PERS relief	112,810	315,140	202,330
Total intergovernmental	112,810	618,004	505,194
Charges for services:			
Water charges and connection fees	1,768,622	1,951,517	182,895
Sewer charges and connection fees	1,926,141	1,671,810	(254,331)
Total charges for services	3,694,763	3,623,327	(71,436)
·			
Water and sewer special assessments Investment income		438,088 3,845	438,088 3,845
Other	180,499	37,511	(142,988)
Total Revenues	5,188,072	5,968,277	780,205
Expenditures			
Water:			
Pumping system	101,262	63,396	37,866
Treatment plant and operations testing	568,708	560,888	7,820
Distribution system and reservoir	330,117	394,190	(64,073)
Water meters	139,995	132,675	7,320
Water hydrants	180,499	153,700	26,799
Adminstration	668,079	978,568	(310,489)
Total water	1,988,660	2,283,417	(294,757)
Sewer:			
Pumping system	839,949	889,621	(49,672)
Collection system	175,919	157,053	18,866
Administration	670,265	751,554	(81,289)
Total sewer	1,686,133	1,798,228	(112,095)
Debt service:			
Principal	859,226	812,933	46,293
Interest	194,647	186,987	7,660
Debt deobligated	-	1,580,014	(1,580,014)
Total debt service	1,053,873	2,579,934	(1,526,061)
Capital outlay	-	671,683	(671,683)
Total Expenditures	4,728,666	7,333,262	(2,604,596)
Excess of Revenues Over (Under) Expenditures	459,406	(1,364,985)	(1,824,391)
Other Financing Sources (Uses)			
Transfers in	-	180,499	180,499
Transfers out	(20,300)	(20,300)	-
Change in Fund Balance	\$ 439,106	(1,204,786)	\$ (1,643,892)
Fund Balance, beginning		3,012,653	
Fund Balance, ending		\$ 1,807,867	
i una baiance, chang		φ 1,007,007	

City of Homer, Alaska

Utility Special Revenue Fund

Combining Schedule of Revenues, Expenditures and Changes in Fund Balances (Deficits)

Intergovernmental	Year Ended December 31, 2014	Utility Operations	D	HAWSP ebt Service		Utility Capital Projects		Utility Reserves		Total Utility Fund
Intergovernmental:	Revenues Sales tayes	s -	s.	1 247 502	s.		\$	_	\$	1 247 502
Gapital grants - - 302,864 - 305,140 Total intergovermental 315,140 - 302,864 - 618,004 Charges for services: Water charges and connection fees 1,951,517 - - 1,951,517 Water charges and connection fees 1,951,817 - - 1,671,810 Total charges for services 3,623,327 - - - 1,671,810 Total charges for services 3,623,327 - - - 3,623,327 Water and sewer special assessments - 430,088 - - - 3,623,327 Water and sewer special assessments - 3,623,327 - - - 3,623,327 Water and sewer special assessments - 430,088 - - - 3,623,327 Water and sewer special assessments - 3,623,327 - - - 3,623,327 Water and sewer special assessments - 3,623,327 - - - 3,623,327 <td></td> <td></td> <td>Ψ</td> <td>1,247,002</td> <td>Ψ</td> <td></td> <td>Ψ</td> <td></td> <td>Ψ</td> <td>1,247,002</td>			Ψ	1,247,002	Ψ		Ψ		Ψ	1,247,002
Total intergovernmental 315,140 - 302,864 - 818,04	· ·	_		-		302,864		-		302,864
Charges for services: Water charges and connection fees	State of Alaska PERS relief	315,140		-		· -		-		315,140
Water charges and connection fees 1,951,517 - - 1,951,517 Sewer charges and connection fees 1,671,810 - - 1,671,810 Total charges for services 3,823,327 - - - 3,823,323 Water and sewer special assessments - 438,088 - - - 438,088 Investment income 3,845 - - - 3,845 Other 37,511 - - - 3,845 Other 3,979,823 1,685,990 302,848 - - 5,968,277 Expenditure -	Total intergovernmental	315,140		-		302,864		-		618,004
Sewer charges and connection fees 1,671,810 - - 1,671,810 Total charges for services 3,623,327 - - - 3,623,327 Water and sewer special assessments investment income 3,845 - - - 3,845 Other 37,511 - - - 3,845 Other 3,979,823 1,685,590 302,684 - 5,968,277 Expenditures -	Charges for services:									
Total charges for services	Water charges and connection fees	1,951,517		-		-		-		1,951,517
Water and sewer special assessments a. 438,088 b. 5. 438,088 c. 3.845	Sewer charges and connection fees	1,671,810		-		-		-		1,671,810
Total Revenues 3,845 3,845 Other 37,511 3,845 Other 37,511 3,845 Other 37,511 3,7511 Total Revenues 3,979,823 1,685,590 302,864 5,968,277 Expenditures Sustem Sustem	Total charges for services	3,623,327		-		-		-		3,623,327
Total Revenues 3,845 3,845 Other 37,511 3,845 Other 37,511 3,845 Other 37,511 3,7511 Total Revenues 3,979,823 1,685,590 302,864 5,968,277 Expenditures Sustem Sustem	Water and sewer special assessments	_		438 U88		_		_		438 U88
Other 37,511 - - - 37,511 Total Revenues 3,979,823 1,685,590 302,864 - 5,988,277 Expenditures Water: Pumping system 63,396 - - 60,396 Treatment plant and operations testing 560,888 - - 506,888 Distribution system and reservoir 394,190 - - - 394,190 Water meters 132,675 - - - 153,700 Administration 799,332 219,236 - - 153,700 Administration 799,332 219,236 - - 2,283,417 Sewer: - - - - - 2,283,417 Sewer: -		3 845		-00,000						
Pumping system				-		-		-		
Water: Pumping system 63,396 - - 63,396 - - 63,396 - - 63,396 - - 560,888 - 560,888 - - 560,888 - - 560,888 - - 560,888 - - 560,888 - - - 560,888 394,190 - - - 394,190 - - - 152,676 - - 152,676 - - 153,700 - - - 153,700 - - - 153,700 - - - 976,568 - - - 976,568 - - - 976,568 - - - 976,568 - - - 976,568 -	Total Revenues	3,979,823		1,685,590		302,864		-		5,968,277
Water: Pumping system 63,396 - - 63,396 - - 63,396 - - 63,396 - - 560,888 - 560,888 - - 560,888 - - 560,888 - - 560,888 - - 560,888 - - - 560,888 394,190 - - - 394,190 - - - 152,676 - - 152,676 - - 153,700 - - - 153,700 - - - 153,700 - - - 976,568 - - - 976,568 - - - 976,568 - - - 976,568 - - - 976,568 -	Expenditures									
Treatment plant and operations testing 560,888 - - 560,888 Distribution system and reservoir 394,190 - - 394,190 Water meters 132,675 - - 132,675 Water hydrants 153,700 - - - 153,700 Administration 759,332 219,236 - - 2,83,417 Sewer: Total water 2,064,181 219,236 - - 2,283,417 Sewer: Pumping system 889,621 - - - 889,621 Collection system 157,053 - - - 751,554 Total sewer 1,798,228 - - - 751,554 Total sewer 1,798,228 - - - 1,798,228 Debt service: - - 812,933 - - 1,798,228 Principal - - 812,933 - - 812,933 Interest 497 <	•									
Distribution system and reservoir 394,190 - - - 394,190 Water meters 132,675 - - 132,675 Water hydraths 153,700 - - 153,700 Adminstration 759,332 219,236 - - 2,283,417 Sewer: - - - 2,283,417 Sewer: - - - - 2,283,417 Sewer: - - - - 2,283,417 Collection system 157,053 - - - 157,053 Administration 751,554 - - - 157,053 Administration 1,798,228 - - - 17,98,228 Debt service: - - - - - 17,98,228 Principal - - - - - - 17,98,228 Debt service: - - - - - - -	Pumping system	63,396		-		-		-		63,396
Water meters 132,675 - - 1 132,675 Water hydrants 153,700 - - - 153,700 Adminstration 759,332 219,236 - - 978,588 Total water 2,064,181 219,236 - - 2,283,417 Sewer: Pumping system 889,621 - - - 889,621 Collection system 889,621 - - - 889,621 Collection system 157,053 - - - 157,053 Administration 751,554 - - - 157,053 Administration 751,554 - - - 157,053 Administration 1,798,228 - - - 157,053 Total sewer 1,798,228 - - - 158,022 Principal - - 812,933 - - - 182,933 Interest 497 186,49	Treatment plant and operations testing	560,888		-		-		-		560,888
Water hydrants Administration 153,700 759,332 - 19,236 - 10,230,20 - 153,700 759,585 Total water 2,064,181 219,236 - 10,230,233,477 - 2,283,477 Sewer: Sewer: - 10,200,233,200 - 10,200,200,200 - 10,200,200 - 10,200,200,200 - 10,200,200 - 10,200,200,200 - 10,200,200 - 10,200,200,200 - 10,200,200 - 10,200,200,200 - 10,200,200 - 10,200,20	Distribution system and reservoir	394,190		-		-		-		394,190
Administration 759,332 219,236 - - 978,568 Total water 2,064,181 219,236 - - 2,283,417 Sewer: Pumping system 889,621 - - - 889,621 Collection system 157,053 - - - 157,554 Administration 751,554 - - - 751,554 Total sewer 1,798,228 - - - 1,798,228 Debt service: Principal - 812,933 - - 812,933 Interest 497 186,490 - - 186,987 Debt deobligated - 1,580,014 - - 2,579,934 Capital outlay - 2,975 553,356 115,352 671,683 Total Expenditures 3,862,906 2,801,648 553,356 115,352 7,333,262 Excess of Revenues Over (Under) - - 2,975 553,356 115,352	Water meters	132,675		-		-		-		132,675
Total water 2,064,181 219,236 - - 2,283,417 Sewer: Pumping system 889,621 - - - 889,621 Collection system 157,053 - - - 157,053 Administration 751,554 - - - 751,554 Total sewer 1,798,228 - - - 1,798,228 Debt service: Principal - 812,933 - - 812,933 Interest 497 186,490 - - 186,937 Debt deobligated - 1,580,014 - - 1,580,014 Total debt service 497 2,579,437 - - 2,579,934 Capital outlay - 2,975 553,356 115,352 671,683 Total Expenditures 3,862,906 2,801,648 553,356 115,352 7,333,262 Excess of Revenues Over (Under) Expenditures 116,917 (1,116,058) (250,492) (1	Water hydrants	153,700		-		-		-		153,700
Sewer: Pumping system 889,621 - - - 889,621 Collection system 157,053 - - - 157,053 Administration 751,554 - - - 751,554 Total sewer 1,798,228 - - - 1,798,228 Debt service: Principal - 812,933 - - 812,933 Interest 497 1,864,900 - - 1,580,987 Debt deobligated - 1,580,014 - - 2,579,934 Total debt service 497 2,579,437 - - 2,579,934 Total debt service 497 2,579,437 - - 2,579,934 Capital outlay - 2,975 553,356 115,352 671,683 Total Expenditures 3,862,906 2,801,648 553,356 115,352 7,333,262 Excess of Revenues Over (Under) 5 1,116,058 (250,492) (115,352) (1,364,985)	Adminstration	759,332		219,236		-		-		978,568
Pumping system 889,621 - - 889,621 Collection system 157,053 - - - 157,053 Administration 751,554 - - - 751,554 Total sewer 1,798,228 - - - 1,798,228 Debt service: ************************************	Total water	2,064,181		219,236		-		-		2,283,417
Collection system Administration 157,053 751,554 751,554 Total sewer 1,798,228 1,798,228 Debt service: Principal	Sewer:									
Administration 751,554 - - - 751,554 Total sewer 1,798,228 - - - 1,798,228 Debt service: Principal - 812,933 - - 812,933 Interest 497 186,490 - - 186,987 Debt deobligated - 1,580,014 - - 1,580,014 Total debt service 497 2,579,437 - - 2,579,934 Capital outlay - 2,975 553,356 115,352 671,683 Total Expenditures 3,862,906 2,801,648 553,356 115,352 7,333,262 Excess of Revenues Over (Under) Expenditures 116,917 (1,116,058) (250,492) (115,352) (1,364,985) Other Financing Sources (Uses) Eliminating transfers (213,184) (277,421) 277,421 213,184 - Transfers in 180,499 - - - - 180,499 Transfers out	Pumping system	889,621		-		-		-		889,621
Total sewer 1,798,228 - - - - 1,798,228 Debt service: Principal - 812,933 - - 812,933 Interest 497 186,490 - - 186,987 Debt deobligated - 1,580,014 - - 1,580,014 Total debt service 497 2,579,437 - - 2,579,934 Capital outlay - - 2,975 553,356 115,352 671,683 Total Expenditures 3,862,906 2,801,648 553,356 115,352 7,333,262 Excess of Revenues Over (Under) Expenditures 116,917 (1,116,058) (250,492) (115,352) (1,364,985) Other Financing Sources (Uses) Eliminating transfers (213,184) (277,421) 277,421 213,184 - Transfers in 180,499 - - - - 180,499 Transfers out (20,300) - - - - (20,	Collection system	157,053		-		-		-		157,053
Debt service: Principal - 812,933 812,933 Interest 497 186,490 1,580,014 Total debt service 497 2,579,437 2,579,934 Capital outlay - 2,975 553,356 115,352 671,683 Total Expenditures 3,862,906 2,801,648 553,356 115,352 7,333,262 Excess of Revenues Over (Under) Expenditures 116,917 (1,116,058) (250,492) (115,352) (1,364,985) Other Financing Sources (Uses) Eliminating transfers (213,184) (277,421) 277,421 213,184 - 180,499 Transfers out (20,300) 1 (20,300) Change in Fund Balances (Deficits), beginning 2,879,718 (2,788,208) (1,061,356) 3,982,499 3,012,653	Administration	751,554		-		-		-		751,554
Principal Interest - 812,933 - - 812,933 Interest - - 812,933 Interest - - 812,933 Interest - - 186,987 Interest - 186,987 Interest - 186,987 Interest - 1,580,014 Interest - - 1,580,014 Interest - - 1,580,014 Interest - - 2,579,934 Interest - - - 2,579,934 Interest -<	Total sewer	1,798,228		-		-		-		1,798,228
Interest 497 186,490 - - 186,987 Debt deobligated - 1,580,014 - - 1,580,014 - - 1,580,014 - 1,580,014 - - 1,580,014 - - 1,580,014 - - 1,580,014 - - 1,580,014 - - 1,580,014 - - 1,580,014 - - 1,580,014 - - 2,579,934 - - 2,579,934 - - 2,579,934 - - 2,975 553,356 115,352 671,683 - - - - - - - - -	Debt service:									
Debt deobligated - 1,580,014 - - 1,580,014 Total debt service 497 2,579,437 - - 2,579,934 Capital outlay - 2,975 553,356 115,352 671,683 Total Expenditures 3,862,906 2,801,648 553,356 115,352 7,333,262 Excess of Revenues Over (Under) Expenditures 116,917 (1,116,058) (250,492) (115,352) (1,364,985) Other Financing Sources (Uses) Eliminating transfers (213,184) (277,421) 277,421 213,184 - Transfers in 180,499 - - - 180,499 Transfers out (20,300) - - - (20,300) Change in Fund Balances 63,932 (1,393,479) 26,929 97,832 (1,204,786) Fund Balances (Deficits), beginning 2,879,718 (2,788,208) (1,061,356) 3,982,499 3,012,653	Principal	-		812,933		-		-		812,933
Total debt service 497 2,579,437 - - 2,579,934 Capital outlay - 2,975 553,356 115,352 671,683 Total Expenditures 3,862,906 2,801,648 553,356 115,352 7,333,262 Excess of Revenues Over (Under) Expenditures 116,917 (1,116,058) (250,492) (115,352) (1,364,985) Other Financing Sources (Uses) Eliminating transfers (213,184) (277,421) 277,421 213,184 - Transfers in 180,499 - - - - 180,499 Transfers out (20,300) - - - - (20,300) Change in Fund Balances 63,932 (1,393,479) 26,929 97,832 (1,204,786) Fund Balances (Deficits), beginning 2,879,718 (2,788,208) (1,061,356) 3,982,499 3,012,653		497		186,490		-		-		186,987
Capital outlay - 2,975 553,356 115,352 671,683 Total Expenditures 3,862,906 2,801,648 553,356 115,352 7,333,262 Excess of Revenues Over (Under) Expenditures (1,116,058) (250,492) (115,352) (1,364,985) Other Financing Sources (Uses) Eliminating transfers (213,184) (277,421) 277,421 213,184 - Transfers in 180,499 - - - 180,499 Transfers out (20,300) - - - (20,300) Change in Fund Balances 63,932 (1,393,479) 26,929 97,832 (1,204,786) Fund Balances (Deficits), beginning 2,879,718 (2,788,208) (1,061,356) 3,982,499 3,012,653	Debt deobligated	-		1,580,014		-		-		1,580,014
Total Expenditures 3,862,906 2,801,648 553,356 115,352 7,333,262 Excess of Revenues Over (Under) Expenditures 116,917 (1,116,058) (250,492) (115,352) (1,364,985) Other Financing Sources (Uses) Eliminating transfers (213,184) (277,421) 277,421 213,184 - Transfers in 180,499 - - - - 180,499 Transfers out (20,300) - - - - (20,300) Change in Fund Balances 63,932 (1,393,479) 26,929 97,832 (1,204,786) Fund Balances (Deficits), beginning 2,879,718 (2,788,208) (1,061,356) 3,982,499 3,012,653	Total debt service	497		2,579,437		-		-		2,579,934
Excess of Revenues Over (Under) Expenditures 116,917 (1,116,058) (250,492) (115,352) (1,364,985) Other Financing Sources (Uses) Eliminating transfers (213,184) (277,421) 277,421 213,184 - Transfers in 180,499 180,499 Transfers out (20,300) (20,300) Change in Fund Balances 63,932 (1,393,479) 26,929 97,832 (1,204,786) Fund Balances (Deficits), beginning 2,879,718 (2,788,208) (1,061,356) 3,982,499 3,012,653	Capital outlay	-		2,975		553,356		115,352		671,683
Expenditures 116,917 (1,116,058) (250,492) (115,352) (1,364,985) Other Financing Sources (Uses) Eliminating transfers (213,184) (277,421) 277,421 213,184 - Transfers in 180,499 - - - - 180,499 Transfers out (20,300) - - - - (20,300) Change in Fund Balances 63,932 (1,393,479) 26,929 97,832 (1,204,786) Fund Balances (Deficits), beginning 2,879,718 (2,788,208) (1,061,356) 3,982,499 3,012,653	Total Expenditures	3,862,906		2,801,648		553,356		115,352		7,333,262
Expenditures 116,917 (1,116,058) (250,492) (115,352) (1,364,985) Other Financing Sources (Uses) Eliminating transfers (213,184) (277,421) 277,421 213,184 - Transfers in 180,499 - - - - 180,499 Transfers out (20,300) - - - - (20,300) Change in Fund Balances 63,932 (1,393,479) 26,929 97,832 (1,204,786) Fund Balances (Deficits), beginning 2,879,718 (2,788,208) (1,061,356) 3,982,499 3,012,653	Excess of Revenues Over (Under)									
Eliminating transfers (213,184) (277,421) 277,421 213,184 - Transfers in Transfers out 180,499 - - - - 180,499 Transfers out (20,300) - - - - (20,300) Change in Fund Balances 63,932 (1,393,479) 26,929 97,832 (1,204,786) Fund Balances (Deficits), beginning 2,879,718 (2,788,208) (1,061,356) 3,982,499 3,012,653	Expenditures	116,917		(1,116,058)		(250,492)		(115,352)		(1,364,985)
Eliminating transfers (213,184) (277,421) 277,421 213,184 - Transfers in Transfers out 180,499 - - - - 180,499 Transfers out (20,300) - - - - (20,300) Change in Fund Balances 63,932 (1,393,479) 26,929 97,832 (1,204,786) Fund Balances (Deficits), beginning 2,879,718 (2,788,208) (1,061,356) 3,982,499 3,012,653	Other Financing Sources (Uses)									
Transfers in Transfers out 180,499 (20,300) (20,300) 180,499 (20,300) (20,300) 180,499 (20,300) (20,300)		(213,184)		(277,421)		277,421		213,184		-
Change in Fund Balances 63,932 (1,393,479) 26,929 97,832 (1,204,786) Fund Balances (Deficits), beginning 2,879,718 (2,788,208) (1,061,356) 3,982,499 3,012,653	-			-		-		-		180,499
Fund Balances (Deficits), beginning 2,879,718 (2,788,208) (1,061,356) 3,982,499 3,012,653	Transfers out	(20,300)		-		-		-		(20,300)
	Change in Fund Balances	63,932		(1,393,479)		26,929		97,832		(1,204,786)
Fund Balances (Deficits), ending \$ 2,943,650 \$ (4,181,687) \$ (1,034,427) \$ 4,080,331 \$ 1,807,867	Fund Balances (Deficits), beginning	2,879,718		(2,788,208)	(1,061,356)		3,982,499		3,012,653
	Fund Balances (Deficits), ending	\$ 2,943,650	\$	(4,181,687)	\$ (1,034,427)	\$	4,080,331	\$	1,807,867

CITY OF HOMER 1 2 **HOMER, ALASKA** 3 City Manager/ Public Works Director 4 5 **RESOLUTION 15-066** 6 7 A RESOLUTION OF THE HOMER CITY COUNCIL ESTABLISHING CONDITIONS UNDER WHICH BENEFITTED PROPERTY OWNERS WILL 8 9 BE ALLOWED TO CONNECT TO THE PROPOSED KACHEMAK DRIVE AND SHELLFISH AVENUE/SOUTH SLOPE DRIVE WATER MAINS 10 PART BEING **INSTALLED** AS OF HOMER WATER 11 STORAGE/DISTRIBUTION IMPROVEMENTS (PHASE I). 12 13 WHEREAS, The City of Homer has secured a State grant which will pay for 70% of the 14 cost of the water main extension project; and 15 16 WHEREAS, Benefitted property owners should be responsible for the cost of the main 17 extension not covered by the grant; and 18 19 20 WHEREAS, The conditions should take into account the issues documented in Memorandum 15-117 prepared by Public Works. 21 22 23 NOW, THEREFORE, BE IT RESOLVED that the City Council of Homer, Alaska, establishes the following conditions under which benefitting property owners will be allowed to connect 24 to the proposed Kachemak Drive and Shellfish Avenue/South Slope Drive water mains being 25 installed as part of Homer Water Storage/Distribution Improvements (Phase I): 26 27 1) If grant funds are used to pay for the construction of the water mains, property 28 owners will be required to pay for that portion of the cost not covered by the grant 29 (expected to be 30% of the cost of the project) in a lump sum payment before 30 31 connection to the main is allowed. Property owners will also be required to install 32 their own water service from the main to the property line. 2) No connection will be allowed until public piped sewer service is available to the 33 34 lot requesting water service. 35 If a special assessment district to provide both water and sewer mains is created; costs 36 37 will be shared by benefitted property owners as provided for in Homer City Code 38 (currently 25% HAWSP/75% property owners). Grant funds would be reallocated to project(s) that benefit the entire community. 39 40 PASSED AND ADOPTED by the Homer City Council this 27th day of July, 2015. 41

42

Page 2 of 2 RESOLUTION 15-066 CITY OF HOMER CITY OF HOMER MARY E. WYTHE, MAYOR ATTEST: JO JOHNSON, MMC, CITY CLERK

Fiscal Note: N/A

1 2	CITY OF HOMER HOMER, ALASKA
3	City Manager/
4	Public Works Director
5	RESOLUTION 15-066(S)
6	
7	A RESOLUTION OF THE HOMER CITY COUNCIL ESTABLISHING
8	CONDITIONS UNDER WHICH BENEFITTED PROPERTY OWNERS WILL
9	BE ALLOWED TO CONNECT TO THE PROPOSED KACHEMAK
10	DRIVE AND SHELLFISH AVENUE/SOUTH SLOPE DRIVE WATER MAINS
11	BEING INSTALLED AS PART OF HOMER WATER
12	STORAGE/DISTRIBUTION IMPROVEMENTS (PHASE I).
13	
14 15	WHEREAS, The City of Homer has secured a State grant which will pay for 70% of the cost of the water main extension project along Kachemak Drive Phase III ; and
16	cost of the water main extension project along kachemak brive rhase in, and
17	WHEREAS, Benefitted property owners should be responsible for the cost of the main
18	extension not covered by the grant; and
19	extension not covered by the grant, and
20	WHEREAS, Connecting the water line at Kachemak Drive Phase III will provide
21	redundancy in the water system and benefit all users of City of Homer water; and
22	redundancy in the water system and benefit att users of city of fromer water, and
23	WHEREAS, The conditions should take into account the issues documented in
24	Memorandum 15 117 prepared by Public Works.
25	memorandum 15 111 prepared by Lablie Works.
26	WHEREAS, Property owners along Kachemak Drive Phase III will benefit from the
27	grant for the main extension of the water line; and
28	
29	WHEREAS, Benefitted property owners should be responsible for the cost of the
30	main extension not covered by the grant; and
31	
32	WHEREAS, Because piped water has the potential to introduce more water into
33	soils that suffer from drainage issues along Kachemak Drive via individual septic
34	systems, lot owners should not be allowed to hook up to piped water service until they
35	are also hooked up to piped sewer; and
36	
37	WHEREAS, It is a benefit to the property owners and the City to install water and
38	sewer simultaneously.
39	
40	NOW, THEREFORE, BE IT RESOLVED that the City Council of Homer, Alaska, establishes
41	the following conditions under which benefitting benefited property owners will be allowed
42	to connect to the proposed Kachemak Drive and Shellfish Avenue/South Slope Drive water

81 82

83

84

43 mains being installed as part of Homer Water Storage/Distribution Improvements (Phase +): can form a Kachemak Drive Phase III water and sewer special assessment district. 44 45 1) If grant funds are used to pay for the construction of the water mains, Benefited 46 property owners will be required to pay for that portion of the cost not covered by 47 the grant (expected to be 30% of the cost of the project) in a lump sum payment 48 before connection to the main is allowed. Property owners will also be required to 49 install their own water service from the main to the property line, through a 50 51 special assessment district. 2) No connection will be allowed until public piped sewer service is available to the 52 lot requesting water service. Benefited property owners will be required to 53 install their own water service from the main to the property line. 54 3) Benefited property owners will be required to pay for 75% of the cost of sewer 55 main extension as provided for in Homer City Code (currently 25%) 56 HAWSP/75% property owners). 57 4) No connection to City water will be allowed until City piped sewer service is 58 available to the lot requesting water service. 59 60 If a special assessment district to provide both water and sewer mains is created; costs 61 will be shared by benefitted property owners as provided for in Homer City Code 62 (currently 25% HAWSP/75% property owners). Grant funds would be reallocated to 63 project(s) that benefit the entire community. 64 65 PASSED AND ADOPTED by the Homer City Council this 27th 10th day of July August, 66 67 2015. 68 CITY OF HOMER 69 70 71 72 MARY E. WYTHE, MAYOR 73 74 75 ATTEST: 76 77 78 JO JOHNSON, MMC, CITY CLERK 79 80

Fiscal Note: Water Storage and Distribution Improvements Municipal Matching Grant No. 40909 in the amount of \$1,922,577. Kachemak Drive Phase III property owners pay 30% of the cost of the water main extension. Kachemak Drive Phase III property owners pay 75% of the cost for sewer improvements while HAWSP pays 25%.



Public Works 3575 Heath Street Homer, AK 99603

publicworks@cityofhomer-ak.gov (p) 907- 235-3170 (f) 907-235-3145

Memorandum 15-117

TO: Katie Koester - City Manager

FROM: Carey Meyer – Public Works Director

DATE: July 21, 2015

SUBJECT: Council Decisions - Kachemak Drive/Shellfish Avenue Water Main

ADEC Grant - Water Storage/Distribution Improvements (Phase I)

With the signing of the ADEC grant agreement and bidding of the project later this summer, several issues need to be addressed by the Council.

Background: Over the last 20 years, water mains have been extended into areas that did not have water service through the use of assessment districts (where the cost of the improvements were borne by the benefitted property owners with help from the Homer Accelerated Water and Sewer Program - 25% HAWSP/75% property owners). Sewer mains were installed at the same time water was being extended. The extension of water main along Kachemak Drive and across Shellfish Avenue will be using grant funds that are expected to pay for 70% of the cost of the project.

- 1) Under what conditions will benefitted property owners be allowed to connect to the new water mains?
- 2) Does the sewer main need to be in place before allowing connections to the water main?
- 3) Will grant monies (used previously for improvement that indirectly benefitted the entire community) be used to reduce the cost of improvements that directly benefit a particular neighborhood?

Discussion:

Normally, property owners through a SAD (Special Assessment District) process get access to long term, low interest financing that allows for the cost of the project to be paid back over a twenty year period. In this case, there is no SAD. The City has in the past created deferred assessments which do not become due until a connection is made. In 2014, the City Council declined to authorize the creation of deferred assessments for this project.

Normally, property owners use more water when connected to a water main than when they haul water or use an on-site well. Allowing connections to water mains without sewer mains being present, is expected to put more water into adjacent on-site septic system absorption fields. Since many septic systems in Homer are in relatively impermeable soils and/or areas

Page 2 of 2 MEMORANDUM 15-117 CITY OF HOMER

with high groundwater tables, allowing access to water mains without sewer mains can create public health concerns. Along Kachemak Drive it could increase groundwater flows and arguably have negative impacts on bluff erosion.

If grant monies are used to fund construction and property owners are assessed for 100% of the cost of the project, ADEC has indicated that they would consider this as "double-dipping." The grant monies could be reallocated to complete Phase II or III improvements that benefitted the entire community ("A" Frame Pressure Reduction Station Replacement for example).

Recommendation

City Council pass a resolution establishing conditions under which benefitted property owners will be allowed to connect to the proposed Kachemak Drive and Shellfish Avenue/South Slope Drive water mains being installed as part of Homer Water Storage/Distribution Improvements (Phase I) as follows:

- 1) If grant funds are used to pay for the construction of the water mains, property owners will be required to pay for that portion of the cost not covered by the grant (expected to be 30% of the cost of the project) in a lump sum payment before connection to the main is allowed. Property owners will also be required to install their own water service from the main to the property line.
- 2) No connection will be allowed until public piped sewer service is available to the lot requesting water service.

If a special assessment district to provide both water and sewer mains is created; costs will be shared by benefitted property owners as provided for in Homer City Code (currently 25% HAWSP/75% property owners). Grant funds would be reallocated to project(s) that benefit the entire community.



Office of the City Manager

491 East Pioneer Avenue Homer, Alaska 99603

citymanager@cityofhomer-ak.gov (p) 907-235-8121 x2222 (f) 907-235-3148

Memorandum 15-136

TO: Mayor Wythe and Homer City Council

FROM: Katie Koester, City Manager

DATE: August 5, 2015

SUBJECT: Memo on Resolution 15-066(S)

The purpose of this memo is to explain the changes made in substitute Resolution 15-066(S). The City of Homer received a grant to pay for 70% of water storage distribution projects. These projects include completing the water main extension on Kachemak Drive Phase III and Shellfish Avenue / South Slope Drive. Resolution 15-066 established conditions by which property owners along those routes could hook up to water. The substitute before you makes the following changes to Resolution 15-066:

- 1) **Original** specified that property owners could not hook up to water until they had access to City sewer. However, no mechanism was provided to construct City sewer. **Substitute** requires property owners to enter into a special assessment district (SAD) for water and sewer at the same time. The property owners still benefit from the grant paying for a large portion (70%) of the water main extension project. Property owners have already initiated a SAD for sewer. Resolution 15-066(S) will give the City Clerk direction for the terms and conditions of the SAD.
- 2) **Original** made the entire amount a property owner owes for the water main extension due at hook up.
 - **Substitute** incorporates the amount a property owner owes for the water main extension into an SAD. This ensures that all properties pay for the improvement and offers City financing to the property owners.
- 3) **Original** establishes the same conditions for Kachemak Drive Phase III and Shellfish Avenue / South Slope Drive property owners to hook up to the water main extension. **Substitute** only addresses the conditions for Kachemak Drive Phase III. The reality is they are two different projects. Shellfish Avenue / South Slope Drive property owners do not have the same soil and drainage issues associated with septic systems. Furthermore, this neighborhood does not have sewer immediately adjacent. Installing a sewer main extension in the Shellfish / South Slope neighborhood would require the development of an additional subdivision that is not feasible at this time. Conditions for Shellfish / South Slope properties to connect to the main extension will be brought forward at a later time once Public Works Director Meyer has had an opportunity to hold a neighborhood meeting with affected property owners.

How to Treat Lots Owned by State of Alaska

At the July 27th meeting Councilmember Roberts asked about lots owned by the State of Alaska and how they would be treated in the SAD. There is nothing in Alaska Statutes or Homer City Code that exempts State land from paying an assessment. Nevertheless there are no State properties in Phase III. There are 32 parcels within the district. Two parcels are owned by the City. Five parcels are owned by Kachemak Moose Habitat. The 5 Moose Habitat parcels are all exempted from real property tax because they are used for community purposes. They may file an exemption for the water sewer assessments (as they did with their property in Phase II). Council can exempt certain lands that will not be developed due to conservation easements or owned by organizations that conserve land for public purposes and or habitat protection. With this in mind the City should recover 25 assessments for Phase III.

Sec. 29.46.010. Assessment and proposal.

(a) A municipality may assess against the property of a state or federal governmental unit and private real property to be benefited by an improvement all or a portion of the cost of acquiring, installing, or constructing capital improvements. The state shall pay an assessment levied, except as otherwise provided by law and subject to its right of protest under AS 29.46.020(b). If a governmental unit other than the state benefited by an improvement refuses to pay the assessment, it shall be denied the benefit of the improvement. An improvement proposal may be initiated by

(1) petition to the governing body of the owners of one-half in value of the property to be benefited; or

(2)the governing body.

(b) Notwithstanding (a) of this section, a party to a contract approved by the legislature as a result of submission of a proposed contract developed under AS 43.82 or as a result of acts by the legislature in implementing the purposes of AS 43.82, is exempt, as specified in the contract, from assessment under this chapter against real property associated with the approved qualified project that is subject to the contract. This subsection applies to home rule municipalities.

(AS 43.82 is the Alaska Stranded Gas Development Act)



Department of Environmental Conservation

DIVISION OF WATER

Post Office Box 111800 Juneau, Alaska 99811-1800 Main: 907.465.5300 Fax: 907.465.5177 www.dec.alaska.gov

July 1, 2015

Ms. Katie Koester City Manager City of Homer 491 East Pioneer Avenue Homer, AK 99603

RE: Grant Offer: Water Storage and Distribution Improvements (MMG No. 40909)

Dear Ms. Koester:

Enclosed for signature is the Grant Offer in the amount of \$1,922,577 for the Water Storage and Distribution Improvements Municipal Matching Grant No. 40909.

If satisfactory, please sign and return the original, along with a formal resolution. In the resolution the Grantee must agree to accept responsibility to operate and maintain the proposed water utility improvements and agree to the terms and conditions of the grant offer.

Please return the signed original grant offer and resolution to the following address:

Alaska Department of Environmental Conservation
Division of Water, Municipal Matching Grants & Loans Program
Attn: MAT (Municipal Administrative Team)
P.O. Box 111800
410 Willoughby Avenue, Suite 303
Juneau, AK 99811-1800

Upon receiving the signed original grant offer and resolution, the Department will proceed with the final signature. Once the grant offer is fully signed, a copy of the fully signed document will be emailed to you for your records. If you have any questions regarding this grant offer you may contact Mike Lewis, Municipal Grants and Loans Program Manager at 907-269-7616 or Beth Verrelli, Project Engineer at 907-269-7603.

Sincerely, Michelle Hale

Director

Enclosure: MMG#40909 Grant Offer



Department of Environmental Conservation

DIVISION OF WATER

Post Office Box 111800 Juneau, Alaska 99811-1800 Main: 907.465.5300 Fax: 907.465.5177 www.dec.alaska.gov

July 1, 2015

Ms. Katie Koester City Manager City of Homer 491 East Pioneer Avenue Homer, AK 99603

RE: Grant Offer: Water Storage and Distribution Improvements (MMG No. 40909)

Dear Ms. Koester:

In accordance with AS 46.03.030, the Department of Environmental Conservation (Department) is pleased to offer the City of Homer (Grantee) a grant of funds not to exceed \$1,922,577.

<u>Project Description</u>: This is the first of three phases that will construct approximately 2,600 LF of 8-inch and 10-inch water main and a PRV station along Shellfish Avenue to interconnect two isolated pressure zones, install 4,500 LF of 12-inch water main to connect two dead end lines, and complete other related upgrades. This work will provide water to areas not currently served, and complete looped systems for improved water quality, reliability, and redundancy.

The estimated cost for this project, as provided by the Grantee, is \$2,797,000. However, pursuant to AS 46.03.030(e), the grant amount is limited to the available appropriation of \$1,922,577, and 70 percent of eligible project costs. To receive the full amount of grant funding available, eligible project costs must total at least \$2,746,538 (70 percent of this amount is equal to the funding available in this grant.)

This grant will be administered by the Department using funds which were included in the State fiscal year 2016 capital budget bill (SB26) allocation for this project.

This grant is 100% funded by state general funds.

This offer is expressly conditioned upon the Grantee accepting the offer and agreeing to comply with the terms and limitations contained herein, in 2 AAC 45.010 (enclosed), in 18 AAC 73 (enclosed), and is based upon estimated eligible project costs as itemized below:

Project Cost Summary	Estimated Eligible Project Costs
1. Administrative	\$50,000
2. Engineering Design	\$0
3. Engineering Construction	\$101,000
4. Construction	\$2,520,000
5. Equipment	\$0
6. Other	\$0
7. Project Contingencies	\$126,000
8. Total Estimated Eligible Project Costs	\$2,797,000
9. State Grant	\$1,922,577

Adjustment of expenditures within the budgeted cost items is allowed. If actual project costs are less than the total estimated eligible matching costs, the grant will be reduced to the extent necessary to comply with the percentage limitation set forth in this offer.

Grant payments will be made when expenses have been incurred and documentation has been provided to the Department along with the payment request form, unless a payment schedule is established as a special condition of this grant. Payments will normally be made monthly, but no more frequently than twice per month. All requests for payment must be submitted on the enclosed Request for Payment form. The Request for Payment form can also be found at:

http://dec.alaska.gov/water/munigrant/forms.html.

The Grantee should scan the Request for Payment Form and backup documentation and e-mail it both to the project engineer for eligibility review, and to the Municipal Administrative Team (MAT) at:

Beth.verrelli@alaska.gov DEC.Water.MGL.MAT@alaska.gov

Mail the original signed Request for Payment Form to the address noted below; backup documentation to the pay request does not need to be mailed.

If the Grantee does not have scanning capability, the Request for Payment Form and backup documentation should be mailed to:

Alaska Department of Environmental Conservation
Division of Water, Municipal Matching Grants & Loans Program
Attn: MAT (Municipal Administrative Team)
P.O. Box 111800
410 Willoughby Avenue, Suite 303
Juneau, AK 99811-1800

Pay request(s) totaling less than one thousand dollars may be held for payment until the one thousand dollar threshold is met. Upon the threshold being met, the Department will proceed with payment.

GENERAL GRANT CONDITIONS

- 1. <u>Plan Approval</u>: The Grantee agrees to obtain plan and specification approval from the Department in accordance with 18 AAC 73.020 prior to issuing a Notice to Proceed with Construction to a contractor.
- 2. Contract Award and Contractor Bonding Requirements:
 - a. The Grantee agrees to bid construction contracts exceeding \$50,000. Adequate time (not less than 30 days) shall be allowed between the date of formal advertisement and the date of bid opening unless a formal waiver is received.
 - b. The Grantee agrees to submit procedures for award of construction contracts of less than \$50,000 to the Department for prior approval when means other than the competitive bidding process are proposed.
 - c. The Grantee must require the contractor to furnish performance and payment bonds in accordance with AS 36.25.010.
 - d. If local or federal ordinances or regulations also apply to the contract award or contractor bonding requirements for this project, the most stringent requirements shall apply.
 - e. The Grantee agrees to provide the Department with a summary of itemized bid tabulations, a copy of the Notice to Proceed, and a copy of the construction contract.
- 3. <u>Change Orders</u>: The Grantee agrees that all project change orders will be submitted to the Department for approval in accordance with 18 AAC 73.020(e).
- 4. <u>Project Completion</u>: The Grantee agrees to provide sufficient local funding to match State and federal grant assistance and to ensure the completion of a properly functioning project in accordance with 18 AAC 73.020(j).
- 5. Operation and Maintenance: The Grantee agrees to operate and maintain the completed project.
- 6. <u>Titles and Easements</u>: The Grantee agrees to obtain all titles and easements necessary to provide clear title or authority to construct and maintain the proposed project.
- 7. <u>Eligibility</u>: The Grantee acknowledges that disbursement of progress payments by the State does not constitute acceptance of any item as an eligible project cost until all project costs are audited and determined to be eligible. Ineligible project costs must be included in the final audit report.

- 8. <u>Inspection</u>: The Grantee agrees to allow, at any reasonable time, Department inspection of all project work and audit of related records and data for which this grant is offered.
- 9. Records: The Grantee agrees to maintain project accounts and records which verify the grant eligibility of project expenditures. These accounts and records shall be kept apart from nongrant eligible local records and from those records maintained for the purpose of other State or federal grant programs involved in the project.
- 10. <u>Progress Reports</u>: The Grantee agrees to submit progress reports on the proposed project with each payment request or at a minimum, quarterly.
- 11. <u>Construction Start Date</u>: The Department will in its discretion, withdraw an accepted grant if construction has not been started within one year after the date of the offer was extended in accordance with 18AAC 73.030 (f).
- 12. Grant Term Date: Funds made available to a grantee under a fully executed signed grant agreement by the Department shall be expended within three years from the start of the fiscal year in which the funds were appropriated. A one-year extension may be granted by the Department upon written request and good cause shown by the grantee. A request for extension must be submitted to the Department prior to the grant term date and will only be considered for completion of work identified in the original project description. The Department may cancel the grant and seek to have the funds de-obligated.

State Fiscal Year 2016 funds must be spent by June 30, 2018. The final pay request must be submitted by August 15, 2018.

- 13. Remaining Funds after Project Completion: If the entire grant amount is not utilized for the original scope of work, the Department will seek to de-obligate the remaining funds.
- 14. Americans with Disabilities Act: The Grantee must certify that projects and services provided under this grant are made available to the general public in compliance with the Americans with Disabilities Act of 1990.
- 15. <u>Discrimination</u>: The Grantee agrees to administer this grant in a non-discriminatory manner. No person shall be discriminated against based on race, religion, color, national origin, gender or disability.
- 16. <u>Damages</u>: The Grantee shall hold and save the Department, its officers, agents, and employees harmless from liability of any kind, including costs and expenses, for or on account of any and all suits or damages of any nature, sustained by any person or persons or property, by virtue of performance of the grantee, or any person or entity acting in place of or for the Grantee for this project.
- 17. Grant Cancellation: The Grantee acknowledges the right of the Department to rescind this grant and seek recovery of payments already made if the Grantee has provided incorrect or misleading information to the Department or if a grant condition contained herein or in 18 AAC 73 is violated. This grant offer may be terminated at any time it is in the best interest of the State to do so.

SPECIAL GRANT CONDITIONS

For the purpose of grant eligible costs July 1, 2015 is the effective date of this grant offer.

Please carefully review this grant offer, the related grant conditions, and the enclosed regulations. If satisfactory, sign and return the original, along with a formal resolution accepting the grant enacted by the City of Homer.

In the resolution the Grantee must agree to accept responsibility to operate and maintain the proposed water utility improvements and agree to the terms and conditions of this grant offer.

Mail signed originals (grant offer and resolution) to the following address:

Alaska Department of Environmental Conservation
Division of Water, Municipal Matching Grants & Loans Program
Attn: MAT (Municipal Administrative Team)
P.O. Box 111800
410 Willoughby Avenue, Suite 303
Juneau, AK 99811-1800

Acceptance of the grant is required within six months (180 days) of the date the grant offer is extended to prevent revocation of the offer. No payment can be made until this grant offer is signed by the Grantee and by the Department. Nothing in this offer, whether or not accepted, may be deemed to constitute a contractual obligation on the part of the Department until a resolution of acceptance has been received.

The Department is pleased to offer this assistance to the people of Homer.

Sincerely,

Michelle Hale

Michelle Hale

Director

Enclosures: 2 AAC 45.010 Audit Guide and Compliance Supplement for State Single Audits

18 AAC 73.010 Construction Grant Project Eligibility

Request for Payment Form

cc: The Honorable Gary Stevens, Alaska State Senate
The Honorable Paul Seaton, Alaska State House of Representatives
Beth Verrelli, ADEC Project Engineer

BY SIGNING BELOW, THE PARTIES AGREE TO BE BOUND BY THE TERMS OF THIS AGREEMENT.

City of Homer

Signature

Ratie Koester City Manager 8.3.15
Printed Name Title Date

Alaska Department of Environmental Conservation

Printed Name Title Date

1 CITY OF HOMER 2 HOMER, ALASKA 3 City Manager/ 4 **Public Works Director** 5 **RESOLUTION 15-067** 6 A RESOLUTION OF THE HOMER CITY COUNCIL ACCEPTING AN ADEC 7 MUNICIPAL MATCHING GRANT (MMG #40909) FOR THE WATER 8 STORAGE AND DISTRIBUTION IMPROVEMENT PROJECT (PHASE I), 9 ACCEPTING THE RESPONSIBILITY TO OPERATE AND MAINTAIN THE 10 IMPROVEMENT, AGREEING TO THE TERMS AND CONDITIONS OF 11 THE GRANT, AND AUTHORIZING THE CITY MANAGER TO EXECUTE 12 13 THE APPROPRIATE DOCUMENTS. 14 WHEREAS, The City applied for and secured a Municipal Matching Grant (MMG #40909) 15 through the Alaska Department of Conservation for Phase I of the Homer Water Storage and 16 Distribution Improvement project; and 17 18 WHEREAS, Part of the conditions associated with finalizing the grant is the need for 19 the City to pass a resolution formally stating that the City accepts the grant, accepts 20 responsibility to operate and maintain the improvements constructed with the funds, and 21 agrees to the terms and conditions of the grant; and 22 23 WHEREAS, City administration officials and Public Works have reviewed the grant 24 agreement and found the conditions to be acceptable. 25 26 NOW, THEREFORE, BE IT RESOLVED that the City Council of Homer, Alaska, accepts a 27 Municipal Matching Grant (MMG #40909) for Phase I of the Homer Water Storage and 28 Distribution Improvement project, accepts responsibility to operate and maintain the 29 improvements constructed with the funds, agrees to the terms and conditions of the grant, 30 and authorizes the City Manager to execute the appropriate documents. 31 32 PASSED AND ADOPTED by the Homer City Council this 27th day of July, 2015. 33 34 35 CITY OF HOMER 36 37 38 Mary E. WYTHE MAYOR 39 40 41 42

NEW BUSINESS



Office of the City Clerk

491 East Pioneer Avenue Homer, Alaska 99603

clerk@cityofhomer-ak.gov (p) 907-235-3130 (f) 907-235-3143

Memorandum 15-128

TO: MAYOR AND CITY COUNCIL

FROM: JO JOHNSON, MMC, CITY CLERK

DATE: AUGUST 4, 2015

SUBJECT: DEFERRED ASSESSMENT FOR THOM AND SEYMOUR FOR THE HOMER NATURAL

GAS SPECIAL ASSESSMENT DISTRICT

Denice Thom has applied for an assessment deferment for Kenai Peninsula Borough (KPB) Parcel Number 17932011.

Kim and Debbie Seymour have applied for an assessment deferment for KPB Parcel Number 17730262.

Pursuant to HCC 17.04.190 Deferment of assessment payments for low income residents, assessments may be deferred if the person:

- 1. Has an annual family income that is less than 125 percent of the current U.S. Health and Human Services Poverty Guidelines for Alaska;
- 2. Owns or has a life tenancy in the assessed property, and permanently resides in a single-family dwelling on the property; and
- 3. Is not determined by the City, after notice and hearing, to have been conveyed the property primarily for the purpose of obtaining the exemption.

Documentation has been shown that the applicants meet the criteria established for a deferment of assessment payments. An assessment payment deferment is subject to approval by the Council.

RECOMMENDATION:

Review the Thom and Seymour applications for natural gas assessment deferment. Take action to approve or disapprove the application.

Fiscal Impact: \$6,525.54 unpaid balance.



Office of the City Clerk

491 East Pioneer Avenue Homer, Alaska 99603

clerk@cityofhomer-ak.gov (p) 907-235-3130 (f) 907-235-3143

July 27, 2015

Denice D. Thom 4703 Rochelle Rd. Homer, AK 99603

Dear Ms. Thom,

I have reviewed your application to defer the assessment for the natural gas special assessment district. At this time your income meets the amount allowed for a deferral.

On August 10, 2015 the Homer City Council will be reviewing your request for deferral of assessment. Although your income does qualify, the deferral is subject to the approval of the City Council.

If you wish to attend the meeting you are allowed to speak to the request for deferral at the beginning of the council meeting under *Public Comments Upon Matters Already on the Agenda*. The council meeting begins at 6:00 p.m. in Cowles Council Chambers at City Hall.

I want to assure you the council packet will contain only your signed deferment request and will not include the supporting documents you filed with your request for deferment. Those documents will remain in our office as confidential, used only in determining your eligibility for the deferral.

Please let me know if you have any questions regarding this determination.

Sincerely,

Jo Johnson City Clerk



Office of the City Clerk 491 East Pioneer Avenue

Homer, Alaska 99603

clerk@cityofhomer-ak.gov (p) 907-235-3130 (f) 907-235-3143

Natural Gas Special Assessment District Deferment Request

Date Application Receiv Department/Departmen		TI	em 24	45		lenze en le P
PARCEL #: 179-320-11						
APPLICANT NAME(S)	Denice D	Thor)		2015	Suly 23
MAILING ADDRESS:	4703 Roche	lle Kd				ME 05 6 37
CITY, STATE, ZIP	Homer, Al	aska	99603		503-50	805 8-5 -8-27 7-0607
		PLEASE C	CHECK ALL	THAT APPLY		
SINGLE FAMILY	DUPLEX	□ мов	ILE HOME	Со	NDOMINIUM	APARTMENT
OWNER/PURCHA	SER OF RECORD	LIFE	ESTATE	PART C	WNER OF REC	ORD
% OWNERSHIP						

PLEASE PROVIDE THE	E FOLLOWING AS F	ROOF OF I	NCOME. CHI	ECK ALL THA	T APPLY:	
UNEARNED INC	OME - SSI, PENSIO FARE, CHILD SUPI	NS, SOCIAL PORT	-	MOST RECE	NT TAX RETUR	1
THREE MOST R	RECENT PAY STUBS	5		OTHER		
IDENTIFICATION SUB MUST BE GOVERNME WITH PHOTOGRAPH			RS LICENSE	E	MILITARY PASSPORT	
I (We) hereby apply for deferment for the special assessment on my property as provided in HCC 17.04.190 and						

understand that the deferment establishes a lien on the property in favor of the City of Homer and further understand that I must apply for this deferment by April 15th of each following year.



SIGN THIS FORM BEFORE A NOTARY PUBLIC

I, (We) the undersigned, certify that I, (We) have read this application and the answers given are true and correct to the best of my knowledge. I, (We) understand that willful misstatement is subject to punishment by fine under HCC 1.16.010

Senice I. Thom	SIGNATURE	Co-Applicant/Spouse/Owner
SIGNATURE Applicant	3.3.	Applicants operator of the second
DATE July 23, 2015	DATE	. O. arithman
STATE OF ALASKA		
THIRD JUDICIAL DISTRICT	Le Rol.	1470 S Mosses
	20172 0236	Homes, 190
THIS IS TO CERTIFY, that on the 23 day		
undersigned Notary Public, and sworn as su		eared
Denice D. Thom		is known to be the
to the death of the and the averaged the		is known to be the
individual(s) named in and who executed the execution thereof as his/her free and volunta		
therein set forth.	ary act and deed to	i the uses and purposes
therein set forth.		
IN WITNESS WHEREOF, I have hereunto set	my hand and affix	ed my notarial seal the day and
IN WITNESS WHEREOF, I have hereunto set year in this certificate first written above.	my hand and affix	ed my notarial seal the day and
	Mulin Jud NOTARY PUBLIC MY COMMISSION	cobser



Office of the City Clerk

491 East Pioneer Avenue Homer, Alaska 99603

clerk@cityofhomer-ak.gov (p) 907-235-3130 (f) 907-235-3143

July 27, 2015

Kim and Debbie Seymour 996 Hillfair Court Homer, AK 99603

Dear Mr. and Mrs. Seymour,

I have reviewed your application to defer the assessments on both of your parcels for the natural gas special assessment district. At this time your income meets the amount allowed for a deferral on parcel 17730262, where you currently reside.

The rules for allowing a deferment of assessment payments are very strict. You must permanently reside in a single-family dwelling on the property. There is no allowance for a deferment on parcel 17730263 since it does not include your single-family dwelling. Because you do not qualify for the deferral on this parcel the \$3,265.77 assessment is due on or before September 1, or a payment of \$405.27 is due by September 1, 2015.

On August 10, 2015 the Homer City Council will be reviewing your request for deferral of assessment. Although your income does qualify for parcel 17730262, the deferral is subject to the approval of the City Council.

If you wish to attend the meeting you are allowed to speak to the request for deferral at the beginning of the council meeting under *Public Comments Upon Matters Already on the Agenda*. The council meeting begins at 6:00 p.m. in Cowles Council Chambers at City Hall.

I want to assure you the council packet will contain only your signed deferment request, your letter, and the asbuilt survey documentation you provided. It will not include the supporting financial and identification documents you filed with your request for deferment. Those documents will remain in our office as confidential, used only in determining your eligibility for the deferral.

Please let me know if you have any questions regarding this determination.

Sincerely,

Jo Johnson City Clerk



City of Homer

www.cityofhomer-ak.gov

Office of the City Clerk 491 East Pioneer Avenue

Homer, Alaska 99603

clerk@cityofhomer-ak.gov (p) 907-235-3130 (f) 907-235-3143

Natural Gas Special Assessment District Deferment Request

Date Application Receiv Department/Department		ARM T	24/15	
PARCEL#:	-362-62			
APPLICANT NAME(S)	Kim a	O Debobir &	Seym	
MAILING ADDRESS:	996 H	illfair Ct		-
CITY, STATE, ZIP	Homer	, ak 99603	. 2	35-5363
		PLEASE CHECK ALL	THAT APPLY	
SINGLE FAMILY	DUPLEX	MOBILE HOME	CONDOMINIUM	APARTMENT
OWNER/PURCHA	SER OF RECORD	LIFE ESTATE	PART OWNER OF RE	CORD
% OWNERSHIP				
PLEASE PROVIDE THE	FOLLOWING AS P	ROOF OF INCOME. CHE	FCK ALL THAT APPLY:	
UNEARNED INC	OME - SSI, PENSION FARE, CHILD SUPF	NS, SOCIAL	MOST RECENT TAX RETU	RN
THREE MOST R	ECENT PAY STUBS	;	OTHER	Transfer of the set by the
IDENTIFICATION SUB MUST BE GOVERNME WITH PHOTOGRAPH		DRIVERS LICENSE	Mary Phone 816 P. (CANUSE are of Aloska 10.YPATIJIM 6 2015	A 808 12 szinin'a0 ytt
I (We) hereby apply fo	r deferment for the		PASSPORT my property as provided in	

understand that the deferment establishes a lien on the property in favor of the City of Homer and further understand that I must apply for this deferment by April 15th of each following year.



SIGN THIS FORM BEFORE A NOTARY PUBLIC

I, (We) the undersigned, certify that I, (We) have read are true and correct to the best of my knowledge. I, (is subject to punishment by fine under HCC 1.16.010	(We) understand that willful misstatement
	Delli Sepne
Ra 1	Dillu Denne
	SIGNATURE Co-Applicant/Spouse/Owner
DATE 7-8-15	DATE 7-8-15

STATE OF Alaska	
STATE OF <u>Alaska</u> Third judicial district	
THIS IS TO CERTIFY, that on the 13th day of	July , 20 <u>15</u> , before me the
undersigned Notary Public, and sworn as such, pe	
Debbie M Seymour	and
Debbie M Seymour Kim Dana Seymour	, who is known to be the
individual(s) named in and who executed the above	
execution thereof as his/her free and voluntary act	and deed for the uses and purposes
therein set forth.	
IN WITNESS WHEREOF, I have hereunto set my ha	nd and affixed my notarial seal the day and
year in this certificate first written above.	
Martin of Alexander	Bobbee Refrause TARY PUBLIC COMMISSION EXPIRES 08/06/15



Office of the City Clerk
491 East Pioneer Avenue

491 East Pioneer Avenue Homer, Alaska 99603

clerk@cityofhomer-ak.gov (p) 907-235-3130 (f) 907-235-3143

Natural Gas Special Assessment District Deferment Request

Date Application Receive Department		
PARCEL #:	-302-63	
APPLICANT NAME(S)	Kom and Dealer Seption	
MAILING ADDRESS:	196 Delya Ct	
CITY, STATE, ZIP	Honey at 9960>	235-5363
	PLEASE CHECK ALL THAT APPLY	
SINGLE FAMILY	DUPLEX MOBILE HOME CONDOMINIUM	APARTMENT
OWNER/PURCHA	SER OF RECORD LIFE ESTATE PART OWNER OF REC	CORD
% OWNERSHIP		
% OWNERSHIP		
	E FOLLOWING AS PROOF OF INCOME. CHECK ALL THAT APPLY:	
PLEASE PROVIDE THE	E FOLLOWING AS PROOF OF INCOME. CHECK ALL THAT APPLY: COME - SSI, PENSIONS, SOCIAL LFARE, CHILD SUPPORT MOST RECENT TAX RETUR	RN
PLEASE PROVIDE THE UNEARNED INC SECURITY, WEL	COME - SSI, PENSIONS, SOCIAL FARE, CHILD SUPPORT MOST RECENT TAX RETUR	
PLEASE PROVIDE THE UNEARNED INC SECURITY, WEL	COME - SSI, PENSIONS, SOCIAL FARE, CHILD SUPPORT RECENT PAY STUBS OTHER	Acordinate Constituting
PLEASE PROVIDE THE UNEARNED INC SECURITY, WEL	COME - SSI, PENSIONS, SOCIAL FARE, CHILD SUPPORT RECENT PAY STUBS OTHER BASIL R. REALISE SIZE OF A SIZ	B My Comm

I (We) hereby apply for deferment for the special assessment on my property as provided in HCC 17.04.190 and understand that the deferment establishes a lien on the property in favor of the City of Homer and further understand that I must apply for this deferment by April 15th of each following year.



SIGN THIS FORM BEFORE A NOTARY PUBLIC

I, (We) the undersigned, certify that I, (We) have reare true and correct to the best of my knowledge.	ad this applica	ation and the answers given
is subject to punishment by fine under HCC 1.16.0		^
f fin	Dul	lu Symour
	- Wulle	i Dymu
SIGNATURE Applicant	SIGNATURE	Co-Applicant/Spouse/Owner
DATE	DATE	7-8-15
DATE		,
STATE OF Alaska		
Third JUDICIAL DISTRICT		
THIS IS TO CERTIFY, that on the 13th day of	July	, 20 <u>15</u> , before me the
undersigned Notary Public, and sworn as such,	personally app	peared
Debbie M. Seymour	and	
Debbie M. Seymour Kim Dana Seymour	, who	is known to be the
individual(s) named in and who executed the ab	ove application	n, and acknowledged to me the
execution thereof as his/her free and voluntary a	ct and deed fo	or the uses and purposes
therein set forth.		
	*	
IN WITNESS WHEREOF, I have hereunto set my	hand and affix	ed my notarial seal the day and
year in this certificate first written above.		
	0	~ ^ R
(SEAL) Notary Public	Robbe	e R Klause
	IOTARY PUBLIC IY COMMISSION	EXPIRES 8/06/15
		•

Kim and Debbie Seymour 996 Hillfair Court Homer, Alaska 99603 907-235-5363

July 21, 2015

To whom it may concern,

We are requesting a deferment in the natural gas property tax assessment on both pieces of our property.

Many years ago we purchased the second piece of property because of how our house is placed on the lot. As the lot lines now sit we would have no side or front yard as the second lot line cuts along the north side of our house feet from our back door and also cuts across the front in a pie shaped wedge, leaving no front yard. Our deck, steps, garden shed and fence which is attached to the house are all on the second lot.

It is our intention to erase this lot line and make both lots into one piece of property. We have no intention of selling the second lot or building a house on it either. We love the natural wooded area and want to keep it that way for local wildlife. We still owe a mortgage on our home but plan to do this in a couple of years when our home is paid for.

In addition 9 years ago Kim had a life altering accident when his back was crushed in an accident. Numerous surgeries, (where he almost died), he is disabled and unable to do the work he once could. He is also looking at another back fusion this fall. We lost three businesses as a result. We've sold almost everything we can, except our home, to survive. We are trying to live on his social security and some small job that Debbie has. She is also unable to work a 9-5 job because of her back issues.

We are asking for your help with this assessment deferment. At this stage in our live we can't incur anymore expenses as we don't have the means to pay them.

Respectfully

Kim and Debbie Seymour

hut Leymon

Didlu Leymon

States Complete Control of the American C

Control of the

The same of the first of

न्याप्रकेष्ट है। इस स्वरंग के अने के अने के अस्ति है। इस स्वरंग के स्वरंग के साथ के साथ के साथ के स्वरंग के अप अस्ति के

In the first of the control of the c

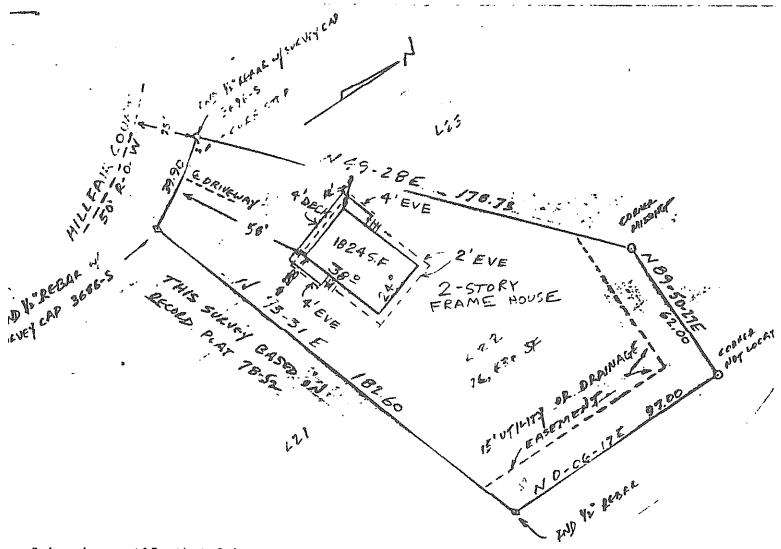
The complete of the property of the complete o

The state of the second state of a state of the state

And the second of the second s

Park best to

THE WAY TO SEE THE SEE SEE



I hereby certify that I have surveyed the following property:

Lot 22, Block 3, Lakeside Village, and that no encroachments exist as of this date.

Exclusion Rote:

It is the responsibility of the owner to determine the existence of any easement, covenants, or restrictions which do not appear on the recorded subdivision plat. Under no circumstances should any data hereon be used for construction or for establishing boundary or fence lines.



ASBUILT SURVEY OF
LOT 22 BLOCK 3 LAKESIDE VILLAGE
LOCATED IN THE E1 NE1 S20, T6S
R13W, SM AS RECORDED ON PLAT
78-52 HOMER RECORDING DISTRICT,
THIRD JUDICIAL DISTRICT, STATE OF
ALASKA.

CLIENT: SANFORD BEACHY P.O. BOX 800 HOMER, AK. 99603

SURVEYOR: ROGER IMHOFF P.O. BOX 2588 HOMER, AK. 99603


DATE: 8-31-83

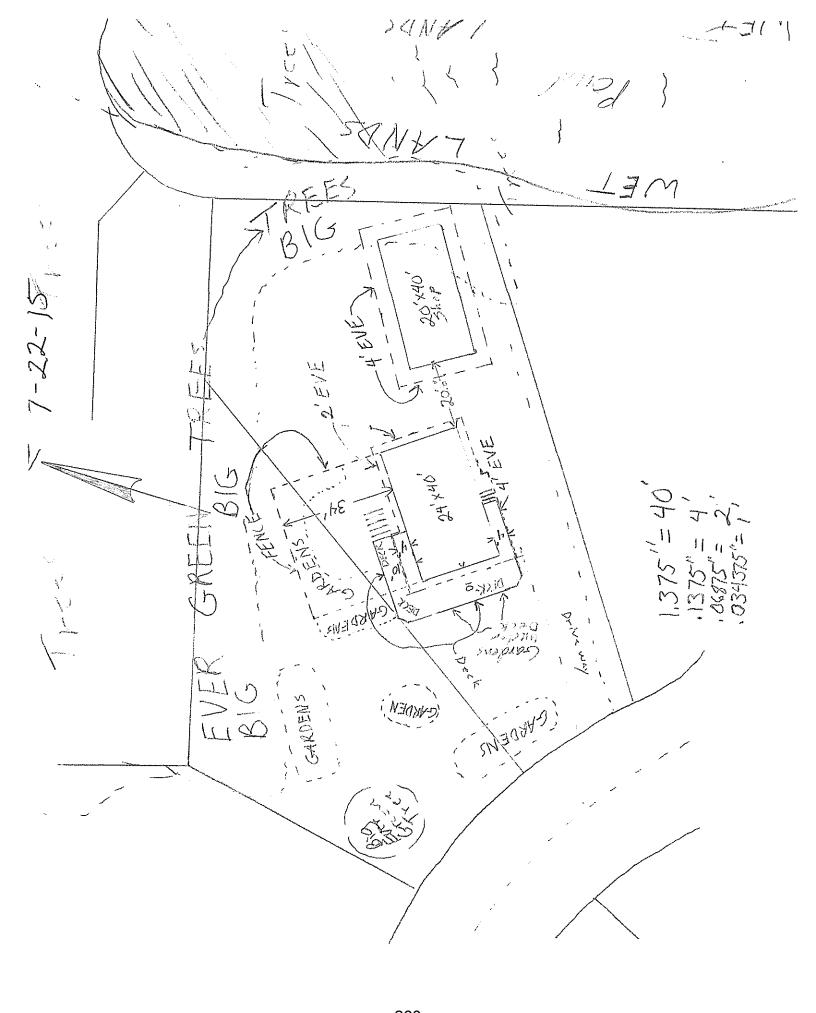
SCALE: 1" = 40"

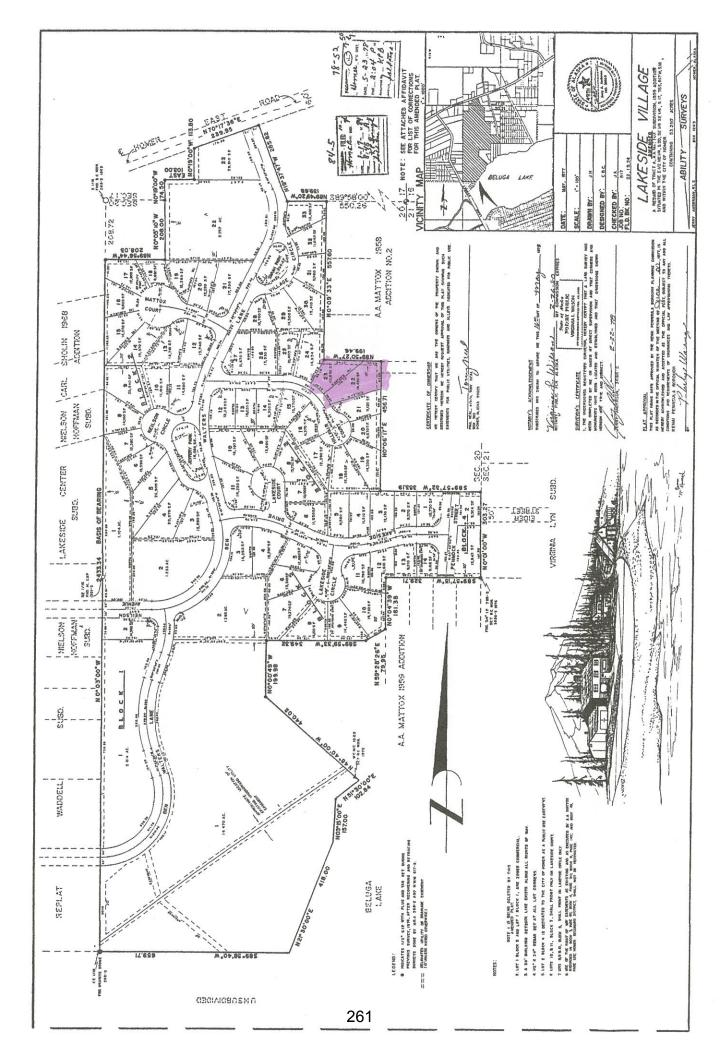
DRAWN: RI

UPPATE

26 OLT 85







RESOLUTIONS

CITY OF HOMER 1 2 **HOMER, ALASKA** City Clerk/ 3 **Public Works Director** 4 5 **RESOLUTION 15-070** 6 7 A RESOLUTION OF THE HOMER CITY COUNCIL AWARDING THE CONTRACT FOR THE PUBLIC WORKS EQUIPMENT STORAGE 8 9 BUILDING TO THE FIRM OF STEINER'S NORTH CONSTRUCTION, INC. OF HOMER, ALASKA, IN THE AMOUNT OF 10 \$82,451 AND AUTHORIZING THE CITY MANAGER TO EXECUTE THE 11 APPROPRIATE DOCUMENTS. 12 13 WHEREAS, The City Council authorized in the 2015 budget a capital expenditure of 14 \$150,000 to construct a storage shed to protect Public Works equipment and materials; and 15 16 WHEREAS, In accordance with the Procurement Policy the Invitation to Bid was 17 advertised in the Homer News on July 16 and 23, 2015, posted on the Clerk's home page, and 18 sent to two in-state plans rooms; and 19 20 21 WHEREAS, Bids were due by 2:00 p.m. on Tuesday, August 4, 2015 and six bids were 22 received by the City Clerk's Office; and 23 WHEREAS, Bids were publicly opened and read on August 4, 2015 and the firm of 24 Steiner's North Star Construction, Inc. of Homer, Alaska, was determined to be the low 25 responsive bidder in the amount of \$82,451, which was below the engineer's estimate; and 26 27 28 WHEREAS, Steiner's North Star Construction, Inc. is qualified to complete the work; 29 and 30 31 WHEREAS, This award is not final until written notification is received by Steiner's 32 North Star Construction, Inc. of Homer, Alaska, from the City of Homer. 33 34 NOW, THEREFORE, BE IT RESOLVED that the City Council of Homer, Alaska, approves 35 the contract award for the Public Works Equipment Storage Building to the firm of Steiner's North Star Construction, Inc. of Homer, Alaska, in the amount of \$82,451 and authorizes the 36 37 City Manager to execute the appropriate documents. 38 PASSED AND ADOPTED by the Homer City Council this 10th day of August, 2015. 39 40 41 42

Page 2 of 2 RESOLUTION 15-070 CITY OF HOMER

43		CITY OF HOMER
44		
45		
46		
47		MARY E. WYTHE, MAYOR
48		
49	ATTEST:	
50		
51		
52		·
53	JO JOHNSON	I, MMC, CITY CLERK
54		
55	Fiscal Note:	1/3 to Acct. No. 156-0395-5212 (\$27,483.67)
56		1/3 to Acct. No. 256-0378-5212 (\$27,483.66)
57		1/3 to Acct. No. 256-0379-5212 (\$27,483.66)



Public Works 3575 Heath Street Homer, AK 99603

publicworks@cityofhomer-ak.gov (p) 907- 235-3170 (f) 907-235-3145

Memorandum 15-132

TO: Mary K. Koester, City Manager

FROM: Carey Meyer, Public Works Director

DATE: August 4, 2015

SUBJECT: Award of Contract

Public Works Equipment Storage Building Construction

The City Council authorized in the 2015 operating budget an expenditure of \$150,000 to construct a storage shed for equipment (including the new street sweeper) and materials (water and sewer valves, fittings, etc.). This budget reflects equal cost sharing from the Water Fund (256-0378-5212), the Sewer Fund (256-0379-5212) and the General Fund (156-0395-5212).

Public Works prepared bid documents and solicited bids in accordance with the City's procurement regulations (bids were advertised in the Homer News on July 16 and 23); six bids were publicly opened and read on August 4. The City's 5% local bidder's preference applies:

Steiner's North Star Construction, Inc.	Homer	\$ 82,451
Amcon, LLC	Anchorage	\$134,950
Jay Brant General Contractors	Homer	\$127,000
Beachy Construction	Homer	\$ 99,700
Diversified Construction, Inc.	Eagle River	\$ 96,800
Northern Industrial Training	Palmer	\$ 85,870.96

Engineer's Estimate \$104,000

The firm of Steiner's North Star Construction, Inc. was determined to be the low responsive bidder: the bid was below the engineer's estimate; and the firm is qualified to complete the work.

Project Budget Overview: Design Cost \$ 15,380

Foundation Construction Cost \$ 25,063 Shed Structure Construction Cost \$ 82,451 Total Cost Anticipated \$122,894 Page 2 of 2 MEMORANDUM 15-132 CITY OF HOMER

Recommendation: The City Council pass a resolution awarding the contract for the Public Works Storage Equipment Storage Building project to the firm of Steiner's North Star Construction of Homer, Alaska, in the amount of \$82,451 and authorize the City Manager to execute the appropriate documents.

INVITATION TO BID By the City of Homer, Alaska, for the **Public Works Equipment Storage Building 2015**

Sealed bids for the construction of the Public Works Equipment Storage Building 2015 will be received at the Office of the City Clerk, City Hall, City of Homer, 491 East Pioneer Avenue, Homer, Alaska, until 2:00 PM, Tuesday, August 4, 2015, at which time they will be publicly opened and read. The time of receipt will be determined by the City Clerk's time stamp. Bids received after the time fixed for the receipt of the bids shall not be considered. All bidders must submit a City of Homer Plan Holders Registration form to be on the Plan Holders List and to be considered responsive. Plan holder registration forms and Plans and Specifications are available online at http://www.cityofhomer-ak.gov/rfps

The City's local bidder's 5% preference requirements apply and State prevailing wage rates will apply. The work includes, but is not limited to the following:

Construct 2400 SF storage shed on city provided helical pile foundation. Frame, T1-11 siding, shingle roof.

Please direct all technical questions regarding this project to: Carey Meyer, City of Homer, Public Works Department, 3575 Heath Street, Homer, Alaska 99603 (907) 235-3170

An electronic copy of Plans and Specifications is available on the City's website http://www.citvofhomer-ak.gov/rfps or you may purchase hard copies at the Office of the City Clerk upon payment of \$85 per set (\$140 for overnight delivery). City of Homer Standard Construction Specifications 2011 Edition (containing general contract provisions) may be downloaded from the City's web site. All fees are non-refundable. The City of Homer reserves the right to accept or reject any or all bids, to waive irregularities or informalities in the bids, and to award the contract to the lowest responsive bidder.

DATED this 7th July, 2015.

CITY OF HOMER

Katie Koester, City Manager

Publish: Homer News July 16 and 23, 2015

Fiscal Note: 156-0395-5212 (1/3)

256-0378-5212 (1/3) 256-0379-5212 (1/3)

CITY OF HOMER INVITATION TO BID / BID DOCUMENTS

Public Works Equipment Storage Building 2015



PREPARED BY: CITY OF HOMER – PUBLIC WORKS DEPARTMENT 3575 HEATH STREET HOMER ALASKA 99603 907-235-3170

INVITATION TO BID By the City of Homer, Alaska, for the **Public Works Equipment Storage Building 2015**

Sealed bids for the construction of the Public Works Equipment Storage Building 2015 will be received at the Office of the City Clerk, City Hall, City of Homer, 491 East Pioneer Avenue, Homer, Alaska, until 2:00 PM, Tuesday, August 4, 2015, at which time they will be publicly opened and read. The time of receipt will be determined by the City Clerk's time stamp. Bids received after the time fixed for the receipt of the bids shall not be considered. All bidders must submit a City of Homer Plan Holders Registration form to be on the Plan Holders List and to be considered responsive. Plan holder registration forms and Plans and Specifications are available online at http://www.cityofhomer-ak.gov/rfps

The City's local bidder's 5% preference requirements apply and State prevailing wage rates will apply. The work includes, but is not limited to the following:

Construct 2400 SF storage shed on city provided helical pile foundation. Frame, T1-11 siding, shingle roof.

Please direct all technical questions regarding this project to: Carey Meyer, City of Homer, Public Works Department, 3575 Heath Street, Homer, Alaska 99603 (907) 235-3170

An electronic copy of Plans and Specifications is available on the City's website http://www.citvofhomer-ak.gov/rfps or you may purchase hard copies at the Office of the City Clerk upon payment of \$85 per set (\$140 for overnight delivery). City of Homer Standard Construction Specifications 2011 Edition (containing general contract provisions) may be downloaded from the City's web site. All fees are non-refundable. The City of Homer reserves the right to accept or reject any or all bids, to waive irregularities or informalities in the bids, and to award the contract to the lowest responsive bidder.

DATED this 7th July, 2015.

CITY OF HOMER

Katie Koester, City Manager

Publish: Homer News July 16 and 23, 2015

Fiscal Note: 156-0395-5212 (1/3)

256-0378-5212 (1/3) 256-0379-5212 (1/3)

Table of Contents Public Works Equipment Storage Building 2015

Bid Advertisement

	Page(s)
I. Scope of Services	IB-1
II. General Bidding Requirements	IB-1- IB-2
III. Instruction to Bidders	IB-2 - IB-5
IV. Bid Schedule Part A	
Bid Schedule	BS-1
Bid Bond	BS-2
Part B	
Addenda Acknowledgement	AA-1
2. EEO – 1 Certification	EEO-1-EEO-2
3. Equal Employment Opportunity Clause	<i>OC1-OC2</i>
V. Proposed Contract Documents	C-1 - C-6
VI. Project Schedule	S-1
VII. Special Provisions	<i>SP-1 – SP-3</i>
VIII. Technical Specifications-(See the plan set for Technical Specifications))
IX. Appendices	
Local Bidders Preference	
X. Submittals	Q1-Q3
XI State of Alaska Labor Rates	2 2

Public Works Equipment Storage Building 2015

The City of Homer, Alaska is requesting bid proposals from qualified firms and individuals for the project described herein.

I. Scope of Services

The proposed work is located within the Homer city limits and is illustrated on the plans entitled:

Public Works Equipment Storage Building 2015

The project consists of furnishing all labor, materials, equipment, tools, supervision and other facilities necessary for the performance of the work described herein and shown on the project drawings. The work includes but is not limited to the following:

Construct 2400 SF storage shed on city provided helical pile foundation. Frame, T1-11 siding, shingle roof.

II. General Bidding Requirements

The work must be performed by a Contractor skilled and regularly engaged in the general class or type of work called for under the Contract. The bidder must have a current contractor's license issued by the State of Alaska. The license must apply to the work described in the Invitation to Bid.

The City of Homer Standard Construction Specifications, 2011 Edition, shall supplement the project plans. A copy of the Homer Standard Construction Specifications (S.C.S.) may be obtained at the Office of the City Clerk, 491 E. Pioneer Ave., Homer, Alaska 99603. The cost for S.C.S. is per set is \$50.00. Persons requesting the sets by mail must include an additional \$25.00 for shipping.

This project is covered by the State of Alaska, Laborer's and Mechanic's Minimum Rates of Pay, Title 36 Public Contracts, (AS 36.05 & 36.10) **Pamphlet 600 Issue 30**, **Effective April 1, 2015**. It is the responsibility of the bidder to determine the current rates of pay required and to submit the proper certified payrolls to the State Department of Labor.

Performance and Payment bonds in the amount of One Hundred Percent 100% of the bid amount are required.

All bidders must submit a City of Homer Plan Holders Registration form to be on the Plan Holders List and to be considered responsive. Plan holder registration forms and Plans and Specifications are available online at http://www.cityofhomer-ak.gov/rfps

Bids must be submitted on the Bid Form and be received until will be received at the office of the City Clerk, City Hall, City of Homer, 491 East Pioneer Avenue, Homer, Alaska, until **2:00 PM, August 4, 2015**. A bid bond is required. Cashier checks in an amount equal to five percent (5%) of the bid are acceptable. Surety bonds are acceptable.

The City of Homer has a two-part bid process, Part A and Part B. Each portion of the bid must be submitted in separate envelopes. At the bid opening, Part B is opened first and must be complete and regular or Part A will not be opened and the bid will be rejected.

Part A of the bid contains the Bid Form, the Bid Bond and the Power of Attorney (if needed). <u>Part A must be submitted separately in an envelope marked Part A.</u>

Part B of the bid contains the 1) Addenda Acknowledgment, 2) EEO-1 Certification, 3) Equal Employment Opportunity Clause. Part B must be submitted separately in an envelope marked Part B.

III. Instruction to Bidders

The City of Homer reserves the right to accept or reject any or all proposals, to waive irregularities or informalities in the proposals, and to award the contract to the bidder that best meets the criteria stated below.

A. Qualification of Bidders

It is the intention of the City of Homer to award this contract to the lowest responsible, responsive Bidder who furnishes satisfactory evidence they have the requisite experience, ability and sufficient capital, facilities and plant to prosecute the work successfully (and properly) and to complete it within the time allowed in the Contract at the least cost to the City of Homer for dollars spent for value received.

If the signature on the Bid is by an agent, other than an Officer of a corporation of a member of a Copartnership, a Power of Attorney must either be on file with the City Clerk prior to the Bid opening or submitted with the Bid in Part B.

B. Taxes

Attention is directed to the requirements of the General Conditions regarding the payment of taxes. All taxes that are lawfully assessed against Owner or Contractor in connection with the work shall be paid by the Contractor. The Bid prices shall include all such taxes.

The City of Homer is exempt from local sales taxes. The Contractor shall not include sales tax markup in his bid. However, in order to recoup sales tax the Contractor might pay at local vendors, the Contractor must secure a Tax Exempt card from the Kenai Peninsula Borough Tax Department.

C. Familiarization With The Work

Before submitting a Bid, each prospective Bidder shall familiarize themselves with the work, labor conditions and all laws, regulations and other factors affecting performance of the work. The Contractor shall carefully correlate his observations with the requirements of the Contract Documents and otherwise satisfy himself of the expense and difficulties attending performance of the work. The submission of a Bid shall constitute an acknowledgement that the Bidder has thoroughly examined and is familiar with the Contract Documents and the provisions thereof. The failure or neglect of a Bidder to receive or examine any of the Bid Documents shall in no way relieve the bidder from any obligations with the respect to their Bid or to the Contract. Misinterpretation or a reputed lack of knowledge concerning the Bid will not serve as a basis for a claim for additional compensation.

1. Site Conditions

Each Bidder shall visit the site of the Work and completely inform himself relative to construction hazards and procedures, the availability of lands, the character and quantity of surface and subsurface materials and utilities to be encountered, the arrangement and conditions of existing structures and facilities, the procedure necessary for maintenance of uninterrupted operations of existing facilities, the character of construction equipment and facilities needed for performance of the work, and facilities for transportation, handling and storage of materials and equipment. All such factors shall be properly investigated and considered in the preparation of the Bid.

D. Interpretation of Bid Documents

All questions about the meaning or intent of the Contract Documents shall be submitted, in writing, to the Office of the Director of Public Works, 3575 Heath St. Homer Alaska, 99603. Replies will be issued by Addenda mailed or delivered to all parties recorded by the City Clerk's Office as having received the Bidding documents. The City of Homer will not be held responsible for questions received less than (7) days prior to the date of opening of Bids. Only questions answered by formal written Addenda will be binding. Oral and other interpretations or clarifications will be without legal effect. No questions will be answered the day of the bid due date.

The Bid shall contain an acknowledgement of receipt of all Addenda, the numbers of which shall be filled in on the Addendum Form, properly signed by the Bidder and placed in envelope B.

It shall be the Bidder's responsibility to inquire as to addenda issued. <u>Failure to include the Addenda Form in envelope B shall result in the Bid being rejected as non-responsive.</u>

E. Bid Bond Guarantee

Each Bid shall be accompanied by a Bid Bond duly completed on the suggested form provided by a guaranty company authorized to carry on business in the State of Alaska, along with a General Power of Attorney form, if applicable, for payment to the City in the sum of five percent (5%) of the total amount of the Bid. Failure to include the Bid Bond in envelope A of the Bid shall result in the Bid being rejected as non-responsive.

The amount payable to the City under the Bid Bond or the certified or cashier's check, as the case may be, shall be forfeited to the City in case of a failure or neglect of the Bidder to furnish, execute, and deliver to the City required Performance and Payment Bonds, Evidences of Insurance, necessary forms or material required by the Bid or failure to enter into, execute and deliver to the City the Contract on the form provided therefore, within ten (10) working days after receipt of "Notice of Intent to Award Contract" by the City that the Contract is ready for execution. The "Award of Contract" will be made upon the execution of the Contract by the Bidder and the City.

F. Return of Bid Guarantee

Within thirty (30) days after the Bids are opened, the City will return the Bid Guarantees accompanying the Bids, which are not to be considered in making the award. The bid Guarantees of the three (3) lowest responsive Bids will be held until the Contract has been fully executed after which time the Guarantees will be returned to the respective Bidders whose Bids the Guarantees accompanied.

G. Contract Time

The Contract Time is an essential part of the Contract and it will be necessary for each Bidder to satisfy the City of his ability to complete the work within the time set forth in the Bid form. Provisions for delays, liquidated damages, and extensions of time are set forth in the Standard Construction Specifications. Time is of the essence in this contract.

H. Bids

1. Preparation of Bids

Bids must be submitted on the forms provided by the city and completed in all respects as required by the Bid Documents. Bids shall include all information requested herein, and be manually signed by the Bidder or the Bidder's duly authorized representative, with the Bidder's address and phone number. If the signature is by an agent, other than an Officer of a Corporation, or a member of a Co-partnership, a Power of Attorney must be on file with the City Clerk prior to opening the Bid or submitted in envelope B of the Bid; otherwise, the Bid will be disregarded as irregular and unauthorized, and will be rejected as non-responsive. All Bids must be regular in every respect, and no alterations shall be made to the Bid form.

If erasures or changes appear on the forms, each must be initialed by the person signing the Bid. No oral, telegraphic or telephone proposals will be considered.

Bids will be received at the City Clerk's Office located at 491 East Pioneer Avenue, Homer, Alaska 99603, until the time indicated on the Invitation to Bid. Each Bid shall be submitted enclosed in a sealed, opaque envelope. The Bidder shall see that the Bid title and date of Bid opening is on the lower left-hand corner of the envelope. The City is not responsible for the premature opening of, or failure to open, a bid not properly addressed and identified. Promised overnight delivery from the Post office or private carriers usually is an inaccurate statement for Alaska and Homer Area.

No consideration will be given by the city to a claim of error unless such claim is made to the city in writing within two (2) hours after the time of Bid opening. Written verification and supporting evidence of the error shall be delivered to the City Clerk within 24 hours of the Bid Opening (not including Saturday, Sunday or legal holidays) to allow consideration of the claim for error. Supporting evidence shall be original documents, including cost breakdown sheets, supplier quotes and other documents used to compute the Bid.

It is the bidder's responsibility to see that Bids are deposited at the time and place set forth for the public opening of Bids. Bids not received by the time will not be accepted and will be returned to the Bidder in the sealed bid envelope.

I. Local Bidders Preference

The City of Homer Local Bidder Preference applies to this contract.

IV. BID SCHEDULE Part A

Bid Schedule (BS)

City of Homer

BID SCHEDULE - SUMMARY

Public Works Equipment Storage Building 2015

Total Project Cost:		
· ·	\$	
	In Numbers (Lump Sum)	
	\$	
	In Words (Lump Sum)	
N. CE		
Name of Firm:	Typed or Printed Name	
Address of Firm:		
Authorized Signature:		
Typed or Printed		
Name of Signatory:		
Title of Signatory:		
Date of Bid:		

BID BOND

KNOW ALL MEN BY THESE PRESENTS, that
Hereinafter called the PRINCIPAL, and
a Corporation duly organized under the laws of the State of Alaska having its principal place of business
at
sum of DOLLARS (\$) for payment of which we bind ourselves, our heirs, executors, administrators, successors, and assigns, jointly and severally, firmly by these presents.
THE CONDITION OF THIS BOND IS SUCH THAT:
WHEREAS, the PRINCIPAL has herewith submitted his or its BID for
said Bid, by
reference thereto, being hereby made a part hereof.
NOW, THEREFORE, if the Bid submitted by the PRINCIPAL is accepted and the Contract awarded to the PRINCIPAL, and if the PRINCIPAL shall execute the proposed Contract and shall furnish such Performance and Payment Bond as required by the Contract Documents within the time fixed by the documents, then this obligation shall be void: if the PRINCIPAL shall fail to execute the proposed Contract and furnish the Bond, the SURETY hereby agrees to pay the OBLIGEE the penal sum as liquidated damages:
Signed and sealed thisDay of, 2015.
PRINCIPAL:
BY:
SURETY:
ATTORNEY-IN-FACT:

Part B

ADDENDA ACKNOWLEDGMENT

Project Name: Public Works Equipment Storage Building 2015

I hereby acknowledge ad	denda numbers:			
	<u></u>			
-				
Name of Firm:				_
Signature of Bidder:				_
Date:				
This Acknowledgement	must be included with	h Part B of the Bi	d or the Bid will be	considered non

responsive.

City of Homer

<u>Equal Employment Opportunity (EEO – 1) CERTIFICATION</u>

The following Certification is required by the Equal Employment Opportunity Regulations of the Secretary of Labor (41 CFR 60-1.7 (b) (1)) and must be submitted by BIDDERS and proposed SUBCONTRACTORS in connections with contracts and subcontracts which are subject to the Equal Opportunity Clause. Contracts and subcontracts which are exempt from the Equal Opportunity Clause are set forth in 41 CFR 60-1.5 (generally only contracts or subcontracts of \$10,000 or under are exempt.) Proposed PRIME CONTRACTORS and SUBCONTRACTORS who have participated in a previous contract or subcontract subject to the Executive Orders and have not filed the required reports, should note the 41 CFR 60-1.7 (b) (1) prevents the award of contracts and subcontracts unless such contractor submits a report covering the delinquent period or such other period as specified by the Federal Highway Administration; by the Director, Office of Federal Contract Compliance Programs, U.S. Department of Labor; or by the Equal Employment Opportunity Commission.

Currently, Standard Form 100 (EEO-1) is the only report required by the Executive Orders or their implementing regulations. The Employer Information Report EEO-1 (Standard Form 100) is not a voluntary survey. The filing of the report is in accordance with Standard Form 100 instructions and is required by Federal law. The applicable law is Section 709©, Title VII, Civil rights Act of 1964 and regulations issued by the Equal Opportunity Commission under that law are reprinted in Appendix (6). Under Section 710(b) of Title VII, the Commission may obtain an order from a United States District Court compelling a covered employer to file this report. Under Section 209 (a) of Executive Order 11246, the penalties for failure by a Federal contractor or subcontractor to comply may include termination of the Federal government contract and debarment from future Federal contracts.

It is the employer's responsibility to keep current on all EEO-1 filing requirements. All inquiries and requests for special procedures should be directed to: Office of Federal Contract Compliance Programs, Department of Labor, Federal Building/U.S. Court House, 701 C Street, Box 55, Anchorage, AK 99513. Blank reporting forms may be obtained from: The Joint Reporting committee, P.O. Box 2236, Norfolk, Virginia 23501 (804) 625-3734.

-EEO-1-Page 1 of EEO-Certification

(CHE	CK APF	PLICABLE BLOCK) The BIDDER hereby certified	-	proposed SUB	CONTRACTOR
1.	subcor as requ	firm has participated in a previous contract on tractor subject to the Equal Opportunity Claured by Federal Executive Order 11246, Sec 01 F.R. 12319)	use	YES	NO
	A.	Their firm has filed all reports due under the applicable filing requirement with the Joint Reporting Committee Opportunity Commissas stated in this certifications.	•	YES	NO
2.		firm has participated in a previous City of Houction contract or subcontract.	omer	YES	. NO
	A.	Their firm has filed all the EEO reports due applicable filing requirements of the city of Department of Public Works.		r YES	NO
Signat	ture of A	Authorized Representative of Company	Date		
Name	of Com	pany	Phone	e Number	
Addre	ss of Co	ompany	Zip C	Code	
PROJ	ECT NA	AME - Public Works Storage Building 2015			

This certificate (2 pages) needs to be included with the Bid Documents Part B or the Bid will be considered non-responsive.

-EEO-2-Page 2 of EEO-Certification

EQUAL EMPLOYMENT OPPORTUNITY CLAUSE

During the performance of this contract, the contractor agrees to comply with OFCC Regulations 40 CFR 60.1.4 (1) through (7) as follows:

- 1. The contractor will not discriminate against any employee or applicant for employment because of race, color, religion, sex or national origin. The contractor will take affirmative action to ensure that applicants are employed, and that employees are treated during employment without regard to their race, color, religion, sex, or national origin. Such action shall include, but not be limited to the following: Employment, upgrading, demotion, or transfer, recruitment or recruitment advertising; layoff or termination; rates of pay or other forms of compensation; and selection for training, including apprenticeship. The contractor agrees to post in conspicuous places, available to employees and applicants for employment, notices to be provided by the contracting officer setting forth the provisions of this nondiscrimination clause.
- 2. The contractor will, in all solicitations or advertisements for employees placed by or on behalf of the contractor, state that all qualified applicants will receive consideration for employment without regard to race, color, religion, sex, or national origin.
- 3. The contractor will send to each labor union or representative of workers with whom he has a collective bargaining agreement or other contract or understanding, a notice to be provided by the agency contracting officer, advising the labor union or workers' representative of the contractor's commitments under Section 202 of Executive Order 11246 of September 24, 1965 and shall post copies of the notice in conspicuous places available to employees and applicants for employment.
- 4. The contractor will comply with all provisions of executive order 11246 of September 24, 1965 and of the rules, regulations, and relevant orders of the Secretary of Labor.
- 5. The contractor will furnish all information and reports required by Executive Order 11246 of September 24, 1965 and by the rules, regulations, and orders of the secretary of labor, or pursuant thereto, and will permit access of his books, records, and accounts by the contracting agency and the secretary of Labor for purposes of investigation to ascertain compliance with such rules, regulations, and orders.
- 6. In the event of the contractor's noncompliance with the nondiscrimination clauses of this contract or with any such rules, regulations or orders, this contract may be canceled, terminated or suspended in whole or in part and the contractor may be declared ineligible for further government contracts in accordance with procedures authorized in executive order 11246 of September 24, 1965 and such other sanctions may be imposed and remedies invoked as provided in executive order 11246 of September 24, 1965 or by rule, regulation or order of the Secretary of Labor as otherwise provided by law.
- 7. The contractor will include the provisions of paragraphs (1) through (7) in every subcontract or purchase order unless exempted by rules, regulations, or orders of the Secretary of Labor issued pursuant to section 204 of Executive Order 11246 of September 24, 1965 so that such provisions will be binding upon each subcontractor or vendor. The contractor will take such action with respect to any subcontract or purchase order as the contracting agency may direct as a means of enforcing such provisions including sanctions for noncompliance: Provided, however that in the event the contractor

direction by the contracting agency, the contractor litigation to protect the interest of the United States.	may request the United States to en	nter into such
(Signature)	(Title)	
(Date)		

becomes involved in, or is threatened wit, litigation with a subcontractor or vendor as a result of such

This form (2 pages) must be included with the Bid, Part B, or the Bid will be considered non-responsive.

V. Contract Documents

CONTRACT

This Contract, made and entered into by and between the City of Homer, Alaska, a Municipal Corporation, hereinafter called the "City" and
Hereinafter called the "Contractor";
WITNESSETH:
The Contractor, in consideration of the sum to be paid him by the City and of the covenants and agreements herein contained, hereby agrees at his own cost and expense to do all the work and furnish all the materials, tools, labor and all appliances, machinery and appurtenances for City to the extent of the Bid made by the contractor, dated the day of, 2015, all in full compliance with the Contract documents referred to herein as:
Public Works Equipment Storage Building 2015

- a) Invitation to Bid
- b) The signed copy of the Bid
- c) The Bid Bond
- d) The 2011 City of Homer Standard Construction Specifications
- e) All Addenda, totaling ____
- f) The drawings which consist of <u>13</u> sheets entitled;

Public Works Equipment Storage Building 2015

Are hereby referred to and reference made a part of the Contract as fully and completely as if the same were fully set forth herein.

In consideration of the performance of the work as set forth in these Contract Documents, the city agrees to pay to the contractor the amounts specified bid in the Bid and to make such payments upon the Contractor's invoicing as approved by the City Engineer.

CONTRACT

CONTRACT COMPLETION TIME

The Contractor agrees to complete the proj	ect, in all	l respects no later than November 1 st , 2015
CONTRACT AMOUNT In Nu	ımbers	
In Wo	ords	
LIQUIDATED DAMAGES:		
the Completion of Construction. The liquidamages and expenses the Owner may incoperation exclusive of third party damage any damages or expenses the Owner may completing any portion of the entire Project hindrance, interference, damages or expenses.	uidated of cur as a es or claim by incur et, which uses to an as or expen	day will apply to the Contractor's unexcused delay in damage amount specified herein shall only apply to result of a delay in placing the facility into use and ms. The liquidated damage amount shall not cover as a result of the Contractor's unexcused delay in delay results in whole or in part in delay, disruption, y third party. The Contractor shall remain liable for uses suffered by any third party without limitation by intract.
IN WITNESS WHEREOF, we, the parties, 2015.	hereto, e	each herewith subscribe the same this _ day of
CITY OF HO	OMER	
	By:	
	Title:	Mary K. Koester, Homer City Manager
CONTRACT	ΓOR	
	(Contr	actor)
		By:
		Title:
	Page	2 of 2
	-(C-2-

PERFORMANCE BOND

KNOW ALL MEN BY THESE PRESENTS: That we
(Name of Contractor)
a
(Corporation, Partnership, Individual)
hereinafter called "Principal" and
(Surety)
of, State of
hereinafter called the "Surety" are held and firmly bound unto the City of Homer, hereinafter called "Owner," in the penal sum of
"Owner," in the penal sum of old lars (\$) in lawful money of the United States, for the payment of which sum well and truly to be made, we bind ourselves, our heirs, executors, administrators and successors, jointly and severally, firmly by these presents.
THE CONDITIONS OF THIS OBLIGATION are such that Whereas, the Principal has or is about to enter into a certain contract with the Owner, a copy of which is hereto attached and made a part hereof for the construction of:
NOW, THEREFORE, if the Principal shall well, truly and faithfully perform its duties, all the undertakings, covenants, terms, conditions, and agreements of said contract during the original term thereof, and any extensions thereof which may be granted by the Owner, with or without notice to the Surety, and if it shall satisfy all claims and demands incurred under such contract, and shall fully indemnify and save harmless the Owner from all costs and damages which it may suffer by reason of failure to do so, and shall reimburse and repay the Owner all outlay and expense which the Owner may incur in making food any default, then this obligations shall be void; otherwise to remain in full force and effect.
PROVIDED, FURTHER, that the said surety, for value received hereby stipulates and agrees that no change, extension of time, alteration or addition to the terms of the contract or the work to be performed thereunder or the specifications accompanying the same shall in any wise affect it obligation on this bond, and it does hereby waive notice of any such change, extension f time, alteration or addition to the terms of the contract or to the work or to the specifications.
PROVIDED, FURTHER, that no final settlement between the Owner and the Principal shall abridge the right of any beneficiary hereunder, whose claim may be unsatisfied.
IN WITNESS WHEREOF, this instrument is executed in five (5) counterparts, each one of which shall be deemed and original, this the day of, 2015.

	ATTEST:
Principal's Corporate Secretary)	(Principal)
Affix CORPORATE SEAL if applicable	(Address-Zip Code)
	1
Witness as to Principal)	
Address – Zip Code)	
	(Surety)
ATTEST:	By:(Attorney-in-Fact)
Surety) Secretary	(Address-Zip Code)
Affix SURETY'S SEAL)	
Witness as to Surety)	
(Address-Zip Code)	
	must execute bond. The Attorney-in-Fattach a copy of his Power-of-Attorney

-C-4-

authority.

PAYMENT BOND

KNOW ALL MEN BY THESE PRESENTS: That we	
(Name of Contractor)	
a	
(Corporation, Partnership, Individual)	
hereinafter called "Principal" and	
(Surety)	
of, State of	
hereinafter called the "Surety" are held and firmly bound unto the City of Homer,	
hereinafter called "Owner," in the penal sum of	
dollars (\$) in lawful money of the United States, for the payment of which su and truly to be made, we bind ourselves, our heirs, executors, administrators and successors, join severally, firmly by these presents.	
THE CONDITIONS OF THIS OBLIGATIONS are such that Whereas, the Principal has or is a enter into a certain contract with the Owner, a copy of which is hereto attached and made a part for the construction of:	
NOW, THEREFORE, if the Principal shall promptly make payment to all persons, firms, subcontant corporations furnishing material for, or performing labor in the prosecution of the work provides such contract, and any authorized extension or modification thereof, including all amounts material, lubricants, fuels, repairs on machinery, equipment and tools, consumed or used in contact with the construction of such work, and all insurance premiums on said work, and for all performed in such work, whether by subcontractor or otherwise, then this obligation shall be otherwise to remain in full for and effect.	ided for due for nection Il labor
PROVIDED, FURTHER, that the said Surety, for value received hereby stipulates and agrees change, extension of time, alteration or addition to the terms of the contract or the work to be per thereunder or the specifications accompanying the same shall in any wise affect it obligation bond, and it does hereby waive notice of any such change, extension f time, alteration or addition terms of the contract or to the work or to the specifications.	formed on this
PROVIDED, FURTHER, that no final settlement between the Owner and the Principal shall abriright of any beneficiary hereunder, whose claim may be unsatisfied.	dge the
IN WITNESS WHEREOF, this instrument is executed in five (5) counterparts, each one of which be deemed and original, this the day of, 2015.	ch shall

(Principal's Corporate Secretary)	(Principal)
Affix CORPORATE SEAL if applicable	(Address-Zip Code)
	(Madress Zip Code)
(Witness as to Principal)	
(Address-Zip Code)	
	(Surety)
ATTEST:	By:(Attorney-in-Fact)
(Surety) Secretary	(Address-Zip Code)
(Affix SURETY'S SEAL)	
(Witness as to Surety)	
(Address-Zip Code)	
	must execute bond. The Attorney-in-Fact, who e attach a copy of his Power-of-Attorney as evider

authority.

VI. Project Schedule

Public Works Equipment Storage Building 2015

VII. Special Provisions

SPECIAL PROVISIONS

General Conditions of the Contract

The General Provisions of this contract shall be those of the City of Homer Standard Construction Specifications, 2011 Edition, Section 10. (These provisions are available on the City's website).

Disadvantaged Business Requirement

The Contractor shall, to the extent possible, use small, minority, women-owned or disadvantaged business concerns.

Applicable Prevailing Wage Rates

Contractor is required to pay State of Alaska Department of Labor or Workforce Development Laborers' & Mechanics' Minimum Rates of Pay. Contractor is required to submit State of Alaska Department of Labor Certified Payrolls in accordance with the State Department of Labor requirements, including submittal of signed Statements of Compliance.

Questions regarding compliance with State Davis Bacon Wage requirements should be directed to:

Warren E. Petrasek Wage and Hour Investigator Wage and Hour Administration Anchorage Regional Office Telephone: 907-352-2558

Fax: 907-352-4182

Email: warren.petrasek@alaska.gov

Insurance Requirements

The Contractor shall provide the following types of insurance prior to starting work (see General Conditions - Article 6.18 – Insurance). All Insurance Certificates shall name "City of Homer, Alaska" as an additionally insured party.

1. Worker's Compensation

Minimum Limits

Employer's Liability and Workers' Compensation as required by Alaska State Workers' Compensation Statutes.

Statutory (no less than \$100K per occurrence)

U.S. Longshoremen & Harbor Workers' (USL&H).

2. Comprehensive General Liability

Minimum Limits

 Single Limit
 \$1,000,000

 Aggregate
 \$2,000,000

- Bodily Injury & Property Damage Liability
- Premises Operations
- Blanket Contractual
- Broad Form Property Damage
- Personal Injury
- Independent Contractors

3. Comprehensive Automobile Liability

Minimum Limits

Bodily Injury and Property Damage, including All owned, hired and non-owned vehicles

\$1,000,000

Anti-Discrimination Requirements

The Contractor shall not discriminate on the basis of race, color, national origin or sex in the performance of this contract. Failure by the contractor to carry out these requirements is a material breach of this contract which may result in the termination of this contract or other legally available remedies.

Violation and Breach of Contract

Administrative, contractual, or legal remedies in instances where the Contractor violates or breaches contract terms or either party terminates for cause or convenience are contained in the General Conditions of the City of Homer Standard Construction Specifications 2011 which provide for such procedures, sanctions and penalties as may be appropriate. See Section 5.30, 5.31., 5.32, and 5.34 of the General Conditions and liquidated damages amount in Contract Document.

Compliance with Equal Employment Opportunity Provisions of Executive Order 11246

Contractor shall be in compliance with Executive Order 11246 of September 24, 1965, entitled "Equal Employment Opportunity," as amended by Executive Order 11375 of October 13, 1967, and as supplemented in Department of Labor regulations (41 CFR Chapter 60).

Access to Records

Contractor shall provide access by the grantee, the sub-grantee, the Federal grantor agency, the Comptroller General of the United States, or any of their duly authorized representatives to any books, documents, papers, and records of the contractor which are directly pertinent to that specific contract for the purpose of making audit, examination, excerpts, and transcriptions. Contractor shall retain all required records for three years after grantees or sub-grantees make final payments and all other pending matters are closed.

Compliance with State and Federal Environmental Regulations

Contractor shall be in compliance with all applicable standards, orders, or requirements issued under section 306 of the Clean Air Act (42 U.S.C. 1857(h)), section 508 of the Clean Water Act (33 U.S.C. 1368), Executive Order 11738, and Environmental Protection Agency regulations (40 CFR part 15).

City Provided Work/Services

The City will accomplish the following work items:

- 1. Provide reasonable access to the work site.
- 2. Provide for the installation of the screw-in helical anchor foundation.
- 3. Be responsible for the cost of utility service connection fees.
- 4. Acquire all necessary local, state and federal permits.
- 5. Provide a reasonable laydown/staging area immediately adjacent to the work site.

Contractor Provided Materials/Work

The Contractor is responsible for providing all materials, equipment and labor required to complete the work as specified herein, as shown on the plans, and as directed by the Engineer except for the those items provided by the City.

Coordination of Work with Ongoing Activities

Contractor shall coordinate with the Engineer to minimize conflict with operations within the Public works complex. Public Works will adjust operations during construction activities to minimize potential conflicts, but the Contractor should anticipate some potentially conflicting maintenance operation activities. The Contractor shall be responsible for communicating with on-site maintenance personnel to coordinate their construction activities with ongoing Public Works access to adjacent material storage areas.

VIII. Technical Specifications

(See the plan set for Technical Specifications)

IX. Appendices

Local Bidder Preference

A local bidder preference shall be incorporated into the award of this contract based on the following criteria:

- A Bidder who maintains and operates a business within the boundaries of the City of Homer shall be considered the lower Bidder where its offer is:
 - 1. Not more than five percent (5%) higher than the lowest non-local bid up to five hundred thousand dollars (\$0 \$500,000) or;
 - 2. Not more than five percent (5%) higher than the lowest non-local bid on the first five hundred thousand dollars (\$500,000) and two and ½ percent (2.5%) higher than the lowest non-local bid on an amount greater than five hundred thousand dollars (\$500,000) to one million dollars (\$1,000,000). There will be no additional local bidder preference percentage for bid amounts exceeding one million dollars (\$1,000,000).
- A Bidder shall be deemed a Local Bidder who:
 - 1. Holds a current Alaska Business License to provide the services requested by this contract; and
 - 2. Submits a bid under the name appearing on the firm's current Alaska Business License; and
 - 3. Has maintained a place of business within the <u>boundaries</u> of the City of Homer for a period of at least six (6) months immediately preceding the date of the Bid and intends to permanently maintain such place of business in the future; and
 - 4. Is not delinquent in the payment of any taxes, charges, or assessments owed to the City of Homer on account of that business.

The City Manager may require such documentation or verification by the person or firm claiming to be a local bidder as deemed necessary to establish the qualifications stated in this section.

X. Submittals

(Due within two (2) days after bid)

CONTRACTOR'S QUESTIONNAIRE NOTICE TO CONTRACTORS

Prior to Award, this questionnaire shall be completely filled out for the project upon which a bid is submitted.

A.	FINA	ANCIAL
	1.	Have you ever failed to complete a contract on account of insufficient resources?
	2.	Have you made sufficient arrangements to finance the work?
		If so, with whom and for what amount?
		If so, with what company?
В.	EQU	IPMENT
	1.	Set forth below the equipment which you have available for the work which you propose to do. This equipment should be listed in detail (General statements will not be accepted).
	NO.	ITEMS TYPE SIZE/CAPACITY PRESENT VALUE
	2.	Do you thoroughly understand that in case the contract is awarded to you, you may be required to use any or all of the equipment listed on the work covered by this contract?
	3.	Do you propose to purchase any equipment for use on this project should contract be awarded to you? If so, state type, quantity and approximate cost.
	4.	Do you propose to rent any equipment for this work? If so, state type, quantity, and reason for renting

	5.	Have you made contracts or received firm offers for all necessary materials with the prices used in preparing your proposal?
	6.	Do you intend to plan to subcontract any of the work? If so, what types or portions of the work
		Approximate value \$ Percent of total bid
C.	EXPE	ERIENCE
	1.	How many years has your organization been in business as a general contractor under your present business name?
	2.	How many years of experience in construction work has your organization had:
		a) as a General Contractor b) as a Subcontractor
	3.	List previous contracts you have completed of a similar nature to this proposed contract:
		a)
		b)
		d)
		e)
	4.	List projects which you currently have under contract or expect to have under contract during the life of this contract:
		a)
		b) c)
		Use additional sheets as necessary.
	5.	List your staff you plan to use on this project and the position they will fill for this project (include managerial and clerical personnel that will provide support services).

	STAFF MEMBER POSITION
Si	gnature: Title:
	JOINT VENTURE
1.	Joint Venture Agreement
2.	A statement signed by authorized person of each party to the joint venture.
3.	Each party to the joint venture shall comply with the requirements for corporations, partnerships or individuals, as applicable.
	PARTNERSHIP
1.	Partnership Agreement
2.	Statement signed by all partners granting authority to the partner signing the Bid.
	CORPORATIONS
1.	Articles of Incorporation – most recent.
2.	By-Laws – most recent.
3.	Resolution of the Board of Directors granting the authority to the officer signing on behalf of the corporation.

-Q3-

XI. State of Alaska Labor Rates



Title 36. Public Contracts AS 36.05 & AS 36.10 Wage & Hour Administration Pamphlet No. 600





Department of Labor and Workforce Development

Office of the Commissioner

Post Office Box 111149 Juneau, Alaska 99811 Main: 907.465.2700 fax: 907.465-2784

April 1, 2015

TO ALL CONTRACTING AGENCIES:

At the Alaska Department of Labor and Workforce Development, our goal is putting Alaskans to work. This pamphlet is designed to help contractors awarded public construction contracts understand the most significant laws of the State of Alaska pertaining to prevailing wage and resident hire requirements.

This pamphlet identifies current prevailing wage rates and resident hire classifications for public construction contracts (any construction projects awarded by the State of Alaska or its political subdivisions, such as local governments and certain non-profit organizations). Because these rates may change, this publication is printed in the spring and fall of every year, so please be sure you are using the appropriate rates. The rates published in this edition become effective April 1, 2015.

All projects with a final bid date of April 11, 2015, or later, must pay the prevailing wage rates contained in this pamphlet. As the law now provides, these rates will remain stable during the life of a public construction contract or for 24 calendar months, whichever is shorter. **The 24 months period begins on the date the prime contract is awarded.** Upon expiration of the initial 24-month period, the <u>latest</u> wage rates issued by the department shall become effective for a subsequent 24-month period or until the original contract is completed, whichever occurs first. This process shall be repeated until the original contract is completed.

The term "original contract" means the signed contract that resulted from the original bid and any amendments, including changes of work scope, additions, extensions, change orders, and other instruments agreed to by the parties that have not been subject to subsequent open bid procedures.

If a higher federal rate is required due to partial federal funding or other federal participation, the higher rate must be paid.

For additional copies of this pamphlet, contact the nearest office of the Division of Labor Standards and Safety, Wage and Hour office or the Web address at: http://labor.state.ak.us/lss/pamp600.htm

For questions regarding prevailing wage or resident hire requirements, please contact the nearest Wage and Hour office. These offices are listed on Page xi.

Sincerely,

Commissioner

Table of Contents

Excerpts from Alaska Law

ec. 36.05.005. Applicabilityiii
cc. 36.05.010. Wage rates on public construction.
cc. 36.05.040. Filing schedule of employees, wages paid and other information iii
cc. 36.05.045. Notice of work and completion; withholding of paymentiii
cc. 36.05.060. Penalty for violation of this chapter
ec. 36.05.070. Wage rates in specifications and contracts for public worksiv
cc. 36.05.080. Failure to pay agreed wages
ec. 36.05.090. Payment of wages from withheld payments and listing contractors who violate contracts iv
cc. 36.05.900. Definitionv
litional Information
borer Classification Clarificationv
ecommodations and Per Diemv
pprentice Hiring Requirements
pprentice Ratesvii
inge Benefit Plansvii
pecial Prevailing Wage Rate Determinationvii
equest for Notice of Proposed Change of Labor Standards Regulationsviii
laska Hire Employment Preference
ebarment Listxi
ge Rates

Note to Readers: The statutes and administrative regulations listed in this publication were taken from the official codes, as of the effective date of the publication. However, there may be errors or omissions that have not been identified and changes that occurred after the publication was printed. This publication is intended as an informational guide only and is not intended to serve as a precise statement of the statutes and regulations of the State of Alaska. To be certain of the current laws and regulations, please refer to the official codes.

On the cover: Wrenched DOF Photo by Flickr user LadyDragonflyCC

EXCERPTS FROM ALASKA LAW

(The following statute (36.05.005) applies to projects bid on or after October 20, 2011)

Sec. 36.05.005. Applicability.

This chapter applies only to a public construction contract that exceeds \$25,000.

Sec. 36.05.010. Wage rates on public construction.

A contractor or subcontractor who performs work on a public construction contract in the state shall pay not less than the current prevailing rate of wages for work of a similar nature in the region in which the work is done. The current prevailing rate of wages is that contained in the latest determination of prevailing rate of wages issued by the Department of Labor and Workforce Development at least 10 days before the final date for submission of bids for the contract. The rate shall remain in effect for the life of the contract or for 24 calendar months, whichever is shorter. At the end of the initial 24-month period, if new wage determinations have been issued by the department, the latest wage determination shall become effective for the next 24-month period or until the contract is completed, whichever occurs first. This process shall be repeated until the contract is completed.

Sec. 36.05.040. Filing schedule of employees, wages paid, and other information.

All contractors or subcontractors who perform work on a public construction contract for the state or for a political subdivision of the state shall, before the Friday of every second week, file with the Department of Labor and Workforce Development a sworn affidavit for the previous reporting period, setting out in detail the number of persons employed, wages paid, job classification of each employee, hours worked each day and week, and other information on a form provided by the Department of Labor and Workforce Development.

Sec. 36.05.045. Notice of work and completion; withholding of payment.

- (a) Before commencing work on a public construction contract, the person entering into the contract with a contracting agency shall designate a primary contractor for purposes of this section. Before work commences, the primary contractor shall file a notice of work with the Department of Labor and Workforce Development. The notice of work must list work to be performed under the public construction contract by each contractor who will perform any portion of work on the contract and the contract price being paid to each contractor. The primary contractor shall pay all filing fees for each contractor performing work on the contract, including a filing fee based on the contract price being paid for work performed by the primary contractor's employees. The filing fee payable shall be the sum of all fees calculated for each contractor. The filing fee shall be one percent of each contractor's contract price. The total filing fee payable by the primary contractor under this subsection may not exceed \$5,000. In this subsection, "contractor" means an employer who is using employees to perform work on the public construction contract under the contract or a subcontract.
- (b) Upon completion of all work on the public construction contract, the primary contractor shall file with the Department of Labor and Workforce Development a notice of completion together with payment of any additional filing fees owed due to increased contract amounts. Within 30 days after the department's receipt of the primary contractor's notice of completion, the department shall inform the contracting agency of the amount, if any, to be withheld from the final payment.
- (c) A contracting agency
 - (1) may release final payment of a public construction contract to the extent that the agency has received verification from the Department of Labor and Workforce Development that
 - (A) the primary contractor has complied with (a) and (b) of this section;
 - (B) the Department of Labor and Workforce Development is not conducting an investigation under this title; and
 - (C) the Department of Labor and Workforce Development has not issued a notice of a violation of this chapter to the primary contractor or any other contractors working on the public construction contract; and

- (2) shall withhold from the final payment an amount sufficient to pay the department's estimate of what may be needed to compensate the employees of any contractors under investigation on this construction contract, and any unpaid filing fees.
- (d) The notice and filing fee required under (a) of this section may be filed after work has begun if
 - (1) The public construction contract is for work undertaken in immediate response to an emergency; and
 - (2) The notice and fees are filed not later than 14 days after the work has begun.
- (e) A false statement made on a notice required by this section is punishable under AS 11.56.210.

Sec. 36.05.060. Penalty for violation of this chapter.

A contractor who violates this chapter is guilty of a misdemeanor and upon conviction is punishable by a fine of not less than \$100 nor more than \$1,000, or by imprisonment for not less than 10 days nor more than 90 days, or by both. Each day a violation exists constitutes a separate offense.

Sec. 36.05.070. Wage rates in specifications and contracts for public works.

- (a) The advertised specifications for a public construction contract that requires or involves the employment of mechanics, laborers, or field surveyors must contain a provision stating the minimum wages to be paid various classes of laborers, mechanics, or field surveyors and that the rate of wages shall be adjusted to the wage rate under <u>AS 36.05.010</u>.
- (b) Repealed by §17 ch 142 SLA 1972.
- (c) A public construction contract under (a) of this section must contain provisions that
 - (1) the contractor or subcontractors of the contractor shall pay all employees unconditionally and not less than once a week;
 - (2) wages may not be less than those stated in the advertised specifications, regardless of the contractual relationship between the contractor or subcontractors and laborers, mechanics, or field surveyors;
 - (3) the scale of wages to be paid shall be posted by the contractor in a prominent and easily accessible place at the site of the work;
 - (4) the state or a political subdivision shall withhold so much of the accrued payments as is necessary to pay to laborers, mechanics, or field surveyors employed by the contractor or subcontractors the difference between
 - (A) the rates of wages required by the contract to be paid laborers, mechanics, or field surveyors on the work; and
 - (B) the rates of wages in fact received by laborers, mechanics, or field surveyors.

Sec. 36.05.080. Failure to pay agreed wages.

Every contract within the scope of AS 36.05.070 shall contain a provision that if it is found that a laborer, mechanic, or field surveyor employed by the contractor or subcontractor has been or is being paid a rate of wages less than the rate of wages required by the contract to be paid, the state or its political subdivision may, by written notice to the contractor, terminate the contractor's right to proceed with the work or the part of the work for which there is a failure to pay the required wages and to prosecute the work to completion by contract or otherwise, and the contractor's sureties are liable to the state or its political subdivision for excess costs for completing the work.

Sec. 36.05.090. Payment of wages from withheld payments and listing contractors who violate contracts.

- (a) The state disbursing officer in the case of a state public construction contract and the local fiscal officer in the case of a political subdivision public construction contract shall pay directly to laborers, mechanics, or field surveyors from accrued payments withheld under the terms of the contract the wages due laborers, mechanics, or field surveyors under <u>AS 36.05.070.</u>
- (b) The state disbursing officer or the local fiscal officer shall distribute to all departments of the state government and to all political subdivisions of the state a list giving the names of persons who have disregarded their obligations to employees. A person appearing on this list and a firm, corporation,

partnership, or association in which the person has an interest may not work as a contractor or subcontractor on a public construction contract for the state or a political subdivision of the state until three years after the date of publication of the list. If the accrued payments withheld under the contract are insufficient to reimburse all the laborers, mechanics, or field surveyors with respect to whom there has been a failure to pay the wages required under AS 36.05.070, the laborers, mechanics, or field surveyors have the right of action or intervention or both against the contractor and the contractor's sureties conferred by law upon persons furnishing labor or materials, and in the proceedings it is not a defense that the laborers, mechanics, or field surveyors accepted or agreed to accept less than the required rate of wages or voluntarily made refunds.

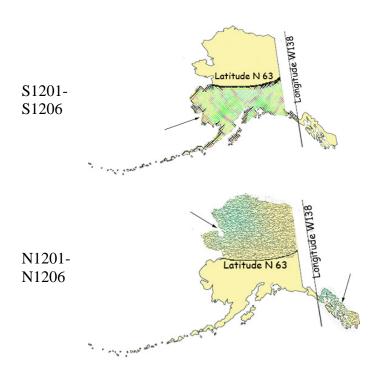
Sec. 36.05.900. Definition.

In this chapter, "contracting agency" means the state or a political subdivision of the state that has entered into a public construction contract with a contractor.

ADDITIONAL INFORMATION

LABORER CLASSIFICATION CLARIFICATION

The laborer rates categorized in class code S1201-S1206 apply in one area of Alaska; the area that is south of N63 latitude and west of W138 Longitude. The laborer rates categorized in class code N1201-N1206 apply in two areas of Alaska; the Alaska areas north of N63 latitude and east of W138 longitude. The following graphic representations should assist with clarifying the applicable wage rate categories:



ACCOMMODATIONS AND PER DIEM

The Alaska Department of Labor and Workforce Development has adopted a per diem requirement for blocklayers, bricklayers, carpenters, dredgemen, heat & frost insulators/asbestos workers, ironworkers, laborers, operative plasterers & cement masons, painters, piledrivers, power equipment operators, roofers, surveyors, truck

drivers/surveyors, and tunnel workers. This per diem rate creates an allowable alternative to providing board and lodging under the following conditions:

Employer-Provided Camp or Suitable Accommodations

Unless otherwise approved by the Commissioner, the employer shall ensure that a worker who is employed on a project that is 65 road miles or more from the international airport in either Fairbanks, Juneau or Anchorage or is inaccessible by road in a 2-wheel drive vehicle and who is not a domiciled resident of the locality of the project shall receive meals and lodging. Lodging shall be in accordance with all applicable state and federal laws. In cases where the project site is not road accessible, but the employee can reasonably get to the project worksite from their permanent residence within one hour, the Commissioner may waive these requirements for that employee upon a written request from the employer.

The term "domiciled resident" means a person living within 65 road miles of the project, or in the case of a highway project, the mid-point of the project, for at least 12 consecutive months prior to the award of the project. However, if the employer or person provides sufficient evidence to convince the department that a person has established a permanent residence and an intent to remain indefinitely within the distance to be considered a "domiciled resident," the employer shall not be required to provide meals and lodging or pay per diem.

Where the employer provides or furnishes board, lodging or any other facility, the cost or amount thereof shall not be considered or included as part of the required prevailing wage basic hourly rate and cannot be applied to meet other fringe benefit requirements. The taxability of employer provided board and lodging shall be determined by the appropriate taxation enforcement authority.

Per Diem

Employers are encouraged to use commercial facilities and lodges; however, when such facilities are not available, per diem in lieu of meals and lodging must be paid at the basic rate of \$75.00 per day, or part thereof, the worker is employed on the project. Per diem shall not be allowed on highway projects west of Livengood on the Elliott Highway, at Mile 0 of the Dalton Highway to the North Slope of Alaska, north of Mile 20 on the Taylor Highway, east of Chicken, Alaska, on the Top of the World Highway and south of Tetlin Junction to the Alaska-Canada border.

The above-listed standards for room and board and per diem only apply to the crafts as identified in Pamphlet 600, *Laborers' and Mechanics' Minimum Rates of Pay*. Other crafts working on public construction projects shall be provided room and board at remote sites based on the department's existing policy guidelines. In the event that a contractor provides lodging facilities, but no meals, the department will accept payment of \$36 per day for meals to meet the per diem requirements.

APPRENTICE HIRING REQUIREMENTS

On July 24, 2005, Administrative Order No. 226 established a 15 percent goal for hiring apprentices in certain job categories on highway, airport, harbor, dam, tunnel, utility or dredging projects awarded by the Alaska Department of Transportation and Public Facilities that exceed \$2.5 million. This Order will apply to all projects in the referenced categories that are advertised after September 1, 2005. On these projects, the hours worked by apprentices will be compared to the hours worked by journeyman level workers to determine if the 15 percent goal has been met. This on-the-job training goal is critical to ensure that the Alaska work force is prepared for the future. For additional details, contact the nearest Wage and Hour office at the address listed on Page xi of this publication. Administrative Order No. 226 may be viewed in its entirety on the Internet at http://www.gov.state.ak.us/admin-orders/226.html or call any Wage and Hour office to receive a copy.

APPRENTICE RATES

Apprentice rates at less than the minimum prevailing rates may be paid to apprentices according to an apprentice program which has been registered and approved by the Commissioner of the Alaska Department of Labor and Workforce Development in writing or according to a bona fide apprenticeship program registered with the U.S. Department of Labor, Office of Apprenticeship. Any employee listed on a payroll at an apprentice wage rate who is not registered as above shall be paid the journeyman prevailing minimum wage in that work classification. Wage rates are based on prevailing crew makeup practices in Alaska and apply to work performed regardless of either the quality of the work performed by the employee or the titles or classifications which may be assigned to individual employees.

FRINGE BENEFIT PLANS

Contractors/subcontractors may compensate fringe benefits to their employees in any one of three methods. The fringe benefits may be paid into a union trust fund, into an approved benefit plan, or paid directly on the paycheck as gross wages.

Where fringe benefits are paid into approved plans, funds, or programs including union trust funds, the payments must be contributed at least monthly. If contractors submit their own payroll forms and are paying fringe benefits into approved plans, funds, or programs, the employer's certification must include, in addition to those requirements of <u>8 AAC 30.020(c)</u>, a statement that fringe benefit payments have been or will be paid at least monthly. Contractors who pay fringe benefits to a plan must ensure the plan is one approved by the Internal Revenue Service and that the plan meets the requirements of <u>8 AAC 30.025</u> (eff. 3/2/08) in order for payments to be credited toward the prevailing wage obligation.

SPECIAL PREVAILING WAGE RATE DETERMINATION

Special prevailing wage rate determinations may be requested for special projects or a special worker classification if the work to be performed does not conform to traditional public construction for which a prevailing wage rate has been established under <u>8 AAC 30.050(a)</u> of this section. Requests for special wage rate determinations must be in writing and filed with the Commissioner <u>at least 30 days before the award of the contract</u>. An applicant for a special wage rate determination shall have the responsibility to support the necessity for the special rate. An application for a special wage rate determination filed under this section must contain:

- (1) a specification of the contract or project on which the special rates will apply and a description of the work to be performed;
- (2) a brief narrative explaining why special wage rates are necessary;
- (3) the job class or classes involved;
- (4) the special wage rates the applicant is requesting, including survey or other relevant wage data to support the requested rates;
- (5) the approximate number of employees who would be affected; and
- (6) any other information which might be helpful in determining if special wage rates are appropriate.

Requests made pursuant to the above should be addressed to:

Director
Alaska Department of Labor and Workforce Development
Labor Standards & Safety Division
Wage and Hour Administration
P.O. Box 111149
Juneau, AK 99811-1149

Email: anchorage.lss-wh@alaska.gov

LABOR STANDARDS REGULATIONS

NOTICE REQUEST

If you would like to receive *notices of proposed changes to regulations* for Wage and Hour or Mechanical Inspection, please indicate below the programs for which you are interested in receiving such notices, print your name and email or mailing address in the space provided, and send this page to:

Alaska Department of Labor and Workforce Development Labor Standards & Safety Division Wage and Hour Administration 1251 Muldoon Road, Suite 113 Anchorage, AK 99504-2098 Email: anchorage.lss-wh@alaska.gov

For REGULATIONS information relating to any of the following:

☐ Wage and Hour Title 2 ☐ Wage and Hour Title 3 ☐ Employment Agencies ☐ Child Labor ☐ Employment Preference ☐ Plumbing Code ☐ Electrical Code ☐ Boiler/Pressure Vessel ☐ Elevator Code ☐ Certificates of Fitness ☐ Recreational Devices	86 Public Works 6 ce (Local Hire) Construction Code		
Request any of the follo	wing <i>PUBLICATIONS</i> by ch	necking below:	
☐ Wage and Hour Title 23 Employment Practices ☐ Minimum Wage & Overtime Poster ☐ Child Labor Poster		☐ Public Construction Pamphlet ☐ Public Construction Wage Rate ☐ Child Labor Pamphlet	es
PUBLICATION REQU	ESTED WILL BE MAILEL	ING AND PRINTING COSTS, O TO YOU. IF YOU WISH TO RE CASE CONTACT OUR OFFICE AT	ECEIVE ADDITIONAL
Name:			
Mailing Address:			
Email Address:			

EMPLOYMENT PREFERENCE INFORMATION (EFFECTIVE August 16, 2013)

By authority of <u>AS 36.10.150</u> and <u>8 AAC 30.064</u>, the Commissioner of Labor and Workforce Development has determined the 15 boroughs and census areas listed below to be Zones of Underemployment. A Zone of Underemployment requires that Alaska residents who are eligible under <u>AS 36.10.140</u> be given a minimum of 90 percent employment preference on public works contracts throughout the state in certain job classifications. This hiring preference applies on a project-by-project, craft-by-craft or occupational basis and must be met each workweek by each contractor/subcontractor.

For additional information about the Alaska resident hire requirements, contact the nearest Wage and Hour Office in Anchorage at (907) 269-4900, in Fairbanks at (907) 451-2886 or in Juneau at (907) 465-4248.

The following classifications qualify for a minimum of 90 percent Alaska resident hire preference:

Aleutians East Borough: Plumbers and Pipefitters

Aleutians West Borough: Painters

Bethel Census Area: Culinary Workers, Foremen and Supervisors, Mechanics, Painters, Surveyors, Tug

Boat Workers

Denali Borough: Carpenters

<u>Dillingham Census Area</u>: Carpenters, Culinary Workers, Electricians, Equipment Operators, Foremen and Supervisors, Laborers, Mechanics, Truck Drivers, Tug Boat Workers

<u>Hoonah-Angoon Census Area</u>: Carpenters, Culinary Workers, Electricians, Equipment Operators, Foremen and Supervisors, Laborers, Mechanics, Painters, Truck Drivers

<u>Nome Census Area</u>: Carpenters, Culinary Workers, Electricians, Equipment Operators, Foremen and Supervisors, Laborers, Mechanics, Surveyors, Truck Drivers, Tug Boat Workers, Welders

Northwest Arctic Borough: Carpenters, Culinary Workers, Electricians, Equipment Operators, Foremen and Supervisors, Plumbers and Pipefitters, Surveyors, Truck Drivers, Tug Boat Workers, Welders

<u>Petersburg Borough</u>: Culinary Workers, Engineers and Architects, Foremen and Supervisors, Laborers <u>Prince of Wales-Hyder Census Area</u>: Carpenters, Culinary Workers, Electricians, Equipment Operators,

Foremen and Supervisors, Laborers, Mechanics, Surveyors, Truck Drivers, Welders

Skagway: None

<u>Southeast Fairbanks Census Area</u>: Carpenters, Culinary Workers, Equipment Operators, Laborers, Painters, Truck Drivers

<u>Wade Hampton Census Area</u>: Carpenters, Electricians, Engineers and Architects, Mechanics, Roofers Yakutat: None

<u>Yukon-Koyukuk Census Area</u>: Culinary Workers, Electricians, Foremen and Supervisors, Painters, Plumbers and Pipefitters, Surveyors, Truck Drivers, Tug Boat Workers, Welders

This determination is effective August 16, 2013, and remains in effect until June 30, 2015.

The first person on a certified payroll in any classification is called the "first worker" and is not required to be an Alaskan resident. However, once the contractor adds any more workers in the classification, then all workers in the classification are counted, and the 90 percent is applied to compute the number of required Alaskans to be in compliance. To compute the number of Alaskan residents required in a workweek in a particular classification, multiply the number of workers in the classification by 90 percent. The result is then rounded down to the nearest whole number to determine the number of Alaskans that must be employed.

If a worker works in more than one classification during a week, the classification in which they spent the most time would be counted for employment preference purposes. If the time is split evenly between two classifications, the worker is counted in both classifications.

If you have difficulty meeting the 90 percent requirement, an approved waiver must be obtained <u>before</u> a non-Alaskan resident is hired who would put the contractor/subcontractor out of compliance (<u>8 AAC 30.081 (e) (f)</u>). The waiver process requires proof of an intensive search for qualified Alaskan workers. To apply for a waiver, contact the nearest Wage and Hour Office for instructions.

Here is an example to apply the 90 percent requirement to four carpenter workers. Multiply four workers by 90% and drop the fraction (.90 X 4 = 3.6 - .6 = 3). The remaining number is the number of Alaskan resident carpenters required to be in compliance in that particular classification for that week.

The penalties for being out of compliance are serious. <u>AS 36.10.100</u> (a) states "A contractor who violates a provision of this chapter shall have deducted from amounts due to the contractor under the contract the prevailing wages which should have been paid to a displaced resident, and these amounts shall be retained by the contracting agency." If a contractor/subcontractor is found to be out of compliance, penalties accumulate until they come into compliance.

If you have difficulty determining whether a worker is an Alaska resident, you should contact the nearest Wage and Hour Office. Contact Wage and Hour in Anchorage at (907) 269-4900, in Fairbanks at (907) 451-2886, or in Juneau at (907) 465-4842.

Alaska Department of Labor and Workforce Development Labor Standards & Safety Division Wage and Hour Administration

Wage and Hour Administration
Web site: http://labor.state.ak.us/lss/pamp600.htm

irbanks
i

1251 Muldoon Road, Suite 113

Anchorage, Alaska 99504-2098

Phone: (907) 269-4900

1111 W. 8th Street, Suite 302

Juneau, Alaska 99801

Phone: (907) 465-4842

Fairbanks, Alaska 99701-4593

Phone: (907) 451-2886

Email: Email: Email:

anchorage.lss-wh@alaska.gov juneau.lss-wh@alaska.gov fairbanks.lss@alaska.gov

DEBARMENT LIST

AS 36.05.090(b) states that "the state disbursing officer or the local fiscal officer shall distribute to all departments of the state government and to all political subdivisions of the state a list giving the names of persons who have disregarded their obligations to employees."

A person appearing on the following debarment list and a firm, corporation, partnership, or association in which the person has an interest may not work as a contractor or subcontractor on a public construction contract for the state or a political subdivision of the state for three years from the date of debarment.

Company Name Debarment Expires

Bengal Groups, LLC
Mohammed Ali, Individual
November 3, 2017
November 3, 2017
Fry's Services, LLC
November 16, 2017
John Paul Freie, Individual
November 16, 2017

Laborers' & Mechanics' Minimum Rates of Pay

Class Code	Classification of Laborers & Mechanics	BHR	H&W	PEN	TRN	Other	Benefits	THR
Boiler	makers							
<u>A0101</u>	Boilermaker (journeyman)	44.01	8.57	15.34	1.60	VAC 3.00	SAF 0.34	72.86
<mark>Brickl</mark>	ayers & Blocklayers							
:	**See note on last page if remote site							
A0201	Blocklayer	39.03	9.53	8.50	0.55	L&M 0.15	0.37	58.13
	Bricklayer Marble or Stone Mason Refractory Worker (Firebrick, Plastic, Castable, and Gunite Refractory Applications) Terrazzo Worker Tile Setter							
A0202	Tuck Pointer Caulker	39.03	9.53	8.50	0.55	L&M 0.15	0.37	58.13
A0203	Cleaner (PCC) Marble & Tile Finisher	33.27	9.53	8.50	0.55	L&M 0.15	0.37	52.37
	Terrazzo Finisher				0.55	L&M		
A0204	Torginal Applicator	37.14	9.53	8.50	0.55	0.15	0.37	56.24
_	nters, Statewide **See note on last page if remote site							
A0301	Carpenter (journeyman)	37.34	9.78	12.86	0.70	L&M 0.10	SAF 0.15	60.93
_	Lather/Drywall/Acoustical							
	**See note on last page if remote site							
N0401	Group I, including:	36.69	7.24	11.80	1.18	L&M 0.10		57.01
	Application of Sealing Compound Application of Underlayment Building, General Cement Mason (journeyman)							

Wage benefits key: BHR=basic hourly rate; H&W=health and welfare; IAF=industry advancement fund; LEG=legal fund; L&M=labor/management fund; PEN=pension fund; SAF=safety; SUI=supplemental unemployment insurance; S&L=SUI & LEG combined; TRN=training; THR=total hourly rate; VAC=vacation

Concrete

Class Code	Classification of Laborers & Mechanics	BHR H&W PEN TRN Other Benefits TH
Cemer	nt Masons, Region I (North of N63 latitude)	
;	**See note on last page if remote site	
N0401	Group I, including:	L&M 36.69 7.24 11.80 1.18 0.10 57.
	Concrete Paving	
	Curb & Gutter, Sidewalk	
	Curing of All Concrete	
	Grouting & Caulking of Tilt-Up Panels	
	Grouting of All Plates	
	Patching Concrete	
	Screed Pin Setter	
	Spackling/Skim Coating	
		L&M
N0402	Group II, including:	36.69 7.24 11.80 1.18 0.10 57.
	Form Setter	
	Tombetter	L&M
N0403	Group III, including:	36.69 7.24 11.80 1.18 0.10 57.
	Concrete Saw (self-powered)	
	Curb & Gutter Machine	
	Floor Grinder	
	Pneumatic Power Tools	
	Power Chipping & Bushing	
	Sand Blasting Architectural Finish	
	Screed & Rodding Machine Operator	
	Troweling Machine Operator	
770 40 4		L&M
N0404	Group IV, including:	36.69 7.24 11.80 1.18 0.10 57.
	Application of All Composition Mastic	
	Application of All Epoxy Material	
	Application of All Plastic Material	
	Finish Colored Concrete	
	Gunite Nozzleman	
	Hand Powered Grinder	
	Tunnel Worker	
		L&M
N0405	Group V, including:	36.94 7.24 11.80 1.18 0.10 57.
	Plasterer	
Cemer	nt Masons, Region II (South of N63 latitude)	
;	**See note on last page if remote site	
		L&M
S0401	Group I, including:	36.44 7.24 11.80 1.18 0.10 56.
SUTUI	crowp 2, meraning.	30.11 7.21 11.00 1.10 0.10 30.

** S0401 (*See note on last page if remote site Group I, including: Application of Sealing Compound	L&M 36.44 7.24 11.80 1.18 0.10	
S0401 (Group I, including:		
	-		
	-	36.44 7.24 11.80 1.18 0.10	
	Application of Sealing Compound		56.76
	Application of Underlayment Building, General		
	Cement Mason (journeyman)		
	Concrete		
	Concrete Paving		
	Curb & Gutter, Sidewalk		
	Curing of All Concrete		
	Grouting & Caulking of Tilt-Up Panels		
	Grouting of All Plates Patching Concrete		
	Screed Pin Setter		
	Spackling/Skim Coating		
	Spacking/Skiii Coating	L&M	
S0402	Group II, including:	36.44 7.24 11.80 1.18 0.10	56.76
	•		
	Form Setter	T 0 1/4	
S0403	Group III, including:	L&M 36.44 7.24 11.80 1.18 0.10	56.76
		30.11 7.21 11.00 11.10 0.10	30.70
	Concrete Saw (self-powered)		
	Curb & Gutter Machine		
	Floor Grinder		
	Pneumatic Power Tools		
	Power Chipping & Bushing		
	Sand Blasting Architectural Finish		
	Screed & Rodding Machine Operator		
	Troweling Machine Operator		
		L&M	
S0404	Group IV, including:	36.44 7.24 11.80 1.18 0.10	56.76
	Application of All Composition Mastic		
	Application of All Epoxy Material		
	Application of All Plastic Material		
	Finish Colored Concrete		
	Gunite Nozzleman		
	Hand Powered Grinder		
	Tunnel Worker		
		L&M	
S0405	Group V, including:	36.69 7.24 11.80 1.18 0.10	57.01

Class Code	Classification of Laborers & Mechanics	BHR H&W PEN	TRN Other B	enefits THR		
Culinary Workers * See note on last page						
A0501	Baker/Cook	25.17 5.92 5.73	LEG 0.05	36.87		
A0503	General Helper	22.12 5.92 5.73	LEG 0.05	33.82		
	Housekeeper Janitor					
A0504	Kitchen Helper Head Cook	25.72 5.92 5.73	LEG 0.05	37.42		
A0505	Head Housekeeper	22.54 5.92 5.73	LEG 0.05	34.24		
	Head Kitchen Help					
Dredge*	*See note on last page if remote site					
<u>A0601</u>	Assistant Engineer, including:	39.26 9.60 10.50	L&M 1.00 0.10	60.46		
	Craneman Electrical Generator Operator (primary pump/power barge/dredge) Engineer Welder					
<u>A0602</u>	Assistant Mate (deckhand)	38.10 9.60 10.50	L&M 1.00 0.10	59.30		
<u>A0603</u>	Fireman	38.54 9.60 10.50	L&M 1.00 0.10	59.74		
<u>A0605</u>	Leverman Clamshell	41.79 9.60 10.50	L&M 1.00 0.10	62.99		
<u>A0606</u>	Leverman Hydraulic	40.03 9.60 10.50	L&M 1.00 0.10	61.23		
<u>A0607</u>	Mate & Boatman	39.26 9.60 10.50	L&M 1.00 0.10	60.46		
<u>A0608</u>	Oiler (dredge)	38.54 9.60 10.50	L&M 1.00 0.10	59.74		
Electri	cians					
A0701	Inside Cable Splicer	39.82 11.61 12.59	L&M 0.95 0.20	LEG 0.15 65.32		

Class Code	Classification of Laborers & Mechanics	BHR H&W PEN	TRN	Other I	Benefits	THR	
Electricians							
				L&M	LEG		
<u>A0702</u>	Inside Journeyman Wireman, including:	39.49 11.61 12.83	0.95	0.20	0.15	65.23	
	Technicians						
A0703	Power Cable Splicer	52.27 11.61 17.34	0.95	L&M 0.20	0.15	82.52	
<u>A0704</u>	Tele Com Cable Splicer	47.45 11.61 15.02	0.95	L&M 0.20	LEG 0.15	75.38	
A0705	Power Journeyman Lineman, including:	50.52 11.61 17.29	0.95	L&M 0.20	LEG 0.15	80.72	
	Power Equipment Operator Technician						
<u>A0706</u>	Tele Com Journeyman Lineman, including:	45.70 11.61 14.97	0.95	L&M 0.20	LEG 0.15	73.58	
	Technician Tele Com Equipment Operator						
A0707	Straight Line Installer - Repairman	45.70 11.61 14.97	0.95	L&M 0.20	0.15	73.58	
A0708	Powderman	48.52 11.61 17.23	0.95	L&M 0.20	LEG 0.15	78.66	
<u>A0710</u>	Material Handler	26.18 11.11 4.54	0.15	L&M 0.15	LEG 0.15	42.28	
<u>A0712</u>	Tree Trimmer Groundman	26.67 11.61 10.55	0.15	L&M 0.15	LEG 0.15	49.28	
<u>A0713</u>	Journeyman Tree Trimmer	35.34 11.61 10.81	0.15	L&M 0.15		58.21	
<u>A0714</u>	Vegetation Control Sprayer	38.79 11.61 10.91	0.15	L&M 0.15	LEG 0.15	61.76	
<u>A0715</u>	Inside Journeyman Communications CO/PBX	38.07 11.61 12.54	0.95	L&M 0.20	LEG 0.15	63.52	
Elevate	or Workers						
A0802	Elevator Constructor	35.94 13.58 14.21	0.60	L&M 0.30	VAC 3.27	67.90	
A0803	Elevator Constructor Mechanic	51.34 13.58 14.21	0.60	L&M 0.30	VAC 5.70	85.73	

Class Code	Classification of Laborers & Mechanics	BHR	H&W	PEN	TRN	Other 1	Benefits	THR
Heat &	& Frost Insulators/Asbestos Workers							
k	**See note on last page if remote site							
A0902	Asbestos Abatement-Mechanical Systems	36.18	8.84	9.51	0.60	SAF 0.12		55.25
<u>A0903</u>	Asbestos Abatement/General Demolition All Systems	36.18	8.84	9.51	0.60	SAF 0.12		55.25
<u>A0904</u>	Insulator, Group II	36.18	8.84	9.51	0.60	SAF 0.12		55.25
A0905	Fire Stop	36.18	8.84	9.51	0.60	SAF 0.12		55.25
IronW	Vorkers Vorkers							
k	**See note on last page if remote site							
A1101	Ironworkers, including:	36.25	7.58	18.00	0.97	L&M 0.46	IAF 0.10	63.36
	Bender Operators							
	Bridge & Structural							
	Machinery Mover							
	Ornamental							
	Reinforcing							
	Rigger							
	Sheeter							
	Signalman Stage Rigger							
	Toxic Haz-Mat Work							
	Welder							
	Welder					L&M	IAF	
A1102	Helicopter	37.25	7.58	18.00	0.97	0.46	0.10	64.36
	Tower (energy producing windmill type towers to include nacelle and blades)							
A1103	Fence/Barrier Installer	32.75	7.58	17.75	0.97	L&M 0.46	IAF 0.10	59.61
	Guard Rail Installer							
						L&M	IAF	
A1104	Guard Rail Layout Man	33.49	7.58	17.75	0.97	0.46	0.10	60.35
Labor	ers (The Alaska areas north of N63 latitude and east of W138 lor	<mark>igitude</mark>)					
k	**See note on last page if remote site							
314604	Con a Lind Face	20.70	7.50	15.05	1.00	L&M		E 4 93
N1201	Group I, including:	29.79	1.53	15.95	1.20	0.20	0.15	54.82

Asphalt Worker (shovelman, plant crew)

Classification of Laborers & Mechanics

BHR H&W PEN TRN Other Benefits THR

Laborers (The Alaska areas north of N63 latitude and east of W138 longitude)

**See note on last page if remote site

L&M LEG

N1201 Group I, including:

29.79 7.53 15.95 1.20 0.20 0.15 54.82

Brush Cutter

Camp Maintenance Laborer

Carpenter Tender or Helper

Choke Setter, Hook Tender, Rigger, Signalman

Concrete Labor (curb & gutter, chute handler, grouting, curing, screeding)

Crusher Plant Laborer

Demolition Laborer

Ditch Digger

Dumpman

Environmental Laborer (hazard/toxic waste, oil spill)

Fence Installer

Fire Watch Laborer

Flagman

Form Stripper

General Laborer

Guardrail Laborer, Bridge Rail Installer

Hydro-seeder Nozzleman

Laborer, Building

Landscaper or Planter

Laying of Mortarless Decorative Block (retaining walls, flowered

decorative block 4 feet or less - highway or landscape work)

Material Handler

Pneumatic or Power Tools

Portable or Chemical Toilet Serviceman

Pump Man or Mixer Man

Railroad Track Laborer

Sandblast, Pot Tender

Saw Tender

Slurry Work

Steam Cleaner Operator

Steam Point or Water Jet Operator

Storm Water Pollution Protection Plan Worker (SWPPP Worker -

erosion and sediment control Laborer)

Tank Cleaning

Utiliwalk & Utilidor Laborer

Watchman (construction projects)

Window Cleaner

N1202 Group II, including:

L&M LEG

30.79 7.53 15.95 1.20 0.20 0.15 55.82

Burning & Cutting Torch

Cement or Lime Dumper or Handler (sack or bulk)

Classification of Laborers & Mechanics

BHR H&W PEN TRN Other Benefits THR

Laborers (The Alaska areas north of N63 latitude and east of W138 longitude)

**See note on last page if remote site

L&M LEG

N1202 Group II, including:

30.79 7.53 15.95 1.20 0.20 0.15 55.82

Certified Erosion Sediment Control Lead (CESCL Laborer)

Choker Splicer

Chucktender (wagon, air-track & hydraulic drills)

Concrete Laborer (power buggy, concrete saws, pumpcrete nozzleman,

vibratorman)

Culvert Pipe Laborer

Cured Inplace Pipelayer

Environmental Laborer (asbestos, marine work)

Foam Gun or Foam Machine Operator

Green Cutter (dam work)

Gunite Operator

Hod Carrier

Jackhammer or Pavement Breaker (more than 45 pounds)

Laser Instrument Operator

Laying of Mortarless Decorative Block (retaining walls, flowered

decorative block over 4 feet - highway or landscape work)

Mason Tender & Mud Mixer (sewer work)

Pilot Car

Pipelayer Helper

Plasterer, Bricklayer & Cement Finisher Tender

Powderman Helper

Power Saw Operator

Railroad Switch Layout Laborer

Sandblaster

Scaffold Building & Erecting

Sewer Caulker

Sewer Plant Maintenance Man

Thermal Plastic Applicator

Timber Faller, Chainsaw Operator, Filer

Timberman

L&M LEG

0.15

56.72

0.20

N1203 Group III, including: 31.69 7.53 15.95 1.20

Bit Grinder

Camera/Tool/Video Operator

Guardrail Machine Operator

High Rigger & Tree Topper

High Scaler

Multiplate

Plastic Welding

Slurry Seal Squeegee Man

Traffic Control Supervisor

Class
Code

Classification of Laborers & Mechanics

BHR H&W PEN TRN Other Benefits THR

LEG

Laborers (The Alaska areas north of N63 latitude and east of W138 longitude)

**See note on last page if remote site

L&M

N1203 Group III, including: 31.69 7.53 15.95 1.20 0.20 0.15 56.72

Welding Certified (in connection with laborer's work)

L&M LEG N1204 Group IIIA 34.97 7.53 15.95 1.20 0.20 0.15 60.00

Asphalt Raker, Asphalt Belly Dump Lay Down

Drill Doctor (in the field)

Driller (including, but not limited to, wagon drills, air-track drills,

hydraulic drills)

Licensed Powderman

Pioneer Drilling & Drilling Off Tugger (all type drills)

Pipelayers

Storm Water Pollution Protection Plan Specialist (SWPPP Specialist)

L&M LEG N1205 Group IV 19.36 7.53 15.95 1.20 0.20 0.15 44.39

Final Building Cleanup

Permanent Yard Worker

L&M LEG N1206 Group IIIB 35.80 7.53 15.95 1.20 0.20 0.15 60.83

Federally Licensed Powderman (Responsible Person in Charge)

Grade Checking (setting or transferring of grade marks, line and grade,

Stake Hopper)

Laborers (The area that is south of N63 latitude and west of W138 longitude)

**See note on last page if remote site

L&M LEG S1201 Group I, including: 29.79 7.53 15.95 1.20 0.20 0.15 54.82

Asphalt Worker (shovelman, plant crew)

Brush Cutter

Camp Maintenance Laborer

Carpenter Tender or Helper

Choke Setter, Hook Tender, Rigger, Signalman

Concrete Labor (curb & gutter, chute handler, grouting, curing, screeding)

Crusher Plant Laborer

Demolition Laborer

Ditch Digger

Dumpman

Environmental Laborer (hazard/toxic waste, oil spill)

Fence Installer

Fire Watch Laborer

Flagman

Classification of Laborers & Mechanics

BHR H&W PEN TRN Other Benefits THR

Laborers (The area that is south of N63 latitude and west of W138 longitude)

**See note on last page if remote site

L&M LEG

S1201 Group I, including:

29.79 7.53 15.95 1.20 0.20 0.15 54.82

Form Stripper

General Laborer

Guardrail Laborer, Bridge Rail Installer

Hydro-seeder Nozzleman

Laborer, Building

Landscaper or Planter

Laying of Mortarless Decorative Block (retaining walls, flowered

decorative block 4 feet or less - highway or landscape work)

Material Handler

Pneumatic or Power Tools

Portable or Chemical Toilet Serviceman

Pump Man or Mixer Man

Railroad Track Laborer

Sandblast, Pot Tender

Saw Tender

Slurry Work

Steam Cleaner Operator

Steam Point or Water Jet Operator

Storm Water Pollution Protection Plan Worker (SWPPP Worker -

erosion and sediment control Laborer)

Tank Cleaning

Utiliwalk & Utilidor Laborer

Watchman (construction projects)

Window Cleaner

S1202 Group II, including:

L&M LEG

0.15

55.82

0.20

30.79 7.53 15.95 1.20

Burning & Cutting Torch

Cement or Lime Dumper or Handler (sack or bulk)

Certified Erosion Sediment Control Lead (CESCL Laborer)

Choker Splicer

Chucktender (wagon, air-track & hydraulic drills)

Concrete Laborer (power buggy, concrete saws, pumpcrete nozzleman,

vibratorman)

Culvert Pipe Laborer

Cured Inplace Pipelayer

Environmental Laborer (asbestos, marine work)

Foam Gun or Foam Machine Operator

Green Cutter (dam work)

Gunite Operator

Hod Carrier

Jackhammer or Pavement Breaker (more than 45 pounds)

Classification of Laborers & Mechanics

BHR H&W PEN TRN Other Benefits THR

Laborers (The area that is south of N63 latitude and west of W138 longitude)

**See note on last page if remote site

L&M LEG

S1202 Group II, including:

30.79 7.53 15.95 1.20 0.20 0.15 55.82

Laser Instrument Operator

Laying of Mortarless Decorative Block (retaining walls, flowered

decorative block over 4 feet - highway or landscape work)

Mason Tender & Mud Mixer (sewer work)

Pilot Car

Pipelayer Helper

Plasterer, Bricklayer & Cement Finisher Tender

Powderman Helper

Power Saw Operator

Railroad Switch Layout Laborer

Sandblaster

Scaffold Building & Erecting

Sewer Caulker

Sewer Plant Maintenance Man

Thermal Plastic Applicator

Timber Faller, Chainsaw Operator, Filer

Timberman

S1203 Group III, including: **L&M LEG**S1.69 7.53 15.95 1.20 0.20 0.15 56.72

Bit Grinder

Camera/Tool/Video Operator

Guardrail Machine Operator

High Rigger & Tree Topper

High Scaler

Multiplate

Plastic Welding

Slurry Seal Squeegee Man

Traffic Control Supervisor

Welding Certified (in connection with laborer's work)

S1204 Group IIIA 34.97 7.53 15.95 1.20 0.20 0.15 60.00

Asphalt Raker, Asphalt Belly Dump Lay Down

Drill Doctor (in the field)

Driller (including, but not limited to, wagon drills, air-track drills,

hydraulic drills)

Licensed Powderman

Pioneer Drilling & Drilling Off Tugger (all type drills)

Pipelayers

Storm Water Pollution Protection Plan Specialist (SWPPP Specialist)

Wage benefits key: BHR=basic hourly rate; H&W=health and welfare; IAF=industry advancement fund; LEG=legal fund; L&M=labor/management fund; PEN=pension fund; SAF=safety; SUI=supplemental unemployment insurance; S&L=SUI & LEG combined; TRN=training; THR=total hourly rate; VAC=vacation

L&M LEG

Class Code	Classification of Laborers & Mechanics	BHR H&W PEN	TRN	Other E	Benefits	THR
	ers (The area that is south of N63 latitude and west of W138 long	gitude)				
	**See note on last page if remote site	gituuc)				
				L&M	LEG	
<u>S1205</u>	Group IV	19.36 7.53 15.95	1.20	0.20	0.15	44.39
	Final Building Cleanup					
	Permanent Yard Worker			L&M	LEC	
S1206	Group IIIB	35.80 7.53 15.95	1.20	0.20	0.15	60.83
	Federally Licensed Powderman (Responsible Person in Charge) Grade Checking (setting or transferring of grade marks, line and grade, Stake Hopper)					
Millw	rights					
		22.51 0.50 10.51	1.00	L&M	0.4.7	
A1251	Millwright (journeyman)	35.74 9.78 10.51	1.00	0.25	0.15	57.43
A1252	Millwright Welder	36.33 9.78 10.51	1.00	L&M 0.25	0.15	58.02
D						
	ers, Region I (North of N63 latitude)					
	**See note on last page if remote site			T 0 3 4		
N1301	Group I, including:	30.96 7.69 11.10	0.83	L&M 0.07		50.65
	Brush					
	General Painter					
	Hand Taping Hazardous Material Handler					
	Lead-Based Paint Abatement					
	Roll					
N1302	Group II, including:	31.48 7.69 11.10	0.83	L&M 0.07		51.17
	Bridge Painter					_
	Epoxy Applicator					
	General Drywall Finisher					
	Hand/Spray Texturing					
	Industrial Coatings Specialist					
	Machine/Automatic Taping Pot Tender					
	1 of Tender					

Sandblasting

Specialty Painter

Spray

Structural Steel Painter

Class		
Code	Classification of Laborers & Mechanics	BHR H&W PEN TRN Other Benefits THR
Painte	rs, Region I (North of N63 latitude)	
*	**See note on last page if remote site	
N1302	Group II, including:	L&M 31.48 7.69 11.10 0.83 0.07 51.17
111302		31.40 7.05 11.10 0.05 0.07 31.17
	Wallpaper/Vinyl Hanger	
N1304	Group IV, including:	37.52 7.69 11.16 0.85 0.05 57.27
	Glazier Storefront/Automatic Door Mechanic	
N1305	Group V, including:	29.65 7.69 5.02 0.83 0.07 43.26
	Carpet Installer Floor Coverer Heat Weld/Cove Base Linoleum/Soft Tile Installer	
Painte	rs, Region II (South of N63 latitude)	
×	**See note on last page if remote site	
S1301	Group I, including:	L&M 29.20 7.69 10.85 0.83 0.07 48.64
	Brush General Painter Hand Taping Hazardous Material Handler Lead-Based Paint Abatement Roll Spray	
S1302	Group II, including:	L&M 30.45 7.69 10.85 0.83 0.07 49.89
	General Drywall Finisher Hand/Spray Texturing Machine/Automatic Taping Wallpaper/Vinyl Hanger	
S1303	Group III, including:	L&M 30.55 7.69 10.85 0.83 0.07 49.99
	Bridge Painter Epoxy Applicator Industrial Coatings Specialist Pot Tender Sandblasting Specialty Painter Structural Steel Painter	

<u> </u>					
Class Code	Classification of Laborers & Mechanics	BHR H&W PEN	TRN	Other Benefits	THR
Painte	rs, Region II (South of N63 latitude)				
*	*See note on last page if remote site				
S1304	Group IV, including:	37.52 7.69 10.41	0.88	L&M 0.07	56.57
	Glazier Storefront/Automatic Door Mechanic			TOM	
S1305	Group V, including:	29.65 7.69 5.02	0.83	L&M 0.07	43.26
	Carpet Installer Floor Coverer Heat Weld/Cove Base Linoleum/Soft Tile Installer				
Piledri	ivers				
*	*See note on last page if remote site				
A1401	Piledriver	37.34 9.78 12.86	0.70	L&M IAF 0.10 0.15	60.93
	Assistant Dive Tender Carpenter/Piledriver Rigger Sheet Stabber Skiff Operator				
A1402	Piledriver-Welder/Toxic Worker	38.34 9.78 12.86	0.70	L&M IAF 0.10 0.15	61.93
A1403	Remotely Operated Vehicle Pilot/Technician	41.65 9.78 12.86	0.70	L&M IAF 0.10 0.15	65.24
	Single Atmosphere Suit, Bell or Submersible Pilot				
<u>A1404</u>	Diver (working) ***See note on last page	81.45 9.78 12.86	0.70	L&M IAF 0.10 0.15	105.04
A1405	Diver (standby) ***See note on last page	41.65 9.78 12.86	0.70	L&M IAF 0.10 0.15	65.24
A1406	Dive Tender ***See note on last page	40.65 9.78 12.86	0.70	L&M IAF 0.10 0.15	64.24
<u>A1407</u>	Welder (American Welding Society, Certified Welding Inspector)	42.90 9.78 12.86	0.70	L&M IAF 0.10 0.15	66.49
Plumb	ers, Region I (North of N63 latitude)				
N1501	Journeyman Pipefitter	40.96 7.40 12.70	1.10	L&M S&L 1.10	63.26

Plumber

Class	
Code Classification of Laborers & Mechanics	BHR H&W PEN TRN Other Benefits THR
Plumbers, Region I (North of N63 latitude)	
N1501 Journeyman Pipefitter	L&M S&L 40.96 7.40 12.70 1.10 1.10 63.26
Welder	
Plumbers, Region II (South of N63 latitude)	
S1501 Journeyman Pipefitter	L&M 39.21 8.67 10.82 1.50 0.20 60.40
Plumber Welder	
Plumbers, Region IIA (1st Judicial District)	
X1501 Journeyman Pipefitter	L&M 37.27 12.47 11.25 2.50 0.24 63.73
Plumber Welder	
Dawar Fauinment Onerstore	

Power Equipment Operators

**See note on last page if remote site

Asphalt Roller: Breakdown, Intermediate, and Finish

Back Filler

A1601 Group I, including:

Barrier Machine (Zipper)

Beltcrete with Power Pack & similar conveyors

Bending Machine

Boat Coxswain

Bulldozer

Cableways, Highlines & Cablecars

Cleaning Machine

Coating Machine

Concrete Hydro Blaster

Cranes (45 tons & under or 150 feet of boom & under (including jib & attachments))

- (a) Hydralifts or Transporters, (all track or truck type)
- (b) Derricks

Crushers

Deck Winches, Double Drum

Ditching or Trenching Machine (16 inch or over)

Drag Scraper, Yarder, and similar types

Wage benefits key: BHR=basic hourly rate; H&W=health and welfare; IAF=industry advancement fund; LEG=legal fund; L&M=labor/management fund; PEN=pension fund; SAF=safety; SUI=supplemental unemployment insurance; S&L=SUI & LEG combined; TRN=training; THR=total hourly rate; VAC=vacation

61.23

L&M

0.10

40.03 9.60 10.50 1.00

Classification of Laborers & Mechanics

BHR H&W PEN TRN Other Benefits THR

Power Equipment Operators

**See note on last page if remote site

L&M

A1601 Group I, including:

40.03 9.60 10.50 1.00 0.10

61.23

Drilling Machines, Core, Cable, Rotary and Exploration

Finishing Machine Operator, Concrete Paving, Laser Screed, Sidewalk,

Curb & Gutter Machine

Helicopters

Hover Craft, Flex Craft, Loadmaster, Air Cushion, All-Terrain Vehicle,

Rollagon, Bargecable, Nodwell, & Snow Cat

Hydro Ax, Feller Buncher & similar

Licensed Line & Grade

Loaders (2 1/2 yards through 5 yards, including all attachments):

- (a) Forklifts (with telescopic boom & swing attachment)
- (b) Front End & Overhead, (2-1/2 yards through 5 yards)
- (c) Loaders, (with forks or pipe clamp)
- (d) Loaders, (elevating belt type, Euclid & similar types)

Mechanic, Welder, Bodyman, Electrical, Camp & Maintenance Engineer

Micro Tunneling Machine

Mixers: Mobile type with hoist combination

Motor Patrol Grader

Mucking Machine: Mole, Tunnel Drill, Horizontal/Directional Drill

Operator and/or Shield Operator on Dredges

Piledriver Engineer, L.B. Foster, Puller or similar paving breaker

Plant Operator (Asphalt & Concrete)

Power Plant, Turbine Operator 200 k.w & over (power plants or

combination of power units over 300 k.w.)

Remote Controlled Equipment

Scraper (through 40 yards)

Service Oiler/Service Engineer

Shot Blast Machine

Shovels, Backhoes, Excavators with all attachments, and Gradealls (3

yards & under)

Sideboom (under 45 tons)

Spreaders, Blaw Knox, Cedarapids, Barber Greene, Slurry Machine

Sub Grader (Gurries, Reclaimer & similar types)

Tack Tractor

Truck Mounted Concrete Pump, Conveyor & Creter

Unlicensed Off-Road Hauler

Wate Kote Machine

L&M 0.10

A1602 Group IA, including:

41.79 9.60 10.50 1.00

62.99

Camera/Tool/Video Operator (Slipline)

Classification of Laborers & Mechanics

BHR H&W PEN TRN Other Benefits THR

Power Equipment Operators

**See note on last page if remote site

L&M

62.99

A1602 Group IA, including:

41.79 9.60 10.50 1.00 0.10

Certified Welder, Electrical Mechanic, Camp Maintenance Engineer,

Mechanic (over 10,000 hours)

Cranes (over 45 tons or 150 feet including jib & attachments)

- (a) Clamshells & Draglines (over 3 yards)
- (b) Tower Cranes

Licensed Water/Waste Water Treatment Operator

Loaders (over 5 yards)

Motor Patrol Grader, Dozer, Grade Tractor, Roto-Mill/Profiler (finish:

when finishing to final grade and/or to hubs, or for asphalt)

Power Plants (1000 k.w. & over)

Quad

Scrapers (over 40 yards)

Screed

Shovels, Backhoes, Excavators with all attachments (over 3 yards)

Sidebooms (over 45 tons)

Slip Form Paver, C.M.I. & similar types

L&M

A1603 Group II, including:

39.26 9.60 10.50 1.00 0.10 60.46

Boiler - Fireman

Cement Hogs & Concrete Pump Operator

Conveyors (except those listed in Group I)

Hoists on Steel Erection, Towermobiles & Air Tuggers

Horizontal/Directional Drill Locator

Licensed Grade Technician

Loaders (i.e., Elevating Grader & Material Transfer Vehicle)

Locomotives, Rod & Geared Engines

Mixers

Screening, Washing Plant

Sideboom (cradling rock drill, regardless of size)

Skidder

Trenching Machines (under 16 inches)

Water/Waste Water Treatment Operator

L&M

A1604 Group III, including:

38.54 9.60 10.50 1.00 0.10

59.74

"A" Frame Trucks, Deck Winches

Bombardier (tack or tow rig)

Boring Machine

Brooms, Power

Bump Cutter

Compressor

Classification of Laborers & Mechanics

BHR H&W PEN TRN Other Benefits THR

Power Equipment Operators

**See note on last page if remote site

L&M

A1604 Group III, including: 38.54 9.60 10.50 1.00 0.10 59.74

Farm Tractor

Forklift, Industrial Type

Gin Truck or Winch Truck (with poles when used for hoisting)

Grade Checker & Stake Hopper

Hoists, Air Tuggers, Elevators

Loaders:

- (a) Elevating-Athey, Barber Greene & similar types
- (b) Forklifts or Lumber Carrier (on construction job sites)
- (c) Forklifts, (with tower)
- (d) Overhead & Front End, (under 2-1/2 yards)

Locomotives: Dinkey (air, steam, gas & electric) Speeders

Mechanics, Light Duty

Oil, Blower Distribution

Posthole Digger, Mechanical

Pot Fireman (power agitated)

Power Plant, Turbine Operator, (under 200 k.w.)

Pumps, Water

Roller (other than Asphalt)

Saws. Concrete

Skid Hustler

Skid Steer (with all attachments)

Straightening Machine

Tow Tractor

L&M

A1605 Group IV, including: 32.33 9.60 10.50 1.00 0.10 53.53

Crane Assistant Engineer/Rig Oiler

Drill Helper

Parts & Equipment Coordinator

Spotter

Steam Cleaner

Swamper (on trenching machines or shovel type equipment)

Roofers

**See note on last page if remote site

L&M A1701 Roofer & Waterproofer 42.95 7.43 2.91 0.81 0.10 0.02 54.22

L&M

A1702 Roofer Material Handler 30.07 7.43 2.91 0.81 0.10 0.02 41.34

Classification of Laborers & Mechanics

BHR H&W PEN TRN Other Benefits THR

Sheet Metal Workers, Region I (North of N63 latitude)

L&M

N1801 Sheet Metal Journeyman

45.68 8.80 10.34 1.32 0.25

66.39

Air Balancing and duct cleaning of HVAC systems

Brazing, soldering or welding of metals

Demolition of sheet metal HVAC systems

Fabrication and installation of exterior wall sheathing, siding, metal

roofing, flashing, decking and architectural sheet metal work

Fabrication and installation of heating, ventilation and air conditioning

ducts and equipment

Fabrication and installation of louvers and hoods

Fabrication and installation of sheet metal lagging

Fabrication and installation of stainless steel commercial or industrial

food service equipment

Manufacture, fabrication assembly, installation and alteration of all

ferrous and nonferrous metal work

Metal lavatory partitions

Preparation of drawings taken from architectural and engineering plans

required for fabrication and erection of sheet metal work

Sheet Metal shelving

Sheet Metal venting, chimneys and breaching

Skylight installation

Sheet Metal Workers, Region II (South of N63 latitude)

L&M

S1801 Sheet Metal Journeyman

40.49 8.80 11.42 1.18 0.33

62.22

Air Balancing and duct cleaning of HVAC systems

Brazing, soldering or welding of metals

Demolition of sheet metal HVAC systems

Fabrication and installation of exterior wall sheathing, siding, metal

roofing, flashing, decking and architectural sheet metal work

Fabrication and installation of heating, ventilation and air conditioning

ducts and equipment

Fabrication and installation of louvers and hoods

Fabrication and installation of sheet metal lagging

Fabrication and installation of stainless steel commercial or industrial

food service equipment

Manufacture, fabrication assembly, installation and alteration of all

ferrous and nonferrous metal work

Metal lavatory partitions

Preparation of drawings taken from architectural and engineering plans

required for fabrication and erection of sheet metal work

Sheet Metal shelving

Sheet Metal venting, chimneys and breaching

Class Code	Classification of Laborers & Mechanics	BHR	H&W	PEN	TRN	Other Benefits	THR
Sheet	Metal Workers, Region II (South of N63 latitude)						
S1801	Sheet Metal Journeyman	40.49	8.80	11.42	1.18	L&M 0.33	62.22
	Skylight installation						
Sprinl	kler Fitters						
<u>A1901</u>	Sprinkler Fitter	43.75	8.52	13.20	0.45	L&M 0.25	66.17
Survey	yors **See note on last page if remote site						
A2001	Chief of Parties	42.31	8.78	9.99	1.25	L&M 0.10	62.43
A2002	Party Chief	40.72	8.78	9.99	1.25	L&M 0.10	60.84
A2003	Line & Grade Technician/Office Technician	40.12	8.78	9.99	1.25	L&M 0.10	60.24
<u>A2004</u>	Associate Party Chief (including Instrument Person & Head Chain Person)	38.00	8.78	9.99	1.25	L&M 0.10	58.12
<u>A2005</u>	Stake Hop/Grademan	35.07	8.78	9.99	1.25	L&M 0.10	55.19
A2006	Chain Person (for crews with more than 2 people)	33.66	8.78	9.99	1.25	L&M 0.10	53.78
	Drivers **See note on last page if remote site						
A2101	Group I, including:	39.09	8.78	9.99	1.25	L&M 0.10	59.21

Air/Sea Traffic Controllers

Ambulance/Fire Truck Driver (EMT certified)

Boat Coxswain

Captains & Pilots (air & water)

Deltas, Commanders, Rollagons, & similar equipment (when pulling

sleds, trailers or similar equipment)

Dump Trucks (including rockbuggy & trucks with pups) over 40 yards up

to & including 60 yards

Helicopter Transporter

Lowboys, including attached trailers & jeeps, up to & including 12 axles

(over 12 axles or 150 tons to be negotiated)

Class	
Code	

Classification of Laborers & Mechanics

BHR H&W PEN TRN Other Benefits THR

Truck Drivers

**See note on last page if remote site

L&M

A2101 Group I, including:

39.09 8.78 9.99 1.25 0.10 59.21

Material Coordinator and Purchasing Agent

Ready-mix (over 12 yards up to & including 15 yards) (over 15 yards to

be negotiated)

Semi with Double Box Mixer

Tireman, Heavy Duty/Fueler

Water Wagon (250 Bbls and above)

L&M 0.10

A2102 Group 1A including:

40.36 8.78 9.99 1.25 60.48

Dump Trucks (including rockbuggy & trucks with pups) over 60 yards up

to & including 100 yards (over 100 yards to be negotiated)

Jeeps (driver under load)

L&M

A2103 Group II, including:

1.25 37.83 8.78 9.99 0.10 57.95

All Deltas, Commanders, Rollagons, & similar equipment

Boom Truck/Knuckle Truck (over 5 tons)

Construction and Material Safety Technician

Dump Trucks (including rockbuggy & trucks with pups) over 20 yards up

to & including 40 yards

Gin Pole Truck, Winch Truck, Wrecker (truck mounted "A" frame

manufactured rating over 5 tons)

Lowboys (including attached trailers & jeeps up to & including 8 axles)

Mechanics

Partsman

Ready-mix (over 7 yards up to & including 12 yards)

Stringing Truck

Super Vac Truck/Cacasco Truck/Heat Stress Truck

Turn-O-Wagon or DW-10 (not self loading)

L&M

A2104 Group III, including:

37.01 8.78 9.99

1.25

0.10

Batch Trucks (8 yards & up)

Boom Truck/Knuckle Truck (up to & including 5 tons)

Dump Trucks (including rockbuggy & trucks with pups) over 10 yards up

to & including 20 yards

Expeditor (electrical & pipefitting materials)

Gin Pole Truck, Winch Truck, Wrecker (truck mounted "A" frame

manufactured rating 5 tons & under)

Greaser - Shop

Oil Distributor Driver

Thermal Plastic Layout Technician

Traffic Control Technician

Wage benefits key: BHR=basic hourly rate; H&W=health and welfare; IAF=industry advancement fund; LEG=legal fund; L&M=labor/management fund; PEN=pension fund; SAF=safety; SUI=supplemental unemployment insurance; S&L=SUI & LEG combined; TRN=training; THR=total hourly rate; VAC=vacation

57.13

Class	
Code	

Classification of Laborers & Mechanics

BHR H&W PEN TRN Other Benefits THR

Truck Drivers

**See note on last page if remote site

L&M

A2104 Group III, including:

37.01 8.78 9.99 1.25 0.10

Trucks/Jeeps (push or pull)

L&M

57.13

56.55

A2105 Group IV, including:

36.43 8.78 9.99 1.25 0.10

Air Cushion or similar type vehicle

All Terrain Vehicle

Buggymobile

Bull Lift & Fork Lift, Fork Lift with Power Boom & Swing Attachment

(over 5 tons)

Bus Operator (over 30 passengers)

Combination Truck-Fuel & Grease

Compactor (when pulled by rubber tired equipment)

Dump Trucks (including Rockbuggy & trucks with pups up to &

including 10 yards)

Dumpster

Expeditor (general)

Fire Truck/Ambulance Driver

Flat Beds, Dual Rear Axle

Foam Distributor Truck Dual Axle

Front End Loader with Fork

Grease Truck

Hydro Seeder, Dual Axle

Hyster Operators (handling bulk aggregate)

Loadmaster (air & water operations)

Lumber Carrier

Ready-mix, (up to & including 7 yards)

Rigger (air/water/oilfield)

Semi or Truck & Trailer

Tireman, Light Duty

Track Truck Equipment

Vacuum Truck, Truck Vacuum Sweeper

Warehouseperson

Water Truck (Below 250 Bbls)

Water Truck, Dual Axle

Water Wagon, Semi

L&M 0.10

55.79

35.67 8.78 9.99 1.25

Batch Truck (up to & including 7 yards)

Buffer Truck

A2106 Group V, including:

Bull Lifts & Fork Lifts, Fork Lifts with Power Boom & Swing

Attachments (up to & including 5 tons)

Classification of Laborers & Mechanics

BHR H&W PEN TRN Other Benefits THR

Truck Drivers

**See note on last page if remote site

L&M

A2106 Group V, including:

35.67 8.78 9.99 1.25 0.10

55.79

Bus Operator (up to 30 passengers)

Farm Type Rubber Tired Tractor (when material handling or pulling

wagons on a construction project)

Flat Beds, Single Rear Axle

Foam Distributor Truck Single Axle

Fuel Handler (station/bulk attendant)

Gear/Supply Truck

Gravel Spreader Box Operator on Truck

Hydro Seeders, Single axle

Pickups (pilot cars & all light-duty vehicles)

Rigger/Swamper

Tack Truck

Team Drivers (horses, mules, & similar equipment)

Tunnel Workers, Laborers (The Alaska areas north of N63 latitude and east of W138 longitude)

**See note on last page if remote site

L&M LEG

N2201 Group I, including:

32.77 7.53 15.95 1.20 0.20 0.15 57.80

33.87 7.53 15.95 1.20

Brakeman

Mucker

Nipper

Storm Water Pollution Protection Plan Worker (SWPPP Worker -

erosion and sediment control Laborer)

Topman & Bull Gang

Tunnel Track Laborer

L&M LEG

0.15

58.90

0.20

N2202 Group II, including:

Burning & Cutting Torch

Certified Erosion Sediment Control Lead (CESCL Laborer)

Concrete Laborer

Jackhammer

Laser Instrument Operator

Nozzlemen, Pumpcrete or Shotcrete

Pipelayer Helper

L&M LEG

N2203 Group III, including: 34.86 7.53 15.95 1.20 0.20 0.15 59.89

Miner

Retimberman

Classification of Laborers & Mechanics

BHR H&W PEN TRN Other Benefits THR

Tunnel Workers, Laborers (The Alaska areas north of N63 latitude and east of W138 longitude)

**See note on last page if remote site

L&M LEG

N2204 Group IIIA, including:

38.47 7.53 15.95 1.20 0.20 0.15 63.50

Asphalt Raker, Asphalt Belly Dump Lay Down

Drill Doctor (in the field)

Driller (including, but not limited to wagon drills, air-track drills,

hydraulic drills)

Licensed Powderman

Pioneer Drilling & Drilling Off Tugger (all type drills)

Pipelayer

Storm Water Pollution Protection Plan Specialist (SWPPP Specialist)

L&M LEG

N2206 Group IIIB, including:

39.38 7.53 15.95 1.20 0.20 0.15 64.41

Federally Licensed Powderman (Responsible Person in Charge)

Grade Checking (setting or transferring of grade marks, line and grade,

Stake Hopper)

Tunnel Workers, Laborers (The area that is south of N63 latitude and west of W138 longitude)

**See note on last page if remote site

L&M LEG

S2201 Group I, including:

32.77 7.53 15.95 1.20 0.20 0.15 57.80

Brakeman

Mucker

Nipper

Storm Water Pollution Protection Plan Worker (SWPPP Worker -

erosion and sediment control Laborer)

Topman & Bull Gang

Tunnel Track Laborer

L&M LEG

S2202 Group II, including:

33.87 7.53 15.95 1.20 0.20 0.15 58.90

Burning & Cutting Torch

Certified Erosion Sediment Control Lead (CESCL Laborer)

Concrete Laborer

Jackhammer

Laser Instrument Operator

Nozzlemen, Pumpcrete or Shotcrete

Pipelayer Helper

L&M LEG

S2203 Group III, including:

34.86 7.53 15.95 1.20 0.20 0.15 59.89

Miner

Retimberman

Class
Code

Classification of Laborers & Mechanics

BHR H&W PEN TRN Other Benefits THR

Tunnel Workers, Laborers (The area that is south of N63 latitude and west of W138 longitude)

**See note on last page if remote site

L&M LEG S2204 Group IIIA, including: 38.47 7.53 15.95 1.20 0.20 0.15 63.50

Asphalt Raker, Asphalt Belly Dump Lay Down

Drill Doctor (in the field)

Driller (including, but not limited to wagon drills, air-track drills,

hydraulic drills)

Licensed Powderman

Pioneer Drilling & Drilling Off Tugger (all type drills)

Pipelayer

Storm Water Pollution Protection Plan Specialist (SWPPP Specialist)

S2206 Group IIIB, including: 39.38 7.53 15.95 1.20 0.20 0.15 64.41

Federally Licensed Powderman (Responsible Person in Charge)

Grade Checking (setting or transferring of grade marks, line and grade,

Stake Hopper)

Tunnel Workers, Power Equipment Operators

**See note on last page if remote site

	L&M
A2207 Group I	44.03 9.60 10.50 1.00 0.10 65.23
	L&M
A2208 Group IA	45.97 9.60 10.50 1.00 0.10 67.17
	L&M
A2209 Group II	43.19 9.60 10.50 1.00 0.10 64.39
	L&M
A2210 Group III	42.39 9.60 10.50 1.00 0.10 63.59
	L&M
A2211 Group IV	35.56 9.60 10.50 1.00 0.10 56.76

^{*} A remote site is isolated and relatively distant from the amenities of civilization, and usually far from the employee's home. As a condition of employment, the workers must eat, sleep, and socialize at the worksite and remain there for extended periods.

^{**} This classification must receive board and lodging under certain conditions. A per diem option of \$75 is an alternative to providing meals and lodging. See Page v for an explanation.

^{***} Work in combination of classifications: Employees working in any combination of classifications within the diving crew (working diver, standby diver, and tender) in a shift are paid in the classification with the highest rate for a minimum of 8 hours per shift.

STATE OF ALASKA DEPARTMENT OF LABOR & WORKFORCE DEVELOPMENT ALASKA EMPLOYMENT PREFERENCE INFORMATION

By authority of <u>A.S. 36.10.150</u> and <u>8 AAC 30.064</u>, the Commissioner of Labor and Workforce Development has determined the State of Alaska to be a Zone of Underemployment. A Zone of Underemployment requires that Alaska residents who are eligible under <u>AS 36.10.140</u> be given a minimum of 90 percent employment preference on public works contracts throughout the state in certain job classifications. **This 90 percent Alaska resident hiring preference applies on a project-by-project, craft-by-craft or occupational basis and must be met each workweek by each contractor/subcontractor in each of the following classifications:**

Boilermakers	Electricians	Laborers	Roofers
Bricklayers	Engineers and Architects	Mechanics	Sheet Metal Workers
Carpenters	Equipment Operators	Millwrights	Surveyors
Cement Masons	Foremen & Supervisors	Painters	Truck Drivers
Culinary Workers	Insulation Workers	Piledriving Occupations	Tug Boat Workers
	Ironworkers	Plumbers & Pipefitters	Welders

This determination became effective July 1, 2015, and remains in effect through June 30, 2017. This determination will be applied to projects with a bid submission deadline on or after July 1, 2015 and to projects previously covered by the 2013 Alaska employment preference determination. This will afford contractors an opportunity to consider the impacts of Alaska resident hire in their bids.

The first person on a certified payroll in any classification is called the "first worker" and is not required to be an Alaskan resident. However, once the contractor adds any more workers in the classification, then all workers in the classification are counted, and the 90 percent calculation is applied to compute the number of required Alaskans to be in compliance. To compute the number of Alaskan residents required in a workweek in a particular classification, multiply the total number of workers in the classification by 90 percent. The result is then rounded down to the nearest whole number to determine the number of Alaskans that must be employed in that classification.

If a worker works in more than one classification during a week, the classification in which they spent the most time would be counted for employment preference purposes. If the time is split evenly between two classifications, the worker is counted in both classifications.

If you have difficulty meeting the 90 percent requirement, an approved waiver must be obtained <u>before</u> a non-Alaska resident is hired who would put the contractor/subcontractor out of compliance (<u>8 AAC 30.081 (e) (f)</u>). The waiver process requires proof of an adequate search for qualified Alaskan workers. Qualified Alaska residents identified through the search must be hired before waivers for non-resident workers may be granted. To apply for a waiver, contact the nearest Wage and Hour Office for instructions.

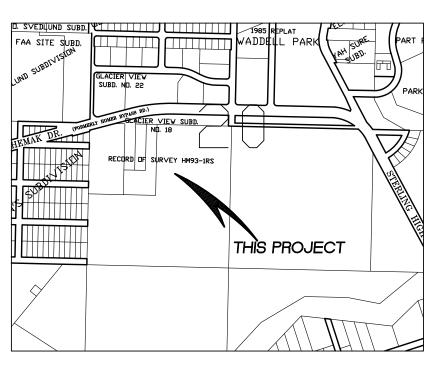
Here is an example to apply the 90 percent requirement to four boilermaker workers. Multiply four workers by 90% and drop the fraction (.90 X 4 = 3.6 - .6 = 3). The remaining number is the number of Alaskan resident boilermakers required to be in compliance in that particular classification for that week.

The penalties for being out of compliance are serious. AS 36.10.100 (a) states "A contractor who violates a provision of this chapter shall have deducted from amounts due to the contractor under the contract the prevailing wages which should have been paid to a displaced resident and these amounts shall be retained by the contracting agency." If a contractor/subcontractor is found to be out of compliance, penalties accumulate until they come into compliance.

Contractors are responsible for determining residency status. If you have difficulty determining whether a worker is an Alaska resident, you should contact the nearest Wage and Hour Office. Contact Wage and Hour in Anchorage at (907) 269-4900, in Fairbanks at (907) 451-2886, or in Juneau at (907) 465-4842.

CITY OF HOMER PUBLIC WORKS EQUIPMENT STORAGE BUILDING

INDEX TO DRAWINGS



<u>DRAWING</u>	<u>SHEET</u>
TITLE SHEET AND LOCATION MAP	1
STRUCTURAL NOTES	2
SITE PLAN	3
PILE LAYOUT PLAN	4
FLOOR PLAN	5
ROOF FRAMING PLAN	6
TYPICAL TRANSVERSE SECTION	7
SECTION AT SHEARWALL	8
LONGITUDINAL SECTION AT SHEARWALL	9
BUILDING ELEVATIONS	10
DETAILS	11
DETAILS	12
DETAILS	13

VICINITY MAP





NELSON ENGINEERING PC
CONSULTING ENGINEERS—STRUCTURAL/CIVIL
155 BIDARKA ST
KENAI, ALASKA 99611
(907) 283—3583

DETAILS GENERAL NOTES

- 1.) LOCATION OF UNDERGROUND UTILITIES ARE APPROXIMATE. ACTUAL DEPTH, NUMBER AND LOCATION UNKNOWN. BURIED UTILITIES OTHER THAN THOSE SHOWN ON THE PLANS MAY BE PRESENT. THE CONTRACTOR SHALL BE RESPONSIBLE FOR LOCATION AND IDENTIFYING ALL UTILITIES. CALL FOR LOCATES PRIOR TO EXCAVATION.
- 2.) THE FOLLOWING ALASKA STATUTES APPLY TO WORK NEAR OVERHEAD ELECTRIC LINES:

AS 18.60.670 (1)

PLACEMENT OF AN TYPE OF TOOL, EQUIPMENT, MACHINERY OR MATERIAL THAT IS CAPABLE OF LATERAL, VERTICAL OR SWINGING MOTION, WITHIN 10' OF ENERGIZED LINES IN NOT ALLOWED.

AS 18.60.670 (2)

MINIMUM 10' CLEARANCE FROM BUILDINGS, APPARATUS, MACHINERY, MATERIALS, ETC.

AS 18.60.680

ANY WORK WITHIN MINIMUM DISTANCE STATED ABOVE SHALL REQUIRE CONTACT WITH HEA TO INSTALL TEMPORARY MECHANICAL BARRIERS, TEMPORARY DE-ENERGIZATION AND GROUNDING, OR TEMPORARY RAISING OF CONDUCTORS.

3.) ALL WORK SHALL CONFORM TO CITY OF HOMER STANDARD SPECIFICATIONS.

*NOTE: ALL BAYS ARE OPEN ON ONE SIDE

2009 IBC CODE DATA

S-2

V-B

LEGAL DESCRIPTION: KENAI PENINSULA BOROUGH PARCEL # 17714016

1 STORY - 13.500SF

1 STORY - 2400SF

1 EXIT REQUIRED*

OCCUPANCY GROUP

CONSTRUCTION TYPE

ALLOWABLE AREA

OCCUPANT LOAD

ACTUAL AREA

PROJECT NO 1523

DRAWN BY WJN, CM CHECKED BY:

DATE: 06/15/2015 SCALES: NOTED

SHEET **S2**

GENERAL

ALL MATERIALS AND CONSTRUCTION SHALL CONFORM TO REQUIREMENTS OF THE INTERNATIONAL CODE COUNCIL INTERNATIONAL BUILDING CODE (IBC) 2009 EDITION. WHERE EXPLICIT DETAILS ARE NOT SHOWN OR DESCRIBED. THE MINIMUM REQUIREMENTS OF THE ABOVE CODE SHALL APPLY, UNLESS OTHERWISE NOTED, ALL CODES STANDARDS AND OTHER PUBLICATIONS CITED SHALL REFER TO THE LATEST EDITION.

PROJECT IS LOCATED IN HOMER, ALASKA

DESIGN LOADS

IN ADDITION TO DEAD LOADS, THE FOLLOWING LIVE LOADS WERE

ROOF: 50 P.S.F. (SNOW-2 MONTH DURATION) PLUS DRIFTING WIND: 120 MPH, EXPOSURE D SEISMIC: Ss=1.5, S1=0.5, SITE CLASS D.

LATERAL LOADS ARE RESISTED BY WOOD SHEAR WALLS AND

SITE WORK

PREPARATION OF A SAFE AND SUITABLE BUILDING SITE SHALL BE COMPLETED PRIOR TO CONSTRUCTION OF FOUNDATIONS AND SLABS NO SITE INVESTIGATION OR SOILS BORINGS WERE PERFORMED BY THE ENGINEER. THE FOUNDATION DESIGN IS BASED ON THE ASSUMPTION THAT SOILS BENEATH THE FOUNDATION ARE WELL DRAINED NON FROST SUSCEPTIBLE SAND OR GRAVEL WITH LOAD CAPACITIES IN ACCORDANCE WITH IBC TABLE 1804.2 ALLOWABLE BEARING CAPACITY OF 2000 PSF WAS USED FOR DESIGN.

SITE PREP FOR FOUNDATIONS

BUILDING WILL BE CONSTRUCTED ON AN EXISTING GRAVEL FILL PAD. GRADE PAD SMOOTH AND TO DRAIN AWAY FROM BUILDING INTERIOR PRIOR TO PLACING HELICAL PILE FOUNDATIONS.

HELICAL PILE FOUNDATIONS

HELICAL PILE FOUNDATIONS
A.1 BEARING PILE PERFORMANCE REQUIREMENTS:
1. DRIVE PILES TO MINIMUM DEPTHS INDICATED.
2. MINIMUM ULTIMATE PILE BEARING CAPACITY: 30,000 POUNDS:
3. MINIMUM ALLOWABLE PILE BEARING CAPACITY: 15,000 POUNDS
4. MINIMUM ALLOWABLE PILE TENSION CAPACITY: 15,000 LBS,INCLUDING

A.2 WIND PILE PERFORMANCE REQUIREMENTS:

1. DRIVE PILES TO MINIMUM DEPTHS INDICATED.

2. MINIMUM ULTIMATE PILE BEARING CAPACITY: 5,000 POUNDS:

3. MINIMUM ALLOWABLE PILE BEARING CAPACITY: 2,500 POUNDS

4. MINIMUM ALLOWABLE PILE TENSION CAPACITY: 2,500 LBS,INCLUDING

B. PROVIDE PILE DRIVING RECORDS INCLUDING:
1. SIZE, LENGTH, AND LOCATIONS OF PILES.
2. SEQUENCE OF DRIVING.
3. INSTALLATION TORQUE REQUIRED AND TORQUE CORRELATION FACTOR (Kt) FOR THE PILE

4. IDENTIFY DRIVING CONDITIONS FOR EACH PILE INCLUDING OBSTRUCTIONS OR OTHER ANOMALIES.
5. FINAL PILE TIP AND TOP ELEVATIONS

C. PROVIDE STEEL MILL CERTIFICATIONS FOR COMPLIANCE, AND TEST

D. PILES AND PILE CAP MATERIAL:

1. TECHNO METAL POST— P3 HELICAL PILE WITH 3½"SCHEDULE 40 PIPE SHAFT AND \$\frac{1}{2}\tau\$ FILCH PIS HELD \$\frac{1}{2}\tau\$ CHILDULE \$40\$ PIPE SHAFT AND \$\frac{1}{2}\tau\$ FILICK PLATE. HELIX SHALL BE AS REQUIRED TO ACHIEVE SPECIFIED LOAD CAPACITY. ALL HELICAL PIERS SHALL BE PROVIDED WITH A \$\frac{1}{2}\tau\$ LOW X 1.0° THICK POLYETHYLENE FROST PROTECTION SLEEVE, PROVIDE SUBBITTAL TO ENGINEER FOR APPROVAL PRIOR TO SUBSTITUTION.

APPROVAL PRIOR TO SUBSTITUTION.

2. LEAD AND EXTENSION SHAFT SHALL BE ASTM A 500 GRADE C PIPE,

46 KSI MINIMUM YIELD. LEAD AND EXTENSION SHAFTS SHALL BE

FURNISHED IN 7' OR 10'-6" LENGTHS. EXTENSION SHAFT SHALL BE CONNECTED TO LEAD SHAFT WITH 4" OD x.226" WALL x 3 $\frac{1}{2}$ " LONG WELDED OR BOLTED COUPLER. COUPLERS SHALL BE FASTENED WITH $\frac{1}{2}$ " CONTINUOUS FILLET WELD AT TOP AND BOTTOM OF COUPLER OR

\$\frac{2}{2}\$* DIA MACINE BOLTS AND BOTTOM OF COUPLER OR WITH (2) \$\frac{3}{2}*\$ DIA MACINE BOLTS AND NUTS.

3. HELICÂL PLATE: THICK ASTM A36 HOT ROLLED STEEL PLATE.

4. SUPPORTING PLATE: ASTM A36 HOT ROLLED STEEL PLATE.

5. HOT DIPPED CALVANIZED AFTER FABRICATION: PER ASTM A−153.

6. WELDING: AMERICAN WELDING SOCIETY 0.1.1 E70 ELECTRODES. CSA STANDARD W47.1. COAT FIELD WELDS WITH BRUSH APPLIED ZINC

1. COAL MACT.**

RICH PAINT FASTENERS: ALL BOLTS SHALL BE ASTM A 325, HOT DIPPED GALVANIZED.

J. LYANIATION FROM VERTICAL: 1 IN 200.
2. TOP CUT OFF ELEVATION: MAXIMUM 0.125 INCH.
3. HORIZONTAL LOCATION: MAXIMUM 1.0 INCH.

UNACCEPTABLE PILES:
 1. PILES THAT FAIL TESTS, ARE PLACED OUT OF POSITION, BELOW CUTOFF ELEVATION, DAMAGED, OR THAT DO NOT MEET THE MINIMUM BEARING CAPACITY REQUIREMENT.
 2. PROVIDE ADDITIONAL PILES OR REPLACE PILES TO CONFORM TO SPECIFIED REQUIREMENTS.

SAWN LUMBER AND TIMBER

LUMBER SHALL CONFORM TO THE CLASSIFICATION DEFINITION AND GRADING REQUIREMENTS OF IBC CHAPTER 23 WITH ALLOWABLE UNIT STRESSES AS GIVEN IN THE AMERICAN FOREST & PAPER ASSOCIATION 'NATIONAL DESIGN SPECIFICATION 2001 SUPPLEMENT' TABLE 4A. LUMBER SHALL BE GRADE MARKED BY THE WEST COAST LUMBER INSPECTION BUREAU /WESTERN WOOD PRODUCTS ASSOCIATION.

SPECIES 4 X AND LARGER DOUGLAS FIR #2 EXCEPT WHERE DF#1 NOTED ON DRAWINGS WALL GIRTS HEM FIR #2 HEM FIR #2 ALL OTHER LUMBER

ALL LUMBER SHALL BE FASTENED IN CONFORMANCE WITH TABLE 2304.9.1 OF THE IBC, UNLESS NOTED OTHERWISE. FASTENERS SHALL BE GALVANIZED UNLESS OTHERWISE NOTED. FASTEN ALL JOIST BLOCKING TO PLATES WITH (4) 16D MINIMUM AND FASTEN ALL WALL PLATES TO WOOD FLOORS WITH 16D AT 6" ON CENTER TYPICAL. DOUBLE TOP PLATES SHALL OVERLAP 10' - 0" MINIMUM AND SHALL BE SPLICED TOGETHER WITH 16D NAILS AT 6" ON CENTER MINIMUM UNLESS NOTED OTHERWISE

PROVIDE JOIST/BEAM HANGERS WITH LOAD CAPACITY EQUAL TO SUPPORTED MEMBER SHEAR LOAD CAPACITY FOR ALL MEMBERS NOT OTHERWISE PROVIDED WITH DIRECT BEARING SUPPORT. PROVIDE A MINIMUM OF (2) KING STUDS AND (2) CRIPPLE STUDS FOR ALL BEARING WALL HEADERS. PROVIDE A MINIMUM OF (1)KING STUD AND (1) CRIPPLE STUD AT NON-BEARING WALL HEADERS. PROVIDE SOLID BLOCKING SUPPORT FOR BEAMS AND HEADERS CONTINUOUS DOWN TO FOUNDATIONS. MINIMUM HEADER OVER OPENINGS IN BEARING WALLS SHALL BE 4X12 DF#1 UNLESS NOTED OTHERWISE. MINIMUM HEADER IN NON-BEARING INTERIOR PARTITION WALLS SHALL BE A SINGLE 2X8.

BOLT HEADS AND NUTS BEARING AGAINST WOOD TO BE PROVIDED WITH FLAT WASHERS. SOLID BLOCKING OF NOT LESS THAN 2 NOMINAL THICKNESS SHALL BE PROVIDED AT ENDS AND AT ALL SUPPORTS OF JOISTS AND RAFTERS, UNLESS SHOWN OTHERWISE BEAM AND JOIST HANGERS SHALL HAVE A CAPACITY EQUAL TO THE SHEAR STRENGTH OF THE BEAM OR JOIST WHICH IT IS SUPPORTING, UNLESS NOTED OTHERWISE. ALL METAL FRAMING ANCHORS AND HANGERS SHOWN ON DRAWINGS SHALL BE "STRONG TIE CONNECTORS" AS MANUFACTURED BY SIMPSON COMPANY OR APPROVED EQUAL. ALL SIMPSON CONNECTORS IN CONTACT WITH PRESSURE TREATED WOOD SHALL BE TYPE 304 OR TPYE 316 STAINLESS STEEL.

PRESSURE TREATED WOOD

ALL WOOD INDICATED AS PRESSURE TREATED, (PT) SHALL BE PRESSURE TREATED (PT) IN ACCORDANCE THE AMERICAN WOOD PRESERVER'S ASSOCIÀTION STANDARD U1-02. THE PRESERVATIVE SHALL BE ALKALINE COPPER QUAT (ACQ). ALL WOOD SHLL BE TREATED TO A RETENTION OF 0.60 PCF AS REQUIRED FOR 'GROUND CONTACT' ALL PRESSURE TREATED WOOD SHALL BE APPROPRIATELY MARKED ATTESTING TO COMPLIANCE WITH THESE REQUIREMENTS. LUMBER SHALL BE DRIED AFTER TREATMENT TO A MOISTURE CONTENT OF 19% OR LESS. ALL BOLTS, NAILS AND SIMPSON
CONNECTORS IN CONTACT WITH PRESSURE TREATED WOOD BELOW
GRADE SHALL BE TYPE 304 OR TYPE 316 STAINLESS STEEL.

GLUED LAMINATED STRUCTURAL UNITS MATERIALS, MANUFACTURE, AND QUALITY CONTROL OF GLUED LAMINATED STRUCTURAL UNITS (GLULAM) SHALL CONFORM TO IBC CHAPTER 23 WITH ALLOWABLE STRESSES AS DEFINED IN AMERICAN FOREST & PAPER ASSOCIATION 'NATIONAL DESIGN SPECIFICATION 2001 SUPPLEMENT', TABLE 5A, AND SHALL BE DOUGLAS FIR, COMBINATION 24F-V8, DF/DF. GLUE LAMINATED STRUCTURAL UNITS SHALL BE GRADE MARKED BY THE AMERICAN INSTITUTE OF TIMBER

ALL PLYWOOD SHALL CONFORM TO LIBC STANDARD 23-2 AND SHALL BE AMERICAN PLYWOOD ASSOCIATION GRADE TRADE MARKED. PLYWOOD SHALL BE GROUP I OR GROUP II DOUGLAS FIR. ALL PANELS SHALL BE NOMINAL 4' X 8' PANELS. UTILIZE FULL SHEETS WHEREVER POSSIBLE, LAY FACE GRAIN OF ROOF AND FLOOR SHEATHING PANELS PERPENDICULAR TO JOISTS AND WITH PANEL CONTINUOUS OVER THREE OR MORE SPANS. STAGGER END JOINTS OF SUCCESSIVE COURSES 4' - 0". WALL SHEATHING SHALL BE INSTALLED WITH THE FACE GRAIN PARALLEL TO STUDS, (LONG DIMENSION VERTICAL).

ROOF SHEATHING: SHALL BE 5/8" THICK GRADE APA 40/20 SPAN RATED PLYWOOD WITH EXTERIOR GLUE. ROOF SHEATHING SHALL BE FASTENED TO END SUPPORTS WITH 10D GALVANIZED NAILS (0.148"X3") AT 6" O/C. AT BLOCKED DIAPHRAGM LOCATIONS, FASTEN PLYWOOD TO FRAMING AT ALL PANEL EDGES WITH 10D GALVANIZED NAILS @ 4" O/C. AT ALL LOCATIONS, FASTEN PLYWOOD TO INTERMEDIATE SUPPORTS WITH 10D GALVANIZED NAILS AT 12 INCHES ON CENTER, PROVIDE 2X4 BLOCKING ALONG ALL PANEL EDGES WHERE SHOWN ON THE DRAWINGS. FASTEN ROOF SHEATHING TO BLOCKING OVER EXTERIOR WALLS WITH 10D GALVANIZED NAILS

WALL SHEATHING: EXCEPT WHERE NOTED OTHERWISE, WALL SHEATHING SHALL BE 15/32" THICK STRUCTURAL 1 PLYWOOD WITH EXTERIOR GLUE AND SHALL BE FASTENED TO FRAMING WITH 8D (0.131"X2.5" COMMON, 0.113"X2.5" GALVANIZED BOX) GALV NAILS @ 3" O.C ALONG PANEL EDGES AND 8D GALV NAILS @ 12" O/C ALONG INTERMEDIATE FRAMING. WALL SHEATHING SHALL BE BLOCKED AT ALL EDGES WITH NOMINAL 2" SOLID BLOCKING.

PLYWOOD SIDING: EXCEPT WHERE NOTED OTHERWISE, WALL SIDING SHALL BE 5/8" THICK APA 303 SIDING, DOUGLAS FIR, TEXTURE 1-11 WITH GROOVES 8 INCHES ON CENTER. SIDING SHALL BE FASTENED TO FRAMING WITH 8D (0.131"X2.5" COMMON, 0.113"X2.5" GALVANIZED BOX) GALV NAILS @ 6" O.C ALONG PANEL EDGES AND 8D GALV NAILS @ 12" O/C ALONG INTERMEDIATE FRAMING. SIDING SHALL BE BLOCKED AT ALL EDGES WITH NOMINAL 2" SOLID BLOCKING, OWNER WILL PAINT,

STRUCTURAL STEEL AND CONNECTORS STRUCTURAL STEEL SHALL CONFORM TO IBC CHAPTER22, FOR ASTM SPECIFICATION A-36, FY = 36 K.S.I. EXCEPT WHERE NOTED OTHERWISE. STEEL W—SHAPES SHALL CONFORM TO ASTM A992 FY = 50 KSI. STEEL TUBING (TS) SHALL CONFORM TO ASTM A500, GRADE B, FY = 46 K.S.I. DESIGN, FABRICATION AND ERECTION SHALL BE IN ACCORDANCE WITH THE IBC CHAPTER 22, DIVISION IX, ALLOWABLE STRESS DESIGN. MACHINE BOLTS (MB) SHALL CONFORM TO ASTM 307 UNLESS NOTED OTHERWISE AND SHALL BE PROVIDED WITH STANDARD HEX HEAD NUTS. AND WASHERS CONFORMING TO TABLE

TABLE 2							
BOLT	NUT			WASHE		₹	
A307					TYPE	1	
A325	A563	GR.	C	F436	TYPE	1	
A490	A563	GR.	DH	F436	TYPE	1	

TO ASTM A563, GRADE A AND HARDENED STEEL CIRCULAR WASHERS CONFORMING TO ASTM F436. ALL WELDING SHALL CONFORM TO AMERICAN WELDING SOCIETY D1.1. WELD ALL FAYING SUREFACES WITH CONTINUOUS 3/16" FILLET WELD (MINIMUM) UNLESS OTHERWISE NOTED. ELECTRODES SHALL BE A.W.S. E-70. ANCHOR ALL COLUMNS WITH MINIMUM (4) 3/4" X 10" ANCHOR BOLTS UNLESS SHOWN OTHERWISE. PROVIDE ADEQUATE LATERAL BRACING FOR STRUCTURE DURING CONSTRUCTION.

STEEL ROOFING PANELS OVERLAP SEAM: ROOF PANELS SHALL BE 29 GAUGE CORRUGATED STEEL, 36' COVERAGE WITH 5/8" HIGH TRAPEZOIDAL RIDGES AT 9" O PANELS SHALL HAVE A MINIMUM SECTION PROPOERTIES AS FOLLOWS: TOP COMPRESSION Ixx=.0067 IN^4/FT, Sxx =.0134 IN^3/FT, BOTTOM IN COMPRESSION IXX=.0053 IN^4/FT, SXX=.0137 IN^3/FT.
MINIMUM STEEL YEILD STRENGTH SHALL BE 80 KSI. PANELS SHALL
HAVE A KYNAR 500 FACTORY APPLIED FINISH. PANELS SHALL BE CONNECTED TO EACH SUPPORTING MEMBER WITH #12-14X1 1/4" SELF DRILLING 'TEKS' SCREW IN EACH VALLEY, 5 PER PANEL, AND #1/4-14X7/8" STITCH SCREWS AT 12" O/C ALONG PANEL EDGES. SPECIFIED PANELS ARE' METAL SALES CLASSIC RIB' CONFORMING TO IBC CLASS A. UL 790

ASPHALT ROOF SHINGLES:

ROOF SHINGLES SHALL BE STANDAR 3 TAB, 235 LB /100SF 'MALARKEY LEGACY' OR APPROVED FOUAL INSTALL PER MANUFACTURER' WRITTEN 'SHINGLE NSTALLATION INSTRUCTIONS.' ORIENTED STRAND BOARD (OSB)

ALL ORIENTED STRAND BOARD SHALL CONFORM TO UBC STANDARD 23-3 AND SHALL BE AMERICAN PLYWOOD ASSOCIATION GRADE TRADE MARKED. ALL PANELS SHALL BE NOMINAL 4'X 8' PANELS UTILIZE FULL SHEETS WHEREVER POSSIBLE. LAY STRENGTH AXIS OF ROOF AND FLOOR SHEATHING PANELS PERPENDICULAR TO SUPPORTS AND WITH PANEL CONTINUOUS OVER THREE OR MORE SPANS. STAGGER END JOINTS OF SUCCESSIVE COURSES 4'

OSB ROOF SHEATHING: SHALL BE 5/8" PANELS WITH EXTERIOR GLUE AND SHALL BEAR A PANEL IDENTIFICATION INDEX OF 40/20. ROOF SHEATHING SHALL BE FASTENED TO SUPPORTS WITH 10D GALVANIZED NAILS SPACED AT 6" O/C ALONG PANEL EDGES AND 12 INCHES ON CENTER AT INTERMEDIATE FRAMING. PROVIDE 2X BLOCKING ALONG ALL PANEL EDGES WHERE SHOWN ON THE DRAWINGS. FASTEN ROOF SHEATHING TO BLOCKING OVER SHEAR WALLS AND EXTERIOR WALLS WITH 10D GALVANIZED NAILS AT 3"

OSB WALL SHEATHING: SHALL BE 7/16" PANELS WITH EXTERIOR GLUE. UNLESS NOTED OTHERWISE ON THE DRAWINGS, WALL SHEATHING SHALL BE FASTENED TO FRAMING WITH 8D GALVANIZED NAILS 3" O/C ALONG PANEL EDGES AND 12" O/C ALONG INTERMEDIATE SUPPORTS. WALL SHEATHING SHALL BE BLOCKED AT ALL EDGES WITH NOMINAL 2" SOLID BLOCKING.

MANUFACTURED WOOD JOISTS

FABRICATED WOOD JOISTS SHALL BE OF THE SIZE INDICATED ON THE DRAWINGS AND AS MANUFACTURED BY BOISE CASCADE OR APPROVED EQUAL. FOLLOW MANUFACTURER'S RECOMMENDATIONS FOR INSTALLATION, HANDLING AND ERECTION OF FLOOR JOISTS. PROVIDE MEB STIFFENERS PER MANUFACTURER'S RECOMMENDATIONS AND ON BOTH SIDES OF WEBS WHERE JOISTS ARE SUPPORTED BY JOIST HANGERS. PROVIDE BLOCKING PANELS AT SUPPORTS AND ENDS OF JOISTS. PROVIDE FULL THICKNESS BACKER PLATE BETWEEN DOUBLE JOISTS WHERE JOIST IS FRAMED PERPENDICULAR INTO A DOUBLE JOIST. PROVIDE SOLID RIM JOISTS AROUND FULL PERIMETER OF FLOOR SYSTEM. UNLESS NOTED OTHERWISE ON THE DRAWINGS PROVIDE LAMINATED VENEER LUMBER HEADERS, WITH DEPTH FOLIAL PROVIDE LAMINATED VENEER LUMBER HEADERS, WITH DEPTH EQUAL TO JOIST DEPTH, AT ALL OPENINGS IN FLOOR AND ROOF SYSTEMS. UNLESS NOTED OTHERWISE, PROVIDE FACE MOUNT JOIST HANGERS WITH CAPACITY EQUAL TO THE FULL SHEAR CAPACITY OF THE JOIST AT ALL JOISTS WHERE JOIST IS NOT SUPPORTED BY DIRECT

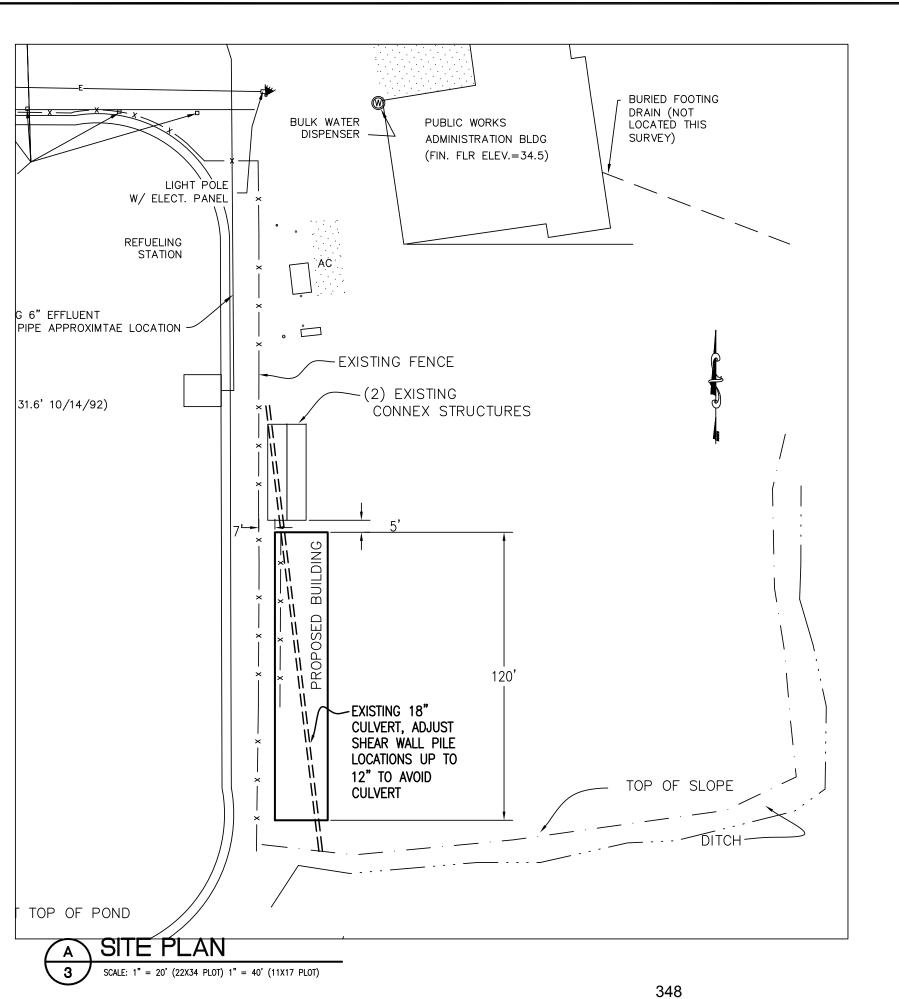
WINDOW PANFLS:

'SUNTUF' CLEAR POLYCARBONATE PANELS NOMINAL 26" WIDTH

STRUCTURAL NOTES

HORIZ. NOTED VERT. NOTED

2 of 13







CONSULTING ENGINEERS
STRUCTURAL/CIVIL
155 BIDARKA ST
KENAI, AK 99611
TEL. (907) 283 - 3583



PUBLIC WORKS STORAGE SHELTER
CITY OF HOMER

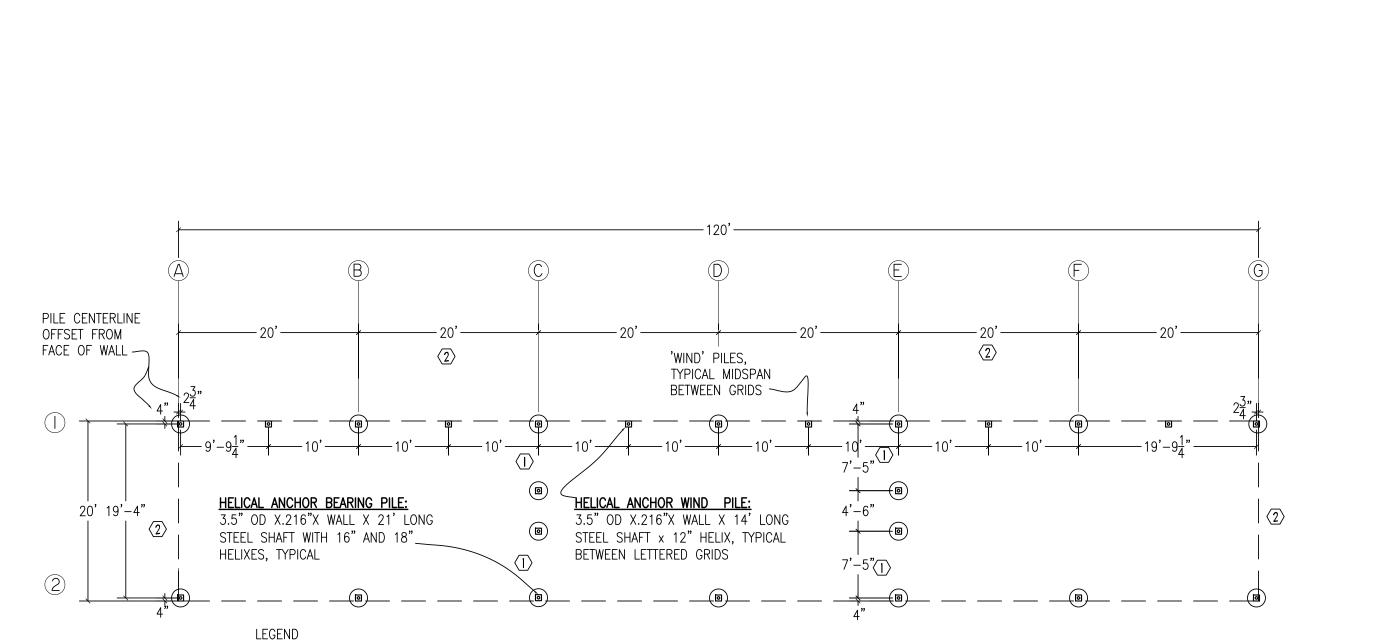
SITE PLAN

PROJECT NO.

DRAWN BY: WJN, CM CHECKED BY:

DATE: 06/15/2015 SCALES: NOTED HORIZ. NOTED VERT. NOTED

SHEET S3 **3** of 13



PUBLIC WORKS STORAGE SHELTER
CITY OF HOMER

DRAWN BY: WJN, CM CHECKED BY:

DATE: 06/15/2015 SCALES: NOTED HORIZ. NOTED VERT. NOTED SHEET S4

4 of 13

BEARING PILE

WIND PILE

PILE LAYOUT PLAN

SCALE: 3/16" = 1' (22X34 PLOT) 3/32" = 1' (11X17 PLOT)

DATE: 06/15/2015
SCALES: NOTED
HORIZ. NOTED
VERT. NOTED
SHEET \$5

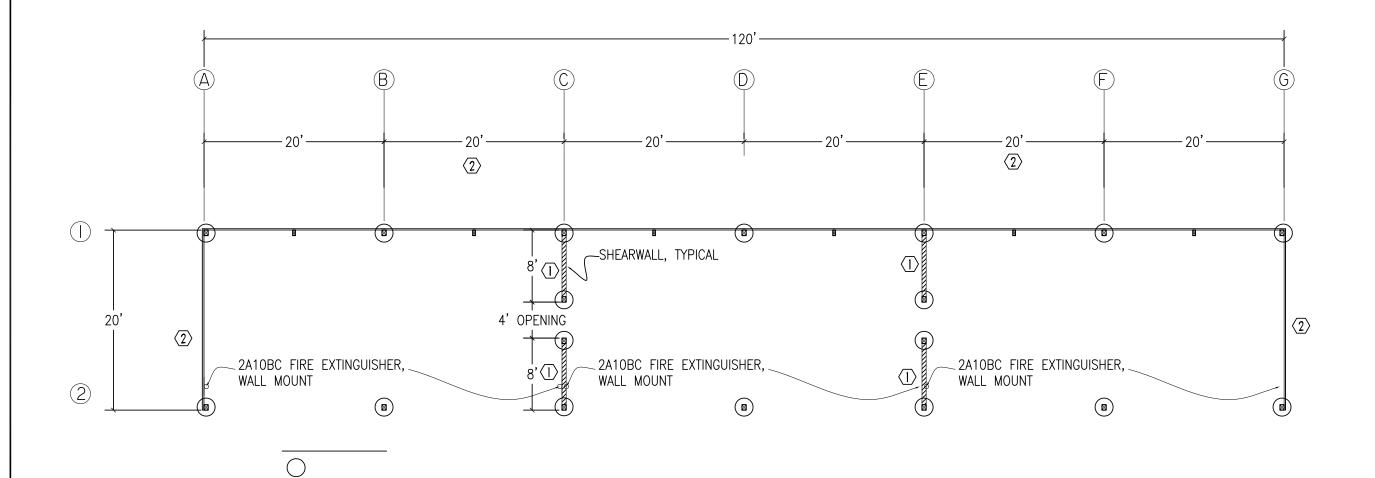
5 of 13

SHEAR WALL SCHEDULE

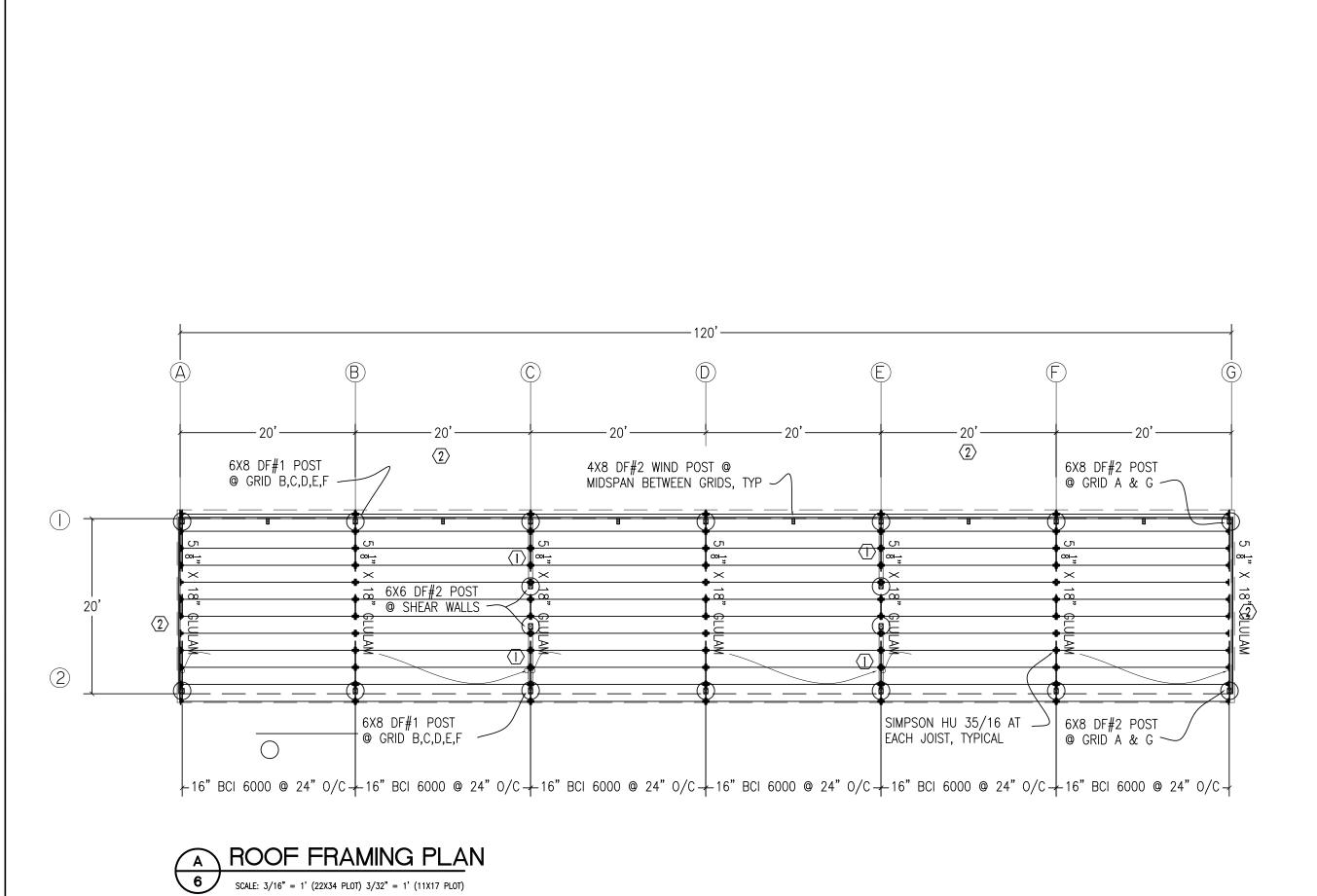
MARK

DESCRIPTION

- $_{
 m D}$ 1/2" CDX 8d@3"OC EDGES, 12"O/C FIELD
- STEEL PANEL -OR- T1-11 SIDING WITH 8D @ 4" O/C EDGES 12" O/C FIELD









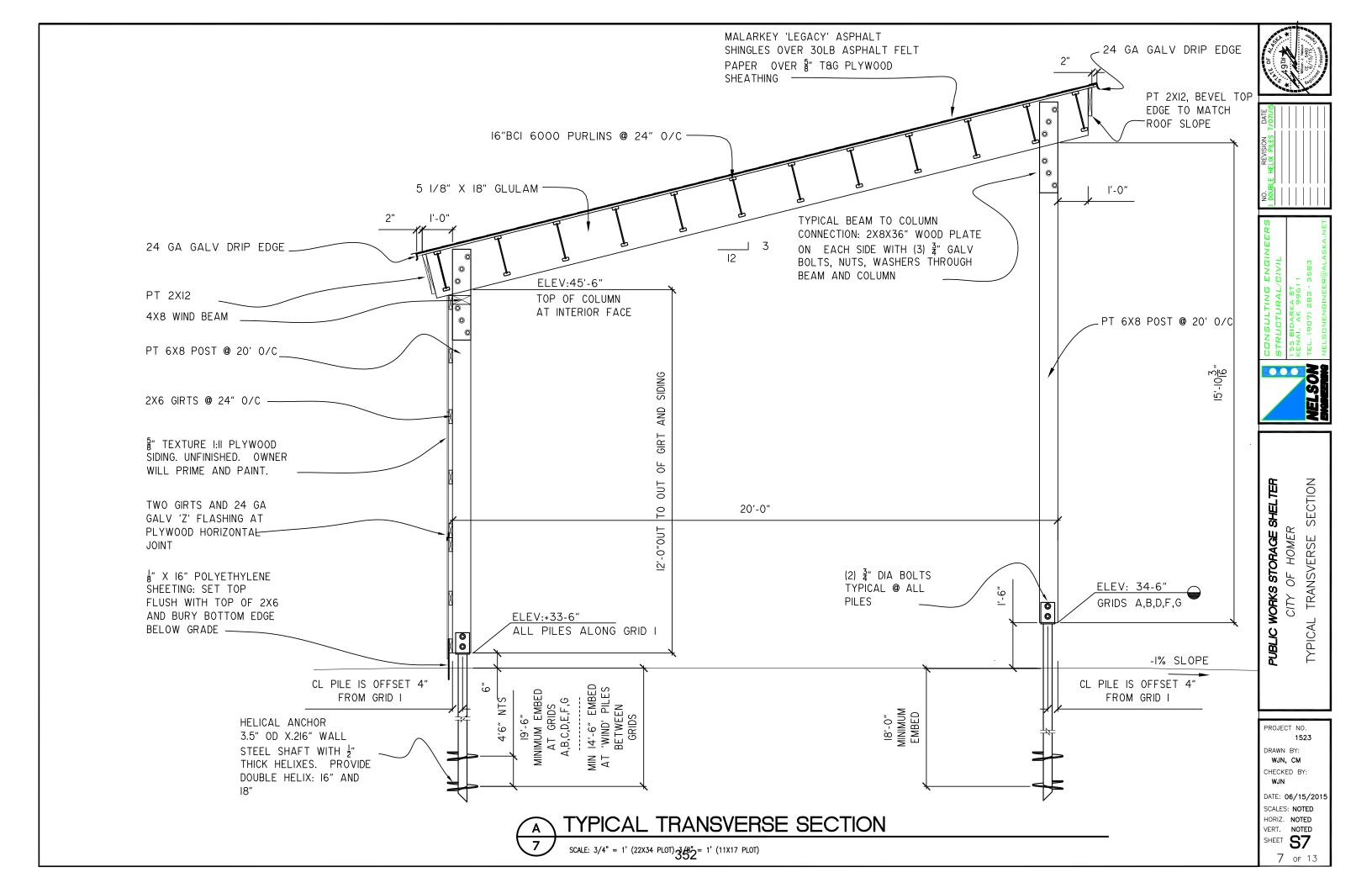
PUBLIC WORKS STORAGE SHELTER
CITY OF HOMER ROOF FRAMING PLAN

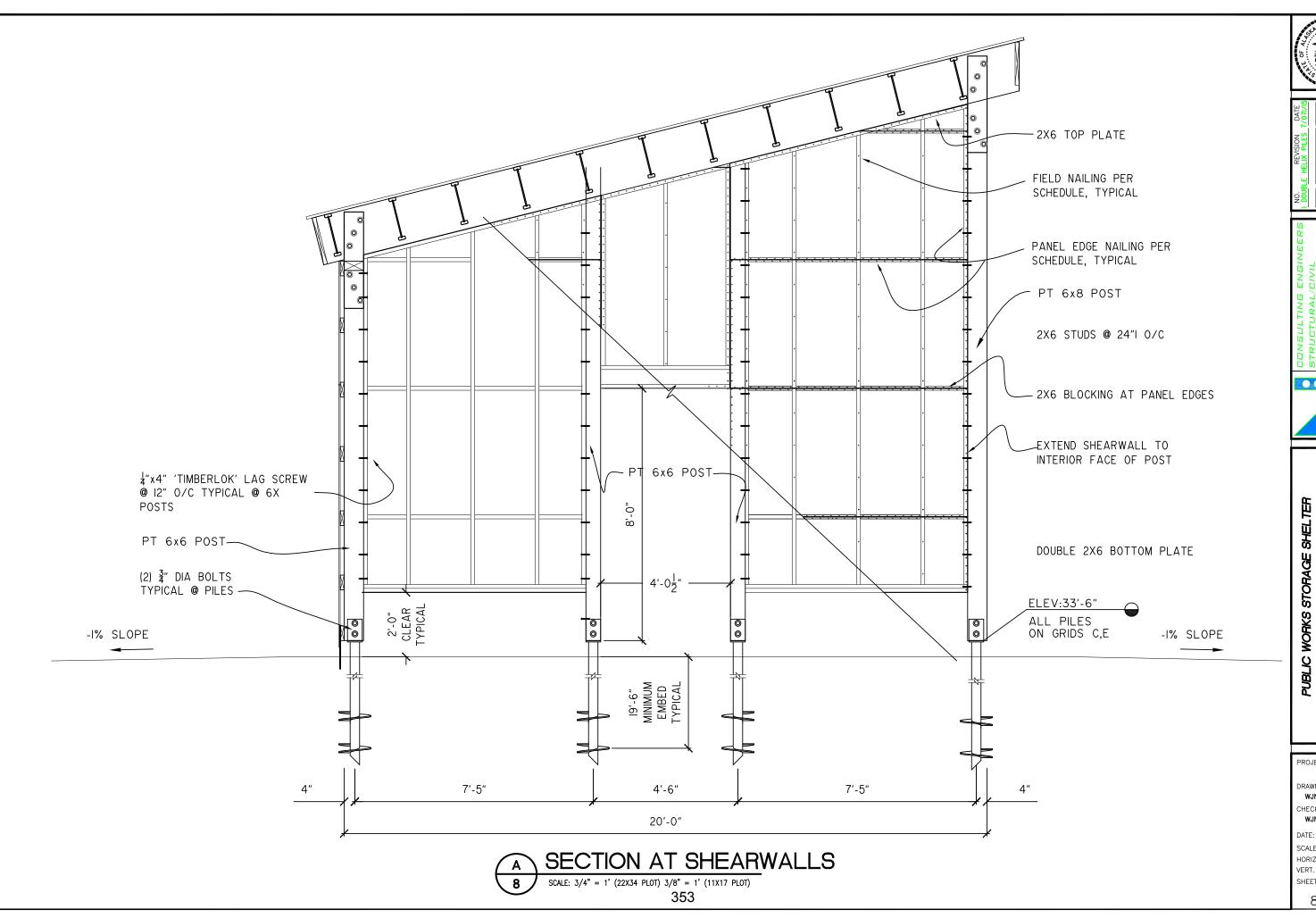
DRAWN BY:

CHECKED BY:

DATE: 06/15/2015 SCALES: NOTED
HORIZ. NOTED
VERT. NOTED
SHEET S6

6 or 13







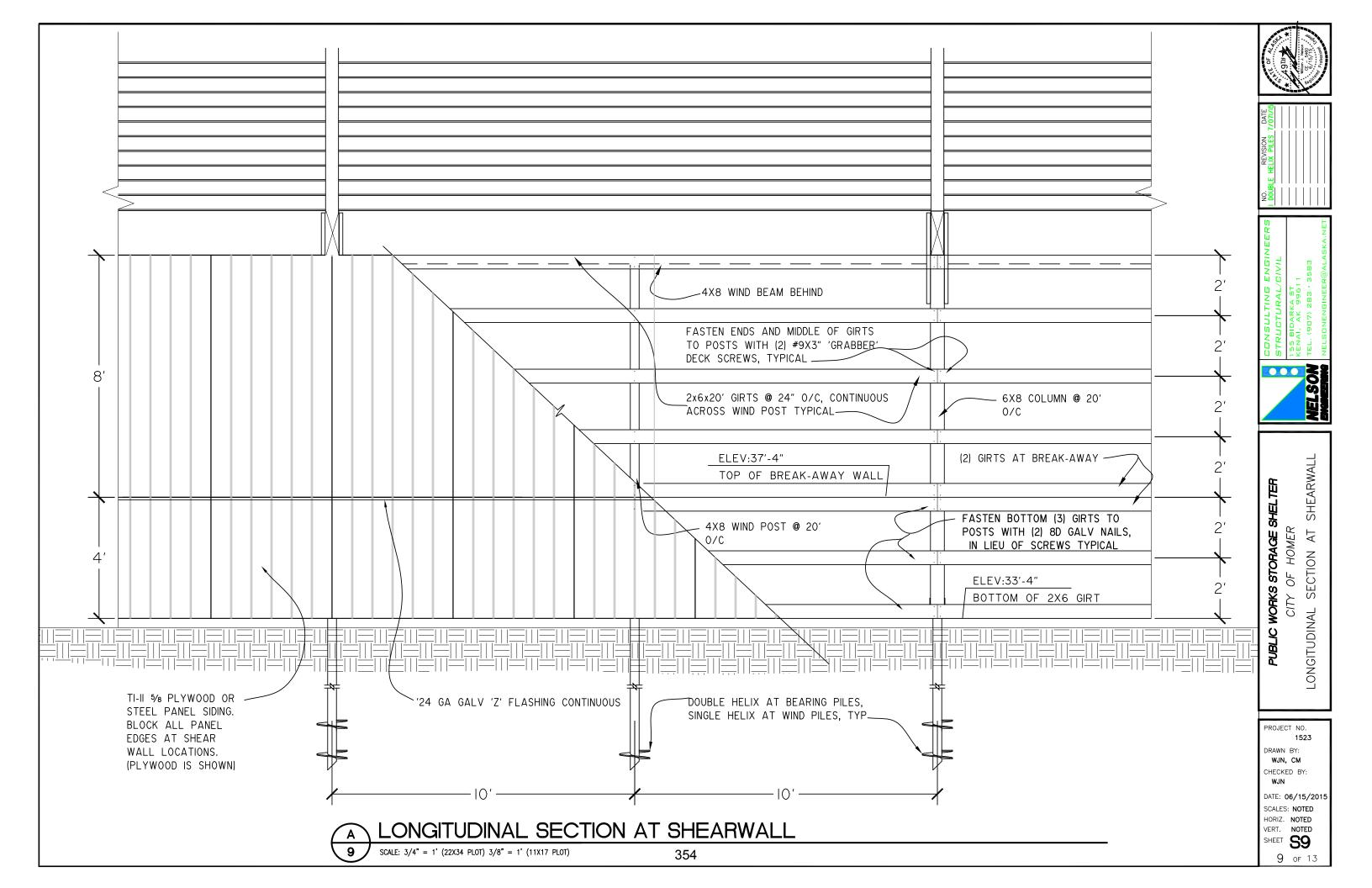
SHEARWALLS

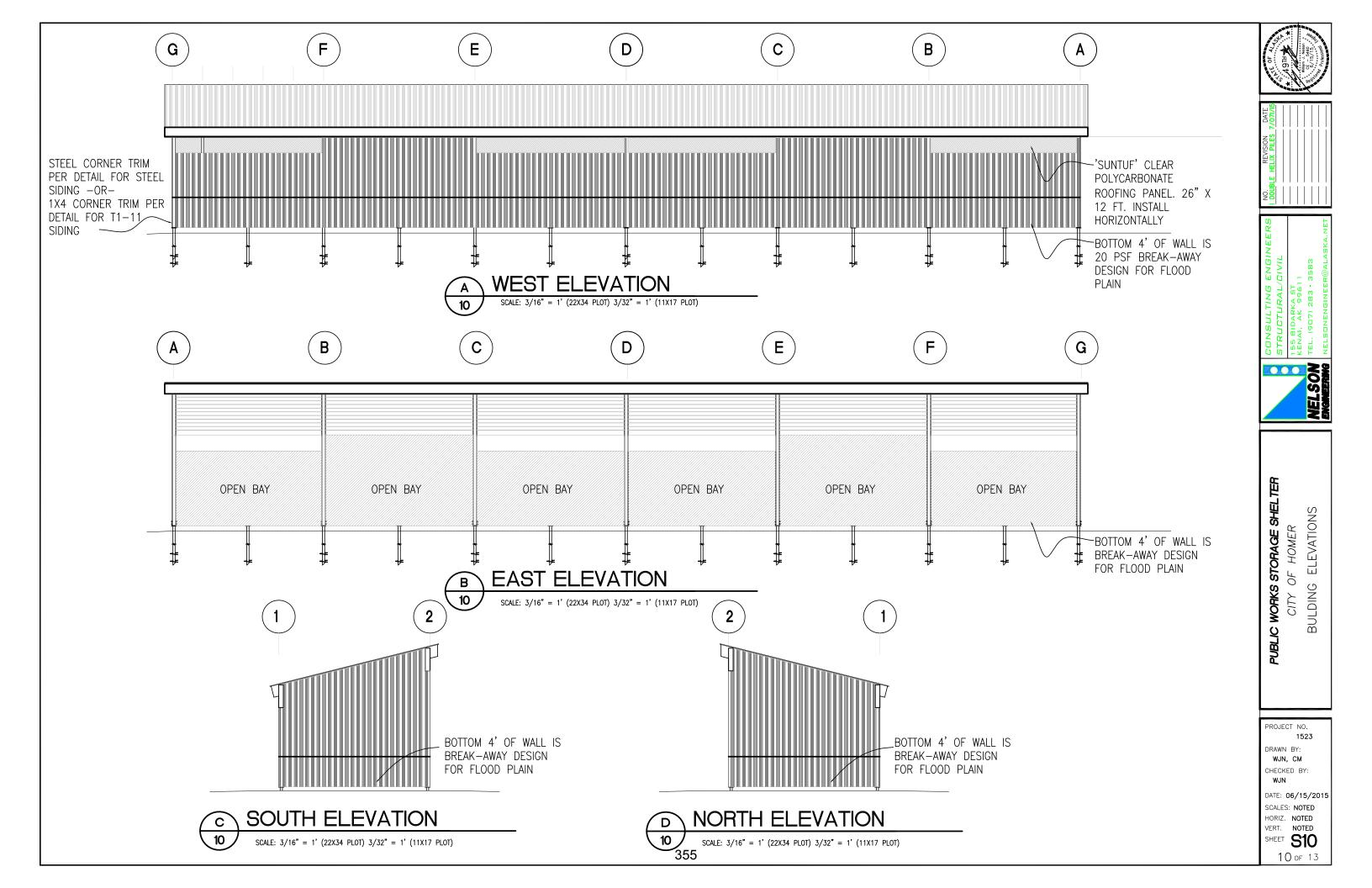
SECTION

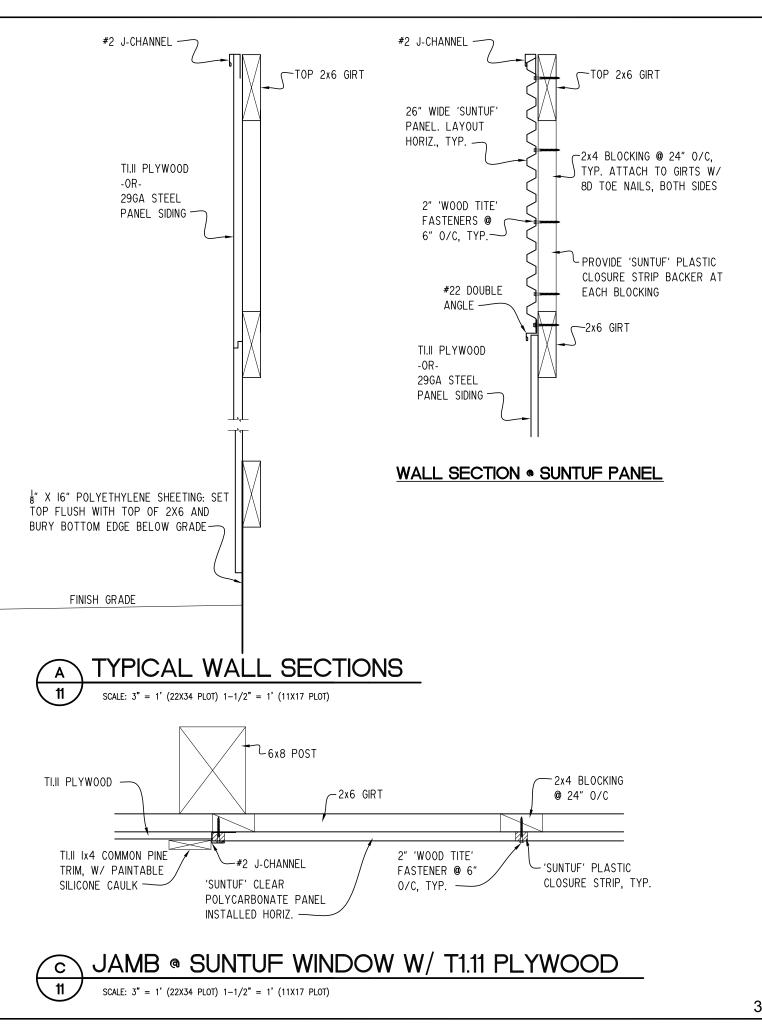
DRAWN BY: WJN, CM CHECKED BY:

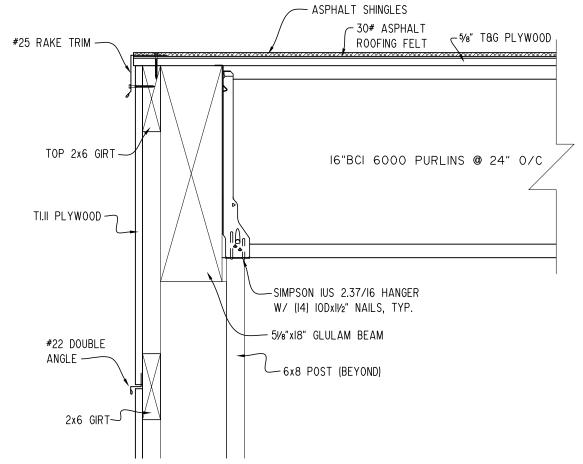
DATE: 06/15/2015 SCALES: NOTED HORIZ. NOTED VERT. NOTED SHEET **S8**

8 of 13

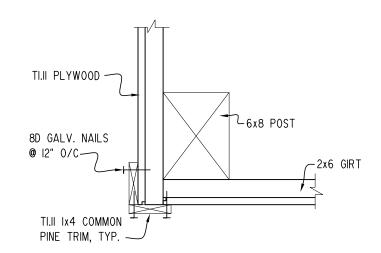








RAKE @ T1.11 PLYWOOD SCALE: 3'' = 1' (22X34 PLOT) 1-1/2'' = 1' (11X17 PLOT)









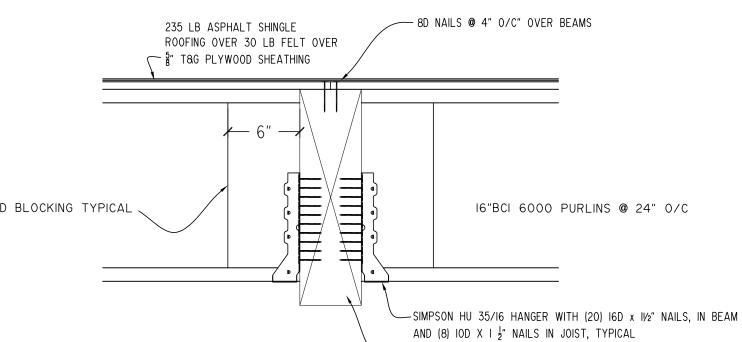


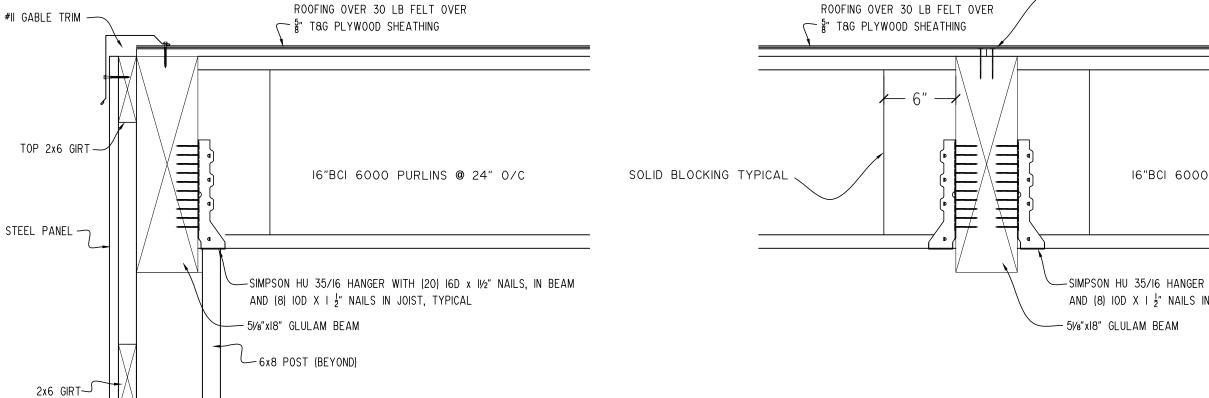
PUBLIC WORKS STORAGE SHEL

PROJECT NO 1523 DRAWN BY: WJN, CM CHECKED BY: WJN

DATE: **06/15/201**5 SCALES: NOTED HORIZ. NOTED VERT. NOTED SHEET S11

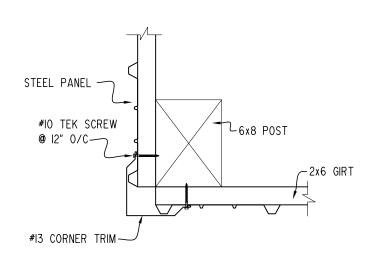
11 of 13







RAKE @ STEEL PANEL



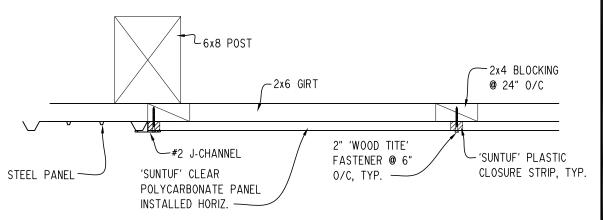
235 LB ASPHALT SHINGLE



TYPICAL PURLIN/BEAM CONNECTION

SCALE: 3" = 1' (22X34 PLOT) 1-1/2" = 1' (11X17 PLOT)

SCALE: 3" = 1' (22X34 PLOT) 1-1/2" = 1' (11X17 PLOT)



PUBLIC WORKS STORAGE SHELTER

PROJECT NO. DRAWN BY: WJN, CM CHECKED BY:

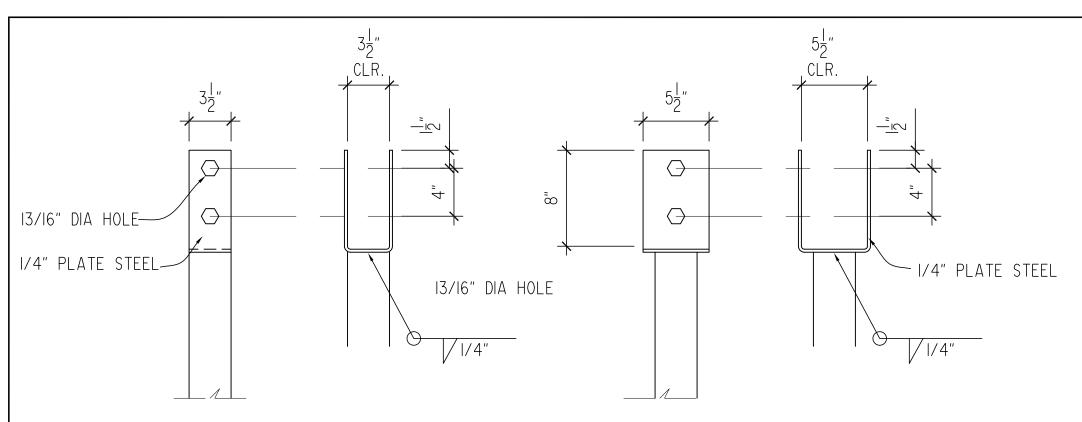
DATE: 06/15/2015 SCALES: NOTED


HORIZ. NOTED NOTED **SHEET S12 12** or 13

CORNER TRIM @ STEEL PANEL SCALE: 3'' = 1' (22X34 PLOT) 1-1/2'' = 1' (11X17 PLOT)



JAMB @ SUNTUF WINDOW W/ STEEL PANEL







5 1/8 X 18 GLULAM

2X8 SIDE PLATES

(4) $\frac{3}{4}$ " DIA BOLTS

-6x8 POST

PUBLIC WORKS STORAGE SHELTER
CITY OF HOMER

PROJECT NO.

WJN, CM CHECKED BY:

DATE: **06/15/201**5 SCALES: NOTED

HORIZ. NOTED VERT. NOTED **SHEET S13 13** of 13

PIPE CAP AT 4X8

SCALE: 3'' = 1' (22X34 PLOT) 1-1/2'' = 1' (11X17 PLOT)

(4(1/4" X 6" 'TIMBERLOK' LAG SCREWS 4x8 WIND BEAM

4x8 WIND POST

TYPICAL WIND BEAM/WIND POST CONNECTION

TYPICAL BEAM/ POST CONNECTION

SCALE: 3" = 1' (22X34 PLOT) 1-1/2" = 1' (11X17 PLOT)

(3 I/4" X 6" 'TIMBERLOK' LAG SCREWS AT TOP AND BOTTOM -

4x8 WIND BEAM

PILE CAP AT 6X6 OR 6X8

SCALE: 3" = 1' (22X34 PLOT) 1-1/2" = 1' (11X17 PLOT)

SCALE: 3" = 1' (22X34 PLOT) 1-1/2" = 1' (11X17 PLOT)

358

CITY OF HOMER City Clerk's Office Bid Tally Sheet

PROJECT: Public Works Equipment Storage Building 2015 Due Date and Time: August 4, 2015 @ 2:00 p.m.

Bidder No.	Bidder Name and Address	Part B / Part A	Bid Amount /Additive Alternate Amt.
1.	Steiner's North Star Construction P.O. Box 1708 Homer, AK 99603	√ /√	\$82,451
2.	Amcon LLC 1833 North Post Rd. #A Anchorage, AK 99501	√/√	\$134,950
3.	Jay Brant 460 Grubstake Ave. Homer, AK 99603	V/V	\$127,000
4.	Beachy Construction 5243 Kachemak Dr. Homer, AK 99603	√/√	\$99,700
5.	Diversified Construction, Inc. 18749 First St. Eagle River, AK 99557	√/√	\$96,800
6.	Northern Industrial Training 1740 N. Terrilou Ct. Palmer, AK 99645	√ /√	\$85,870.96
7.			

City Engineer's E	stimate if applicable:	\$104,000		
Staff Present:	Public Works Director Me	yer, Accounting Technician	Sorrows, Deputy City Clerk Jacobsen	
Comments:				

1	CITY OF HOMER	
2	HOMER, ALASKA	
3	City Clerk/	
4	Public Works Director	
5	RESOLUTION 15-071	
6		
7	A RESOLUTION OF THE HOMER CITY COUNCIL AWARDING THE	
8	CONTRACT FOR THE OLD HARBORMASTER BUILDING DEMOLITION	
9	PROJECT TO THE FIRM OF MOORE & MOORE SERVICES, INC. OF	
10	HOMER, ALASKA, IN THE AMOUNT OF \$8,300 AND AUTHORIZING	
11	THE CITY MANAGER TO EXECUTE THE APPROPRIATE DOCUMENTS.	
12		
13	WHEREAS, The City Council authorized in the 2015 budget a capital expenditure of	
14	\$20,000 to complete the demolition of the Old Harbormaster Building; and	
15		
16	WHEREAS, In accordance with the Procurement Policy the Invitation to Bid was	
17	advertised in the Homer Tribune on July 8 and 15, 2015, posted on the Clerk's home page,	
18	and sent to two in-state plans rooms; and	
19		
20	WHEREAS, Bids were due by 2:00 p.m. on Thursday, July 30, 2015 and nine bids were	
21	received by the City Clerk's Office; and	
22		
23	WHEREAS, Bids were publicly opened and read on July 30, 2015 and the firm of Moore	
24	& Moore Services, Inc. of Homer, Alaska, was determined to be the low responsive bidder in	
25	the amount of \$8,300, which was below the engineer's estimate; and	
26	WILEDEAC Magra (Magra Comitage Ing. is gualified to general to the week, and	
27	WHEREAS, Moore & Moore Services, Inc. is qualified to complete the work; and	
28	WITDEAS This award is not final until written notification is received by Moore P	
29	WHEREAS, This award is not final until written notification is received by Moore & Moore Services, Inc. of Homer, Alaska, from the City of Homer.	
30 31	Moore Services, inc. of nomer, Alaska, from the City of nomer.	
32	NOW, THEREFORE, BE IT RESOLVED that the City Council of Homer, Alaska, approves	
33	the contract award for the Old Harbormaster Building Demolition project to the firm of Moore	
34	& Moore Services, Inc. of Homer, Alaska, in the amount of \$8,300 and authorizes the City	
35	Manager to execute the appropriate documents.	
36	manager to execute the appropriate documents.	
37	PASSED AND ADOPTED by the Homer City Council this 10 th day of August, 2015.	
38	17.00207.1107.1001 TED by the Homer city council this 10 day of August, 2010.	
39	CITY OF HOMER	
40	S S. Homen	
41		
42	MARY E. WYTHE, MAYOR	
-	count at the contact	

Page 2 of 2
RESOLUTION 15-071
CITY OF HOMER

43 ATTEST:
44
45 ______
46 JO JOHNSON, MMC, CITY CLERK
47
48 Fiscal Note: Acct. No. 456-0380 (\$8,300)



Public Works 3575 Heath Street Homer, AK 99603

publicworks@cityofhomer-ak.gov (p) 907- 235-3170 (f) 907-235-3145

Memorandum 15-133

TO: Mary K. Koester, City Manager

FROM: Carey Meyer, Public Works Director

DATE: August 4, 2015

SUBJECT: Award of Contract

Old Harbormaster Building Demolition

The City Council authorized in the 2015 operating budget an expenditure of \$20,000 to complete the demolition of the Old Harbormaster Building. Public Works prepared bid documents and solicited bids in accordance with the City's procurement regulations (bids were advertised in the Homer Tribune on July 8 and 22); nine bids were publicly opened and read on July 30. The City's 5% local bidder's preference applies:

Property Improvements	Fritz Creek	Non-Responsive
Diversified Construction	Eagle River	\$ 17,100
NRC Alaska	Anchorage	\$ 46,810
Tutka, LLC	Wasilla	\$ 58,000
Coldfoot Environmental	Anchorage	\$ 39,400
Southern Exposure	Homer	\$ 22,300
Alaska Scrap and Recycling	Soldotna	\$ 19,720
East Road Services	Homer	\$ 60,000
Beachy Construction	Homer	\$ 26,900
Moore & Moore Services	Homer	\$ 8,300
	Engineer's Estimate	\$ 15,000

The firm of Moore & Moore Services, Inc. of Homer, Alaska, was determined to be the low responsive bidder: the bid was below the engineer's estimate; and the firm is qualified to complete the work.

Project Budget Overview: Design Cost \$ 0 (in-house)

Hazardous Waste Survey\$ 3,400Demolition Cost\$ 8,300Total Cost Anticipated\$11,700

Recommendation: The City Council pass a resolution awarding the contract for the Old Harbormaster Building Demolition project to the firm of Moore & Moore Services, Inc. of

Page 2 of 2 MEMORANDUM 15-133 CITY OF HOMER

Homer, Alaska, in the amount of \$8,300 and authorize the City Manager to execute the appropriate documents.

INVITATION TO BID By the City of Homer, Alaska, for the

Old Harbormaster Building Demolition Project 2015 Sealed bids for the Old Harbormaster Building Demolition Project 2015 will be received at the Office of the City Clerk, City Hall, City of Homer, 491 East Pioneer Avenue, Homer, Alaska, until 2:00 PM, Thursday, July 30, 2015, at which time they will be publicly opened and read. The time of receipt will be determined by the City Clerk's time stamp. Bids received after the

time fixed for the receipt of the bid shall not be considered. All bidders must submit a City of Homer Plan Holders Registration form to be on the Plan Holders List and to be considered responsive. Plan holder registration forms, and Plans and Specifications are

available on line at http://www.cityofhomer-ak.gov/rfps

The project is funded with the City of Homer Port & Harbor Reserve Fund. The City's local bidder's 5% preference requirements will apply. The work includes, but is not limited to, the following:

Demolition and removal of the existing 2200 sf old Harbormaster office located at 4350 **Homer Spit Road.**

Please direct all technical questions regarding this project to: Carey Meyer, City of Homer, Public Works Department, 3575 Heath Street, Homer, Alaska, 99603, (907) 235-3170.

An electronic copy of Plans and Specifications is available on the City's website http://www.cityofhomer-ak.gov/rfps or you may purchase hard copies for \$75 per set (\$105 for overnight delivery). City of Homer Standard Construction Specifications, 2011 Edition (containing general contract provisions) may be downloaded from the City's web site. All fees are non-refundable. The City of Homer reserves the right to accept or reject any or all bids, to waive irregularities or informalities in the bids, and to award the contract to the lowest responsive bidder.

DATED this 23rd day of June, 2015.

CITY OF HOMER

Katie Koester, City Manager

Katel Krester

Homer Tribune - July 8 and 15, 2015

Fiscal Note: 456-0380

CITY OF HOMER INVITATION TO BID / BID DOCUMENTS Old Harbormaster Building Demolition Project 2015



PREPARED BY: CITY OF HOMER – PUBLIC WORKS DEPARTMENT 3575 HEATH STREET HOMER ALASKA 99603 907-235-3170

JUN 2 3 20

INVITATION TO BID By the City of Homer, Alaska, for the Old Harbormaster Building Demolition Project 2015

Sealed bids for the **Old Harbormaster Building Demolition Project 2015** will be received at the Office of the City Clerk, City Hall, City of Homer, 491 East Pioneer Avenue, Homer, Alaska, until **2:00 PM, Thursday, July 30, 2015**, at which time they will be publicly opened and read. The time of receipt will be determined by the City Clerk's time stamp. Bids received after the time fixed for the receipt of the bid shall not be considered. **All bidders must submit a City of Homer Plan Holders Registration form to be on the Plan Holders List and to be considered responsive.** Plan holder registration forms, and Plans and Specifications are

The project is funded with the City of Homer Port & Harbor Reserve Fund. The City's local bidder's 5% preference requirements will apply. The work includes, but is not limited to, the following:

available on line at http://www.cityofhomer-ak.gov/rfps

Demolition and removal of the existing 2200 sf old Harbormaster office located at 4350 Homer Spit Road.

Please direct all technical questions regarding this project to: Carey Meyer, City of Homer, Public Works Department, 3575 Heath Street, Homer, Alaska, 99603, (907) 235-3170.

An electronic copy of Plans and Specifications is available on the City's website http://www.cityofhomer-ak.gov/rfps or you may purchase hard copies for \$75 per set (\$105 for overnight delivery). City of Homer Standard Construction Specifications, 2011 Edition (containing general contract provisions) may be downloaded from the City's web site. All fees are non-refundable. The City of Homer reserves the right to accept or reject any or all bids, to waive irregularities or informalities in the bids, and to award the contract to the lowest responsive bidder.

DATED this 23rd day of June, 2015.

CITY OF HOMER

Katie Koester, City Manager

Katel Krester

Homer Tribune - July 8 and 15, 2015

Fiscal Note: 456-0380

Table of Contents

Old Harbormaster Building Demolition Project 2015

Bid Advertisement

	Page(s)
I. Scope of Services	IB-1
II. General Bidding Requirements	<i>IB-1- IB-2</i>
III. Instruction to Bidders	IB-2 - IB-5
IV. Bid Schedule	
Part A	
Bid Form	BS-1
Bid Bond	BS-2
Part B	
 Addenda Acknowledgement 	AA-1
2. EEO – 1 Certification	EEO-1-EEO-2
3. Equal Employment Opportunity Clause	<i>OC1-OC2</i>
V. Proposed Contract Documents	C-1 - C-2
VI. Project Schedule	S-1
VII. Special Provisions	SP-1 - SP-3
VIII. Appendices	
Local Bidder Preference	
Hazardous Building Materials Inspection	A-1
IX. Submittals	Q1-Q3
X. State of Alaska Labor Rates	

Old Harbormaster Building Demolition Project 2015

The City of Homer, Alaska is requesting bid proposals from qualified firms and individuals for the project described herein.

I. Scope of Services

The proposed work is located within the Homer city limits.

Old Harbormaster Building Demolition Project 2015

The project consists of furnishing all labor, materials, equipment, tools, supervision and other facilities necessary for the performance of the work described herein and shown on the project drawings. The work includes but is not limited to the following:

Demolition and removal of the existing 2200 sf old Harbormaster office located at 4350 Homer Spit Road.

II. General Bidding Requirements

The work must be performed by a Contractor skilled and regularly engaged in the general class or type of work called for under the Contract. The bidder must have a current contractor's license issued by the State of Alaska. The license must apply to the work described in the Invitation to Bid.

The City of Homer Standard Construction Specifications, 2011 Edition, shall supplement the project plans. A copy of the Homer Standard Construction Specifications (S.C.S.) may be obtained at the Office of the City Clerk, 491 E. Pioneer Ave., Homer, Alaska 99603. The cost for S.C.S. is per set is \$50.00. Persons requesting the sets by mail must include an additional \$25.00 for shipping.

This project is covered by the State of Alaska, Laborer's and Mechanic's Minimum Rates of Pay, Title 36 Public Contracts, (AS 36.05 & 36.10) **Pamphlet 600 Issue 26**, **Effective April 1**, **2015** (**If contract amount is over \$25000.00**). It is the responsibility of the bidder to determine the current rates of pay required and to submit the proper certified payrolls to the State Department of Labor.

No performance or payment bonds are required for this project.

Bids must be submitted on the Bid Form and be received until **2:00 PM, Thursday**, **July 30th, 2015**, at the office of the City Clerk , 491 East Pioneer Avenue Homer Alaska 99603. A bid bond is required. Cashier checks in an amount equal to five percent (5%) of the bid are acceptable. Surety bonds are acceptable.

The City of Homer has a two-part bid process, Part A and Part B. Each portion of the bid must be submitted in separate envelopes. At the bid opening, Part B is opened first and must be complete and regular or Part A will not be opened and the bid will be rejected.

Part A of the bid contains the Bid Form, the Bid Bond and the Power of Attorney (if needed). <u>Part A must be submitted separately in an envelope marked Part A.</u>

Part B of the bid contains the 1) Addenda Acknowledgment, 2) EEO-1 Certification, 3) Equal Employment Opportunity Clause. Part B must be submitted separately in an envelope marked Part B.

III. Instruction to Bidders

The City of Homer reserves the right to accept or reject any or all proposals, to waive irregularities or informalities in the proposals, and to award the contract to the bidder that best meets the criteria stated below.

A. Qualification of Bidders

It is the intention of the City of Homer to award this contract to the lowest responsible, responsive Bidder who furnishes satisfactory evidence they have the requisite experience, ability and sufficient capital, facilities and plant to prosecute the work successfully (and properly) and to complete it within the time allowed in the Contract at the least cost to the City of Homer for dollars spent for value received.

If the signature on the Bid is by an agent, other than an Officer of a corporation of a member of a Copartnership, a Power of Attorney must either be on file with the City Clerk prior to the Bid opening or submitted with the Bid in Part B.

B. Taxes

Attention is directed to the requirements of the General Conditions regarding the payment of taxes. All taxes that are lawfully assessed against Owner or Contractor in connection with the work shall be paid by the Contractor. The Bid prices shall include all such taxes.

The City of Homer is exempt from local sales taxes. The Contractor shall not include sales tax markup in his bid. However, in order to recoup sales tax the Contractor might pay at local vendors, the Contractor must secure a Tax Exempt card from the Kenai Peninsula Borough Tax Department.

C. Familiarization With The Work

Before submitting a Bid, each prospective Bidder shall familiarize themselves with the work, labor conditions and all laws, regulations and other factors affecting performance of the work. The Contractor shall carefully correlate his observations with the requirements of the Contract Documents and otherwise satisfy himself of the expense and difficulties attending performance of the work. The submission of a Bid shall constitute an acknowledgement that the Bidder has thoroughly examined and is familiar with the Contract Documents and the provisions thereof. The failure or neglect of a Bidder to receive or examine any of the Bid Documents shall in no way relieve the bidder from any obligations with the respect to their Bid or to the Contract. Misinterpretation or a reputed lack of knowledge concerning the Bid will not serve as a basis for a claim for additional compensation.

1. Site Conditions

Each Bidder shall visit the site of the Work and completely inform himself relative to construction hazards and procedures, the availability of lands, the character and quantity of surface and subsurface materials and utilities to be encountered, the arrangement and conditions of existing structures and facilities, the procedure necessary for maintenance of uninterrupted operations of existing facilities, the character of construction equipment and facilities needed for performance of the work, and facilities for transportation, handling and storage of materials and equipment. All such factors shall be properly investigated and considered in the preparation of the Bid.

D. Interpretation of Bid Documents

All questions about the meaning or intent of the Contract Documents shall be submitted, in writing, to the Office of the Director of Public Works, 3575 Heath St. Homer Alaska, 99603. Replies will be issued by Addenda mailed or delivered to all parties recorded by the City Clerk's Office as having received the Bidding documents. The City of Homer will not be held responsible for questions received less than (7) days prior to the date of opening of Bids. Only questions answered by formal written Addenda will be binding. Oral and other interpretations or clarifications will be without legal effect. No questions will be answered the day of the bid due date.

The Bid shall contain an acknowledgement of receipt of all Addenda, the numbers of which shall be filled in on the Addendum Form, properly signed by the Bidder and placed in envelope B.

It shall be the Bidder's responsibility to inquire as to addenda issued. <u>Failure to include the Addenda Form in envelope B shall result in the Bid being rejected as non-responsive.</u>

E. Bid Bond Guarantee

Each Bid shall be accompanied by a Bid Bond duly completed on the suggested form provided by a guaranty company authorized to carry on business in the State of Alaska, along with a General Power of Attorney form, if applicable, for payment to the City in the sum of five percent (5%) of the total amount of the Bid. Failure to include the Bid Bond in envelope A of the Bid shall result in the Bid being rejected as non-responsive.

The amount payable to the City under the Bid Bond or the certified or cashier's check, as the case may be, shall be forfeited to the City in case of a failure or neglect of the Bidder to furnish, execute, and deliver to the City required Performance and Payment Bonds, Evidences of Insurance, necessary forms or material required by the Bid or failure to enter into, execute and deliver to the City the Contract on the form provided therefore, within ten (10) working days after receipt of "Notice of Intent to Award Contract" by the City that the Contract is ready for execution. The "Award of Contract" will be made upon the execution of the Contract by the Bidder and the City.

F. Return of Bid Guarantee

Within thirty (30) days after the Bids are opened, the City will return the Bid Guarantees accompanying the Bids, which are not to be considered in making the award. The bid Guarantees of the three (3) lowest responsive Bids will be held until the Contract has been fully executed after which time the Guarantees will be returned to the respective Bidders whose Bids the Guarantees accompanied.

G. Contract Time

The Contract Time is an essential part of the Contract and it will be necessary for each Bidder to satisfy the City of his ability to complete the work within the time set forth in the Bid form. Provisions for delays, liquidated damages, and extensions of time are set forth in the Standard Construction Specifications. Time is of the essence in this contract.

H. Bids

1. Preparation of Bids

Bids must be submitted on the forms provided by the city and completed in all respects as required by the Bid Documents. Bids shall include all information requested herein, and be manually signed by the Bidder or the Bidder's duly authorized representative, with the Bidder's address and phone number. If the signature is by an agent, other than an Officer of a Corporation, or a member of a Co-partnership, a Power of Attorney must be on file with the City Clerk prior to opening the Bid or submitted in envelope B of the Bid; otherwise, the Bid will be disregarded as irregular and unauthorized, and will be rejected as non-responsive. All Bids must be regular in every respect, and no alterations shall be made to the Bid form.

If erasures or changes appear on the forms, each must be initialed by the person signing the Bid. No oral, telegraphic or telephone proposals will be considered.

Bids will be received at the City Clerk's Office located at 491 East Pioneer Avenue, Homer, Alaska 99603, until the time indicated on the Invitation to Bid. Each Bid shall be submitted enclosed in a sealed, opaque envelope. The Bidder shall see that the Bid title and date of Bid opening is on the lower left-hand corner of the envelope. The City is not responsible for the premature opening of, or failure to open, a bid not properly addressed and identified. Promised overnight delivery from the Post office or private carriers usually is an inaccurate statement for Alaska and Homer Area.

No consideration will be given by the city to a claim of error unless such claim is made to the city in writing within two (2) hours after the time of Bid opening. Written verification and supporting evidence of the error shall be delivered to the City Clerk within 24 hours of the Bid Opening (not including Saturday, Sunday or legal holidays) to allow consideration of the claim for error. Supporting evidence shall be original documents, including cost breakdown sheets, supplier quotes and other documents used to compute the Bid.

It is the bidder's responsibility to see that Bids are deposited at the time and place set forth for the public opening of Bids. Bids not received by the time will not be accepted and will be returned to the Bidder in the sealed bid envelope.

I. Local Bidders Preference

The City of Homer Local Bidder Preference applies to this contract.

IV. BID SCHEDULE Part A

Bid Schedule (BS)

City of Homer

BID SCHEDULE - SUMMARY

Old Harbormaster Building Demolition Project 2015

Total Project Cost:	\$In Numbers (Lump Sum) \$ In Words (Lump Sum)	
	In Words (Lump Sum)	
Name of Firm:		
	Typed or Printed Name	
Address of Firm:		
_		
_		
-		
Authorized Signature: _		
Typed or Printed Name of Signatory:		
Title of Signatory:		
Date of Bid:		

BID BOND

KNOW ALL MEN BY THESE PRESENTS, that
Hereinafter called the PRINCIPAL, and
a Corporation duly organized under the laws of the State of Alaska having its principal place of business at
at
sum of DOLLARS (\$) for payment of which we bind ourselves, our heirs, executors, administrators, successors, and assigns, jointly and severally, firmly by these presents.
THE CONDITION OF THIS BOND IS SUCH THAT:
WHEREAS, the PRINCIPAL has herewith submitted his or its BID for
said Bid, by
reference thereto, being hereby made a part hereof.
NOW, THEREFORE, if the Bid submitted by the PRINCIPAL is accepted and the Contract awarded to the PRINCIPAL, and if the PRINCIPAL shall execute the proposed Contract and shall furnish such Performance and Payment Bond as required by the Contract Documents within the time fixed by the documents, then this obligation shall be void: if the PRINCIPAL shall fail to execute the proposed Contract and furnish the Bond, the SURETY hereby agrees to pay the OBLIGEE the penal sum as liquidated damages:
Signed and sealed thisDay of, 2015.
PRINCIPAL:
BY:
SURETY:
ATTORNEY-IN-FACT:

Part B

ADDENDA ACKNOWLEDGMENT

Project Name: Old Harbormaster Building Demolition Project 2015

I hereby	acknowledge addend	da numbers:	
_		_	
_		_	
_		_	
_		-	
-		-	
_		_	
Nomo of	Firm		
Name of	Tillii		
Signatur	e of Bidder:		
Date:			
This Ac	=	t be included with Part B of the Bid or the Bid wil	ll be considered non-

City of Homer

<u>Equal Employment Opportunity (EEO – 1) CERTIFICATION</u>

The following Certification is required by the Equal Employment Opportunity Regulations of the Secretary of Labor (41 CFR 60-1.7 (b) (1)) and must be submitted by BIDDERS and proposed SUBCONTRACTORS in connections with contracts and subcontracts which are subject to the Equal Opportunity Clause. Contracts and subcontracts which are exempt from the Equal Opportunity Clause are set forth in 41 CFR 60-1.5 (generally only contracts or subcontracts of \$10,000 or under are exempt.) Proposed PRIME CONTRACTORS and SUBCONTRACTORS who have participated in a previous contract or subcontract subject to the Executive Orders and have not filed the required reports, should note the 41 CFR 60-1.7 (b) (1) prevents the award of contracts and subcontracts unless such contractor submits a report covering the delinquent period or such other period as specified by the Federal Highway Administration; by the Director, Office of Federal Contract Compliance Programs, U.S. Department of Labor; or by the Equal Employment Opportunity Commission.

Currently, Standard Form 100 (EEO-1) is the only report required by the Executive Orders or their implementing regulations. The Employer Information Report EEO-1 (Standard Form 100) is not a voluntary survey. The filing of the report is in accordance with Standard Form 100 instructions and is required by Federal law. The applicable law is Section 709©, Title VII, Civil rights Act of 1964 and regulations issued by the Equal Opportunity Commission under that law are reprinted in Appendix (6). Under Section 710(b) of Title VII, the Commission may obtain an order from a United States District Court compelling a covered employer to file this report. Under Section 209 (a) of Executive Order 11246, the penalties for failure by a Federal contractor or subcontractor to comply may include termination of the Federal government contract and debarment from future Federal contracts.

It is the employer's responsibility to keep current on all EEO-1 filing requirements. All inquiries and requests for special procedures should be directed to: Office of Federal Contract Compliance Programs, Department of Labor, Federal Building/U.S. Court House, 701 C Street, Box 55, Anchorage, AK 99513. Blank reporting forms may be obtained from: The Joint Reporting committee, P.O. Box 2236, Norfolk, Virginia 23501 (804) 625-3734.

-EEO-1-Page 1 of EEO-Certification

(CHE	CK APF	PLICABLE BLOCK)	The BIDDERhereby certifie		roposed SUBO	CONTRACTOR
1.	subcor as requ	ntractor subject to the I	n a previous contract or Equal Opportunity Clar Itive Order 11246, Sect	use	YES	NO
	A.	applicable filing requ	Il reports due under the irement with the Joint e Opportunity Commissications.		YES	NO
2.		firm has participated in action contract or subc	n a previous City of Ho contract.	mer	YES	NO
	A.		Il the EEO reports due irements of the city of Works.		YES	NO
Signat	ure of A	Authorized Representat	tive of Company	Date		
Name of Company				Phone	Number	
Addre	ss of Co	ompany		Zip Co	ode	

PROJECT NAME - Old Harbormaster Building Demolition Project 2015

This certificate (2 pages) needs to be included with the Bid Documents Part B or the Bid will be considered non-responsive.

-EEO-2-Page 2 of EEO-Certification

EQUAL EMPLOYMENT OPPORTUNITY CLAUSE

During the performance of this contract, the contractor agrees to comply with OFCC Regulations 40 CFR 60.1.4 (1) through (7) as follows:

- 1. The contractor will not discriminate against any employee or applicant for employment because of race, color, religion, sex or national origin. The contractor will take affirmative action to ensure that applicants are employed, and that employees are treated during employment without regard to their race, color, religion, sex, or national origin. Such action shall include, but not be limited to the following: Employment, upgrading, demotion, or transfer, recruitment or recruitment advertising; layoff or termination; rates of pay or other forms of compensation; and selection for training, including apprenticeship. The contractor agrees to post in conspicuous places, available to employees and applicants for employment, notices to be provided by the contracting officer setting forth the provisions of this nondiscrimination clause.
- 2. The contractor will, in all solicitations or advertisements for employees placed by or on behalf of the contractor, state that all qualified applicants will receive consideration for employment without regard to race, color, religion, sex, or national origin.
- 3. The contractor will send to each labor union or representative of workers with whom he has a collective bargaining agreement or other contract or understanding, a notice to be provided by the agency contracting officer, advising the labor union or workers' representative of the contractor's commitments under Section 202 of Executive Order 11246 of September 24, 1965 and shall post copies of the notice in conspicuous places available to employees and applicants for employment.
- 4. The contractor will comply with all provisions of executive order 11246 of September 24, 1965 and of the rules, regulations, and relevant orders of the Secretary of Labor.
- 5. The contractor will furnish all information and reports required by Executive Order 11246 of September 24, 1965 and by the rules, regulations, and orders of the secretary of labor, or pursuant thereto, and will permit access of his books, records, and accounts by the contracting agency and the secretary of Labor for purposes of investigation to ascertain compliance with such rules, regulations, and orders.
- 6. In the event of the contractor's noncompliance with the nondiscrimination clauses of this contract or with any such rules, regulations or orders, this contract may be canceled, terminated or suspended in whole or in part and the contractor may be declared ineligible for further government contracts in accordance with procedures authorized in executive order 11246 of September 24, 1965 and such other sanctions may be imposed and remedies invoked as provided in executive order 11246 of September 24, 1965 or by rule, regulation or order of the Secretary of Labor as otherwise provided by law.
- 7. The contractor will include the provisions of paragraphs (1) through (7) in every subcontract or purchase order unless exempted by rules, regulations, or orders of the Secretary of Labor issued pursuant to section 204 of Executive Order 11246 of September 24, 1965 so that such provisions will be binding upon each subcontractor or vendor. The contractor will take such action with respect to any subcontract or purchase order as the contracting agency may direct as a means of enforcing such provisions including sanctions for noncompliance: Provided, however that in the event the contractor

direction by the contracting agency, the contract litigation to protect the interest of the United State	• •	er into such
(Signature)	(Title)	
(Date)		

becomes involved in, or is threatened wit, litigation with a subcontractor or vendor as a result of such

This form (2 pages) must be included with the Bid, Part B, or the Bid will be considered non-responsive.

V. Contract Documents

CONTRACT

This Contract, made and entered into by and between the City of Homer, Alaska, a Municipa Corporation, hereinafter called the "City" and
Hereinafter called the "Contractor";
WITNESSETH:
The Contractor, in consideration of the sum to be paid him by the City and of the covenants and agreements herein contained, hereby agrees at his own cost and expense to do all the work and furnish all the materials, tools, labor and all appliances, machinery and appurtenances for City to the extent of the Bid made by the contractor, dated the day of, 2015, all in full compliance with the Contract documents referred to herein as:

Old Harbormaster Building Demolition Project 2015

- a) Invitation to Bid
- b) The signed copy of the Bid
- c) The Bid Bond
- d) The 2011 City of Homer Standard Construction Specifications
- e) All Addenda, totaling ____
- f) The drawings which consist of 0 sheets.

Are hereby referred to and reference made a part of the Contract as fully and completely as if the same were fully set forth herein.

In consideration of the performance of the work as set forth in these Contract Documents, the city agrees to pay to the contractor the amounts specified bid in the Bid and to make such payments upon the Contractor's invoicing as approved by the City Engineer.

Page 1 of 2

CONTRACT

CONTRACT COMPLETION TIME The Contractor agrees to complete the project, in all respects no later than October 15, 2015. CONTRACT AMOUNT In Numbers In Words LIQUIDATED DAMAGES: Liquidated damages in the amount of \$250.00 per day will apply to the Contractor's unexcused delay in the Completion of Construction. The liquidated damage amount specified herein shall only apply to damages and expenses the Owner may incur as a result of a delay in placing the facility into use and operation exclusive of third party damages or claims. The liquidated damage amount shall not cover any damages or expenses the Owner may incur as a result of the Contractor's unexcused delay in completing any portion of the entire Project, which delay results in whole or in part in delay, disruption, hindrance, interference, damages or expenses to any third party. The Contractor shall remain liable for the full amount of any such delay damages or expenses suffered by any third party without limitation by any liquidated damage provision set forth in the Contract. IN WITNESS WHEREOF, we, the parties hereto, each herewith subscribe the same this day of _____, 2015. CITY OF HOMER By: Title: Mary K. Koester, Homer City Manager

Title: _____

By: _____

Page 2 of 2 - C-2 -

(Contractor)

CONTRACTOR

VI. Project Schedule

Old Harbormaster Building Demolition Project 2015

	No Later Than
Bids Due.	2:00 PM, Thursday, July 30 th 2015
Award Date	August 11, 2015
Pre-Construction meeting and Notice to Proceed	August 21, 2015
Complete by	October 15 2015

VII. Special Provisions

SPECIAL PROVISIONS

General Conditions of the Contract

The General Provisions of this contract shall be those of the City of Homer Standard Construction Specifications, 2011 Edition, Section 10. (These provisions are available on the City's website – http://www.cityofhomer-ak.gov/publicworks/standard-construction-specifications).

Applicable Prevailing Wage Rates

If the Contract amount is greater than \$25,000, the Contractor is required to pay State of Alaska Department of Labor or Workforce Development Laborers' & Mechanics' Minimum Rates of Pay. Contractor is required to submit State of Alaska Department of Labor Certified Payrolls in accordance with the State Department of Labor requirements, including submittal of signed Statements of Compliance.

Compliance questions regarding State wage requirements should be directed to:

Warren E. Petrasek Wage and Hour Investigator Wage and Hour Administration Anchorage Regional Office Telephone: 907-352-2558

Fax: 907-352-4182

Email: warren.petrasek@alaska.gov

Insurance Requirements

The Contractor shall provide the following types of insurance prior to starting work (see General Conditions - Article 6.18 – Insurance). All Insurance Certificates shall name "City of Homer, Alaska" as an additionally insured party.

1.	Worker's Compensation	Minimum I	_1mits
	_	·	

Employer's Liability and Workers' Compensation as required by Alaska State Workers' (no less than \$100K per occurrence) Compensation Statutes.

U.S. Longshoremen & Harbor Workers' (USL&H).

2.	Comprehensive General Liability	Minimum Limits
	Single Limit	\$1,000,000
	Aggregate	\$2,000,000

- Bodily Injury & Property Damage Liability
- Premises Operations
- Blanket Contractual
- Broad Form Property Damage
- Personal Injury
- Independent Contractors

3. <u>Comprehensive Automobile Liability</u>

Minimum Limits

Bodily Injury and Property Damage, including All owned, hired and non-owned vehicles

\$1,000,000

Violation and Breach of Contract

Administrative, contractual, or legal remedies in instances where the Contractor violates or breaches contract terms or either party terminates for cause or convenience are contained in the General Conditions of the City of Homer Standard Construction Specifications 2011 which provide for such procedures, sanctions and penalties as may be appropriate. See Section 5.30, 5.31., 5.32, and 5.34 of the General Conditions and liquidated damages amount in Contract Documents.

Compliance with Equal Employment Opportunity Provisions of Executive Order 11246

Contractor shall be in compliance with Executive Order 11246 of September 24, 1965, entitled "Equal Employment Opportunity," as amended by Executive Order 11375 of October 13, 1967, and as supplemented in Department of Labor regulations (41 CFR Chapter 60).

Access to Records

Contractor shall provide access by the City of Homer to any books, documents, papers, and records of the contractor which are directly pertinent to that specific contract for the purpose of making audit, examination, excerpts, and transcriptions. Contractor shall retain all required records for three years after final payments and all other pending matters are closed.

Compliance with State and Federal Environmental Regulations

Contractor shall be in compliance with all applicable standards, orders, or requirements issued under section 306 of the Clean Air Act (42 U.S.C. 1857(h)), section 508 of the Clean Water Act (33 U.S.C. 1368), Executive Order 11738, and Environmental Protection Agency regulations (40 CFR part 15).

City Provided Work/Services

The City will provide the following:

- 1. Disconnection of water, sewer, electrical, and telephone.
- 2. Discontinuance of public parking on the site during demolition activities.

Contractor Provided Materials/Work

The Contractor is responsible for providing all materials, equipment and labor required to complete the work as specified herein, as shown on the plans, and as directed by the Engineer except for the those items provided by the City; including but not limited to:

- 1) Fencing of the work area (minimum 4' high orange plastic fencing). Particular focus should be made on isolating adjacent harbor trail pedestrians and restroom users from the work area.
- 2) Removal and properly dispose of florescent lighting fixture ballasts. Follow all recommendation of the City provided hazardous material survey (see bid documents).
- 3) Demolition and removal of building, appurtenances, and all contents, including foundation piles to 12" below grade.

Provide a site specific Safety plan.

VIII. Appendices

Local Bidder Preference

A local bidder preference shall be incorporated into the award of this contract based on the following criteria:

- A Bidder who maintains and operates a business within the boundaries of the City of Homer shall be considered the lower Bidder where its offer is:
 - 1. Not more than five percent (5%) higher than the lowest non-local bid up to five hundred thousand dollars (\$0 \$500,000) or;
 - 2. Not more than five percent (5%) higher than the lowest non-local bid on the first five hundred thousand dollars (\$500,000) and two and ½ percent (2.5%) higher than the lowest non-local bid on an amount greater than five hundred thousand dollars (\$500,000) to one million dollars (\$1,000,000). There will be no additional local bidder preference percentage for bid amounts exceeding one million dollars (\$1,000,000).
- A Bidder shall be deemed a Local Bidder who:
 - 1. Holds a current Alaska Business License to provide the services requested by this contract; and
 - 2. Submits a bid under the name appearing on the firm's current Alaska Business License; and
 - 3. Has maintained a place of business within the <u>boundaries</u> of the City of Homer for a period of at least six (6) months immediately preceding the date of the Bid and intends to permanently maintain such place of business in the future; and
 - 4. Is not delinquent in the payment of any taxes, charges, or assessments owed to the City of Homer on account of that business.

The City Manager may require such documentation or verification by the person or firm claiming to be a local bidder as deemed necessary to establish the qualifications stated in this section.





Hazardous Building Materials Inspection

Harbor Master Office

Homer, Alaska

Client

City of Homer 491 E Pioneer Ave Homer, AK 99603



Prepared by Satori Group, Inc. 1310 East 66th Avenue, Suite 2 Anchorage, Alaska 99518 June 2015

TABLE OF CONTENTS

CUTIVE SUMMARY	1
INTRODUCTION	2
Building Description	2
Asbestos Overview	
Lead Overview	3
SAMPLING AND ANALYSIS	4
Sampling Protocol	4
Bulk sampling	5
Laboratory Analysis	5
RESULTS OF SAMPLE ANALYSIS	
Asbestos PLM Results – ACM Identified	6
Lead Niton XL Spectrum Analyzer Results	6
RECOMMENDATIONS	13
SUMMARY	13
Limitations	13
	INTRODUCTION Building Description Asbestos Overview Lead Overview SAMPLING AND ANALYSIS Sampling Protocol Bulk sampling Laboratory Analysis RESULTS OF SAMPLE ANALYSIS Asbestos PLM Results – ACM Identified Lead Niton XL Spectrum Analyzer Results RECOMMENDATIONS SUMMARY

LIST OF TABLES

TABLE 1: PLM ANALYSIS RESULTS

TABLE 2: LEAD BASED PAINT XRF RESULTS

APPENDICES

APPENDIX A: CHAIN OF CUSTODY RECORDS

APPENDIX B: LA TESTING LABORATORY RESULTS

APPENDIX C: PICTURES

APPENDIX D: SAMPLE DIAGRAMS

APPENDIX E: CERTIFICATIONS

ACRONYM LIST

ACM Asbestos Containing Materials

AHERA Asbestos Hazard Emergency Response Act

ASHARA Asbestos School Hazard Abatement Reauthorization Act

ASTM American Society for Testing and Materials

CFR Code of Federal Regulations

COC Chain of Custody
DSO Disposal Site Operator

EPA Environmental Protection Agency

HAZWOPER Hazardous Waste Operations and Emergency Response

HBMS Hazardous Building Materials Survey
HUD Housing and Urban Development

LBP Lead-Based Paint

LBPPPA Lead-Based Paint Poisoning Prevention Act

mg/cm² milligrams per square centimeter

mg/L Milligrams per Liter

NESHAP National Emissions and Standards for Hazardous Air Pollutants

NIOSH National Institute of Occupational Safety and Health NVLAP National Voluntary Lab Accreditation Program OSHA Occupational Safety and Health Administration

PLM Polarized Light Microscopy
PPE Personal Protective Equipment

RACM Regulated Asbestos Containing Material RCRA Resource Conservation Recovery Act TCLP Toxic Characteristic Leachate Procedure

TSCA Toxic Substance Control Act

XRF X-Ray Flourescence

EXECUTIVE SUMMARY

The City of Homer (herein CoH) contracted Satori Group, Inc. (herein Satori) to prepare a Hazardous Building Material Survey (HBMS) to support a future demolition project of the old Harbormaster Office building located in Homer, Alaska. Sampling of suspect hazardous materials was conducted to ensure compliance with Occupational Safety and Health Administration (OSHA) Worker Protection Standards and Untied States Environmental Protection Agency (USEPA) National Emissions Standards for Hazardous Air Pollutants (NESHAP) standards for demolitions. The inspection focused on identifying the existence and quantity of asbestos containing materials (ACM), lead-based paint (LBP), mercury containing items, and Poly Chlorinated Bi-phenyls ballasts within the building. The information obtained is intended to guide the future demolition of the building.

Asbestos Containing Materials Identified

All samples collected during the survey were analyzed by Polarized Light Microscopy (PLM) Method 600/R-93/116. Environmental Protection Agency (EPA) and OSHA regulations define ACM as "any material that contains greater than 1% asbestos". These materials must be treated as regulated material, and if removed, must be done by State of Alaska certified abatement workers. Review of laboratory analyses revealed none of the analyzed samples contained asbestos greater than 1%.

Gaskets on piping in the building were presumed to be asbestos containing material (PACM).

Lead-Containing Materials Identified

Inspection for lead was performed using a Niton XL3t Gold Spectrum X-ray Fluorescence (XRF) Analyzer. Lead based paint (LBP) is defined by 40 CFR 745 as containing greater than 1.0 milligram/square centimeter (1 mg/cm²) of lead. Inspection and sampling found no LBP is present at positive concentrations greater than 1.0 mg/cm²) in components.

Other Hazardous Materials Identified

During the inspection, Mr. Caldwell found and identified potential mercury containing items, and PCB ballasts within the building. The following amounts of items have been identified:

- Possible PCB Ballasts 77 EA
- Mercury containing florescent light bulbs 154 EA

These materials should be removed by workers with proper training. All removed hazardous items must be disposed of appropriately.

1.0 INTRODUCTION

The City of Homer plans to demolish the building to support future development of the area. On May 23, 2015, Satori conducted a HBMS in accordance with OSHA and EPA regulations regarding demolitions and worker safety. The focus of the survey is to determine if ACM, LBP, mercury containing items, or PCB ballasts are present that will need to be removed before demolition.

1.1 Building Description

The property is located at 4350 Homer Spit Road in Homer, Alaska. The building consists of one floor with three distinct areas. Based on verbal conversations with previous tenants, the building was originally a restaurant before two separate office areas were added over the course of 20 years.

The exterior of the building consist of wood T-111 siding throughout with vinyl windows. The roof appears homogeneous with asphaltic shingles and felt paper. A wood decked handicap ramp runs parallel to the front door to allow for wheel chair access. Underneath the building was not accessible during the survey.

The interior is divided into three separate areas. The main common area consists of Gypsum Wall Board (GWB) and textured plywood walls. The flooring is a mixture of carpet and vinyl over ½ inch particle board attached to the subfloor. Only one layer of flooring was observed during the inspection. Acoustic Ceiling Tile (ACT) exists below a plywood ceiling containing BAT insulation and wood joists.

The office area consists of three offices and separate men's/women's bathrooms. The flooring is all carpet and homogeneous with the common area carpet. All the walls are GWB and homogeneous. Both bathroom walls and floors also contain GWB and vinyl

The back area consists of a large common room combining two separate offices and a unisex bathroom. The flooring in this area is vinyl tile on particle board. The walls are a mixture of wood and GWB. The ceiling is ACT with a partial plywood ceiling in some areas. The unisex bathroom contains GWB walls and vinyl flooring. The mechanical room contains the telephone area, storage lockers, and the breaker box.

1.2 Asbestos Overview

Asbestos is a naturally occurring mineral. Chrysotile, Amosite, Crocidolite, Tremolite, Anthophyllite, and Actinolite are all types of asbestos fibers. Asbestos is divided into two mineral groups: Serpentine and Amphibole. The division between the two types of asbestos is based upon the crystalline structure. Serpentines have sheet or layered structure where Amphiboles have a chain-like structure. As the only member of the Serpentine group, Chrysotile is the most

common type of asbestos found in buildings. Also known as "white asbestos", Chrysotile makes up approximately 90%-95% of all asbestos contained in buildings in the United States.

Asbestos is referred to as "friable" or "non-friable" for classification purposes by the Asbestos National Emissions and Standards for Hazardous Air Pollutants (NESHAP). Friable asbestos is defined as "crumbled or reduced to powder by hand pressure". Asbestos which is friable or has become friable has a greater likelihood of releasing asbestos fibers into the air.

The Asbestos Hazard Emergency Response Act (AHERA) was promulgated in 1986. AHERA mandated that the EPA develop regulations for addressing asbestos in schools. The mandatory AHERA inspector requirement was implemented for any person who performs ACM inspections on public and commercial buildings; however it failed to include residential apartments or detached single family homes. The Asbestos School Hazard Abatement Reauthorization Act (ASHARA), enacted in 1990 and implemented in 1994, governs the training that asbestos workers, inspectors, supervisors, plan management writers, and abatement designers must receive to become accredited. AHERA instituted the training requirement for any person who inspects for ACM following a recommendation by ASHARA.

Asbestos in buildings does not mean there is an endangerment to workers or occupants unless the condition of the asbestos is damaged or will become damaged or friable due to human or environmental influences.

1.3 Lead Overview

Lead is a heavy, soft, easily worked, silver-bluish metal that is mined out of the earth. Lead has been used for many different applications throughout the centuries. It has been used in pipes, lining for storage vessels, glazing in pottery, added to paint, roofing, electrical conduits, and combined with other metals.

Lead is added to paint for three main reasons: pigment, added durability and corrosion control, and as a drying agent. The use of LBP declined due to the introduction of latex and titanium oxide paints. In 1971, Congress made the Lead-Based Paint Poisoning Prevention Act (LBPPPA) which gave a limit to the amount of lead paint could contain. Later, Congress passed legislation to reduce LBP hazards called the Residential Lead Hazard Reduction Act (Title X). The Housing and Urban Development (HUD) agency next created the Guidelines for the Evaluation and Control of Lead-Based Paint Hazards in Housing based on the requirements set forth in Section 402 of Title X. The development of Title X was largely to support reduction of LBP hazards in housing, especially target housing where a potential for childhood lead poisoning exists. The Title X Guidelines use a Federal limit for lead in paint as 1.0 mg/cm² or more than 0.5% by weight.

Section 402 of the Toxic Substance Control Act (TSCA) details the requirements and certifications needed to conduct LBP inspections and risk assessments as well as training and certification needed for project designers, supervisors, and abatement workers. OSHA also regulates worker exposure to lead during disturbance activities in 29 CFR 1926.62.

All construction work activities where employees may be exposed to lead are regulated by Federal OSHA under 29 CFR 1926.62. There are no regulation requirements to remove LBP from buildings prior to demolition. However, OSHA worker protection requirements must be adhered to by employers and employees when any lead-containing materials are disturbed. Burning of lead-containing materials is not allowed due to the hazardous nature of the fumes.

Lead-containing materials must be tested using the Toxic Characteristic Leachate Procedure (TCLP) determination (exceeding 5.0 milligrams per Liter) to determine if it should be treated as hazardous waste. The EPA and disposal site operator (DSO) regulate the disposal of lead-containing building materials. Lead-containing hazardous wastes must be disposed in proper containers with disposal permits and waste manifests.

2.0 SAMPLING AND ANALYSIS

2.1 Sampling Protocol

All of the areas were visually inspected to identify suspect material. Suspected materials within these sections were further inspected to assess damage for classification. Following the visual inspection, destructive testing was done on suspect materials. Sampling was completed using the protocols set forth in AHERA 40 CFR 763. Bulk samples were then sent to an accredited lab for analysis.

The Niton XL3t Gold Spectrum Analyzer (XRF) used for this survey irradiates the paint on a given surface causing lead in the paint, if present, to emit a characteristic frequency of X-ray radiation. The instrument identifies and counts these X-rays to determine a lead concentration. The intensity of this radiation is measured by the detector and is related to the amount of lead in the paint. The lead concentration results are reported in milligrams per square centimeter (mg/cm²).

Measurements were taken at point's representative of all paint and varnished surfaces in the inspected areas. In order to obtain a reading, the XRF analyzer is placed with the face of the instrument flush against the surface to be tested. It is then held in place for the duration of the sample, taking approximately 20 source seconds or until the measurement has reached an acceptable range of accuracy as determined by the inspector.

Section 3 contains detailed sample location maps for each floor.

2.2 Bulk sampling

Mr. Alan Caldwell of Satori conducted the asbestos survey and performed the bulk sampling. Mr. Caldwell is certified as an AHERA Inspector in accordance with 40 CFR 763 and a certified Lead-Based Paint Risk Assessor in accordance with 40 CFR 745. Mr. Caldwell was responsible for collecting suspect ACM for analysis, cataloging samples for Chain-of-Custody (COC) records, and recording diagrams of asbestos testing locations and XRF reading locations.

A total of 24 different suspect materials were visually identified for sampling: GWB/JC, cove base, ceiling tiles, wall texture, roofing, and caulk.

Satori considered the following materials to be homogeneous under the AHERA regulation. The definition of homogeneous is "any area of surfacing materials, thermal system insulation materials, or miscellaneous material that is uniform in color and texture".

- Acoustic ceiling tiles throughout the building
- GWB/JC throughout the building
- Vinyl flooring in bathrooms
- Cove base throughout
- Wall texture on wood
- Roofing
- Exterior caulking

All disturbances during asbestos sampling were done using hand tools and water to minimize the potential for any airborne hazards. When possible, repairs were done to disturbed areas to mitigate any further spread of contamination if it existed. After disturbances were complete, the area was cleaned with a High Efficiency Particulate Air (HEPA) vacuum to ensure exposures to potentially hazardous materials were minimized. The location (building / room), composition or substrate description, and matrix of each bulk sample collected were recorded. Sample location maps are located in Appendix A.

No destructive testing was done during the lead survey.

2.3 Laboratory Analysis

Satori utilized LA Testing, located in Los Angeles, California for asbestos sample analysis. LA Testing holds a current National Voluntary Lab Accreditation Program (NVLAP) accreditation for all appropriate fields-of-testing. All samples were shipped via FedEx and packaged with bubble wrap. Specifically designated containers were used to minimize disturbance or damage of samples. COC documents accompanied all shipments to LA Testing and required a

signature from the laboratory upon receipt. The COC documents are located in Appendix B: Chain-of-Custody Records.

All asbestos bulk samples were analyzed using PLM EPA 600/R-93/116 Method. The LA Testing bulk asbestos sample results are located in Appendix C.

3.0 RESULTS OF SAMPLE ANALYSIS

3.1 Asbestos PLM Results – ACM Identified

A total of 24 samples were collected during the survey. All samples collected during the survey were analyzed by Polarized Light Microscopy (PLM) Method 600/R-93/116. EPA and OSHA regulations define ACM as "any material that contains greater than 1% asbestos". Laboratory analysis showed that none of the samples tested at levels greater than 1%.

Gaskets on the piping in the mechanical building were presumed to be asbestos containing material (PACM).

Asbestos sample results are presented in Table 1.

3.2 Lead Niton XL Spectrum Analyzer Results

A total of 59 samples for lead based paint were analyzed using a Niton XL3t Gold Spectrum Analyzer (XRF). Lead based paint is defined by EPA, under regulation 40 CFR 745 as paint containing 1.0 mg/cm² or more of lead. None of the samples contained lead above the EPA limit.

Lead sample results are presented in Table 2.

Table 1: PLM Analysis Results

Tuble 1. 1 Livi Miniyoto Resulto								
Bulk sample #	Room/location	Description of Material	Condition of Material	Friable/Non Friable	LA Testing Results			
B0523-01	Office Area #1	Ceiling Tile	Good	Non Friable	None Detected			
B0523-02	Main Office Area	Ceiling Tile	Good	Non Friable	None Detected			
B0523-03	Back Area Hallway	Ceiling Tile	Good	Non Friable	None Detected			
B0523-04	Common Area	GWB/JC	Good	Non Friable	None Detected			
		2nd Layer			None Detected			
		3rd Layer			None Detected			
B0523-05	Common Area	Cove Base Mastic	Good	Non Friable	None Detected			
		2nd Layer			None Detected			
B0523-06	Common Area	Carpet Glue	Good	Non Friable	None Detected			
B0523-07	Office Area #3	GWB/JC	Good	Non Friable	None Detected			
		2nd Layer			None Detected			
B0523-08	Office Area #3	Cove Base Mastic	Good	Non Friable	None Detected			
B0523-09	Office Area #1	GWB/JC	Good	Non Friable	None Detected			
		2nd Layer			None Detected			
B0523-10	Office Area #1	Cove Base Mastic	Good	Non Friable	None Detected			
		2nd Layer			None Detected			
		3rd Layer			None Detected			
B0523-11	Men's Restroom	Vinyl Flooring	Good	Non Friable	None Detected			
		2nd Layer			None Detected			
		3rd Layer			None Detected			
B0523-12	Men's Restroom	Cove Base Mastic	Good	Non Friable	None Detected			
		2nd Layer			None Detected			
B0523-13	Common Area wall	Wall Texture on plywood	Good	Non Friable	None Detected			

Table 1 Continued: PLM Analysis Results

Bulk			Condition of	Friable/Non	LA Testing	
sample #	Room/location	Description of Material	Material	Friable	Results	
B0523-14	Common Area wall	Wall Texture on plywood	Good	Non Friable	None Detected	
		2nd Layer			None Detected	
B0523-15	Common Area by desk	Vinyl Flooring	Good	Non Friable	None Detected	
B0523-16	Storage Closet Back Area	GWB/JC	Good	Non Friable	None Detected	
		2nd Layer			None Detected	
B0523-17	Storage Closet Back Area	Vinyl Flooring	Good	Non Friable	None Detected	
		2nd Layer			None Detected	
		3rd Layer			None Detected	
B0523-18	Storage Closet Back Area	Floor Leveling Compound	Good	Non Friable	None Detected	
	2nd Layer					
B0523-19	Back Area Entrance	GWB/JC	Good	Non Friable	None Detected	
		2nd Layer			None Detected	
		3rd Layer			None Detected	
B0523-20	Unisex Bathroom	Vinyl Flooring	Good	Non Friable	None Detected	
		2nd Layer			None Detected	
		3rd Layer			None Detected	
B0523-21	Office Area #2 Back Area	Vinyl Flooring	Good	Non Friable	None Detected	
		2nd Layer			None Detected	
		3rd Layer			None Detected	
		4th Layer			None Detected	
		5th Layer			None Detected	
		Exterior				
B0523-22	Front Entry	Asphalt Roofing	Good	Non Friable	None Detected	
B0523-23	Back Area Entry	Asphalt Roofing	Good	Non Friable	None Detected	
B0523-24	Back Area window	Window Caulking	Good	Non Friable	None Detected	

Table 2: Lead Based Paint XRF Results

No	Location	Substrate	Component	Color	Cond.	Test Result	Pb mg/cm ²	Pb Error mg/cm ²
	Calibration					POS	1.02	0.10
	Calibration					POS	1.12	0.10
	Calibration					POS	1.01	0.10
			Inte	erior				
9	Hallway	GWB	Wall	Off White	Good	Negative	< LOD	0.03
10	Hallway	GWB	Wall	Off White	Good	Negative	< LOD	0.03
11	Hallway	GWB	Door	Off White	Good	Negative	< LOD	0.03
12	Hallway	GWB	Wall	Off White	Good	Negative	< LOD	0.03
13	Office #3	GWB	Wall	Off White	Good	Negative	< LOD	0.03
14	Office #3	GWB	Wall	Off White	Good	Negative	< LOD	0.03
15	Office #3	GWB	Wall	Off White	Good	Negative	< LOD	0.03
16	Office #3	GWB	Wall	Off White	Good	Negative	< LOD	0.03
17	Hallway	GWB	Wall	Off White	Good	Negative	< LOD	0.03
18	Office #2	GWB	Wall	Off White	Good	Negative	< LOD	0.03
19	Office #2	GWB	Wall	Off White	Good	Negative	< LOD	0.03
20	Office #2	GWB	Wall	Off White	Good	Negative	< LOD	0.03
21	Office #2	GWB	Wall	Off White	Good	Negative	< LOD	0.03
22	Office #1	GWB	Wall	Off White	Good	Negative	< LOD	0.03
23	Office #1	GWB	Wall	Off White	Good	Negative	< LOD	0.03
24	Office #1	GWB	Wall	Light Blue	Good	Negative	< LOD	0.05
25	Office #1	GWB	Wall	Off White	Good	Negative	< LOD	0.08
26	Hallway	GWB	Wall	Off White	Good	Negative	< LOD	0.03
27	Men's Restroom	GWB	Wall	Off White	Good	Negative	< LOD	0.03

Table 2: Lead Based Paint XRF Results Continued

No	Location	Substrate	Component	Color	Cond.	Test Result	Pb mg/cm ²	Pb Error mg/cm ²
28	Men's Restroom	GWB	Wall	Off White	Good	Negative	< LOD	0.03
29	Men's Restroom	GWB	Wall	Off White	Good	Negative	< LOD	0.03
30	Men's Restroom	GWB	Wall	Off White	Good	Negative	< LOD	0.03
31	Women's Restroom	GWB	Wall	Off White	Good	Negative	< LOD	0.03
32	Women's Restroom	GWB	Wall	Off White	Good	Negative	< LOD	0.03
33	Women's Restroom	GWB	Wall	Off White	Good	Negative	< LOD	0.03
34	Women's Restroom	GWB	Wall	Off White	Good	Negative	< LOD	0.03
35	Hallway	GWB	Wall	Blue	Good	Negative	< LOD	0.03
36	Hallway	GWB	Wall	Blue	Good	Negative	< LOD	0.03
37	Hallway	GWB	Wall	Blue	Good	Negative	< LOD	0.03
38	Common Area	Wood	Trim	Green	Good	Negative	< LOD	0.03
39	Common Area	GWB	Wall	White	Good	Negative	< LOD	0.03
40	Common Area	Wood	Trim	Green	Good	Negative	< LOD	0.04
41	Common Area	Wood	Casing	White	Good	Negative	< LOD	0.03
42	Common Area	Wood	Wall	White	Good	Negative	< LOD	0.04
43	Common Area	Wood	Trim	Green	Good	Negative	< LOD	0.03
44	Back Area	Wood	Casing	White	Good	Negative	< LOD	0.03
45	Back Area	Wood	Wall	White	Good	Negative	< LOD	0.03
46	Back Area	Wood	Trim	Green	Good	Negative	< LOD	0.03
47	Back Area	Wood	Casing	Green	Good	Negative	< LOD	0.03
48	Back Area	Wood	Wall	White	Good	Negative	< LOD	0.03
49	Office #5	Wood	Casing	Green	Good	Negative	< LOD	0.03

Table 2: Lead Based Paint XRF Results Continued

No	Location	Substrate	Component	Color	Cond.	Test Result	Pb mg/cm²	Pb Error mg/cm²
50	Office #5	Wood	Door Casing	White	Good	Negative	< LOD	0.03
51	Office #5	Wood	Casing	Green	Good	Negative	< LOD	0.03
52	Office #5	GWB	Wall	White	Good	Negative	< LOD	0.03
53	Office #5	GWB	Wall	White	Good	Negative	< LOD	0.08
54	Office #5	Wood	Trim	White	Good	Negative	< LOD	0.03
55	Office #5	GWB	Wall	Green	Good	Negative	< LOD	0.03
56	Office #5	GWB	Wall	Tan	Good	Negative	< LOD	0.03
57	Mech Room	Wood	Door Casing	Brown	Good	Negative	< LOD	0.03
58	Mech Room	Wood	Trim	White	Good	Negative	< LOD	0.03
59	Mech Room	Wood	Wall	Light Green	Good	Negative	< LOD	0.03
60	Mech Room	Wood	Wall	Brown	Good	Negative	< LOD	0.03
61	Unisex Bathroom	Wood	Wall	Off White	Good	Negative	< LOD	0.03
62	Unisex Bathroom	Wood	Wall	Off White	Good	Negative	< LOD	0.05
63	Unisex Bathroom	Wood	Wall	Off White	Good	Negative	< LOD	0.03
64	Unisex Bathroom	Wood	Wall	White	Good	Negative	< LOD	0.03
65	Unisex Bathroom	Wood	Stall	White	Good	Negative	< LOD	0.03
66	Office #4	Wood	Wall	White	Good	Negative	< LOD	0.03
67	Office #4	Wood	Wall	White	Good	Negative	< LOD	0.03
68	Office #4	Wood	Wall	White	Good	Negative	< LOD	0.03
	Exterior							
69	D	Wood	T-111	Light Blue	Good	Negative	< LOD	0.03
70	D	Wood	T-111	Light Blue	Good	Negative	< LOD	0.03
71	D	Wood	T-111	Light Blue	Good	Negative	< LOD	0.08
72	D	Wood	T-111	Light Blue	Good	Negative	< LOD	0.03

Table 2: Lead Based Paint XRF Results Continued

			Lead Based I diffe			Test	Pb	Pb Error
No	Location	Substrate	Component	Color	Cond.	Result	mg/cm²	mg/cm²
73	A	Wood	Deck	Blue	Good	Negative	< LOD	0.03
74	А	Wood	T-111	Light Blue	Good	Negative	< LOD	0.03
75	Α	Wood	T-111	Light Blue	Good	Negative	< LOD	0.03
76	А	Wood	T-111	Light Blue	Good	Negative	< LOD	0.03
77	В	Wood	Window Trim	Blue	Good	Negative	< LOD	0.03
78	В	Wood	Window Trim	Blue	Good	Negative	< LOD	0.03
79	В	Wood	T-111	Light Blue	Good	Negative	< LOD	0.03
80	С	Wood	T-111	Light Blue	Good	Negative	< LOD	0.07
81	С	Wood	T-111	Light Blue	Good	Negative	< LOD	0.03
82	С	Wood	Deck	Blue	Good	Negative	< LOD	0.03
83	С	Wood	Deck	Blue	Good	Negative	< LOD	0.03
84	С	Wood	Railing	Blue	Good	Negative	< LOD	0.03
85	С	Wood	Railing	Blue	Good	Negative	< LOD	0.03
86	С	Wood	Spindle	Blue	Good	Negative	< LOD	0.03
87	С	Wood	Spindle	Blue	Good	Negative	< LOD	0.03
88	С	Wood	T-111	Light Blue	Good	Negative	< LOD	0.03
89	D	Wood	T-111	Light Blue	Good	Negative	< LOD	0.03
90	D	Wood	T-111	Light Blue	Good	Negative	< LOD	0.03
91	D	Wood	T-111	Light Blue	Good	Negative	< LOD	0.03
92	D	Wood	T-111	Light Blue	Good	Negative	< LOD	0.03
93	Α	Wood	T-111	Light Blue	Good	Negative	< LOD	0.03
94	A	Wood	Railing	Blue	Good	Negative	< LOD	0.03
95	Α	Wood	Railing	Blue	Good	Negative	< LOD	0.03
	Calibration					Positive	1.06	0.10
	Calibration					Positive	1.08	0.10
	Calibration					Positive	1.05	0.10

4.0 RECOMMENDATIONS

Review of analytical results from Satori's inspection revealed that none of the materials tested contained asbestos greater than 1%.

Satori did not identify any interior or exterior components of the building that tested at concentrations greater than 1.0 mg/cm² of lead.

5.0 SUMMARY

This report presents the findings of the Homer Harbormaster HMBS completed by Satori Group, Inc. It contains contract and introductory information, regulatory framework for hazardous building materials, sampling methods and results, and removal regulatory requirements.

5.1 Limitations

This HBMS has been prepared for the exclusive use of the CoH at this specific location. Any use which a third party makes of this report, or any reliance on or decisions to be made based on it, are the responsibility of such third parties. Satori Group, Inc. accepts no responsibility for damages, if any, suffered by any third party as a result of decisions made or actions based on this report. This report is based upon and conducted in accordance with EPA rules in effect at the time of this inspection. Satori has no duty to update this report based on subsequent regulatory changes.

Satori is not responsible for conditions or consequences arising from relevant facts that were concealed, withheld, or not fully disclosed at the time the report was prepared. Areas not accessible at the time of the inspection are excluded from this report. Satori also notes that the facts and conditions referenced in this report may change over time, and that the conclusions set forth here are applicable to the facts and conditions as described only at the time of this report.

We believe that the conditions stated here are factual, but no guarantee is made or implied.

Alan Caldwell #T-25493-4357

Un M Calsell

AK-R-8641-4

APPENDIX A: CHAIN OF CUSTODY RECORDS



Asbestos Chain of Custody EMSL Order Number (Lab Use Only):

321511452-

LATESTING 520 MISSION STREET SOUTH PASADENA, CA 91030

> PHONE: (800)-303-0047 FAX: (323)-254-9962

Company :Satori Group, Inc 32EHS	30		EMSL-Bill to: Same Different If Bill to is Different note instructions in Comments**					
Street:1310 E. 66th Avenue, Suite 2			Thi	rd Partv I	3illina re	eauires writt	en authorizatio	n from third party
City:Anchorage	State/P	Province:AK	Zip/Post					y: United States
Report To (Name):Alan Caldwell			Telephone #: 907-332-0456					
Email Address: acaldwell@gosator	i.com; ak	(ersten@gosatori	<u> </u>					hase Order:
Project Name/Number: 300910					Results	s: 🔲 Fax		☐Mail
U.S. State Samples Taken: Alaska			Connect				nercial R	esidential
3 Hour 6 Hour		around Time (TA			se Che		1 7 - 4 - 4 - 4	
*For TEM Air 3 hr through 6 hr, please call a	24 Hour head to sch	48 Hour	nium charge	Hour	<u>I ⊔</u> TEM A	96 Hour HERA or EP	1 Weel	You will be asked to sign
an authorization form for this service	. An <u>alysis</u>	completed in accordar	nce with EMS	L's Terms	and Co	onditions loca	ited in the Analy	rtical Price Guide.
PCM - Air Check if samples are fr	om NY	<u>TEM – Air</u>			nly)	TEM-D	_	
│			FR, Part 70	33		I =	ovac - ASTM	
		│ □ NIOSH 7402					- ASTM D64	
PLM - Bulk (reporting limit) ☑ PLM EPA 600/R-93/116 (<1%)		EPA Level II						(EPA 600/J-93/167)
PLM EPA 000/R-93/116 (<1%)		☐ ISO 10312					ck/Vermicul	_
			Б					A (0.25% sensitivity)
□ 400 (<0.25%) □ 1000 (<0.1%) □ NYS NOI				ble NV		4		B (0.1% sensitivity) B (0.1% sensitivity)
Point Count w/Gravimetric	☐ Chatfield SOF	•	adic-ivi,	,			• • • •	
☐ 400 (<0.25%) ☐ 1000 (<0.1%)	☐ TEM Mass Analysis-EPA 600 sec. 2.5			4	☐ TEM CARB 435 - C (0.01% sensitivity) ☐ TEM Qual. via Filtration Technique			
☐ NYS 198.1 (friable in NY)	TEM Water: El			o. 2.0			op-Mount Technique	
NYS 198.6 NOB (non-friable-NY)		·	□Waste	☐ Drink	ina	Other:		op mount roomingo
☐ NIOSH 9002 (<1%)		All Fiber Sizes [•			
☐ Check For Positive Stop – Clear	y Identify					Air Sampl	es): 🗌 0.8	µm □ 0.45μm
Samplers Name: Ann (Ann)	-11			ers Sign		/he.	11/1/	
The Chian	<u> </u>		Campi	ars orgi	ature.	11/100	e/Area (Air)	Date/Time
Sample #		Sample Description	on				# (Bulk)	Sampled
Branco Giling	tile o	FFILE AUA						5/3/15 11.Au
BOS 23-02 Ceiling	zile	MAIN ALLA						1
B0523.03 Ceili	y Tile	Comman A	tea					
-04 6w3/30	<u>_off:</u>	ce AleA						
-05 Cove 6	Are 1	MASTIC			_			
-06 Cuyer	Mes	<u> </u>						
-07 6BB	JC	Office Asea						
-08 Cove ,	BASE 1	MASTIC				ļ		d
Client Sample # (s): _の533つ		-	B0523	24		Total # of	Samples:	24
Relinquished (Client): Le W.	WW .		5/06/				Time	: 10 An
Received (Lab):	CEN	SUJ Date:	51	7-15	- >		Time	. 9=30A1
Comments/Special Instructions:	10.	71 496	7	<u>,</u>			· mie	. /-/-/
<u> </u>	L	1 10						

Controlled Document - Asbestos COC - R5 - 1/11/2012

Page 1 of _____ pages

44

Asbestos Testing Chain of Custody

LA Testing Order Number(Lab Use of 2):2 15 11 4 5 2 -

South Pasadena, CA-Los Angeles County 520 Mission Street South Pasadena, CA 91030

South Pasadena, CA 91030 PHONE: 1-800-303-0047 FAX: 323-254-9982

Sample #	Sample Description	Volume/Area (Air) HA # (Bulk)	Date/Time Sampled
B0523-09	6W8/3C		5/23/15 (W
-10	Cove BAR MASTIC		
-//	Viryl flooring Pertran		
~12	Cove Base MASTIC		
~13	Wall terrine on wood wall		
-14	Wall become as wood wall		
~15	Viny / Floory		
-16	6w8/sc		
<u>-17</u>	Ulry 1 Floring		
~18	Flooring		
-19	600B/JC / cove 1549 Mustic		
-20	Vinyl Floorly Restroom		
اډ-	Viryl Flooring		
-22	Asphalt Raxing		
-23	Aspert Rowing		
-24	Corelky window white		

Page ___ of ___ Pages

Controlled Document - Asbestos Testing COC - A1 0 - 11/29/2009

2

APPENDIX B: LA TESTING LABORATORY RESULTS

ProjectID:

CustomerPO:

Attn: Alan Caldwell Satori Group, Inc. 1310 East 66th Avenue Suite #2 Anchorage, AK 99518

(907) 332-0456 Phone:

Fax:

05/27/15 9:30 AM

Analysis Date: 5/28/2015

Collected:

Received:

Project: 30096

Test Report: Asbestos Analysis of Bulk Materials via EPA 600/R-93/116 Method using **Polarized Light Microscopy**

				Non-Asbe	<u>estos</u>	<u>Asbestos</u>
Sample	Description	Appearance	%	Fibrous	% Non-Fibrous	% Type
B0523-01	CEILING TILE	White/Beige	50%	Cellulose	20% Perlite	None Detected
321511452-0001	OFFICE AREA	Fibrous Heterogeneous	20%	Min. Wool	10% Non-fibrous (other)	
B0523-02	CEILING TILE	White/Beige	50%	Cellulose	20% Perlite	None Detected
321511452-0002	MAIN AREA	Fibrous Heterogeneous	20%	Min. Wool	10% Non-fibrous (other)	
B0523-03	CEILING TILE	Brown/White	50%	Cellulose	20% Perlite	None Detected
321511452-0003	COMMON AREA	Fibrous Heterogeneous	20%	Min. Wool	10% Non-fibrous (other)	
B0523-04-Drywall	GWB/JC OFFICE AREA	Brown/White	20%	Cellulose	80% Non-fibrous (other)	None Detected
321511452-0004		Fibrous Heterogeneous				
B0523-04-Joint	GWB/JC OFFICE	White			100% Non-fibrous (other)	None Detected
Compound	AREA	Non-Fibrous				
321511452-0004A		Homogeneous				
B0523-04-Caulk	GWB/JC OFFICE	White			100% Non-fibrous (other)	None Detected
321511452-0004B	AREA	Non-Fibrous Homogeneous				
B0523-05-Mastic 1	COVEBASE	White			100% Non-fibrous (other)	None Detected
321511452-0005	MASTIC	Non-Fibrous Homogeneous				
B0523-05-Mastic 2		Brown	5%	Wollastonite	95% Non-fibrous (other)	None Detected
321511452-0005A	MASTIC	Non-Fibrous Homogeneous				

Analyst(s)

Francisco Moreno (12) Kieu-anh Pham Duong (38)

Jerry Drapala Ph.D, Laboratory Manager or other approved signatory

EMSL maintains liability limited to cost of analysis. This report relates only to the samples reported and may not be reproduced, except in full, without written approval by EMSL. EMSL bears no responsibility for sample collection activities or analytical method limitations. Interpretation and use of test results are the responsibility of the client. This report must not be used by the client to claim product certification, approval, or endorsement by NVLAP, NIST or any agency of the federal government. Non-friable organically bound materials present a problem matrix and therefore EMSL recommends gravimetric reduction prior to analysis. Samples received in good condition unless otherwise noted. Estimated accuracy, precision and uncertainty data available upon request. Unless requested by the client, building materials manufactured with multiple layers (i.e. linoleum, wallboard, etc.) are reported as a single sample. Reporting limit is 1% Samples analyzed by LA Testing South Pasadena, CA NVLAP Lab Code 200232-0, CA ELAP 2283

ProjectID:

32EHS30

CustomerPO:

(907) 332-0456 Phone:

Received: 05/27/15 9:30 AM 5/28/2015

Analysis Date:

Collected:

Fax:

Project: 30096

Attn: Alan Caldwell

Suite #2

Satori Group, Inc.

1310 East 66th Avenue

Anchorage, AK 99518

Test Report: Asbestos Analysis of Bulk Materials via EPA 600/R-93/116 Method using **Polarized Light Microscopy**

				Non-Asi	<u>oestos</u>	<u>Asbestos</u>
Sample	Description	Appearance	%	Fibrous	% Non-Fibrous	% Type
B0523-06	CARPET MASTIC	Yellow	3%	Cellulose	97% Non-fibrous (other)	None Detected
321511452-0006		Non-Fibrous Homogeneous				
B0523-07-GWB	6BB/JC OFFICE	Brown/White	20%	Cellulose	80% Non-fibrous (other)	None Detected
321511452-0007	AREA	Fibrous Heterogeneous				
B0523-07-Joint	6BB/JC OFFICE	Beige			100% Non-fibrous (other)	None Detected
Compound	AREA	Non-Fibrous				
321511452-0007A		Homogeneous				
B0523-08	COVEBASE MASTIC	White			100% Non-fibrous (other)	None Detected
321511452-0008		Non-Fibrous Homogeneous				
B0523-09-GWB	GWB/JC	Brown/White	20%	Cellulose	80% Non-fibrous (other)	None Detected
321511452-0009		Fibrous Heterogeneous				
B0523-09-Joint	GWB/JC	Beige			100% Non-fibrous (other)	None Detected
Compound 321511452-0009A		Non-Fibrous				
321511452-0009A		Homogeneous				
B0523-10-Cove	COVEBASE	Black			100% Non-fibrous (other)	None Detected
Base	MASTIC	Non-Fibrous				
321511452-0010		Homogeneous				
B0523-10-Mastic	COVEBASE	Beige			100% Non-fibrous (other)	None Detected
321511452-0010A	MASTIC	Non-Fibrous Homogeneous				

Ana	lvst(s)

Francisco Moreno (12) Kieu-anh Pham Duong (38)

Jerry Drapala Ph.D, Laboratory Manager or other approved signatory

EMSL maintains liability limited to cost of analysis. This report relates only to the samples reported and may not be reproduced, except in full, without written approval by EMSL. EMSL bears no responsibility for sample collection activities or analytical method limitations. Interpretation and use of test results are the responsibility of the client. This report must not be used by the client to claim product certification, approval, or endorsement by NVLAP, NIST or any agency of the federal government. Non-friable organically bound materials present a problem matrix and therefore EMSL recommends gravimetric reduction prior to analysis. Samples received in good condition unless otherwise noted. Estimated accuracy, precision and uncertainty data available upon request. Unless requested by the client, building materials manufactured with multiple layers (i.e. linoleum, wallboard, etc.) are reported as a single sample. Reporting limit is 1% Samples analyzed by LA Testing South Pasadena, CA NVLAP Lab Code 200232-0, CA ELAP 2283

32EHS30

CustomerPO: ProjectID:

Attn: Alan Caldwell Satori Group, Inc. 1310 East 66th Avenue Suite #2 Anchorage, AK 99518

(907) 332-0456 Phone:

Fax:

05/27/15 9:30 AM

Analysis Date: 5/28/2015

Collected:

Received:

Project: 30096

Test Report: Asbestos Analysis of Bulk Materials via EPA 600/R-93/116 Method using **Polarized Light Microscopy**

				Non-Asbe	estos	<u>Asbestos</u>	
Sample	Description	Appearance	%	Fibrous	% Non-Fibrous	% Type	
B0523-10-Joint Compound	COVEBASE MASTIC	Beige Non-Fibrous			100% Non-fibrous (other)	None Detected	
321511452-0010B		Homogeneous					
B0523-11-Vinyl	VINYL FLOORING	Gray	20%	Cellulose	70% Non-fibrous (other)	None Detected	
Flooring	RESTROOM	Fibrous	5%	Glass			
321511452-0011		Heterogeneous	5%	Synthetic			
B0523-11-Mastic	VINYL FLOORING RESTROOM	Black/Beige			100% Non-fibrous (other)	None Detected	
321511452-0011A		Non-Fibrous Heterogeneous					
B0523-11-Wood	VINYL FLOORING	Tan	95%	Cellulose	5% Non-fibrous (other)	None Detected	
Floor	RESTROOM	Fibrous					
321511452-0011B		Homogeneous					
B0523-12-Mastic 1	COVEBASE	Yellow			100% Non-fibrous (other)	None Detected	
321511452-0012	MASTIC	Non-Fibrous Homogeneous					
B0523-12-Mastic 2		Brown	5%	Wollastonite	95% Non-fibrous (other)	None Detected	
321511452-0012A	MASTIC	Non-Fibrous Homogeneous					
B0523-13-Paint	WALL TEXTURE	White			100% Non-fibrous (other)	None Detected	
321511452-0013	ON WOOD WALL	Non-Fibrous Homogeneous					
			Insufficient	texture present for ana	lysis.		

Analyst(s)

Francisco Moreno (12) Kieu-anh Pham Duong (38)

Jerry Drapala Ph.D, Laboratory Manager or other approved signatory

EMSL maintains liability limited to cost of analysis. This report relates only to the samples reported and may not be reproduced, except in full, without written approval by EMSL. EMSL bears no responsibility for sample collection activities or analytical method limitations. Interpretation and use of test results are the responsibility of the client. This report must not be used by the client to claim product certification, approval, or endorsement by NVLAP, NIST or any agency of the federal government. Non-friable organically bound materials present a problem matrix and therefore EMSL recommends gravimetric reduction prior to analysis. Samples received in good condition unless otherwise noted. Estimated accuracy, precision and uncertainty data available upon request. Unless requested by the client, building materials manufactured with multiple layers (i.e. linoleum, wallboard, etc.) are reported as a single sample. Reporting limit is 1% Samples analyzed by LA Testing South Pasadena, CA NVLAP Lab Code 200232-0, CA ELAP 2283

32EHS30

CustomerPO: ProjectID:

Attn: Alan Caldwell Satori Group, Inc. 1310 East 66th Avenue Suite #2 Anchorage, AK 99518

Phone: Fax:

(907) 332-0456

Received:

05/27/15 9:30 AM

Analysis Date:

5/28/2015

Collected:

Project: 30096

Test Report: Asbestos Analysis of Bulk Materials via EPA 600/R-93/116 Method using **Polarized Light Microscopy**

	Description			Non-Asl	<u>Asbestos</u>	
Sample		Appearance	%	Fibrous	% Non-Fibrous	% Type
B0523-14- Texture/Paint	WALL TEXTURE ON WOOD WALL	White/Beige Non-Fibrous			100% Non-fibrous (other)	None Detected
321511452-0014		Heterogeneous				
			Unable to	separate		
B0523-14-Mastic	WALL TEXTURE	Brown			100% Non-fibrous (other)	None Detected
321511452-0014A	ON WOOD WALL	Non-Fibrous Homogeneous				
B0523-15-Vinyl	VINYL FLOORING	Gray	20%	Cellulose	75% Non-fibrous (other)	None Detected
Flooring		Fibrous	5%	Synthetic	, ,	
321511452-0015		Heterogeneous		,		
B0523-15-Mastic	VINYL FLOORING	Yellow			100% Non-fibrous (other)	None Detected
321511452-0015A		Non-Fibrous Homogeneous				
B0523-16-GWB	GWB/JC	Brown/White	20%	Cellulose	77% Non-fibrous (other)	None Detected
321511452-0016		Non-Fibrous Heterogeneous	3%	Glass		
B0523-16-Joint Compound	GWB/JC	White Non-Fibrous			100% Non-fibrous (other)	None Detected
321511452-0016A		Homogeneous				
B0523-17-Vinyl	VINYL FLOORING	Beige	20%	Cellulose	75% Non-fibrous (other)	None Detected
Flooring		Fibrous	3%	Glass		
321511452-0017		Heterogeneous	2%	Synthetic		

Analyst(s)

Francisco Moreno (12) Kieu-anh Pham Duong (38)

Jerry Drapala Ph.D, Laboratory Manager or other approved signatory

EMSL maintains liability limited to cost of analysis. This report relates only to the samples reported and may not be reproduced, except in full, without written approval by EMSL. EMSL bears no responsibility for sample collection activities or analytical method limitations. Interpretation and use of test results are the responsibility of the client. This report must not be used by the client to claim product certification, approval, or endorsement by NVLAP, NIST or any agency of the federal government. Non-friable organically bound materials present a problem matrix and therefore EMSL recommends gravimetric reduction prior to analysis. Samples received in good condition unless otherwise noted. Estimated accuracy, precision and uncertainty data available upon request. Unless requested by the client, building materials manufactured with multiple layers (i.e. linoleum, wallboard, etc.) are reported as a single sample. Reporting limit is 1% Samples analyzed by LA Testing South Pasadena, CA NVLAP Lab Code 200232-0, CA ELAP 2283

32EHS30

CustomerPO:

ProjectID:

(907) 332-0456 Phone: Fax:

Received: 05/27/15 9:30 AM Analysis Date: 5/28/2015

Collected:

Project: 30096

Attn: Alan Caldwell

Suite #2

Satori Group, Inc.

1310 East 66th Avenue

Anchorage, AK 99518

Test Report: Asbestos Analysis of Bulk Materials via EPA 600/R-93/116 Method using **Polarized Light Microscopy**

			Non-Asbestos			<u>Asbestos</u>	
Sample	Description	Appearance	%	Fibrous	% Non-Fibrous	% Type	
B0523-17-Mastic 321511452-0017A	VINYL FLOORING	Yellow Non-Fibrous Homogeneous			100% Non-fibrous (other)	None Detected	
B0523-17-Leveling Compound 321511452-0017B	VINYL FLOORING	Gray Non-Fibrous Homogeneous			100% Non-fibrous (other)	None Detected	
B0523-18-Mastic 1 Top 321511452-0018	FLOORING	Yellow Non-Fibrous Homogeneous			100% Non-fibrous (other)	None Detected	
B0523-18-Flooring 321511452-0018A	FLOORING	Gray Non-Fibrous Homogeneous			100% Non-fibrous (other)	None Detected	
B0523-18-Mastic 2 Bottom 321511452-0018B	FLOORING	White Non-Fibrous Homogeneous			100% Non-fibrous (other)	None Detected	
B0523-19-GWB 321511452-0019	GWB/ JC COVEBASE MASTIC	Brown/White Fibrous Heterogeneous	20% 5%		75% Non-fibrous (other)	None Detected	
B0523-19-Joint Compound 321511452-0019A	GWB/ JC COVEBASE MASTIC	White Non-Fibrous Homogeneous			100% Non-fibrous (other)	None Detected	
B0523-19-Mastic 321511452-0019B	GWB/ JC COVEBASE MASTIC	Brown Non-Fibrous Homogeneous	5%	Wollastonite	95% Non-fibrous (other)	None Detected	

Analyst(s)

Francisco Moreno (12) Kieu-anh Pham Duong (38)

Jerry Drapala Ph.D, Laboratory Manager or other approved signatory

EMSL maintains liability limited to cost of analysis. This report relates only to the samples reported and may not be reproduced, except in full, without written approval by EMSL. EMSL bears no responsibility for sample collection activities or analytical method limitations. Interpretation and use of test results are the responsibility of the client. This report must not be used by the client to claim product certification, approval, or endorsement by NVLAP, NIST or any agency of the federal government. Non-friable organically bound materials present a problem matrix and therefore EMSL recommends gravimetric reduction prior to analysis. Samples received in good condition unless otherwise noted. Estimated accuracy, precision and uncertainty data available upon request. Unless requested by the client, building materials manufactured with multiple layers (i.e. linoleum, wallboard, etc.) are reported as a single sample. Reporting limit is 1% Samples analyzed by LA Testing South Pasadena, CA NVLAP Lab Code 200232-0, CA ELAP 2283

32EHS30

CustomerPO:

ProjectID:

Attn: Alan Caldwell Satori Group, Inc. 1310 East 66th Avenue Suite #2

Project: 30096

(907) 332-0456 Phone:

Fax: Received:

05/27/15 9:30 AM

Analysis Date: 5/28/2015

Collected:

Anchorage, AK 99518

Test Report: Asbestos Analysis of Bulk Materials via EPA 600/R-93/116 Method using **Polarized Light Microscopy**

				Non-Asi	<u>Asbestos</u>	
Sample	Description	Appearance	% F	ibrous	% Non-Fibrous	% Type
B0523-20-Vinyl Flooring 321511452-0020	VINYL FLOORING RESTROOM	Fibrous		Cellulose Glass	75% Non-fibrous (other)	None Detected
027077702 0020		Heterogeneous				
B0523-20-Mastic	VINYL FLOORING RESTROOM	Yellow Non-Fibrous			100% Non-fibrous (other)	None Detected
321511452-0020A		Homogeneous				
B0523-20-Leveling Compound	VINYL FLOORING RESTROOM	White Non-Fibrous	5%	Cellulose	95% Non-fibrous (other)	None Detected
321511452-0020B		Homogeneous				
B0523-20-Wood Floor	VINYL FLOORING RESTROOM	Brown Fibrous	95%	Cellulose	5% Non-fibrous (other)	None Detected
321511452-0020C		Homogeneous				
B0523-21-Vinyl Flooring	VINYL FLOORING	Brown Non-Fibrous	10%	Synthetic	90% Non-fibrous (other)	None Detected
321511452-0021		Heterogeneous				
B0523-21-Mastic 1	VINYL FLOORING				100% Non-fibrous (other)	None Detected
321511452-0021A		Non-Fibrous Homogeneous				
B0523-21-Mastic 2	VINYL FLOORING				100% Non-fibrous (other)	None Detected
321511452-0021B		Non-Fibrous Homogeneous				
B0523-21-Leveling Compound	VINYL FLOORING	/			100% Non-fibrous (other)	None Detected
321511452-0021C		Non-Fibrous				
		Homogeneous				

Analyst(s)

Francisco Moreno (12) Kieu-anh Pham Duong (38)

Jerry Drapala Ph.D, Laboratory Manager or other approved signatory

EMSL maintains liability limited to cost of analysis. This report relates only to the samples reported and may not be reproduced, except in full, without written approval by EMSL. EMSL bears no responsibility for sample collection activities or analytical method limitations. Interpretation and use of test results are the responsibility of the client. This report must not be used by the client to claim product certification, approval, or endorsement by NVLAP, NIST or any agency of the federal government. Non-friable organically bound materials present a problem matrix and therefore EMSL recommends gravimetric reduction prior to analysis. Samples received in good condition unless otherwise noted. Estimated accuracy, precision and uncertainty data available upon request. Unless requested by the client, building materials manufactured with multiple layers (i.e. linoleum, wallboard, etc.) are reported as a single sample. Reporting limit is 1% Samples analyzed by LA Testing South Pasadena, CA NVLAP Lab Code 200232-0, CA ELAP 2283

32EHS30

CustomerPO:

ProjectID:

Attn: Alan Caldwell Satori Group, Inc 1310 East 66th Avenue Suite #2 Anchorage, AK 99518

Phone: (907) 332-0456

Fax:

05/27/15 9:30 AM

Analysis Date: 5/28/2015

Collected:

Received:

Project: 30096

Test Report: Asbestos Analysis of Bulk Materials via EPA 600/R-93/116 Method using **Polarized Light Microscopy**

			Non-Asbestos			<u>Asbestos</u>	
Sample	Description	Appearance	%	Fibrous	% Non-Fibrous	% Type	
B0523-21-Wood Floor	VINYL FLOORING	Brown Fibrous	90%	Cellulose	10% Non-fibrous (other)	None Detected	
321511452-0021D		Heterogeneous					
B0523-22	ASPHALT ROOFING	Gray/Black	5%	Glass	95% Non-fibrous (other)	None Detected	
321511452-0022		Fibrous Heterogeneous					
B0523-23	ASPHALT	Black	15%	Glass	85% Non-fibrous (other)	None Detected	
321511452-0023	ROOFING	Fibrous Heterogeneous					
B0523-24	CAULKING	White			100% Non-fibrous (other)	None Detected	
321511452-0024	WINDOW WHITE	Non-Fibrous Homogeneous					

Analyst(s)

Francisco Moreno (12) Kieu-anh Pham Duong (38)

Jerry Drapala Ph.D, Laboratory Manager or other approved signatory

EMSL maintains liability limited to cost of analysis. This report relates only to the samples reported and may not be reproduced, except in full, without written approval by EMSL. EMSL bears no responsibility for sample collection activities or analytical method limitations. Interpretation and use of test results are the responsibility of the client. This report must not be used by the client to claim product certification, approval, or endorsement by NVLAP, NIST or any agency of the federal government. Non-friable organically bound materials present a problem matrix and therefore EMSL recommends gravimetric reduction prior to analysis. Samples received in good condition unless otherwise noted. Estimated accuracy, precision and uncertainty data available upon request. Unless requested by the client, building materials manufactured with multiple layers (i.e. linoleum, wallboard, etc.) are reported as a single sample. Reporting limit is 1% Samples analyzed by LA Testing South Pasadena, CA NVLAP Lab Code 200232-0, CA ELAP 2283

APPENDIX C: PICTURES











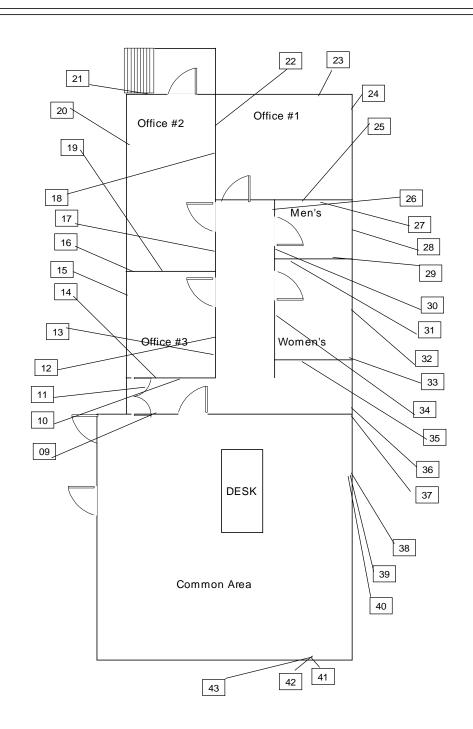






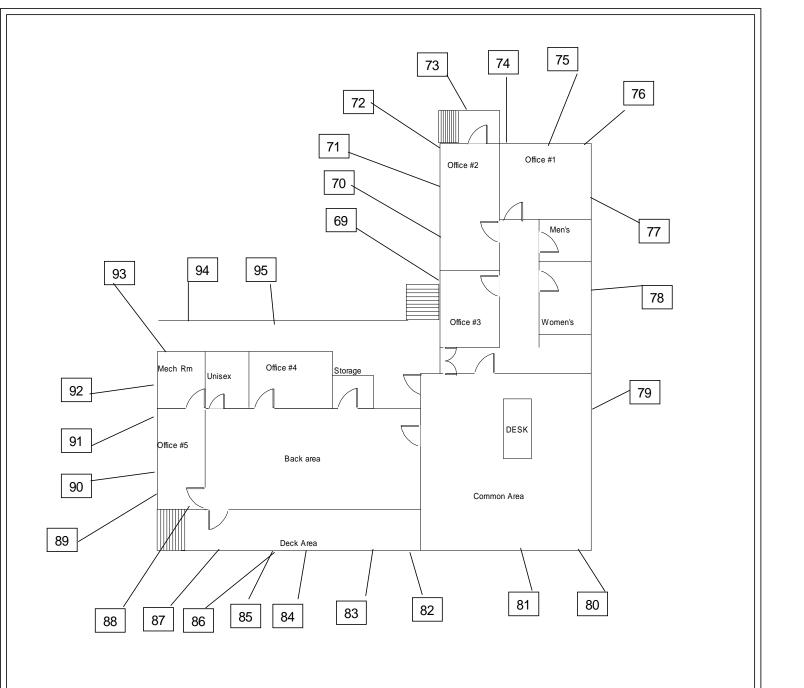


APPENDIX D: SAMPLE DIAGRAMS



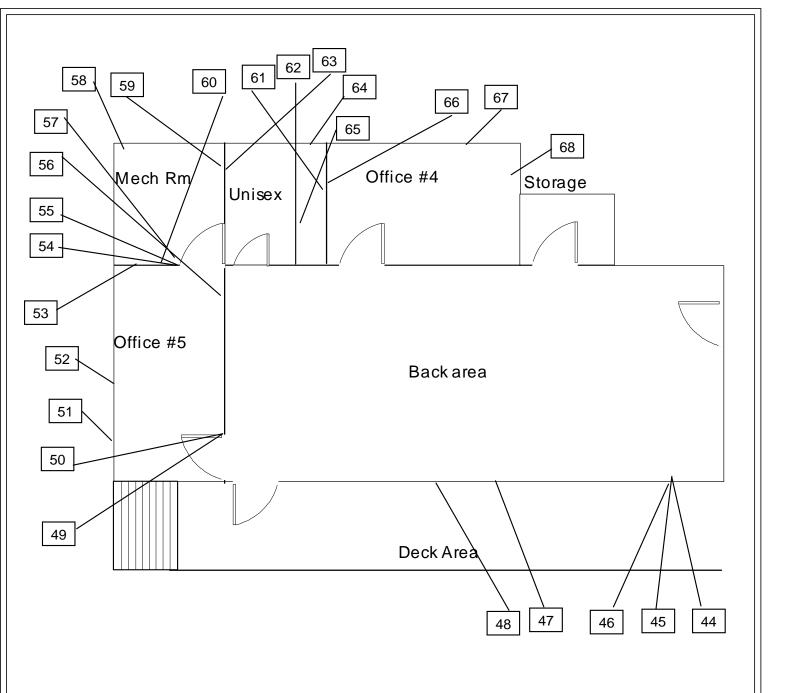
Interior XRF Lead Sample Locations Pt 1





Exterior XRF Lead Sample Locations





Interior XRF Lead Sample Locations Pt 2



APPENDIX E: CERTIFICATIONS

United States Environmental Protection Agency This is to certify that

Alan Michael Caldwell

has fulfilled the requirements of the Toxic Substances Control Act (TSCA) Section 402, and has received certification to conduct leadbased paint activities pursuant to 40 CFR Part 745.226 as a:

Risk Assessor

In the Jurisdiction of:

Alaska

This certification is valid from the date of issuance and expires October 29, 2015

AK-R-8196-4

Certification #

OCT 18 2012

Issued On



Christina Colt, Unit Manager, Solid Waste and Toxics

Office of Air, Waste and Toxics



Certificate of Training

T - 25493 - 4357

Certificate Number

This is to certify that

Alan M. Caldwell

has satisfactorily completed 4 hours

EPA/AHERA Inspector Refresher

In Accordance With 40 CFR Part 763 Subpart E

Class Start Date: 4/9/2015

Class End Date: 4/9/2015

4/9/2015

4/9/2016

Stuart M. Jacques Director

Exam Date

Cert. Exp. Date

Environmental Management Inc. 206 E. Fireweed Lane Suite 201, Anchorage Alaska 99503 907-272-8852

IX. Submittals

(Due within two (2) days after bid)

CONTRACTOR'S QUESTIONNAIRE NOTICE TO CONTRACTORS

Prior to Award, this questionnaire shall be completely filled out for the project upon which a bid is submitted.

A.	FINA	ANCIAL
	1.	Have you ever failed to complete a contract on account of insufficient resources?
	2.	Have you made sufficient arrangements to finance the work?
		If so, with whom and for what amount?
		If so, with what company?
B.	EQU	IPMENT
	1.	Set forth below the equipment which you have available for the work which you propose to do. This equipment should be listed in detail (General statements will not be accepted).
	NO.	ITEMS TYPE SIZE/CAPACITY PRESENT VALUE
	2.	Do you thoroughly understand that in case the contract is awarded to you, you may be required to use any or all of the equipment listed on the work covered by this contract?
	3.	Do you propose to purchase any equipment for use on this project should contract be awarded to you? If so, state type, quantity and approximate cost.
	4.	Do you propose to rent any equipment for this work? If so, state type, quantity, and reason for renting

	5.	Have you made contracts or received firm offers for all necessary materials with the prices used in preparing your proposal?
	6.	Do you intend to plan to subcontract any of the work? If so, what types or portions of the work
		Approximate value \$ Percent of total bid
C.	EXPI	ERIENCE
	1.	How many years has your organization been in business as a general contractor under your present business name?
	2.	How many years experience in construction work has your organization had:
		a) as a General Contractor b) as a Subcontractor
	3.	List previous contracts you have completed of a similar nature to this proposed contract:
		a)
		b)
		d) e)
	4.	List projects which you currently have under contract or expect to have under contract during the life of this contract:
		a)
		b) c)
		Use additional sheets as necessary.
	5.	List your staff you plan to use on this project and the position they will fill for this project (include managerial and clerical personnel that will provide support services).

	STAFF MEMBER POSITION
Sig	gnature: Title:
	JOINT VENTURE
1.	Joint Venture Agreement
2.	A statement signed by authorized person of each party to the joint venture.
3.	Each party to the joint venture shall comply with the requirements for corporations, partnerships or individuals, as applicable.
	PARTNERSHIP
1.	Partnership Agreement
2.	Statement signed by all partners granting authority to the partner signing the Bid.
	CORPORATIONS
1.	Articles of Incorporation – most recent.
2.	By-Laws – most recent.
3.	Resolution of the Board of Directors granting the authority to the officer signing on behalf of the corporation.

X. State of Alaska Labor Rates



Title 36. Public Contracts AS 36.05 & AS 36.10 Wage & Hour Administration Pamphlet No. 600





Department of Labor and Workforce Development

Office of the Commissioner

Post Office Box 111149 Juneau, Alaska 99811 Main: 907.465.2700 fax: 907.465-2784

April 1, 2015

TO ALL CONTRACTING AGENCIES:

At the Alaska Department of Labor and Workforce Development, our goal is putting Alaskans to work. This pamphlet is designed to help contractors awarded public construction contracts understand the most significant laws of the State of Alaska pertaining to prevailing wage and resident hire requirements.

This pamphlet identifies current prevailing wage rates and resident hire classifications for public construction contracts (any construction projects awarded by the State of Alaska or its political subdivisions, such as local governments and certain non-profit organizations). Because these rates may change, this publication is printed in the spring and fall of every year, so please be sure you are using the appropriate rates. The rates published in this edition become effective April 1, 2015.

All projects with a final bid date of April 11, 2015, or later, must pay the prevailing wage rates contained in this pamphlet. As the law now provides, these rates will remain stable during the life of a public construction contract or for 24 calendar months, whichever is shorter. **The 24 months period begins on the date the prime contract is awarded.** Upon expiration of the initial 24-month period, the <u>latest</u> wage rates issued by the department shall become effective for a subsequent 24-month period or until the original contract is completed, whichever occurs first. This process shall be repeated until the original contract is completed.

The term "original contract" means the signed contract that resulted from the original bid and any amendments, including changes of work scope, additions, extensions, change orders, and other instruments agreed to by the parties that have not been subject to subsequent open bid procedures.

If a higher federal rate is required due to partial federal funding or other federal participation, the higher rate must be paid.

For additional copies of this pamphlet, contact the nearest office of the Division of Labor Standards and Safety, Wage and Hour office or the Web address at: http://labor.state.ak.us/lss/pamp600.htm

For questions regarding prevailing wage or resident hire requirements, please contact the nearest Wage and Hour office. These offices are listed on Page xi.

Sincerely,

Commissioner

Table of Contents

Excerpts from Alaska Law

Sec. 36.05.005. Applicabilityi	ii
Sec. 36.05.010. Wage rates on public construction.	ii
Sec. 36.05.040. Filing schedule of employees, wages paid and other information	ii
Sec. 36.05.045. Notice of work and completion; withholding of payment	ii
Sec. 36.05.060. Penalty for violation of this chapter	V
Sec. 36.05.070. Wage rates in specifications and contracts for public works	V
Sec. 36.05.080. Failure to pay agreed wages	V
Sec. 36.05.090. Payment of wages from withheld payments and listing contractors who violate contracts i	v
Sec. 36.05.900. Definition.	V
Additional Information	
Laborer Classification Clarification.	v
Accommodations and Per Diem	V
Apprentice Hiring Requirements	⁄i
Apprentice Ratesv	ii
Fringe Benefit Plansv	ii
Special Prevailing Wage Rate Determinationv	ii
Request for Notice of Proposed Change of Labor Standards Regulations	ii
Alaska Hire Employment Preference	X
Debarment List	ιi
Vage Rates	5

Note to Readers: The statutes and administrative regulations listed in this publication were taken from the official codes, as of the effective date of the publication. However, there may be errors or omissions that have not been identified and changes that occurred after the publication was printed. This publication is intended as an informational guide only and is not intended to serve as a precise statement of the statutes and regulations of the State of Alaska. To be certain of the current laws and regulations, please refer to the official codes.

On the cover: Wrenched DOF Photo by Flickr user LadyDragonflyCC

EXCERPTS FROM ALASKA LAW

(The following statute (36.05.005) applies to projects bid on or after October 20, 2011)

Sec. 36.05.005. Applicability.

This chapter applies only to a public construction contract that exceeds \$25,000.

Sec. 36.05.010. Wage rates on public construction.

A contractor or subcontractor who performs work on a public construction contract in the state shall pay not less than the current prevailing rate of wages for work of a similar nature in the region in which the work is done. The current prevailing rate of wages is that contained in the latest determination of prevailing rate of wages issued by the Department of Labor and Workforce Development at least 10 days before the final date for submission of bids for the contract. The rate shall remain in effect for the life of the contract or for 24 calendar months, whichever is shorter. At the end of the initial 24-month period, if new wage determinations have been issued by the department, the latest wage determination shall become effective for the next 24-month period or until the contract is completed, whichever occurs first. This process shall be repeated until the contract is completed.

Sec. 36.05.040. Filing schedule of employees, wages paid, and other information.

All contractors or subcontractors who perform work on a public construction contract for the state or for a political subdivision of the state shall, before the Friday of every second week, file with the Department of Labor and Workforce Development a sworn affidavit for the previous reporting period, setting out in detail the number of persons employed, wages paid, job classification of each employee, hours worked each day and week, and other information on a form provided by the Department of Labor and Workforce Development.

Sec. 36.05.045. Notice of work and completion; withholding of payment.

- (a) Before commencing work on a public construction contract, the person entering into the contract with a contracting agency shall designate a primary contractor for purposes of this section. Before work commences, the primary contractor shall file a notice of work with the Department of Labor and Workforce Development. The notice of work must list work to be performed under the public construction contract by each contractor who will perform any portion of work on the contract and the contract price being paid to each contractor. The primary contractor shall pay all filing fees for each contractor performing work on the contract, including a filing fee based on the contract price being paid for work performed by the primary contractor's employees. The filing fee payable shall be the sum of all fees calculated for each contractor. The filing fee shall be one percent of each contractor's contract price. The total filing fee payable by the primary contractor under this subsection may not exceed \$5,000. In this subsection, "contractor" means an employer who is using employees to perform work on the public construction contract under the contract or a subcontract.
- (b) Upon completion of all work on the public construction contract, the primary contractor shall file with the Department of Labor and Workforce Development a notice of completion together with payment of any additional filing fees owed due to increased contract amounts. Within 30 days after the department's receipt of the primary contractor's notice of completion, the department shall inform the contracting agency of the amount, if any, to be withheld from the final payment.
- (c) A contracting agency
 - (1) may release final payment of a public construction contract to the extent that the agency has received verification from the Department of Labor and Workforce Development that
 - (A) the primary contractor has complied with (a) and (b) of this section;
 - (B) the Department of Labor and Workforce Development is not conducting an investigation under this title; and
 - (C) the Department of Labor and Workforce Development has not issued a notice of a violation of this chapter to the primary contractor or any other contractors working on the public construction contract; and

- (2) shall withhold from the final payment an amount sufficient to pay the department's estimate of what may be needed to compensate the employees of any contractors under investigation on this construction contract, and any unpaid filing fees.
- (d) The notice and filing fee required under (a) of this section may be filed after work has begun if
 - (1) The public construction contract is for work undertaken in immediate response to an emergency; and
 - (2) The notice and fees are filed not later than 14 days after the work has begun.
- (e) A false statement made on a notice required by this section is punishable under AS 11.56.210.

Sec. 36.05.060. Penalty for violation of this chapter.

A contractor who violates this chapter is guilty of a misdemeanor and upon conviction is punishable by a fine of not less than \$100 nor more than \$1,000, or by imprisonment for not less than 10 days nor more than 90 days, or by both. Each day a violation exists constitutes a separate offense.

Sec. 36.05.070. Wage rates in specifications and contracts for public works.

- (a) The advertised specifications for a public construction contract that requires or involves the employment of mechanics, laborers, or field surveyors must contain a provision stating the minimum wages to be paid various classes of laborers, mechanics, or field surveyors and that the rate of wages shall be adjusted to the wage rate under <u>AS 36.05.010</u>.
- (b) Repealed by §17 ch 142 SLA 1972.
- (c) A public construction contract under (a) of this section must contain provisions that
 - (1) the contractor or subcontractors of the contractor shall pay all employees unconditionally and not less than once a week;
 - (2) wages may not be less than those stated in the advertised specifications, regardless of the contractual relationship between the contractor or subcontractors and laborers, mechanics, or field surveyors;
 - (3) the scale of wages to be paid shall be posted by the contractor in a prominent and easily accessible place at the site of the work;
 - (4) the state or a political subdivision shall withhold so much of the accrued payments as is necessary to pay to laborers, mechanics, or field surveyors employed by the contractor or subcontractors the difference between
 - (A) the rates of wages required by the contract to be paid laborers, mechanics, or field surveyors on the work; and
 - (B) the rates of wages in fact received by laborers, mechanics, or field surveyors.

Sec. 36.05.080. Failure to pay agreed wages.

Every contract within the scope of AS 36.05.070 shall contain a provision that if it is found that a laborer, mechanic, or field surveyor employed by the contractor or subcontractor has been or is being paid a rate of wages less than the rate of wages required by the contract to be paid, the state or its political subdivision may, by written notice to the contractor, terminate the contractor's right to proceed with the work or the part of the work for which there is a failure to pay the required wages and to prosecute the work to completion by contract or otherwise, and the contractor's sureties are liable to the state or its political subdivision for excess costs for completing the work.

Sec. 36.05.090. Payment of wages from withheld payments and listing contractors who violate contracts.

- (a) The state disbursing officer in the case of a state public construction contract and the local fiscal officer in the case of a political subdivision public construction contract shall pay directly to laborers, mechanics, or field surveyors from accrued payments withheld under the terms of the contract the wages due laborers, mechanics, or field surveyors under <u>AS 36.05.070.</u>
- (b) The state disbursing officer or the local fiscal officer shall distribute to all departments of the state government and to all political subdivisions of the state a list giving the names of persons who have disregarded their obligations to employees. A person appearing on this list and a firm, corporation,

partnership, or association in which the person has an interest may not work as a contractor or subcontractor on a public construction contract for the state or a political subdivision of the state until three years after the date of publication of the list. If the accrued payments withheld under the contract are insufficient to reimburse all the laborers, mechanics, or field surveyors with respect to whom there has been a failure to pay the wages required under AS 36.05.070, the laborers, mechanics, or field surveyors have the right of action or intervention or both against the contractor and the contractor's sureties conferred by law upon persons furnishing labor or materials, and in the proceedings it is not a defense that the laborers, mechanics, or field surveyors accepted or agreed to accept less than the required rate of wages or voluntarily made refunds.


Sec. 36.05.900. Definition.

In this chapter, "contracting agency" means the state or a political subdivision of the state that has entered into a public construction contract with a contractor.

ADDITIONAL INFORMATION

LABORER CLASSIFICATION CLARIFICATION

The laborer rates categorized in class code S1201-S1206 apply in one area of Alaska; the area that is south of N63 latitude and west of W138 Longitude. The laborer rates categorized in class code N1201-N1206 apply in two areas of Alaska; the Alaska areas north of N63 latitude and east of W138 longitude. The following graphic representations should assist with clarifying the applicable wage rate categories:



ACCOMMODATIONS AND PER DIEM

The Alaska Department of Labor and Workforce Development has adopted a per diem requirement for blocklayers, bricklayers, carpenters, dredgemen, heat & frost insulators/asbestos workers, ironworkers, laborers, operative plasterers & cement masons, painters, piledrivers, power equipment operators, roofers, surveyors, truck

drivers/surveyors, and tunnel workers. This per diem rate creates an allowable alternative to providing board and lodging under the following conditions:

Employer-Provided Camp or Suitable Accommodations

Unless otherwise approved by the Commissioner, the employer shall ensure that a worker who is employed on a project that is 65 road miles or more from the international airport in either Fairbanks, Juneau or Anchorage or is inaccessible by road in a 2-wheel drive vehicle and who is not a domiciled resident of the locality of the project shall receive meals and lodging. Lodging shall be in accordance with all applicable state and federal laws. In cases where the project site is not road accessible, but the employee can reasonably get to the project worksite from their permanent residence within one hour, the Commissioner may waive these requirements for that employee upon a written request from the employer.

The term "domiciled resident" means a person living within 65 road miles of the project, or in the case of a highway project, the mid-point of the project, for at least 12 consecutive months prior to the award of the project. However, if the employer or person provides sufficient evidence to convince the department that a person has established a permanent residence and an intent to remain indefinitely within the distance to be considered a "domiciled resident," the employer shall not be required to provide meals and lodging or pay per diem.

Where the employer provides or furnishes board, lodging or any other facility, the cost or amount thereof shall not be considered or included as part of the required prevailing wage basic hourly rate and cannot be applied to meet other fringe benefit requirements. The taxability of employer provided board and lodging shall be determined by the appropriate taxation enforcement authority.

Per Diem

Employers are encouraged to use commercial facilities and lodges; however, when such facilities are not available, per diem in lieu of meals and lodging must be paid at the basic rate of \$75.00 per day, or part thereof, the worker is employed on the project. Per diem shall not be allowed on highway projects west of Livengood on the Elliott Highway, at Mile 0 of the Dalton Highway to the North Slope of Alaska, north of Mile 20 on the Taylor Highway, east of Chicken, Alaska, on the Top of the World Highway and south of Tetlin Junction to the Alaska-Canada border.

The above-listed standards for room and board and per diem only apply to the crafts as identified in Pamphlet 600, *Laborers' and Mechanics' Minimum Rates of Pay*. Other crafts working on public construction projects shall be provided room and board at remote sites based on the department's existing policy guidelines. In the event that a contractor provides lodging facilities, but no meals, the department will accept payment of \$36 per day for meals to meet the per diem requirements.

APPRENTICE HIRING REQUIREMENTS

On July 24, 2005, Administrative Order No. 226 established a 15 percent goal for hiring apprentices in certain job categories on highway, airport, harbor, dam, tunnel, utility or dredging projects awarded by the Alaska Department of Transportation and Public Facilities that exceed \$2.5 million. This Order will apply to all projects in the referenced categories that are advertised after September 1, 2005. On these projects, the hours worked by apprentices will be compared to the hours worked by journeyman level workers to determine if the 15 percent goal has been met. This on-the-job training goal is critical to ensure that the Alaska work force is prepared for the future. For additional details, contact the nearest Wage and Hour office at the address listed on Page xi of this publication. Administrative Order No. 226 may be viewed in its entirety on the Internet at http://www.gov.state.ak.us/admin-orders/226.html or call any Wage and Hour office to receive a copy.

APPRENTICE RATES

Apprentice rates at less than the minimum prevailing rates may be paid to apprentices according to an apprentice program which has been registered and approved by the Commissioner of the Alaska Department of Labor and Workforce Development in writing or according to a bona fide apprenticeship program registered with the U.S. Department of Labor, Office of Apprenticeship. Any employee listed on a payroll at an apprentice wage rate who is not registered as above shall be paid the journeyman prevailing minimum wage in that work classification. Wage rates are based on prevailing crew makeup practices in Alaska and apply to work performed regardless of either the quality of the work performed by the employee or the titles or classifications which may be assigned to individual employees.

FRINGE BENEFIT PLANS

Contractors/subcontractors may compensate fringe benefits to their employees in any one of three methods. The fringe benefits may be paid into a union trust fund, into an approved benefit plan, or paid directly on the paycheck as gross wages.

Where fringe benefits are paid into approved plans, funds, or programs including union trust funds, the payments must be contributed at least monthly. If contractors submit their own payroll forms and are paying fringe benefits into approved plans, funds, or programs, the employer's certification must include, in addition to those requirements of 8 AAC 30.020(c), a statement that fringe benefit payments have been or will be paid at least monthly. Contractors who pay fringe benefits to a plan must ensure the plan is one approved by the Internal Revenue Service and that the plan meets the requirements of 8 AAC 30.025 (eff. 3/2/08) in order for payments to be credited toward the prevailing wage obligation.

SPECIAL PREVAILING WAGE RATE DETERMINATION

Special prevailing wage rate determinations may be requested for special projects or a special worker classification if the work to be performed does not conform to traditional public construction for which a prevailing wage rate has been established under <u>8 AAC 30.050(a)</u> of this section. Requests for special wage rate determinations must be in writing and filed with the Commissioner <u>at least 30 days before the award of the contract</u>. An applicant for a special wage rate determination shall have the responsibility to support the necessity for the special rate. An application for a special wage rate determination filed under this section must contain:

- (1) a specification of the contract or project on which the special rates will apply and a description of the work to be performed;
- (2) a brief narrative explaining why special wage rates are necessary;
- (3) the job class or classes involved;
- (4) the special wage rates the applicant is requesting, including survey or other relevant wage data to support the requested rates;
- (5) the approximate number of employees who would be affected; and
- (6) any other information which might be helpful in determining if special wage rates are appropriate.

Requests made pursuant to the above should be addressed to:

Director
Alaska Department of Labor and Workforce Development
Labor Standards & Safety Division
Wage and Hour Administration
P.O. Box 111149
Juneau, AK 99811-1149

Email: anchorage.lss-wh@alaska.gov

LABOR STANDARDS REGULATIONS

NOTICE REQUEST

If you would like to receive *notices of proposed changes to regulations* for Wage and Hour or Mechanical Inspection, please indicate below the programs for which you are interested in receiving such notices, print your name and email or mailing address in the space provided, and send this page to:

Alaska Department of Labor and Workforce Development Labor Standards & Safety Division Wage and Hour Administration 1251 Muldoon Road, Suite 113 Anchorage, AK 99504-2098 Email: anchorage.lss-wh@alaska.gov

For REGULATIONS information relating to any of the following:

☐ Wage and Hour Title 2 ☐ Wage and Hour Title 3 ☐ Employment Agencies ☐ Child Labor ☐ Employment Preference ☐ Plumbing Code ☐ Electrical Code ☐ Boiler/Pressure Vessel ☐ Elevator Code ☐ Certificates of Fitness ☐ Recreational Devices	86 Public Works 6 ce (Local Hire) Construction Code		
Request any of the follo	wing <i>PUBLICATIONS</i> by ch	necking below:	
☐ Wage and Hour Title 2☐ Minimum Wage & Ov☐ Child Labor Poster	* •	☐ Public Construction Pamphlet ☐ Public Construction Wage Rate ☐ Child Labor Pamphlet	es
PUBLICATION REQU	ESTED WILL BE MAILEL	ING AND PRINTING COSTS, O TO YOU. IF YOU WISH TO RE CASE CONTACT OUR OFFICE AT	ECEIVE ADDITIONAL
Name:			
Mailing Address:			
Email Address:			

EMPLOYMENT PREFERENCE INFORMATION (EFFECTIVE August 16, 2013)

By authority of <u>AS 36.10.150</u> and <u>8 AAC 30.064</u>, the Commissioner of Labor and Workforce Development has determined the 15 boroughs and census areas listed below to be Zones of Underemployment. A Zone of Underemployment requires that Alaska residents who are eligible under <u>AS 36.10.140</u> be given a minimum of 90 percent employment preference on public works contracts throughout the state in certain job classifications. This hiring preference applies on a project-by-project, craft-by-craft or occupational basis and must be met each workweek by each contractor/subcontractor.

For additional information about the Alaska resident hire requirements, contact the nearest Wage and Hour Office in Anchorage at (907) 269-4900, in Fairbanks at (907) 451-2886 or in Juneau at (907) 465-4248.

The following classifications qualify for a minimum of 90 percent Alaska resident hire preference:

Aleutians East Borough: Plumbers and Pipefitters

Aleutians West Borough: Painters

Bethel Census Area: Culinary Workers, Foremen and Supervisors, Mechanics, Painters, Surveyors, Tug

Boat Workers

Denali Borough: Carpenters

<u>Dillingham Census Area</u>: Carpenters, Culinary Workers, Electricians, Equipment Operators, Foremen and Supervisors, Laborers, Mechanics, Truck Drivers, Tug Boat Workers

<u>Hoonah-Angoon Census Area</u>: Carpenters, Culinary Workers, Electricians, Equipment Operators, Foremen and Supervisors, Laborers, Mechanics, Painters, Truck Drivers

<u>Nome Census Area</u>: Carpenters, Culinary Workers, Electricians, Equipment Operators, Foremen and Supervisors, Laborers, Mechanics, Surveyors, Truck Drivers, Tug Boat Workers, Welders

Northwest Arctic Borough: Carpenters, Culinary Workers, Electricians, Equipment Operators, Foremen and Supervisors, Plumbers and Pipefitters, Surveyors, Truck Drivers, Tug Boat Workers, Welders

<u>Petersburg Borough</u>: Culinary Workers, Engineers and Architects, Foremen and Supervisors, Laborers <u>Prince of Wales-Hyder Census Area</u>: Carpenters, Culinary Workers, Electricians, Equipment Operators,

Foremen and Supervisors, Laborers, Mechanics, Surveyors, Truck Drivers, Welders

Skagway: None

<u>Southeast Fairbanks Census Area</u>: Carpenters, Culinary Workers, Equipment Operators, Laborers, Painters, Truck Drivers

<u>Wade Hampton Census Area</u>: Carpenters, Electricians, Engineers and Architects, Mechanics, Roofers Yakutat: None

<u>Yukon-Koyukuk Census Area</u>: Culinary Workers, Electricians, Foremen and Supervisors, Painters, Plumbers and Pipefitters, Surveyors, Truck Drivers, Tug Boat Workers, Welders

This determination is effective August 16, 2013, and remains in effect until June 30, 2015.

The first person on a certified payroll in any classification is called the "first worker" and is not required to be an Alaskan resident. However, once the contractor adds any more workers in the classification, then all workers in the classification are counted, and the 90 percent is applied to compute the number of required Alaskans to be in compliance. To compute the number of Alaskan residents required in a workweek in a particular classification, multiply the number of workers in the classification by 90 percent. The result is then rounded down to the nearest whole number to determine the number of Alaskans that must be employed.

If a worker works in more than one classification during a week, the classification in which they spent the most time would be counted for employment preference purposes. If the time is split evenly between two classifications, the worker is counted in both classifications.

If you have difficulty meeting the 90 percent requirement, an approved waiver must be obtained <u>before</u> a non-Alaskan resident is hired who would put the contractor/subcontractor out of compliance (<u>8 AAC 30.081 (e) (f)</u>). The waiver process requires proof of an intensive search for qualified Alaskan workers. To apply for a waiver, contact the nearest Wage and Hour Office for instructions.

Here is an example to apply the 90 percent requirement to four carpenter workers. Multiply four workers by 90% and drop the fraction (.90 X 4 = 3.6 - .6 = 3). The remaining number is the number of Alaskan resident carpenters required to be in compliance in that particular classification for that week.

The penalties for being out of compliance are serious. <u>AS 36.10.100</u> (a) states "A contractor who violates a provision of this chapter shall have deducted from amounts due to the contractor under the contract the prevailing wages which should have been paid to a displaced resident, and these amounts shall be retained by the contracting agency." If a contractor/subcontractor is found to be out of compliance, penalties accumulate until they come into compliance.

If you have difficulty determining whether a worker is an Alaska resident, you should contact the nearest Wage and Hour Office. Contact Wage and Hour in Anchorage at (907) 269-4900, in Fairbanks at (907) 451-2886, or in Juneau at (907) 465-4842.

Alaska Department of Labor and Workforce Development Labor Standards & Safety Division Wage and Hour Administration

Wage and Hour Administration
Web site: http://labor.state.ak.us/lss/pamp600.htm

Anchorage	Impon	Fairbanks
Anchorage	.luneau	rairdanks

1251 Muldoon Road, Suite 113

Anchorage, Alaska 99504-2098

Phone: (907) 269-4900

1111 W. 8th Street, Suite 302

Juneau, Alaska 99801

Phone: (907) 465-4842

Fairbanks, Alaska 99701-4593

Phone: (907) 451-2886

Email: Email: Email:

anchorage.lss-wh@alaska.gov juneau.lss-wh@alaska.gov fairbanks.lss@alaska.gov

DEBARMENT LIST

AS 36.05.090(b) states that "the state disbursing officer or the local fiscal officer shall distribute to all departments of the state government and to all political subdivisions of the state a list giving the names of persons who have disregarded their obligations to employees."

A person appearing on the following debarment list and a firm, corporation, partnership, or association in which the person has an interest may not work as a contractor or subcontractor on a public construction contract for the state or a political subdivision of the state for three years from the date of debarment.

Company Name Debarment Expires

Bengal Groups, LLC
Mohammed Ali, Individual
November 3, 2017
November 3, 2017
Fry's Services, LLC
November 16, 2017
November 16, 2017

Laborers' & Mechanics' Minimum Rates of Pay

Class Code Classification of Laborers & Mechanics	BHR	H&W	PEN	TRN	Other	Benefits	THR
Boilermakers							
A0101 Boilermaker (journeyman)	44.01	8.57	15.34	1.60	VAC 3.00	SAF 0.34	72.86
Bricklayers & Blocklayers							
**See note on last page if remote site							
A0201 Blocklayer	39.03	9.53	8.50	0.55	L&M 0.15	0.37	58.13
Bricklayer							
Marble or Stone Mason							
Refractory Worker (Firebrick, Plastic, Castable, and Gunite Refractory Applications)							
Terrazzo Worker							
Tile Setter					T 0 N/I		
A0202 Tuck Pointer Caulker	39.03	9.53	8.50	0.55	L&M 0.15		58.13
Cleaner (PCC)							
10000 No. 11 (0 Till Till 1	22.25	0.52	0.50	0.55	L&M		50.05
A0203 Marble & Tile Finisher	33.27	9.53	8.50	0.55	0.15	0.37	52.37
Terrazzo Finisher					L&M		
A0204 Torginal Applicator	37.14	9.53	8.50	0.55	0.15	0.37	56.24
Carpenters, Statewide							
**See note on last page if remote site							
					L&M		
A0301 Carpenter (journeyman)	37.34	9.78	12.86	0.70	0.10	0.15	60.93
Lather/Drywall/Acoustical							
Cement Masons, Region I (North of N63 latitude)							
**See note on last page if remote site							
N0401 Group I, including:	36.69	7.24	11.80	1.18	L&M 0.10		57.01
Application of Sealing Compound							
Application of Underlayment							
Building, General							
Cement Mason (journeyman)							

Class Code	Classification of Laborers & Mechanics	BHR H&W PEN TRN Other Benefits TH
Cemer	nt Masons, Region I (North of N63 latitude)	
;	**See note on last page if remote site	
N0401	Group I, including:	L&M 36.69 7.24 11.80 1.18 0.10 57.
	Concrete Paving	
	Curb & Gutter, Sidewalk	
	Curing of All Concrete	
	Grouting & Caulking of Tilt-Up Panels	
	Grouting of All Plates	
	Patching Concrete	
	Screed Pin Setter	
	Spackling/Skim Coating	
		L&M
N0402	Group II, including:	36.69 7.24 11.80 1.18 0.10 57.
	Form Setter	
	Tombetter	L&M
N0403	Group III, including:	36.69 7.24 11.80 1.18 0.10 57.
	Concrete Saw (self-powered)	
	Curb & Gutter Machine	
	Floor Grinder	
	Pneumatic Power Tools	
	Power Chipping & Bushing	
	Sand Blasting Architectural Finish	
	Screed & Rodding Machine Operator	
	Troweling Machine Operator	
NTO 40 4		L&M
N0404	Group IV, including:	36.69 7.24 11.80 1.18 0.10 57.
	Application of All Composition Mastic	
	Application of All Epoxy Material	
	Application of All Plastic Material	
	Finish Colored Concrete	
	Gunite Nozzleman	
	Hand Powered Grinder	
	Tunnel Worker	
		L&M
N0405	Group V, including:	36.94 7.24 11.80 1.18 0.10 57.
	Plasterer	
Cemer	nt Masons, Region II (South of N63 latitude)	
;	**See note on last page if remote site	
		L&M
S0401	Group I, including:	36.44 7.24 11.80 1.18 0.10 56.
	1 / " " " O"	

Class Code	Classification of Laborers & Mechanics	BHR H&W PEN TRN Other Bene	efits THR
Cemer	nt Masons, Region II (South of N63 latitude)		
;	**See note on last page if remote site		
		L&M	
<u>S0401</u>	Group I, including:	36.44 7.24 11.80 1.18 0.10	56.76
	Application of Sealing Compound		
	Application of Underlayment		
	Building, General		
	Cement Mason (journeyman)		
	Concrete		
	Concrete Paving		
	Curb & Gutter, Sidewalk		
	Curing of All Concrete		
	Grouting & Caulking of Tilt-Up Panels		
	Grouting of All Plates		
	Patching Concrete		
	Screed Pin Setter		
	Spackling/Skim Coating		
		L&M	
S0402	Group II, including:	36.44 7.24 11.80 1.18 0.10	56.76
	Form Setter		
	Tom Setter	L&M	
S0403	Group III, including:	36.44 7.24 11.80 1.18 0.10	56.76
	Concrete Saw (self-powered)		
	Curb & Gutter Machine		
	Floor Grinder		
	Pneumatic Power Tools		
	Power Chipping & Bushing		
	Sand Blasting Architectural Finish		
	Screed & Rodding Machine Operator		
	Troweling Machine Operator		
C0404	Constant W. in also disco.	L&M	5676
<u>S0404</u>	Group IV, including:	36.44 7.24 11.80 1.18 0.10	56.76
	Application of All Composition Mastic		
	Application of All Epoxy Material		
	Application of All Plastic Material		
	Finish Colored Concrete		
	Gunite Nozzleman		
	Hand Powered Grinder		
	Tunnel Worker		
		L&M	
S0405	Group V, including:	36.69 7.24 11.80 1.18 0.10	57.01
	Plasterer		
	1 14500101		

Class Code	Classification of Laborers & Mechanics	BHR H&W PEN TR	N Other Ben	efits THR
Culina	ary Workers * See note on last page			
<u>A0501</u>	Baker/Cook	25.17 5.92 5.73	LEG 0.05	36.87
A0503	General Helper	22.12 5.92 5.73	LEG 0.05	33.82
	Housekeeper Janitor			
	Kitchen Helper		_	
<u>A0504</u>	Head Cook	25.72 5.92 5.73	LEG 0.05	37.42
A0505	Head Housekeeper	22.54 5.92 5.73	LEG 0.05	34.24
	Head Kitchen Help			
Dredg	emen			
*	**See note on last page if remote site			
A0601	Assistant Engineer, including:	39.26 9.60 10.50 1.0	L&M 00 0.10	60.46
	Craneman Electrical Generator Operator (primary pump/power barge/dredge) Engineer Welder			
A0602	Assistant Mate (deckhand)	38.10 9.60 10.50 1.0	L&M 00 0.10	59.30
A0603	Fireman	38.54 9.60 10.50 1.0	L&M 00 0.10	59.74
A0605	Leverman Clamshell	41.79 9.60 10.50 1.0	L&M 00 0.10	62.99
A0606	Leverman Hydraulic	40.03 9.60 10.50 1.0	L&M 00 0.10	61.23
A0607	Mate & Boatman	39.26 9.60 10.50 1.0	L&M 00 0.10	60.46
A0608	Oiler (dredge)	38.54 9.60 10.50 1.0	L&M 00 0.10	59.74
Electri	icians			
A0701	Inside Cable Splicer	39.82 11.61 12.59 0.9	L&M L 05 0.20 0	EG .15 65.32

Class						
Code	Classification of Laborers & Mechanics	BHR H&W PEN	TRN	Other I	Benefits	THR
Electri	<u>cians</u>					
A0702	Inside Journeyman Wireman, including:	39.49 11.61 12.83	0.95	L&M 0.20	LEG 0.15	65.23
	Technicians					
A0703	Power Cable Splicer	52.27 11.61 17.34	0.95	L&M 0.20	LEG 0.15	82.52
<u>A0704</u>	Tele Com Cable Splicer	47.45 11.61 15.02	0.95	L&M 0.20	LEG 0.15	75.38
A0705	Power Journeyman Lineman, including:	50.52 11.61 17.29	0.95	L&M 0.20	LEG 0.15	80.72
	Power Equipment Operator Technician					
<u>A0706</u>	Tele Com Journeyman Lineman, including:	45.70 11.61 14.97	0.95	L&M 0.20	LEG 0.15	73.58
	Technician Tele Com Equipment Operator					
<u>A0707</u>	Straight Line Installer - Repairman	45.70 11.61 14.97	0.95	L&M 0.20	LEG 0.15	73.58
A0708	Powderman	48.52 11.61 17.23	0.95	L&M 0.20	LEG 0.15	78.66
A0710	Material Handler	26.18 11.11 4.54	0.15	L&M 0.15	LEG 0.15	42.28
A0712	Tree Trimmer Groundman	26.67 11.61 10.55	0.15	L&M 0.15	LEG 0.15	49.28
A0713	Journeyman Tree Trimmer	35.34 11.61 10.81	0.15	L&M 0.15		58.21
A0714	Vegetation Control Sprayer	38.79 11.61 10.91	0.15	L&M 0.15		61.76
A0715	Inside Journeyman Communications CO/PBX	38.07 11.61 12.54	0.95	L&M 0.20	LEG 0.15	63.52
Elevat	or Workers					
				L&M	VAC	
A0802	Elevator Constructor	35.94 13.58 14.21	0.60	0.30	3.27	67.90
A0803	Elevator Constructor Mechanic	51.34 13.58 14.21	0.60	L&M 0.30		85.73

Class Code	Classification of Laborers & Mechanics	BHR	H&W	PEN	TRN	Other 1	Benefits	THR
Heat &	& Frost Insulators/Asbestos Workers							
k	**See note on last page if remote site							
A0902	Asbestos Abatement-Mechanical Systems	36.18	8.84	9.51	0.60	SAF 0.12		55.25
<u>A0903</u>	Asbestos Abatement/General Demolition All Systems	36.18	8.84	9.51	0.60	SAF 0.12		55.25
<u>A0904</u>	Insulator, Group II	36.18	8.84	9.51	0.60	SAF 0.12		55.25
A0905	Fire Stop	36.18	8.84	9.51	0.60	SAF 0.12		55.25
IronW	Vorkers Vorkers							
k	**See note on last page if remote site							
A1101	Ironworkers, including:	36.25	7.58	18.00	0.97	L&M 0.46	IAF 0.10	63.36
	Bender Operators							
	Bridge & Structural							
	Machinery Mover							
	Ornamental							
	Reinforcing							
	Rigger							
	Sheeter							
	Signalman Stage Rigger							
	Toxic Haz-Mat Work							
	Welder							
	Welder					L&M	IAF	
A1102	Helicopter	37.25	7.58	18.00	0.97	0.46	0.10	64.36
	Tower (energy producing windmill type towers to include nacelle and blades)							
A1103	Fence/Barrier Installer	32.75	7.58	17.75	0.97	L&M 0.46	IAF 0.10	59.61
	Guard Rail Installer							
						L&M	IAF	
A1104	Guard Rail Layout Man	33.49	7.58	17.75	0.97	0.46	0.10	60.35
Labor	ers (The Alaska areas north of N63 latitude and east of W138 lor	<mark>igitude</mark>)					
k	**See note on last page if remote site							
314604	Con a Lind Face	20.70	7.50	15.05	1.00	L&M		E 4 93
N1201	Group I, including:	29.79	1.53	15.95	1.20	0.20	0.15	54.82

Asphalt Worker (shovelman, plant crew)

Classification of Laborers & Mechanics

BHR H&W PEN TRN Other Benefits THR

Laborers (The Alaska areas north of N63 latitude and east of W138 longitude)

**See note on last page if remote site

L&M LEG

N1201 Group I, including:

29.79 7.53 15.95 1.20 0.20 0.15 54.82

Brush Cutter

Camp Maintenance Laborer

Carpenter Tender or Helper

Choke Setter, Hook Tender, Rigger, Signalman

Concrete Labor (curb & gutter, chute handler, grouting, curing, screeding)

Crusher Plant Laborer

Demolition Laborer

Ditch Digger

Dumpman

Environmental Laborer (hazard/toxic waste, oil spill)

Fence Installer

Fire Watch Laborer

Flagman

Form Stripper

General Laborer

Guardrail Laborer, Bridge Rail Installer

Hydro-seeder Nozzleman

Laborer, Building

Landscaper or Planter

Laying of Mortarless Decorative Block (retaining walls, flowered

decorative block 4 feet or less - highway or landscape work)

Material Handler

Pneumatic or Power Tools

Portable or Chemical Toilet Serviceman

Pump Man or Mixer Man

Railroad Track Laborer

Sandblast, Pot Tender

Saw Tender

Slurry Work

Steam Cleaner Operator

Steam Point or Water Jet Operator

Storm Water Pollution Protection Plan Worker (SWPPP Worker -

erosion and sediment control Laborer)

Tank Cleaning

Utiliwalk & Utilidor Laborer

Watchman (construction projects)

Window Cleaner

N1202 Group II, including:

L&M LEG

30.79 7.53 15.95 1.20 0.20 0.15 55.82

Burning & Cutting Torch

Cement or Lime Dumper or Handler (sack or bulk)

Classification of Laborers & Mechanics

BHR H&W PEN TRN Other Benefits THR

Laborers (The Alaska areas north of N63 latitude and east of W138 longitude)

**See note on last page if remote site

L&M LEG

N1202 Group II, including:

30.79 7.53 15.95 1.20 0.20 0.15 55.82

Certified Erosion Sediment Control Lead (CESCL Laborer)

Choker Splicer

Chucktender (wagon, air-track & hydraulic drills)

Concrete Laborer (power buggy, concrete saws, pumpcrete nozzleman,

vibratorman)

Culvert Pipe Laborer

Cured Inplace Pipelayer

Environmental Laborer (asbestos, marine work)

Foam Gun or Foam Machine Operator

Green Cutter (dam work)

Gunite Operator

Hod Carrier

Jackhammer or Pavement Breaker (more than 45 pounds)

Laser Instrument Operator

Laying of Mortarless Decorative Block (retaining walls, flowered

decorative block over 4 feet - highway or landscape work)

Mason Tender & Mud Mixer (sewer work)

Pilot Car

Pipelayer Helper

Plasterer, Bricklayer & Cement Finisher Tender

Powderman Helper

Power Saw Operator

Railroad Switch Layout Laborer

Sandblaster

Scaffold Building & Erecting

Sewer Caulker

Sewer Plant Maintenance Man

Thermal Plastic Applicator

Timber Faller, Chainsaw Operator, Filer

Timberman

Bit Grinder

L&M LEG

0.15

56.72

0.20

31.69 7.53 15.95 1.20

N1203 Group III, including:

Camera/Tool/Video Operator

Guardrail Machine Operator

High Rigger & Tree Topper

High Scaler

Multiplate

Plastic Welding

Slurry Seal Squeegee Man

Traffic Control Supervisor

Class
Code

Classification of Laborers & Mechanics

BHR H&W PEN TRN Other Benefits THR

0.20

L&M

LEG

0.15

56.72

31.69 7.53 15.95 1.20

Laborers (The Alaska areas north of N63 latitude and east of W138 longitude)

**See note on last page if remote site

L&M LEG

Welding Certified (in connection with laborer's work)

L&M LEG N1204 Group IIIA 34.97 7.53 15.95 1.20 0.20 0.15 60.00

Asphalt Raker, Asphalt Belly Dump Lay Down

Drill Doctor (in the field)

Driller (including, but not limited to, wagon drills, air-track drills,

hydraulic drills)

N1203 Group III, including:

Licensed Powderman

Pioneer Drilling & Drilling Off Tugger (all type drills)

Pipelayers

Storm Water Pollution Protection Plan Specialist (SWPPP Specialist)

N1205 Group IV 19.36 7.53 15.95 1.20 0.20 0.15 44.39

Final Building Cleanup

Permanent Yard Worker

L&M LEG N1206 Group IIIB 35.80 7.53 15.95 1.20 0.20 0.15 60.83

Federally Licensed Powderman (Responsible Person in Charge)

Grade Checking (setting or transferring of grade marks, line and grade,

Stake Hopper)

Laborers (The area that is south of N63 latitude and west of W138 longitude)

**See note on last page if remote site

L&M LEG S1201 Group I, including: 29.79 7.53 15.95 1.20 0.20 0.15 54.82

Asphalt Worker (shovelman, plant crew)

Brush Cutter

Camp Maintenance Laborer

Carpenter Tender or Helper

Choke Setter, Hook Tender, Rigger, Signalman

Concrete Labor (curb & gutter, chute handler, grouting, curing, screeding)

Crusher Plant Laborer

Demolition Laborer

Ditch Digger

Dumpman

Environmental Laborer (hazard/toxic waste, oil spill)

Fence Installer

Fire Watch Laborer

Flagman

Classification of Laborers & Mechanics

BHR H&W PEN TRN Other Benefits THR

Laborers (The area that is south of N63 latitude and west of W138 longitude)

**See note on last page if remote site

L&M LEG

S1201 Group I, including:

29.79 7.53 15.95 1.20 0.20 0.15 54.82

Form Stripper

General Laborer

Guardrail Laborer, Bridge Rail Installer

Hydro-seeder Nozzleman

Laborer, Building

Landscaper or Planter

Laying of Mortarless Decorative Block (retaining walls, flowered

decorative block 4 feet or less - highway or landscape work)

Material Handler

Pneumatic or Power Tools

Portable or Chemical Toilet Serviceman

Pump Man or Mixer Man

Railroad Track Laborer

Sandblast, Pot Tender

Saw Tender

Slurry Work

Steam Cleaner Operator

Steam Point or Water Jet Operator

Storm Water Pollution Protection Plan Worker (SWPPP Worker -

erosion and sediment control Laborer)

Tank Cleaning

Utiliwalk & Utilidor Laborer

Watchman (construction projects)

Window Cleaner

L&M LEG

0.15

55.82

0.20

30.79 7.53 15.95 1.20

Burning & Cutting Torch

S1202 Group II, including:

Cement or Lime Dumper or Handler (sack or bulk)

Certified Erosion Sediment Control Lead (CESCL Laborer)

Choker Splicer

Chucktender (wagon, air-track & hydraulic drills)

Concrete Laborer (power buggy, concrete saws, pumpcrete nozzleman,

vibratorman)

Culvert Pipe Laborer

Cured Inplace Pipelayer

Environmental Laborer (asbestos, marine work)

Foam Gun or Foam Machine Operator

Green Cutter (dam work)

Gunite Operator

Hod Carrier

Jackhammer or Pavement Breaker (more than 45 pounds)

Classification of Laborers & Mechanics

BHR H&W PEN TRN Other Benefits THR

Laborers (The area that is south of N63 latitude and west of W138 longitude)

**See note on last page if remote site

L&M LEG

S1202 Group II, including:

30.79 7.53 15.95 1.20 0.20 0.15 55.82

Laser Instrument Operator

Laying of Mortarless Decorative Block (retaining walls, flowered

decorative block over 4 feet - highway or landscape work)

Mason Tender & Mud Mixer (sewer work)

Pilot Car

Pipelayer Helper

Plasterer, Bricklayer & Cement Finisher Tender

Powderman Helper

Power Saw Operator

Railroad Switch Layout Laborer

Sandblaster

Scaffold Building & Erecting

Sewer Caulker

Sewer Plant Maintenance Man

Thermal Plastic Applicator

Timber Faller, Chainsaw Operator, Filer

Timberman

S1203 Group III, including: **L&M LEG**S1.69 7.53 15.95 1.20 0.20 0.15 56.72

Bit Grinder

Camera/Tool/Video Operator

Guardrail Machine Operator

High Rigger & Tree Topper

High Scaler

Multiplate

Plastic Welding

Slurry Seal Squeegee Man

Traffic Control Supervisor

Welding Certified (in connection with laborer's work)

S1204 Group IIIA 34.97 7.53 15.95 1.20 0.20 0.15 60.00

Asphalt Raker, Asphalt Belly Dump Lay Down

Drill Doctor (in the field)

Driller (including, but not limited to, wagon drills, air-track drills,

hydraulic drills)

Licensed Powderman

Pioneer Drilling & Drilling Off Tugger (all type drills)

Pipelayers

Storm Water Pollution Protection Plan Specialist (SWPPP Specialist)

Wage benefits key: BHR=basic hourly rate; H&W=health and welfare; IAF=industry advancement fund; LEG=legal fund; L&M=labor/management fund; PEN=pension fund; SAF=safety; SUI=supplemental unemployment insurance; S&L=SUI & LEG combined; TRN=training; THR=total hourly rate; VAC=vacation

L&M LEG

Class Code	Classification of Laborers & Mechanics	BHR H	&W	PEN	TRN	Other 1	Benefits	THR
Laborers (The area that is south of N63 latitude and west of W138 longitude)								
:	**See note on last page if remote site							
S1205	Group IV	19.36 7	7 52	15.05	1.20	L&M 0.20	LEG 0.15	44.39
51205	•	19.30 /		13.73	1.20	0.20	0.13	44.37
	Final Building Cleanup Permanent Yard Worker							
						L&M		
S1206	Group IIIB	35.80 7	7.53	15.95	1.20	0.20	0.15	60.83
	Federally Licensed Powderman (Responsible Person in Charge) Grade Checking (setting or transferring of grade marks, line and grade, Stake Hopper)							
Millw	rights							
1 1051	NOW A LOCAL CONTRACTOR OF THE PARTY OF THE P	25.74	. 70	10.51	1.00	L&M	0.15	55.40
A1251	Millwright (journeyman)	35.74 9	9.78	10.51	1.00	0.25	0.15	57.43
A1252	Millwright Welder	36.33	9.78	10.51	1.00	L&M 0.25	0.15	58.02
Painte	ers, Region I (North of N63 latitude)							
	**See note on last page if remote site							
						L&M		
N1301	Group I, including:	30.96 7	7.69	11.10	0.83	0.07		50.65
	Brush							
	General Painter							
	Hand Taping Hazardous Material Handler							
	Lead-Based Paint Abatement							
	Roll							
N1302	Group II, including:	31.48 7	7.69	11.10	0.83	L&M 0.07		51.17
	Bridge Painter							
	Epoxy Applicator							
	General Drywall Finisher							
	Hand/Spray Texturing Industrial Coatings Specialist							
	madetal Collings operation							

Machine/Automatic Taping

Pot Tender

Sandblasting

Specialty Painter

Spray

Structural Steel Painter

Class	Classification of Laborers & Mechanics	BHR H&W PEN TRN Other Benefits THR
Code		DIR HOW LEW TRIV Other Denemics I TR
	ers, Region I (North of N63 latitude)	
*	**See note on last page if remote site	
N1302	Group II, including:	L&M 31.48 7.69 11.10 0.83 0.07 51.17
11302		31.40 7.07 11.10 0.03 0.07 31.17
	Wallpaper/Vinyl Hanger	
N1304	Group IV, including:	37.52 7.69 11.16 0.85 0.05 57.27
	Glazier	
	Storefront/Automatic Door Mechanic	
N1205	Group V, including:	29.65 7.69 5.02 0.83 0.07 43.26
N1303		27.03 7.07 3.02 0.03 0.07 43.20
	Carpet Installer	
	Floor Coverer Heat Weld/Cove Base	
	Linoleum/Soft Tile Installer	
Dointo	rs, Region II (South of N63 latitude)	
	**See note on last page if remote site	
S1301	Group I, including:	L&M 29.20 7.69 10.85 0.83 0.07 48.64
	Brush	
	General Painter	
	Hand Taping	
	Hazardous Material Handler	
	Lead-Based Paint Abatement	
	Roll	
	Spray	L&M
S1302	Group II, including:	30.45 7.69 10.85 0.83 0.07 49.89
	General Drywall Finisher	
	Hand/Spray Texturing	
	Machine/Automatic Taping	
	Wallpaper/Vinyl Hanger	
S1303	Group III, including:	L&M 30.55 7.69 10.85 0.83 0.07 49.99
	Bridge Painter	
	Epoxy Applicator	
	Industrial Coatings Specialist	
	Pot Tender	
	Sandblasting	
	Specialty Painter	
	Structural Steel Painter	

<u> </u>					
Class Code	Classification of Laborers & Mechanics	BHR H&W PEN	TRN	Other Benefits	THR
Painte	rs, Region II (South of N63 latitude)				
*	*See note on last page if remote site				
S1304	Group IV, including:	37.52 7.69 10.41	0.88	L&M 0.07	56.57
	Glazier Storefront/Automatic Door Mechanic			TOM	
S1305	Group V, including:	29.65 7.69 5.02	0.83	L&M 0.07	43.26
	Carpet Installer Floor Coverer Heat Weld/Cove Base Linoleum/Soft Tile Installer				
Piledri	ivers				
*	*See note on last page if remote site				
A1401	Piledriver	37.34 9.78 12.86	0.70	L&M IAF 0.10 0.15	60.93
	Assistant Dive Tender Carpenter/Piledriver Rigger Sheet Stabber Skiff Operator				
A1402	Piledriver-Welder/Toxic Worker	38.34 9.78 12.86	0.70	L&M IAF 0.10 0.15	61.93
A1403	Remotely Operated Vehicle Pilot/Technician	41.65 9.78 12.86	0.70	L&M IAF 0.10 0.15	65.24
	Single Atmosphere Suit, Bell or Submersible Pilot				
<u>A1404</u>	Diver (working) ***See note on last page	81.45 9.78 12.86	0.70	L&M IAF 0.10 0.15	105.04
<u>A1405</u>	Diver (standby) ***See note on last page	41.65 9.78 12.86	0.70	L&M IAF 0.10 0.15	65.24
<u>A1406</u>	Dive Tender ***See note on last page	40.65 9.78 12.86	0.70	L&M IAF 0.10 0.15	64.24
<u>A1407</u>	Welder (American Welding Society, Certified Welding Inspector)	42.90 9.78 12.86	0.70	L&M IAF 0.10 0.15	66.49
Plumb	ers, Region I (North of N63 latitude)				
N1501	Journeyman Pipefitter	40.96 7.40 12.70	1.10	L&M S&L 1.10	63.26

Plumber

Class Code	Classification of Laborers & Mechanics	BHR	H&W	PEN	TRN	Other 1	Benefits	THR
Plumb	ers, Region I (North of N63 latitude)							
N1501	Journeyman Pipefitter	40.96	7.40	12.70	1.10	L&M 1.10	S&L	63.26
	Welder							
Plumb	ers, Region II (South of N63 latitude)							
S1501	Journeyman Pipefitter	39.21	8.67	10.82	1.50	L&M 0.20		60.40
	Plumber Welder							
Plumb	ers, Region IIA (1st Judicial District)							
X1501	Journeyman Pipefitter	37.27	12.47	11.25	2.50	L&M 0.24		63.73
	Plumber Welder							

Power Equipment Operators

**See note on last page if remote site

A1601 Group I, including: L&M 40.03 9.60 10.50 1.00 0.10 61.23

Asphalt Roller: Breakdown, Intermediate, and Finish

Back Filler

Barrier Machine (Zipper)

Beltcrete with Power Pack & similar conveyors

Bending Machine

Boat Coxswain

Bulldozer

Cableways, Highlines & Cablecars

Cleaning Machine

Coating Machine

Concrete Hydro Blaster

Cranes (45 tons & under or 150 feet of boom & under (including jib & attachments))

- (a) Hydralifts or Transporters, (all track or truck type)
- (b) Derricks

Crushers

Deck Winches, Double Drum

Ditching or Trenching Machine (16 inch or over)

Drag Scraper, Yarder, and similar types

Classification of Laborers & Mechanics

BHR H&W PEN TRN Other Benefits THR

Power Equipment Operators

**See note on last page if remote site

L&M

61.23

A1601 Group I, including:

40.03 9.60 10.50 1.00 0.10

Drilling Machines, Core, Cable, Rotary and Exploration

Finishing Machine Operator, Concrete Paving, Laser Screed, Sidewalk,

Curb & Gutter Machine

Helicopters

Hover Craft, Flex Craft, Loadmaster, Air Cushion, All-Terrain Vehicle,

Rollagon, Bargecable, Nodwell, & Snow Cat

Hydro Ax, Feller Buncher & similar

Licensed Line & Grade

Loaders (2 1/2 yards through 5 yards, including all attachments):

- (a) Forklifts (with telescopic boom & swing attachment)
- (b) Front End & Overhead, (2-1/2 yards through 5 yards)
- (c) Loaders, (with forks or pipe clamp)
- (d) Loaders, (elevating belt type, Euclid & similar types)

Mechanic, Welder, Bodyman, Electrical, Camp & Maintenance Engineer

Micro Tunneling Machine

Mixers: Mobile type with hoist combination

Motor Patrol Grader

Mucking Machine: Mole, Tunnel Drill, Horizontal/Directional Drill

Operator and/or Shield Operator on Dredges

Piledriver Engineer, L.B. Foster, Puller or similar paving breaker

Plant Operator (Asphalt & Concrete)

Power Plant, Turbine Operator 200 k.w & over (power plants or

combination of power units over 300 k.w.)

Remote Controlled Equipment

Scraper (through 40 yards)

Service Oiler/Service Engineer

Shot Blast Machine

Shovels, Backhoes, Excavators with all attachments, and Gradealls (3

yards & under)

Sideboom (under 45 tons)

Spreaders, Blaw Knox, Cedarapids, Barber Greene, Slurry Machine

Sub Grader (Gurries, Reclaimer & similar types)

Tack Tractor

Truck Mounted Concrete Pump, Conveyor & Creter

Unlicensed Off-Road Hauler

Wate Kote Machine

L&M 0.10

A1602 Group IA, including:

41.79 9.60 10.50 1.00

62.99

Camera/Tool/Video Operator (Slipline)

Classification of Laborers & Mechanics

BHR H&W PEN TRN Other Benefits THR

Power Equipment Operators

**See note on last page if remote site

L&M

62.99

A1602 Group IA, including:

41.79 9.60 10.50 1.00 0.10

Certified Welder, Electrical Mechanic, Camp Maintenance Engineer,

Mechanic (over 10,000 hours)

Cranes (over 45 tons or 150 feet including jib & attachments)

- (a) Clamshells & Draglines (over 3 yards)
- (b) Tower Cranes

Licensed Water/Waste Water Treatment Operator

Loaders (over 5 yards)

Motor Patrol Grader, Dozer, Grade Tractor, Roto-Mill/Profiler (finish:

when finishing to final grade and/or to hubs, or for asphalt)

Power Plants (1000 k.w. & over)

Ouad

Scrapers (over 40 yards)

Screed

Shovels, Backhoes, Excavators with all attachments (over 3 yards)

Sidebooms (over 45 tons)

Slip Form Paver, C.M.I. & similar types

L&M

A1603 Group II, including:

39.26 9.60 10.50 1.00 0.10 60.46

Boiler - Fireman

Cement Hogs & Concrete Pump Operator

Conveyors (except those listed in Group I)

Hoists on Steel Erection, Towermobiles & Air Tuggers

Horizontal/Directional Drill Locator

Licensed Grade Technician

Loaders (i.e., Elevating Grader & Material Transfer Vehicle)

Locomotives, Rod & Geared Engines

Mixers

Screening, Washing Plant

Sideboom (cradling rock drill, regardless of size)

Skidder

Trenching Machines (under 16 inches)

Water/Waste Water Treatment Operator

L&M

A1604 Group III, including:

38.54 9.60 10.50 1.00 0.10

"A" Frame Trucks, Deck Winches

Bombardier (tack or tow rig)

Boring Machine

Brooms, Power

Bump Cutter

Compressor

Wage benefits key: BHR=basic hourly rate; H&W=health and welfare; IAF=industry advancement fund; LEG=legal fund; L&M=labor/management fund; PEN=pension fund; SAF=safety; SUI=supplemental unemployment insurance; S&L=SUI & LEG combined; TRN=training; THR=total hourly rate; VAC=vacation

59.74

Classification of Laborers & Mechanics

BHR H&W PEN TRN Other Benefits THR

Power Equipment Operators

**See note on last page if remote site

L&M

A1604 Group III, including: 38.54 9.60 10.50 1.00 0.10 59.74

Farm Tractor

Forklift, Industrial Type

Gin Truck or Winch Truck (with poles when used for hoisting)

Grade Checker & Stake Hopper

Hoists, Air Tuggers, Elevators

Loaders:

- (a) Elevating-Athey, Barber Greene & similar types
- (b) Forklifts or Lumber Carrier (on construction job sites)
- (c) Forklifts, (with tower)
- (d) Overhead & Front End, (under 2-1/2 yards)

Locomotives: Dinkey (air, steam, gas & electric) Speeders

Mechanics, Light Duty

Oil, Blower Distribution

Posthole Digger, Mechanical

Pot Fireman (power agitated)

Power Plant, Turbine Operator, (under 200 k.w.)

Pumps, Water

Roller (other than Asphalt)

Saws, Concrete

Skid Hustler

Skid Steer (with all attachments)

Straightening Machine

Tow Tractor

L&M

A1605 Group IV, including: 32.33 9.60 10.50 1.00 0.10 53.53

Crane Assistant Engineer/Rig Oiler

Drill Helper

Parts & Equipment Coordinator

Spotter

Steam Cleaner

Swamper (on trenching machines or shovel type equipment)

Roofers

**See note on last page if remote site

L&M

A1701 Roofer & Waterproofer 42.95 7.43 2.91 0.81 0.10 0.02 54.22

L&M

A1702 Roofer Material Handler 30.07 7.43 2.91 0.81 0.10 0.02 41.34

Classification of Laborers & Mechanics

BHR H&W PEN TRN Other Benefits THR

Sheet Metal Workers, Region I (North of N63 latitude)

L&M

N1801 Sheet Metal Journeyman

45.68 8.80 10.34 1.32 0.25

66.39

Air Balancing and duct cleaning of HVAC systems

Brazing, soldering or welding of metals

Demolition of sheet metal HVAC systems

Fabrication and installation of exterior wall sheathing, siding, metal

roofing, flashing, decking and architectural sheet metal work

Fabrication and installation of heating, ventilation and air conditioning

ducts and equipment

Fabrication and installation of louvers and hoods

Fabrication and installation of sheet metal lagging

Fabrication and installation of stainless steel commercial or industrial

food service equipment

Manufacture, fabrication assembly, installation and alteration of all

ferrous and nonferrous metal work

Metal lavatory partitions

Preparation of drawings taken from architectural and engineering plans

required for fabrication and erection of sheet metal work

Sheet Metal shelving

Sheet Metal venting, chimneys and breaching

Skylight installation

Sheet Metal Workers, Region II (South of N63 latitude)

L&M

S1801 Sheet Metal Journeyman

40.49 8.80 11.42 1.18 0.33

62.22

Air Balancing and duct cleaning of HVAC systems

Brazing, soldering or welding of metals

Demolition of sheet metal HVAC systems

Fabrication and installation of exterior wall sheathing, siding, metal

roofing, flashing, decking and architectural sheet metal work

Fabrication and installation of heating, ventilation and air conditioning

ducts and equipment

Fabrication and installation of louvers and hoods

Fabrication and installation of sheet metal lagging

Fabrication and installation of stainless steel commercial or industrial

food service equipment

Manufacture, fabrication assembly, installation and alteration of all

ferrous and nonferrous metal work

Metal lavatory partitions

Preparation of drawings taken from architectural and engineering plans

required for fabrication and erection of sheet metal work

Sheet Metal shelving

Sheet Metal venting, chimneys and breaching

Class Code	Classification of Laborers & Mechanics	BHR	H&W	PEN	TRN	Other Benefits	THR
Sheet	Metal Workers, Region II (South of N63 latitude)						
S1801	Sheet Metal Journeyman	40.49	8.80	11.42	1.18	L&M 0.33	62.22
	Skylight installation						
Sprinl	kler Fitters						
<u>A1901</u>	Sprinkler Fitter	43.75	8.52	13.20	0.45	L&M 0.25	66.17
Survey	yors **See note on last page if remote site						
A2001	Chief of Parties	42.31	8.78	9.99	1.25	L&M 0.10	62.43
A2002	Party Chief	40.72	8.78	9.99	1.25	L&M 0.10	60.84
A2003	Line & Grade Technician/Office Technician	40.12	8.78	9.99	1.25	L&M 0.10	60.24
<u>A2004</u>	Associate Party Chief (including Instrument Person & Head Chain Person)	38.00	8.78	9.99	1.25	L&M 0.10	58.12
<u>A2005</u>	Stake Hop/Grademan	35.07	8.78	9.99	1.25	L&M 0.10	55.19
A2006	Chain Person (for crews with more than 2 people)	33.66	8.78	9.99	1.25	L&M 0.10	53.78
	Drivers **See note on last page if remote site						
A2101	Group I, including:	39.09	8.78	9.99	1.25	L&M 0.10	59.21

Air/Sea Traffic Controllers

Ambulance/Fire Truck Driver (EMT certified)

Boat Coxswain

Captains & Pilots (air & water)

Deltas, Commanders, Rollagons, & similar equipment (when pulling

sleds, trailers or similar equipment)

Dump Trucks (including rockbuggy & trucks with pups) over 40 yards up

to & including 60 yards

Helicopter Transporter

Lowboys, including attached trailers & jeeps, up to & including 12 axles

(over 12 axles or 150 tons to be negotiated)

Class	
Code	

Classification of Laborers & Mechanics

BHR H&W PEN TRN Other Benefits THR

Truck Drivers

**See note on last page if remote site

L&M

A2101 Group I, including:

39.09 8.78 9.99 1.25 0.10

Material Coordinator and Purchasing Agent

Ready-mix (over 12 yards up to & including 15 yards) (over 15 yards to

be negotiated)

Semi with Double Box Mixer

Tireman, Heavy Duty/Fueler

Water Wagon (250 Bbls and above)

L&M 0.10

A2102 Group 1A including:

40.36 8.78 9.99 1.25

60.48

59.21

Dump Trucks (including rockbuggy & trucks with pups) over 60 yards up

to & including 100 yards (over 100 yards to be negotiated)

Jeeps (driver under load)

L&M

A2103 Group II, including:

37.83 8.78 9.99 1.25 0.10 57.95

All Deltas, Commanders, Rollagons, & similar equipment

Boom Truck/Knuckle Truck (over 5 tons)

Construction and Material Safety Technician

Dump Trucks (including rockbuggy & trucks with pups) over 20 yards up

to & including 40 yards

Gin Pole Truck, Winch Truck, Wrecker (truck mounted "A" frame

manufactured rating over 5 tons)

Lowboys (including attached trailers & jeeps up to & including 8 axles)

Mechanics

Partsman

Ready-mix (over 7 yards up to & including 12 yards)

Stringing Truck

Super Vac Truck/Cacasco Truck/Heat Stress Truck

Turn-O-Wagon or DW-10 (not self loading)

L&M 0.10

A2104 Group III, including:

37.01 8.78 9.99 1.25

57.13

Batch Trucks (8 yards & up)

Boom Truck/Knuckle Truck (up to & including 5 tons)

Dump Trucks (including rockbuggy & trucks with pups) over 10 yards up

to & including 20 yards

Expeditor (electrical & pipefitting materials)

Gin Pole Truck, Winch Truck, Wrecker (truck mounted "A" frame

manufactured rating 5 tons & under)

Greaser - Shop

Oil Distributor Driver

Thermal Plastic Layout Technician

Traffic Control Technician

Class
Code

Classification of Laborers & Mechanics

BHR H&W PEN TRN Other Benefits THR

Truck Drivers

**See note on last page if remote site

L&M 37.01 8.78 9.99 1.25 0.10

Trucks/Jeeps (push or pull)

L&M

57.13

A2105 Group IV, including:

A2104 Group III, including:

36.43 8.78 9.99 1.25 0.10 56.55

Air Cushion or similar type vehicle

All Terrain Vehicle

Buggymobile

Bull Lift & Fork Lift, Fork Lift with Power Boom & Swing Attachment

(over 5 tons)

Bus Operator (over 30 passengers)

Combination Truck-Fuel & Grease

Compactor (when pulled by rubber tired equipment)

Dump Trucks (including Rockbuggy & trucks with pups up to &

including 10 yards)

Dumpster

Expeditor (general)

Fire Truck/Ambulance Driver

Flat Beds, Dual Rear Axle

Foam Distributor Truck Dual Axle

Front End Loader with Fork

Grease Truck

Hydro Seeder, Dual Axle

Hyster Operators (handling bulk aggregate)

Loadmaster (air & water operations)

Lumber Carrier

Ready-mix, (up to & including 7 yards)

Rigger (air/water/oilfield)

Semi or Truck & Trailer

Tireman, Light Duty

Track Truck Equipment

Vacuum Truck, Truck Vacuum Sweeper

Warehouseperson

Water Truck (Below 250 Bbls)

Water Truck, Dual Axle

Water Wagon, Semi

L&M

A2106 Group V, including:

35.67 8.78 9.99 1.25 0.10

55.79

Batch Truck (up to & including 7 yards)

Buffer Truck

Bull Lifts & Fork Lifts, Fork Lifts with Power Boom & Swing

Attachments (up to & including 5 tons)

Class Code

Classification of Laborers & Mechanics

BHR H&W PEN TRN Other Benefits THR

Truck Drivers

**See note on last page if remote site

L&M

A2106 Group V, including:

35.67 8.78 9.99 1.25 0.10

55.79

Bus Operator (up to 30 passengers)

Farm Type Rubber Tired Tractor (when material handling or pulling

wagons on a construction project)

Flat Beds, Single Rear Axle

Foam Distributor Truck Single Axle

Fuel Handler (station/bulk attendant)

Gear/Supply Truck

Gravel Spreader Box Operator on Truck

Hydro Seeders, Single axle

Pickups (pilot cars & all light-duty vehicles)

Rigger/Swamper

Tack Truck

Team Drivers (horses, mules, & similar equipment)

Tunnel Workers, Laborers (The Alaska areas north of N63 latitude and east of W138 longitude)

**See note on last page if remote site

L&M LEG

N2201 Group I, including:

32.77 7.53 15.95 1.20 0.20 0.15 57.80

Brakeman

Mucker

Nipper

Storm Water Pollution Protection Plan Worker (SWPPP Worker -

erosion and sediment control Laborer)

Topman & Bull Gang

Tunnel Track Laborer

L&M LEG

N2202 Group II, including:

33.87 7.53 15.95 1.20 0.20 0.15 58.90

Burning & Cutting Torch

Certified Erosion Sediment Control Lead (CESCL Laborer)

Concrete Laborer

Jackhammer

Laser Instrument Operator

Nozzlemen, Pumpcrete or Shotcrete

Pipelayer Helper

L&M LEG

N2203 Group III, including:

34.86 7.53 15.95 1.20 0.20 0.15 59.89

Miner

Retimberman

Class Code

Classification of Laborers & Mechanics

BHR H&W PEN TRN Other Benefits THR

Tunnel Workers, Laborers (The Alaska areas north of N63 latitude and east of W138 longitude)

**See note on last page if remote site

L&M LEG

N2204 Group IIIA, including:

38.47 7.53 15.95 1.20 0.20 0.15 63.50

Asphalt Raker, Asphalt Belly Dump Lay Down

Drill Doctor (in the field)

Driller (including, but not limited to wagon drills, air-track drills,

hydraulic drills)

Licensed Powderman

Pioneer Drilling & Drilling Off Tugger (all type drills)

Pipelayer

Storm Water Pollution Protection Plan Specialist (SWPPP Specialist)

L&M LEG

N2206 Group IIIB, including:

39.38 7.53 15.95 1.20 0.20 0.15 64.41

Federally Licensed Powderman (Responsible Person in Charge)

Grade Checking (setting or transferring of grade marks, line and grade,

Stake Hopper)

Tunnel Workers, Laborers (The area that is south of N63 latitude and west of W138 longitude)

**See note on last page if remote site

L&M LEG

S2201 Group I, including:

32.77 7.53 15.95 1.20 0.20 0.15 57.80

33.87 7.53 15.95 1.20

Brakeman

Mucker

Nipper

Storm Water Pollution Protection Plan Worker (SWPPP Worker -

erosion and sediment control Laborer)

Topman & Bull Gang

Tunnel Track Laborer

L&M LEG

0.15

58.90

59.89

0.20

Burning & Cutting Torch

S2202 Group II, including:

Certified Erosion Sediment Control Lead (CESCL Laborer)

Concrete Laborer

Jackhammer

Laser Instrument Operator

Nozzlemen, Pumpcrete or Shotcrete

Pipelayer Helper

L&M LEG

S2203 Group III, including: 34.86 7.53 15.95 1.20 0.20 0.15

Miner

Retimberman

Class
Code

Classification of Laborers & Mechanics

BHR H&W PEN TRN Other Benefits THR

Tunnel Workers, Laborers (The area that is south of N63 latitude and west of W138 longitude)

**See note on last page if remote site

S2204 Group IIIA, including: **L&M LEG S2204** Group IIIA, including:

38.47 7.53 15.95 1.20 0.20 0.15 63.50

Asphalt Raker, Asphalt Belly Dump Lay Down

Drill Doctor (in the field)

Driller (including, but not limited to wagon drills, air-track drills,

hydraulic drills)

Licensed Powderman

Pioneer Drilling & Drilling Off Tugger (all type drills)

Pipelayer

Storm Water Pollution Protection Plan Specialist (SWPPP Specialist)

S2206 Group IIIB, including: 39.38 7.53 15.95 1.20 0.20 0.15 64.41

Federally Licensed Powderman (Responsible Person in Charge)

Grade Checking (setting or transferring of grade marks, line and grade,

Stake Hopper)

Tunnel Workers, Power Equipment Operators

**See note on last page if remote site

		L&M
A2207	Group I	44.03 9.60 10.50 1.00 0.10 65.23
		L&M
A2208	Group IA	45.97 9.60 10.50 1.00 0.10 67.17
		L&M
A2209	Group II	43.19 9.60 10.50 1.00 0.10 64.39
		L&M
A2210	Group III	42.39 9.60 10.50 1.00 0.10 63.59
		L&M
A2211	Group IV	35.56 9.60 10.50 1.00 0.10 56.76

^{*} A remote site is isolated and relatively distant from the amenities of civilization, and usually far from the employee's home. As a condition of employment, the workers must eat, sleep, and socialize at the worksite and remain there for extended periods.

^{**} This classification must receive board and lodging under certain conditions. A per diem option of \$75 is an alternative to providing meals and lodging. See Page v for an explanation.

^{***} Work in combination of classifications: Employees working in any combination of classifications within the diving crew (working diver, standby diver, and tender) in a shift are paid in the classification with the highest rate for a minimum of 8 hours per shift.

PROJECT:Older Harbormaster Demolition Project 2015Due Date and Time: July 30, 2015 @ 2:00 p.m.

City Clerk's Office

Bidder No.	Bidder Name and Address	Part B / Part A	Bid Amount /Additive Alternate Amt.	
1.	Property Improvements	///		
	37885 Middleton Cir	\ \ \ \ \	Non- Responsive	
	Fritz Creek, AK 99603		Bid Bond not included	
2.	Diversified Construction	///	\$17,100	
	18749 First St.	• / •		
	Eagle River, AK 99557			
3.	NRC Alaska	///		
	1749 Ship Ave.	• / •	\$46,810	
	Anchorage, AK 99501			
4.	Tutka, LLC	(1)		
	2485 E Zak Cir	• / •	\$58,000	
	Wasilla, AK 99654			
5.	Coldfoot Environmental	(1/		
	6670 Wes Way	\	\$39,400	
	Anchorage, AK 99518			
6.	Southern Exposure	(1/		
	PO Box 2311	\	\$22,300	
	Homer, AK 99603			
7.	Alaska Scrap & Recycling	(1)	\$19,720	
	42115 K-Beach Road Ste. C	$\sqrt{/}$		
	Soldotna, AK 99669			
8.	East Road Services	/1/		
	33740 Jones Drive	\ \ \ \ \	\$60,000	
	Homer, AK 99603		·	
9.	Beachy Construction	/1/		
	5243 Kachemak Dr.	🗸 / 🗸	\$26,900	
	Homer, AK 99603	, , , , , , , , , , , , , , , , , , , 	•	

10.	Moore & Moore Services DBA Quick Sanitation	/1/	
	3900 Sterling Highway	V / V	\$8,300
	Homer, AK 99603		

City Engineer's Estimate if applicable:				
Staff Present:	Public Works Director Mever, Accounting Supervisor Moore, Deputy City Clerk Jacobsen			

1	CITY OF HOMER
2	HOMER, ALASKA
3	Lewis/
4	Port and Harbor Advisory Commission
5	RESOLUTION 15-072
6	
7	A RESOLUTION OF THE CITY COUNCIL OF HOMER, ALASKA,
8	AMENDING THE PORT OF HOMER TERMINAL TARIFF NO. 600 AND
9	THE CITY OF HOMER FEE SCHEDULE ANNUAL MOORAGE RATES.
10	
11	WHEREAS, City Council Resolution 06-100 resolves to establish a goal of gradually,
12	over ten years, attaining a cash balance in depreciation reserve accounts equal to 40% of
13 14	depreciable capital assets (excluding land); and
15	WHEREAS, In November 2012, the Homer City Council allocated \$20,000 for the
16	purpose of a port and harbor fee and tariff rate study; and
17	
18	WHEREAS, In May 2013 an RFP was issued requesting proposals from qualified firms to
19	enter into a contract to conduct the study; and
20	
21	WHEREAS, The contract was awarded to Northern Economics who completed the
22	work in November 2013; and
23	
24	WHEREAS, Northern Economics presented the report to the City Council in December,
25	2013 and forward the report to the Port and Harbor Commission with the direction to review
26	and implement; and
27	
28	WHEREAS, The Commission determined to focus on the harbor rates as its first priority
29	of recommendations of the report; and
30	
31	WHEREAS, Northern Economics recommended either a square foot method or a
32	graduated linear foot method (the per foot moorage rate increases as vessels become longer)
33	to achieve a fair and equitable distribution of moorage fees; and
34	WILEDEAC TL C
35	WHEREAS, The Commission considered and rejected a square foot method to achieve
36	the rate increase over a ten year period; and
37	WILEDEAC The Commission has released the soundwisted Bureau feet at the
38	WHEREAS, The Commission has selected the graduated linear foot method as its
39	preferred alternative to achieve a fair and equitable rate distribution; and
40	

Page 2 of 2 RESOLUTION 15-072 CITY OF HOMER

WHEREAS, The Commission has determined it necessary to increase rates at 3.2% per year for the next ten years, plus the annual consumer price index (CPI) to achieve the financial goal; and WHEREAS, The Commission held an open house on April 22 and a public hearing on June 24 to receive testimony. NOW, THEREFORE, BE IT RESOLVED that the Homer City Council hereby amends the Port of Homer Terminal Tariff No. 600 and the City of Homer Fee Schedule for annual moorage fees to include a 3.2% moorage fee increase per year in addition to the annual CPI increase effective January 1, 2016 and; BE IT FURTHER RESOLVED that a graduated linear foot rate structure be developed, along with its implementation schedule in time for its use in assessing moorage rates effective January 1, 2017. PASSED AND ADOPTED by the Homer City Council on this 10th day of August, 2015. CITY OF HOMER MARY E. WYTHE, MAYOR ATTEST: JO JOHNSON, MMC, CITY CLERK Fiscal Note: N/A

PORT AND HARBOR OF HOMER	FMC		
4350 HOMER SPIT ROAD	NO.	PAGE	35
HOMER, ALASKA 99603	600		
PHONE: 907.235.3160		REVISED	
		PAGE NO.	15th
TERMINAL TARIFF NO. 600			

RULE: 34.18 - HARBOR MOORAGE RATES (continued)

For billing purposes, when the actual length of the vessel is not immediately available, length of the vessel as published in "Lloyd's Register of Shipping" may be used. The City of Homer reserves the right to: (1) obtained the length from the vessel's register, or (2) measure the vessel.

All vessels in the harbor are subject to these rates, except properly registered seine skiffs or work skiffs attached to the mother vessel. Work skiff is defined as a boat that is usually carried on the deck or super structure of the mother vessel and is regularly used in the commercial enterprise of the mother vessel.

(b) ANNUAL MOORAGE FEE:

The annual moorage fee for reserved moorage and transient moorage privileges shall be forty one dollars and seventy cents (\$41.70) forty three dollars and three cents (\$43.03) plus the annual CPI increase per lineal foot based on the overall length of the vessel (including all hull attachments such as bowsprits, davits, dinghies, swimsteps etc.) plus a fifty dollar (\$50.00) administration charge; or for a reserved stall, the length of the finger float stall assigned, or the overall length of the vessel, whichever is greater plus a fifty dollar (\$50.00) administration charge.

Any reproduction in the moorage fee due to a substituted or amended moorage agreement is not applied retroactively and the owner or operator is not entitled to a refund or a pro-rata adjustment of the moorage fees already due or paid. Any moorage agreement that expires will, after five days, automatically be charged a monthly rate retroactive to the expiration date. Unregistered vessels will also, after 5 days, automatically be charged a monthly rate retroactively to the date the vessel entered the harbor.

(1) All reserved stall assignments are on an annual basis beginning October 1 and ending September 30 of the following year. Prepayment of a full year's moorage is due on or before October 1 of each year. Payment for reserved moorage will only be accepted from the individual assigned the reserved stall. The reserved stall payment shall be paid in full at the time the reserved stall/moorage agreement is executed to the satisfaction of the Harbormaster. Any other arrangements are at the discretion of the Harbormaster and must be made in advance.

COMMENTS OF THE AUDIENCE
COMMENTS OF THE CITY ATTORNEY
COMMENTS OF THE CITY CLERK
COMMENTS OF THE CITY MANAGER
COMMENTS OF THE MAYOR
COMMENTS OF THE CITY COUNCIL
ADJOURNMENT