2016 Land Allocation Plan City of Homer

Adopted by Resolution 16-043





New Spit Restrooms, under construction

Table of Contents

Sections

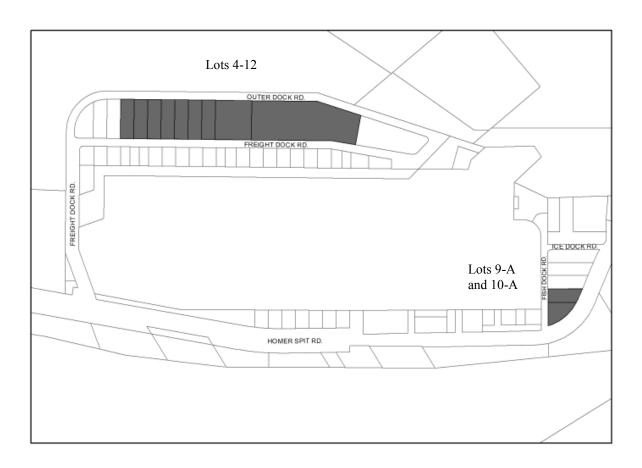
- A. Lands Available For Lease
- **B.** Leased Lands
- C. Other City lands, generally undesignated
- **D.** City Facilities
- E. Parks, Green space, cemeteries
- F. Bridge Creek Lands
- **G.** Conservation Easement Lands

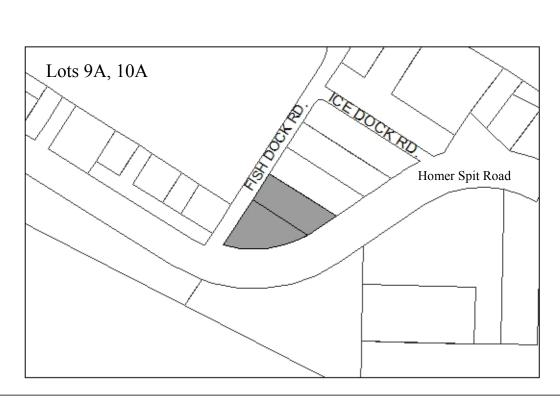
Index—City lands listed by parcel number Appendix - Homer Harbor Map

Note: Any lands not included in this document are listed in the previous version of the Land Allocation Plan, and their designations carry forward to this plan.

Section A Lands available for lease

The following lots are available for lease in 2015. Lease procedures follow the City of Homer Lease Policy, and City Code.





Designated Use: Lease **Acquisition History:**

Area: 1.05 acres (0.52 and 0.53 acres) Parcel Number: 18103477, 78

2012 Assessed Value: Land value \$312,200

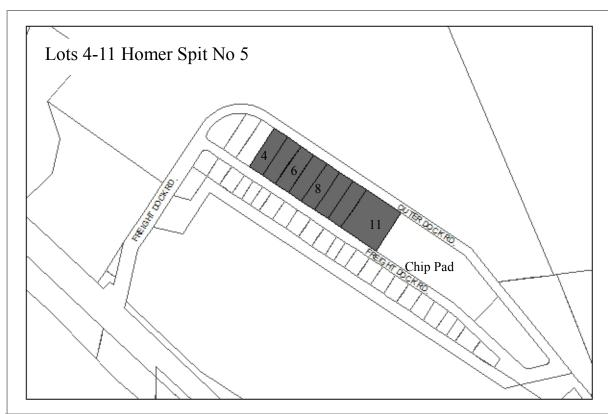
Legal Description: T 7S R 13W SEC 1 SEWARD MERIDIAN HM 2007136 HOMER SPIT REPLAT 2006 LOT 9-A and 10A

Zoning: Marine Industrial

Infrastructure: Water, sewer, gas, Spit Trail, paved road access

Address:

Former Manley building lots.



Designated Use: Lease Lands **Acquisition History:**

Area: 6.47 acres. Small lots are 0.67 acres, large

Parcel Number: 181032 23-30

lot is 1.78 acres

2012 Assessed Value: \$1,742,400. Smaller lots valued at \$189,700. One large lot valued at \$414,500

Legal Description: Homer Spit Subdivision No. 5 Lots 4 through 11

Zoning: Marine Industrial

Infrastructure: Water, sewer, paved road access | **Address:**

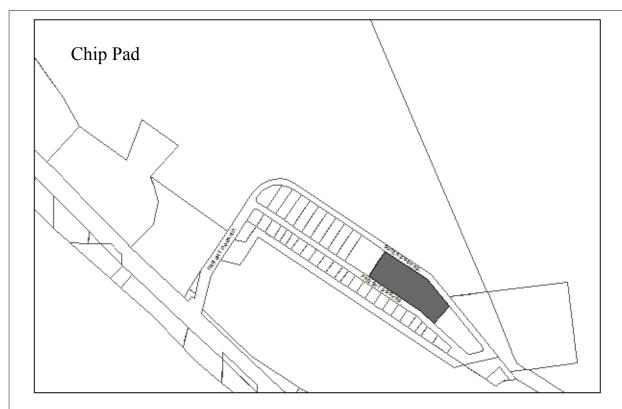
Not available for long term lease. Used for seasonal summer parking. May be available for short term winter leases.

Resolution 2007-051: Lots 4-10, the RFP process should be delayed until the master parking plan is developed. The East Harbor expansion should be considered. Lot 11: should be held in reserve to attract a container ship/barge operation and/or an industrial support base to the Port of Homer. This should be a long term lease.

Resolution 10-35(A) prepare a plan for organized parking and fee collection.

Resolution 14-041, Lots 9, 10 and 11 are available for short term lease only.

Resolution 15-030(A) A portion of lot 11 to be available for long term cell tower lease.



Designated Use: Lease **Acquisition History:**

Area: 5 acres Parcel Number: 18103220

2012 Assessed Value: \$1,487,100 (Land: \$947,100, Structure/Improvements: \$540,000)

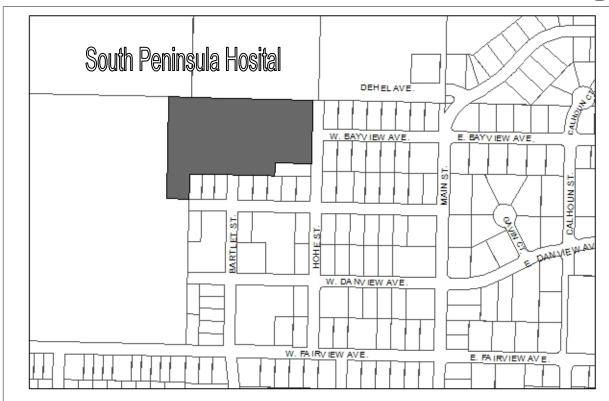
Legal Description: Homer Spit Subdivision no 5 Lot 12

Zoning: Marine Industrial

Infrastructure: Water, sewer, paved road access Address: 4380 Homer Spit Road

Section B Leased Lands

These lands are under lease. Leases are based on a current market appraisal provided by a professional appraiser. The Kenai Peninsula Borough tax assessment is given as information only. It is not the basis for lease negotiations or fees. The KPB tax assessor takes into account the duration of the lease. Therefore, when a lease is expiring, the value of the land to the tenant goes down. On leased land, the KPB assessor is NOT showing market value of the land; they use a different measure to create a taxable land value. The tenant pays property tax to the City and Borough. See the Lease Policy Manual for further information. Individual lease files contain information on rents and formal agreements.



Designated Use: South Peninsula Hospital

Acquisition History:

Area: 7.12 acres Parcel Number: 17504024

2012 Assessed Value: \$19,943,500 (Land \$256,400, Structures \$19,687,100)

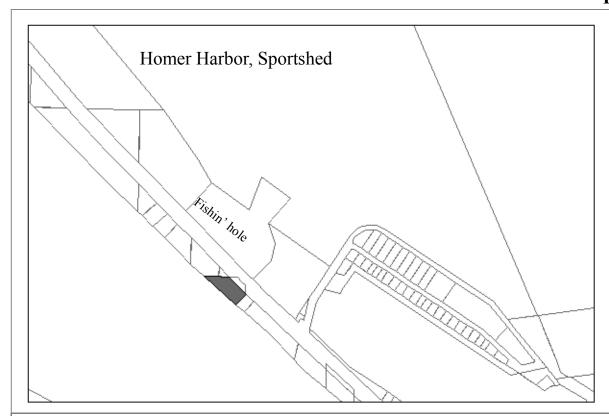
Legal Description: HM02008092T06S R13W S18 SOUTH PENINSULA HOSPITAL SUB 2008

Addition Tract A2

Zoning: Residential Office Wetlands: N/A

Infrastructure: Water, sewer, paved road access

Notes: Ordinance 2006-036 leased the land to the Kenai Peninsula Borough for 99 years. Structure is owned by KPB.



Designated Use: Leased Land **Acquisition History:**

Area: 1.6 acres Parcel Number: 18103105

2012 Assessed Value: \$338,500 (Land: \$155,800 Structure: \$182,700)

Legal Description: HM0890034 T06S R13W S35 HOMER SPIT SUB AMENDED LOT 5

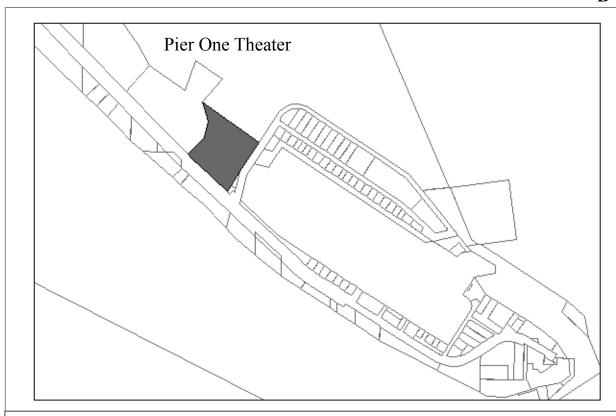
Zoning: Marine Commercial **Wetlands**: None

Infrastructure: Paved road, water and sewer. Address: 3815 Homer Spit Road

Leased to: Sportshed/Homer Enterprises. Resolution 09-25(S), 09-76(S) Sublease

Expiration: 2029 two 5 year options

Storm damage, fall 2014, resulted in partial collapse and removal of part of one building.



Designated Use: Fishing Lagoon

Acquisition History: Ordinance 83-26. Purchase from World Seafood.

Area: 11.27 acres Parcel Number: 18103117

2012 Assessed Value: \$1,719,900 (Land: \$1,568,000 Structure: \$151,900)

Legal Description: HM0940043 T06S R13W S35 TRACT 1-A THE FISHIN HOLE SUB NO 2

Zoning: Marine Industrial

Wetlands: N/A

Infrastructure: Water, sewer, paved road access

Address: 3854 Homer Spit Road

This is a large parcel that is used several ways.

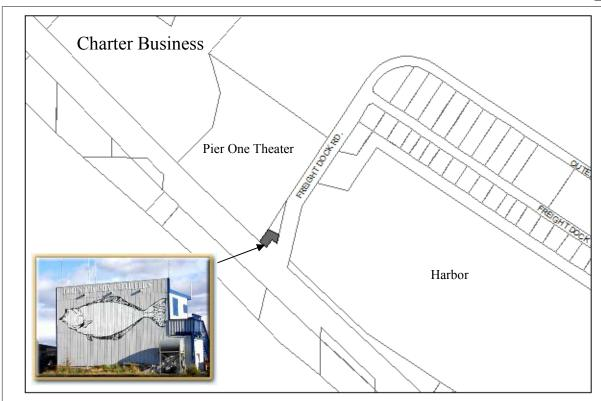
- Dredge spoils dewatering and storage, winter barge haul out activity
- City RV park/campground, and access to the only public RV dump on the spit
- Pier One Theater Lease. Theater leases the building only; not the land. Resolution 89-36A.

Resolution 2011-37(A): Develop a plan which will consider designation of a 10,000 sq. ft. portion to make the land available for Request for Proposals. (in progress)

Resolution 13-020: Designated the north east corner of the lot for use as a trailhead for the Kachemak Bay Water Trail.

Leased to: Pier One Theater

Resolution 2011-104(A). 5 Year Lease, Fire Marshal review required. Expires 5/1/2017



Designated Use: Lease

Acquisition History: Ord 1983-26. Purchased from World Seafood

Area: 0.15 acres or 6,692 sq ft **Parcel Number:**18103118

2012 Assessed Value: \$117,700 Land \$57,300 Structure \$60,400

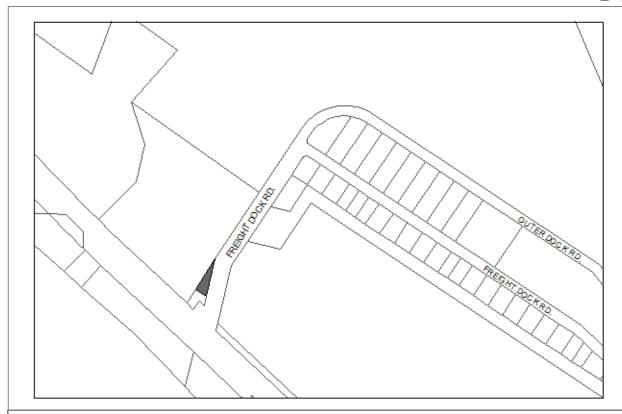
Legal Description: HM0940043 T06S R13W S35 TRACT 1-B THE FISHIN HOLE SUB NO 2

Zoning: Marine Commercial **Wetlands**: None

Infrastructure: Paved road, water and sewer. Address: 3978 Homer Spit Road

Leased to: Alaska High Hopes Charters Co. (Bob's Trophy Charters)

Expiration: March 31, 2018, no options



Designated Use: Leased Lands

Acquisition History: Ord 83-26 purchase from World Seafood

Area: 0.18 acres Parcel Number: 18103119

2012 Assessed Value: \$123,100 (Land: \$66,600 Structure \$56,800)

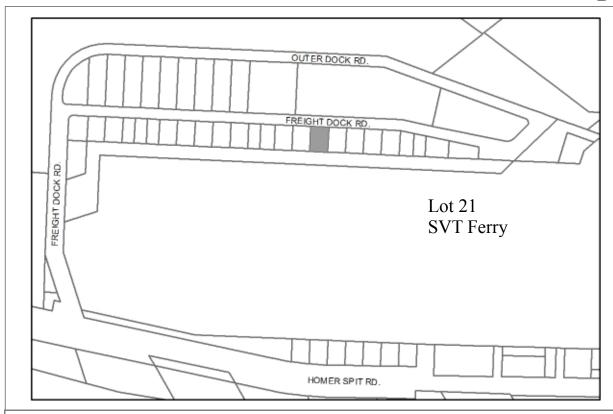
Legal Description: HM0940043 T06S R13W S35 TRACT 1-C THE FISHIN HOLE SUB NO 2

Zoning: Marine Commercial **Wetlands:** N/A

Infrastructure: Water, sewer, paved road access Address: 1114 Freight Dock Road

Leased to: L.H. and Marcia Pierce. Sportsman Supply/RV

Expiration: March 31, 2018, No options



Designated Use: Leased Lands

Acquisition History:

Area: 0.32 acres Parcel Number: 18103240

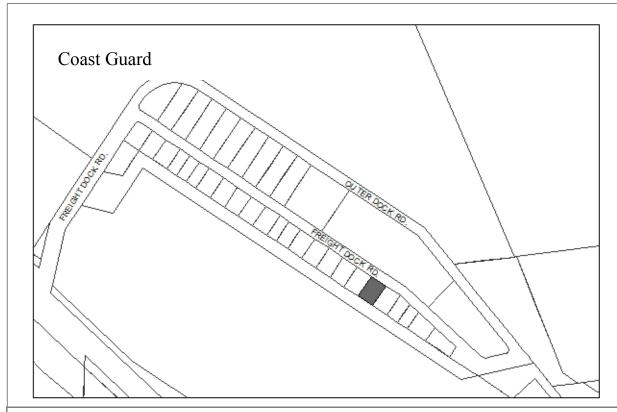
2012 Assessed Value: \$105,000

Legal Description: Homer Spit No 5 Lot 21

Zoning: Marine Industrial **Wetlands:** N/A

Infrastructure: Water, sewer, paved road access Address: 4323 Freight Dock Road

Leased to: Seldovia Village Tribe, for Kachemak Bay Ferry Resolution 10-41. Expiration May 31, 2030, two 5 year options



Designated Use: Leased to USCG

Acquisition History:

Area: 0.34 acres Parcel Number: 18103218

2012 Assessed Value: \$567,300 (Land: \$105,000 Structure: \$462,300)

Legal Description: Homer Spit Four subdivision Lot 2

Zoning: Marine Industrial

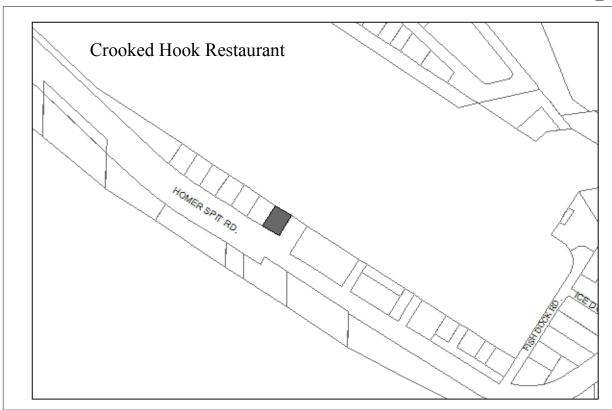
Wetlands: N/A

Infrastructure: Water, sewer, paved road access

Address: 4373 Freight Dock Rd

Leased to: USCG

Lease Renewal Options: None Expiration: September 30, 2016



Designated Use: Leased Land

Acquisition History:

Area: 12,700 sq ft **Parcel Number**:18103316

2012 Assessed Value: \$543,400 (Land: \$97,100 Structure: \$446,300)

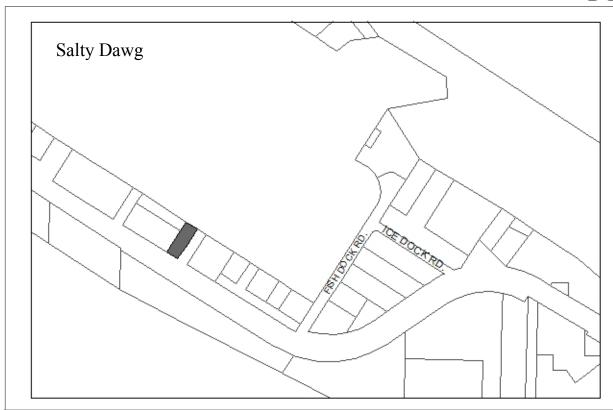
Legal Description: HM0890034 T07S R13W S01 HOMER SPIT SUB AMENDED LOT 19

Zoning: Marine Commercial **Wetlands**: None

Infrastructure: Paved road, water and sewer Address: 4262 Homer Spit Road

Leased to: Harbor Bar & Grill

Expiration: Lease expires 2/1/2046, no options.



Designated Use: Leased Lands

Acquisition History:

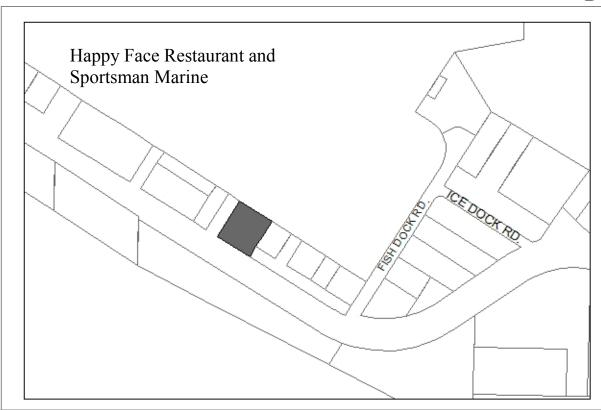
Area: 0.23 acres Parcel Number: 18103309

2009 Assessed Value: \$238,200 (Land: \$80,700 Structure: \$157,500)

Legal Description: HM0890034 T07S R13W S01 HOMER SPIT SUB AMENDED LOT 30

Zoning: Marine Commercial Wetlands: N/A
Infrastructure: Water, sewer, paved road access Address: 4390 Homer Spit Road

Leased to: John Warren, Salty Dawg Expiration: 1/31/2026. No options.



Designated Use: Leased Land **Acquisition History:**

Area: 24,639 sq ft (0.57 acres) **Parcel Number:**18103432

2012 Assessed Value: \$619,800 (Land: \$166,700 Structure: \$453,100)

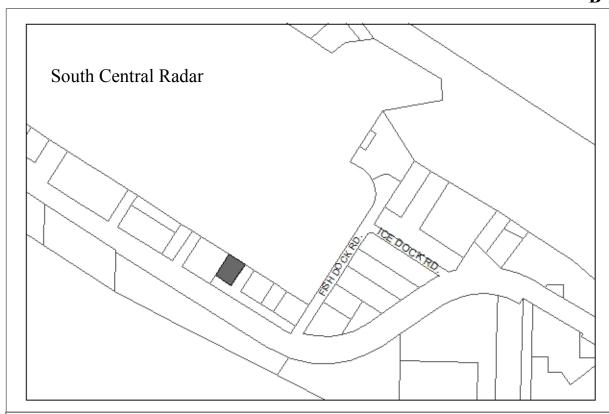
Legal Description: HM0890034 T07S R13W S01 HOMER SPIT AMENDED LOT 32

Zoning: Marine Commercial **Wetlands**: None

Infrastructure: Paved road, water and sewer. Address: 4400 Homer Spit Road

Leased to: Happy Face Restaurant and Sportsman Marine

Expiration: 5/15/2034. Two, 5 year options.



Designated Use: Leased Land

Acquisition History:

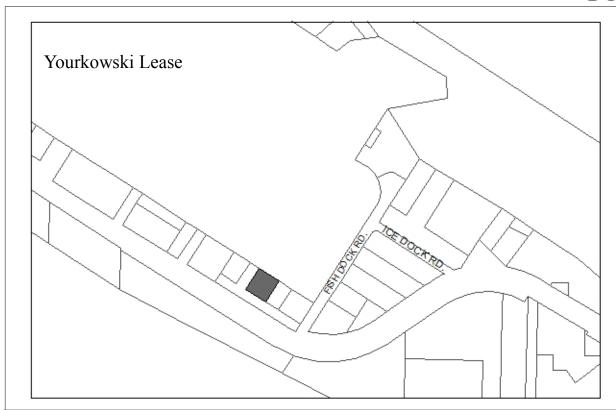
Area: 0.2 acres Parcel Number: 18103431

2012 Assessed Value: \$162,900 (Land: \$72,100 Structure: \$90,800)

Legal Description: HM0920050 T07S R13W S01 HOMER SPIT SUB NO TWO AMD LOT 88-1

Zoning: Marine Commercial Wetlands: N/A
Infrastructure: Water, sewer, paved road access Address: 4406 Homer Spit Road

Leased to: Mark & Laura Zeiset dba South Central Radar Expiration: 11/1/2022, two additional 5 year renewal options



Designated Use: Leased Lands

Acquisition History:

Area: 0.29 acres Parcel Number: 18103442

2012 Assessed Value: \$277,500 (Land: \$97,100 Structure: \$180,400)

Legal Description: HM0920050 T07S R13W S01 HOMER SPIT SUB NO TWO AMENDED LOT 88-2

Zoning: Marine Commercial

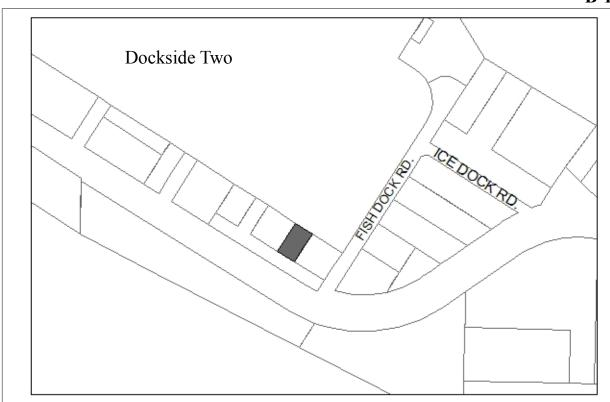
Wetlands: N/A

Infrastructure: Water, sewer, paved road access
Address: 4460 Homer Spit Road

Leased to: Mike Yourkowski

Lease Renewal Options: one 10 year renewal option.

Expiration: 11/30/15, plus renewal option. Leaseholder is exercising options.



Designated Use: Leased Land

Acquisition History:

Area: 7,749 sq ft. (0.18 acres) **Parcel Number:**18103443

2012 Assessed Value: \$115,400 (Land: \$66,300, Structure: \$49,100)

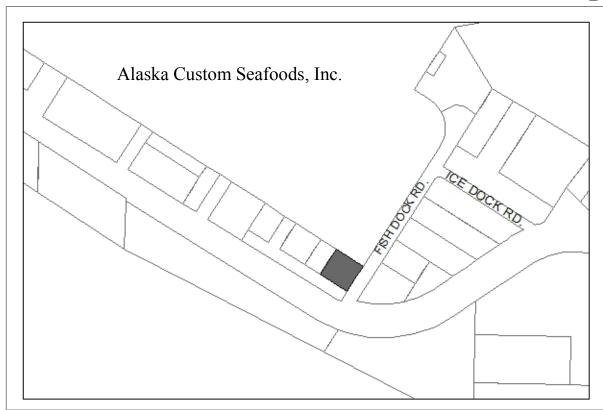
Legal Description: HM0920050 T07S R13W S01 HOMER SPIT SUB NO TWO AMENDED LOT 88-3

Zoning: Marine Commercial **Wetlands**: None

Infrastructure: Paved road, water and sewer. Address: 4470 Homer Spit Road

Leased to: William Sullivan dba Dockside Two dba Kachemak Bay Seafoods

Expiration: 4/15/2022, no options.



Designated Use: Leased land

Acquisition History:

2012 Assessed Value: \$222,400 Land Value - \$102,400 Structure Value - \$120,000

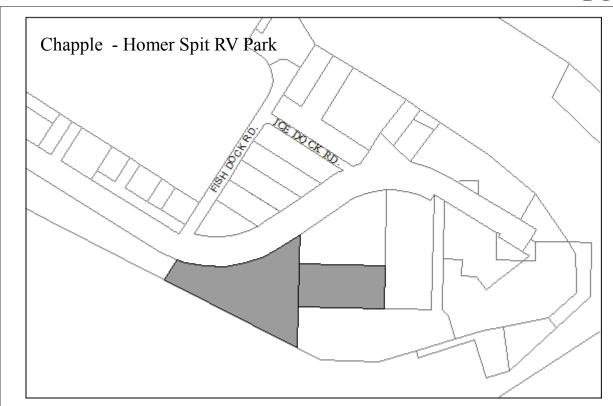
Legal Description: HM0920050 T07S R13W S01 HOMER SPIT SUB NO TWO AMENDED LOT 88-4

Zoning: Marine Commercial **Wetlands**: None

Infrastructure: Paved road, water and sewer. Address: 4474 Homer Spit Road

Leased to: Brad Faulkner DBA Alaska Custom Seafoods, Inc.

Leased month to month.



Designated Use: Leased Land **Acquisition History:**

Area: 192,970 sq ft **Parcel Number:**18103402, 03

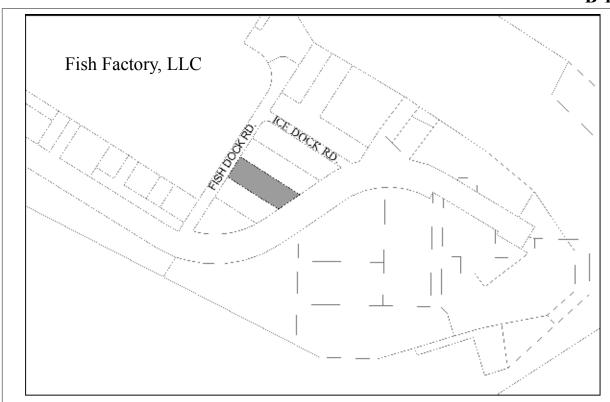
2009 Assessed Value: Total: \$593,400 Land: \$474,600 Structures: \$118,800

Legal Description: HM0890034 T07S R13W S01 HOMER SPIT SUB AMENDED LOT 50. HM0890034 T07S R13W S01 HOMER SPIT SUB AMENDED LOT 49 EXCLUDING THAT PORTION AS PER LICENSE AGREEMENT 205/928.

Zoning: Marine Industrial	Wetlands: None
Infrastructure: Paved road, water and sewer.	Address: 4535 Homer Spit Road

Leased to: John & Margaret Chapple. Homer Spit Campground

Expiration: 12/31/2026, two addition 3 year options.



Designated Use: Leased Land **Acquisition History:**

Area: 27,470 sq ft (0.63 acres) **Parcel Number**:18103421

2012 Assessed Value: \$841,900 (Land: \$180,600 Structure: \$661,300)

Legal Description: HM0900052 T07S R13W S01 CITY OF HOMER PORT INDUSTRIAL NO 3

LOT 12-A1

Zoning: Marine Industrial

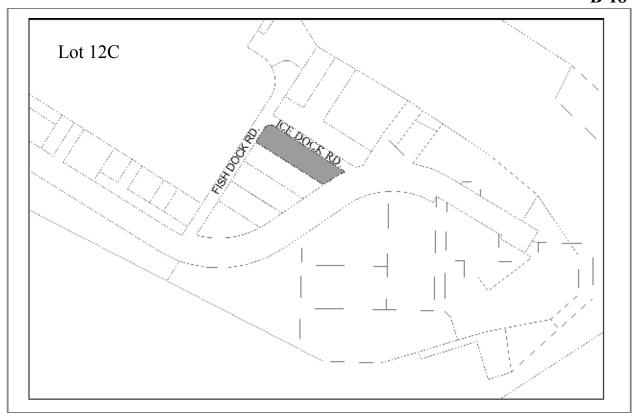
Wetlands: None

Infrastructure: Paved road, water and sewer.

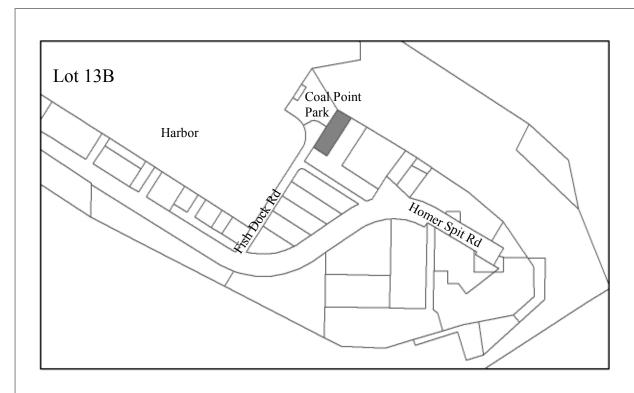
Address: 800 Fish Dock Road

Leased to: Fish Factory, LLC

Expiration: 3/31/2020 with two 10 year options



Designated Use: Lease land Acquisition History:		
Area: 0.79 Acres	Parcel Number: 18103452	
2012 Assessed Value: \$802,000 (Land: \$216,400 Structure: \$586,300)		
Legal Description: City of Homer Port Industrial No 2 Lot 12C		
Zoning: Marine Industrial		
Infrastructure: Water, sewer, paved road access	Address: 4501 Ice Dock Road	
Leased by Resolution 2008-37 to Harbor Leasing (Auction Block) Expiration: 3/31/2028 Options: two additional 5 year options		
Finance Dept. Code:		



Designated Use: Lease **Acquisition History:**

Area: 0.52 acres Parcel Number: 18103425

2012 Assessed Value: \$194,400

Legal Description: City of Homer Port Industrial Subdivision No 2 Lot 13B

Zoning: Marine Industrial **Wetlands:** N/A

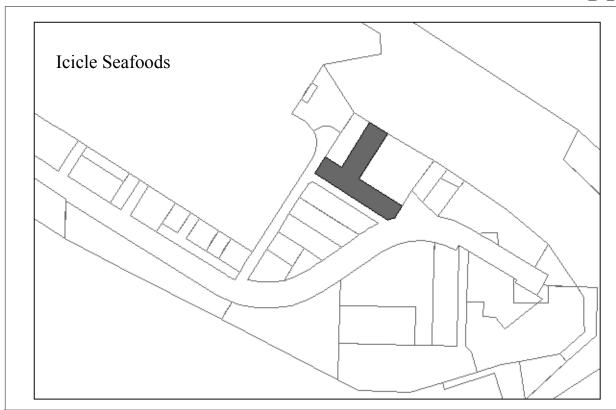
Infrastructure: Water, sewer, paved/gravel road Address: Fish Dock Road

access

Former Porpoise Room lot. Fisheries use encouraged but not required.

Resolution 14-043, 20 year lease with two five year options.

Expiration: 4/30/2034



Designated Use: Leased Land

Acquisition History:

Area: 1.49 acres Parcel Number: 18103419

2012 Assessed Value: \$534,900 (Land: \$359,600 Structure: \$175,300)

Legal Description: HM0890034 T07S R13W S01 HOMER SPIT SUB AMENDED ADL 18009 LOT 41

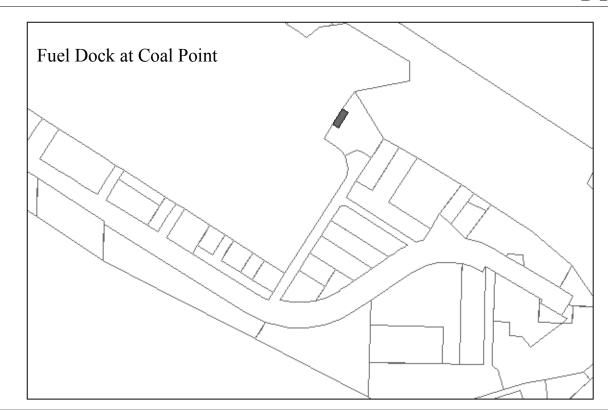
(ADL 18009)

Zoning: Marine Industrial

Wetlands: N/A

Infrastructure: Water, sewer, paved road access
Address: 842 Fish Dock Road

Leased to: Icicle Seafoods, Inc Expiration: 9/14/2029. No options.



Designated Use: Leased Land **Acquisition History:**

Area: 0.07 acres Parcel Number: 18103427

2012 Assessed Value: \$476,100 (Land: \$31,100 Structure: \$476,100)

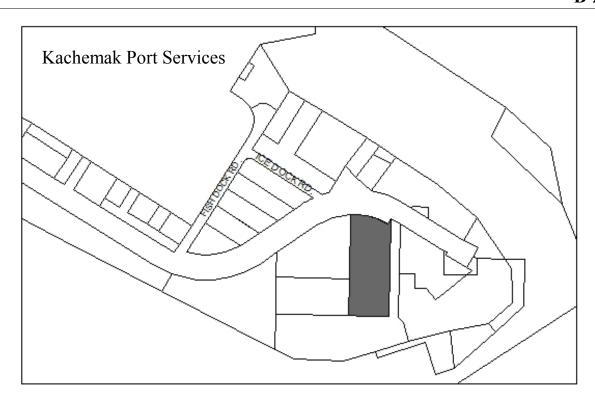
Legal Description: HM0890034 T07S R13W S01 HOMER SPIT SUB AMENDED THAT PORTION OF COAL POINT MONUMENT PARK AS PER LEASE AGREEMENT 187 @ 921

Zoning: Marine Industrial **Wetlands**: None

Infrastructure: Paved road, water and sewer. Address: 843 Fish Dock Road

Leased to: Harbor Enterprises/Terminal Oil Sales. Coal Point Fuel Dock.

Expiration: 11/30/2018. No options left.



Designated Use: Leased Land. Also includes the Port Maintenance Shop and a large tank. **Acquisition History:**

Area: 2.23 acres (Lease is for a small portion of the lot)

Parcel Number: 18103404

2012 Assessed Value: 1,540,500 (\$Land: \$496,500 Structure: \$1,044,000)

Legal Description: HM0890034 T07S R13W S01 HOMER SPIT SUB AMENDED LOT 48 EXCLUDING THAT PORTION AS PER LICENSE AGREEMENT 190 @ 98

 Zoning: Marine Industrial
 Wetlands: N/A

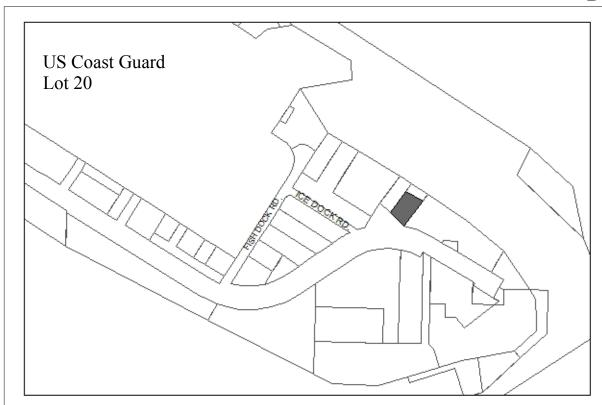
 Infrastructure: Water, sewer, paved road access
 Address: 4667 Homer Spit Road

Leased to:

ACS MACTel lease: Expires 11/21/2033 with two additional one year options. (875 sq ft lease)

Alaska Marine Highway lease: Alaska Marine Highway System to built a warehouse to support ferry operations, summer 2011. Lease expires 2060. (16,000 sq ft leased)

The Port Maintenance Shop is on this lot, and a large water tank, and other accessory structures.



Designated Use: Lease **Acquisition History:**

Area: 0.35 acres Parcel Number: 18103445

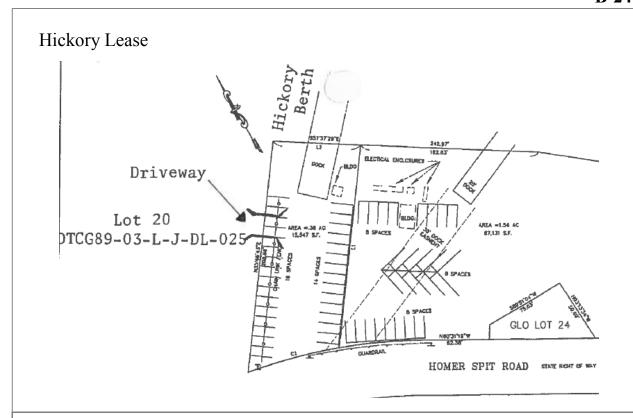
2012 Assessed Value: \$112,800

Legal Description: Portion of Government Lot 20

Zoning: Marine Industrial	Wetlands: N/A
Infrastructure: Water, sewer, paved road access	Address: 4688 Homer Spit Road

Leased to: US Coast Guard. Lease expires September 30, 2023

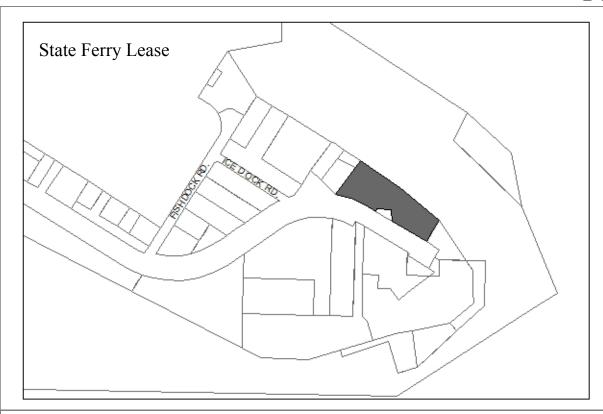
Resolution 15-009 approved an additional 20 year lease.



See page B-25. This lease is a portion of the Pioneer Dock.

West trestle of the Pioneer Dock, for mooring and parking on west trestle and Lot 45A.

Leased to: Coast Guard. Expiration September 30, 2022. DTCG89-03-L-J-DL-034.



Designated Use: Ferry Terminal and Staging

Acquisition History: Quitclaim Deed to KPPUDIST #1 2/18/64: Orig Cert filed between KPPUD and BLM for Harbor use for 25 years on 7/29/55.

Area: 1.83 acres or 79,799 sq ft **Parcel Number:**18103447

2012 Assessed Value: \$1,076,900 (\$423,800 Land, \$653,100 Structure)

Legal Description: HM0930049 T07S R13W S01 HOMER SPIT SUB NO 6 VELMA'S ADDN LOT 45-A

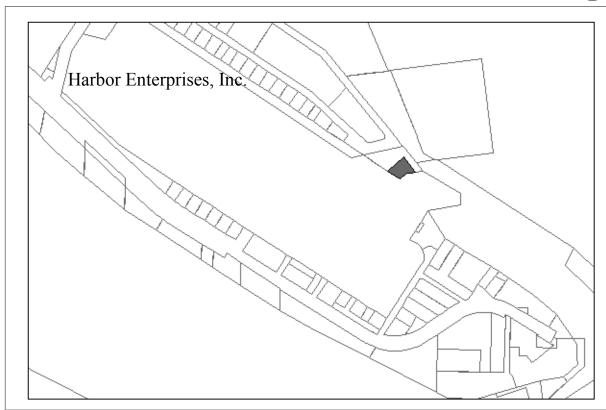
Zoning: Marine Industrial Wetlands: None

Infrastructure: Paved road, water and sewer. Address: 4690 Homer Spit Road

Leased to: Alaska Marine Highway

Expiration: April 30, 2060

MOA on file regarding ferry terminal and city maintenance shop.



Designated Use: Leased Land (Fuel tanks for fuel dock) **Acquisition History:**

Area: 20,000 sq ft (0.459 acres) **Parcel Number:**18103260

2012 Assessed Value: \$361,800 (Land: \$140,400 Structure: \$221,400)

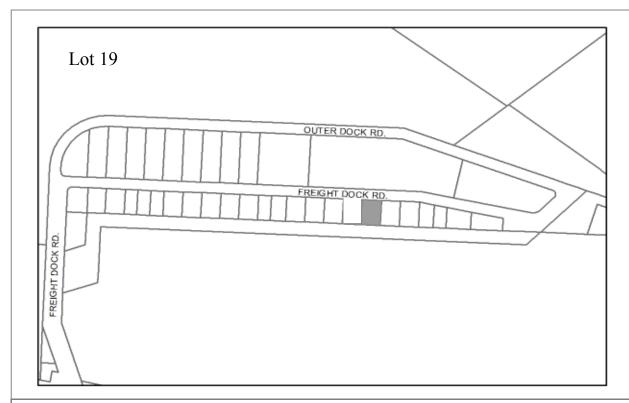
Legal Description: HM0970072 T07S R13W S01 HOMER SPIT NO 6 8-E-1

Zoning: Marine Industrial Wetlands: None

Infrastructure: Paved road, water and sewer. Address: 4607 Freight Dock Road

Leased to: Harbor Enterprises/Terminal Oil Sales

Expiration: 12/1/2018 no options left.



Designated Use: Lease (Resolution 09-33) **Acquisition History:**

Area: 0.96 acres, 0.32 acres **Parcel Number:** 181032 38

2012 Assessed Value: \$105,000

Legal Description: Homer Spit No 5 Lots 19

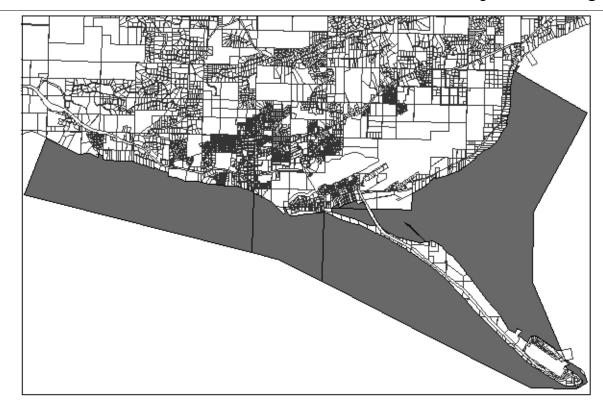
Zoning: Marine Industrial **Wetlands:** N/A

Infrastructure: paved road, water and sewer

Notes: Leased to Fortune Sea LLC, 10 year lease expires 4/30/2023

Section C

Other City Lands
Generally Undesignated



Designated Use: Tidelands **Acquisition History:**

Area: 6,784 acres **Parcel Number:** 18107001, 17728001, 17528001

1810125, 1810126

2012 Assessed Value: \$22,345,000

Legal Description: Portions of ATS 612

Zoning: Not zoned Wetlands:

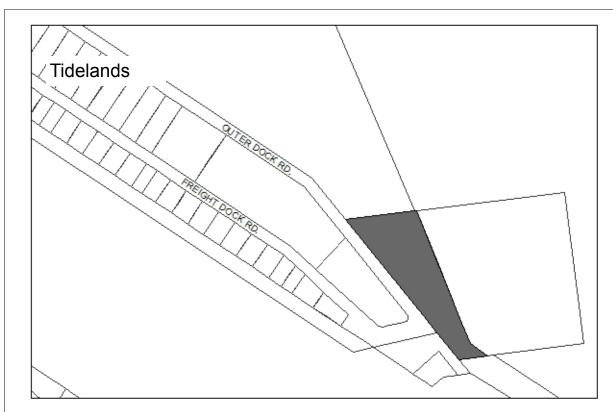
17728001—HM0742265 T06S R13W S29 ALASKA TIDELAND SURVEY 612 . 499.54 acres, \$83,200 assessed value. Patent title 1977, 84-25 Annexed by City.

17528001 HM0770064 T06S R14W S30 ALASKA TIDELANDS SURVEY NO 612 POR SEC 23 24 & POR SEC 19 & 30. 1641.24 acres. Assessed Value: \$83,400. City Granted Title 1977 under Preference Right effective 1/3/59 Ord 84-25 Annexed by City.

18107001—HM0770064 T07S R13W S14 ALASKA TIDELANDS SURVEY 612 THAT PORTION LYING WITHIN SEC 13 & 14 & 22 THRU 24 & 26 THRU 28 & 33 THRU 36 OF T06SR13W & WITHIN SEC 1 & 2 OF T07SR13W EXCLUDING THAT PORTION OF TIDELANDS VESTED TO STATE OF ALASKA & EXCE. 4753 acres. \$20,890,100, includes Pioneer Dock improvements

Patent 1974 002459-0 Book 80 Page 171

Mariner Park and Mud Bay were nominated by the City as Western Hemisphere Shorebird Reserve Sites in 1994 ("whissern"). They are recognized as sites of international importance. http://www.whsrn.org/



Designated Use: Tidelands **Acquisition History:**

Area: 4.19 acres Parcel Number: 18103213

2009 Assessed Value: \$800,800

Legal Description: T 6S R 13W SEC 36 T 7S R 13W SEC 1 SEWARD MERIDIAN HM 0920050 HOMER SPIT SUB NO TWO AMENDED TRACT A

Zoning: Not zoned Wetlands: Tidelands

Infrastructure:

Includes part of the causeway for the deep water dock. Lease agreement for deep water dock land, B192 p648 \$830/yr ADL 224560 55 year lease, July 1989– July 2044



Designated Use: Undesignated

Acquisition History: Detling Deed 6/10/82

Area: 0.03 acres each. Total of 2,613 sq ft

Parcel Number: 177154 02, 03

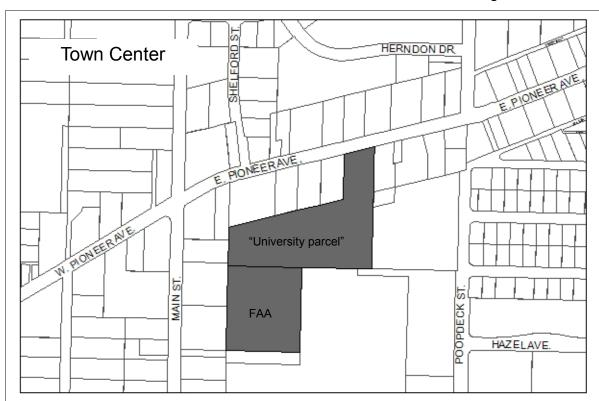
2015 Assessed Value: \$1,400

Legal Description: T6S R 13W SEC 20 SEWARD MERIDIAN HM 0670365 W R BENSON SUB AMENDED LOT 46 EXCLUDING HOMER BY-PASS ROAD, T 6S R 13W SEC 20 SEWARD MERIDIAN HM 0670365 W R BENSONS SUB AMENDED LOT 47 EXC HOMER BY-PASS RD*

Zoning: Central Business District Wetlands: Possibly. Lots are steep.

Infrastructure: Paved Road and sidewalk

Notes: Lots are steep; they run from the Sterling Highway grade down the slope to the adjoining property. Lot dimensions are approximately 50'x30'.



Designated Use: UA land: Land was sold to the City by UA with the intent it would be used for town center. FAA site: Held for possible UA/state shared consortium library agreement and land trade for land at Bridge Creek. Resolution 14-084 Identifying Homer FAA Site Sub Tract 38A in the Town Center as a Viable Location for a Community Center.

Acquisition History: UA: Ord 03-61 purchase.

Area: 7.71 acres	Parcel Number: 17719209, 17708015
2009 Assessed Value: \$520,200	
Legal Description: Homer FAA Site Sub Tract 38A, UA lot: Portion of Nils O Svedlund Sub lot 7 tract B, long legal.	
Zoning: Central Business District	Wetlands: City had a wetland delineation done in 2006. There is about a 1/2 acre of wetlands between the two sites.
Infrastructure: Must be built as land is developed.	
Finance Dept. Code:	



Designated Use: Sell

Acquisition History: The western lots were granted by State Patent.

Area: 10 acres total. Each lot is 2.5 acres.

Parcel Number: 179080 09, 15, 25, 26

2009 Assessed Value: Each lot: \$20,400. Total: \$81,600

Legal Description: Government Lots 10, 21, 24, 25, HM T06S R13W S14

Zoning: General Commercial 2

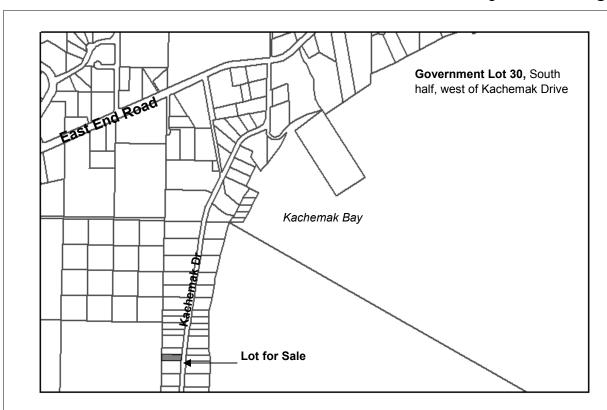
Wetlands: Lots are mostly wetlands. Formal delineation would be needed prior to any project planning.

Infrastructure: No infrastructure currently available.

Notes: Two adjacent lots are privately owned. The rest of the square lots are owned by the Kenai Peninsula Borough.

There is limited legal access to the eastern lots. There may be no legal access to the western lots.

Resolution 15-030(A) Sell



Designated Use: Sell (Resolution 2011-37(A))

Acquisition History: Tax foreclosure, Ord 2010-24(S)

Area: 0.49 acres Parcel Number:17908050

2009 Assessed Value: \$2,300

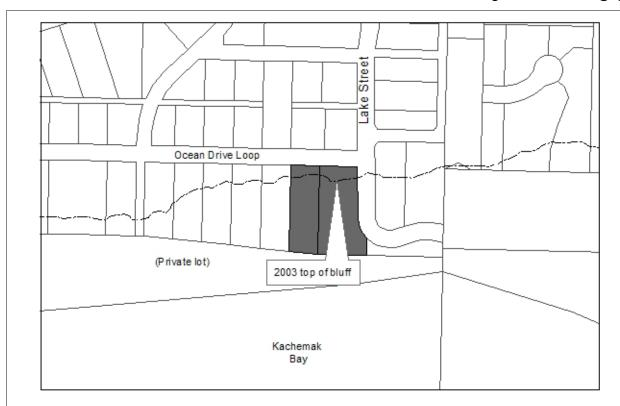
Legal Description: South half of Government Lot 30 Lying West of Kachemak Drive

Zoning: Rural Residential **Wetlands:** Will require wetland permit for

development

Infrastructure: Paved road, power lines. Part of Phase II Kachemak Drive Water and Sewer LID.

Notes: Acquired from the Kenai Peninsula Borough through tax foreclosure. Parcel is wetlands.



Designated Use: Sell (Resolution 2009-33)

Acquisition History: Tax foreclosure (seawall) KPB Ord 02-41

Area: 1.66 acres **Parcel Number**: 177174-06, 07

2009 Assessed Value: \$51,500 (combined value)

Legal Description: Lot 43 and 44, Oscar Munson Subdivision

Zoning: Rural Residential **Wetlands:** Most of these lots are tidal and critical

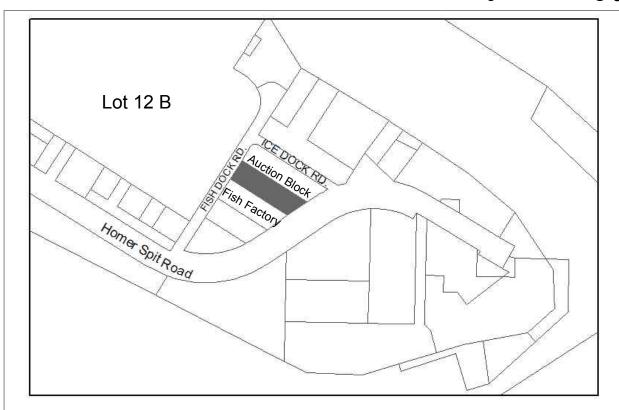
habitat.

Infrastructure: Gravel road, water and sewer, seawall.

Notes: These lots contain seawall frontage. There is little to any developable area. There continues to be bluff erosion above the seawall on these lots. There are seawall and LIS assessments due on these properties. Contact Finance for payoff amounts. No commercial appraiser was willing to conduct an appraisal.

Resolution 2009-33: Sell Lots 43 and 44 Oscar Munson Subdivision.

February 2012 update: City Manager will put the lots out to bid in the spring, using the Borough assessment as the minimum bid instead of an appraisal. No local appraisers were able to appraise the property because there are no comparable properties, and the land has limited to no value for residential development.



Designated Use: Leased Lands

Acquisition History:

Area: 0.68 acres Parcel Number: 18103451

2009 Assessed Value: \$265,300

Legal Description: City of Homer Port Industrial Subdivision No 4 Lot 12-B

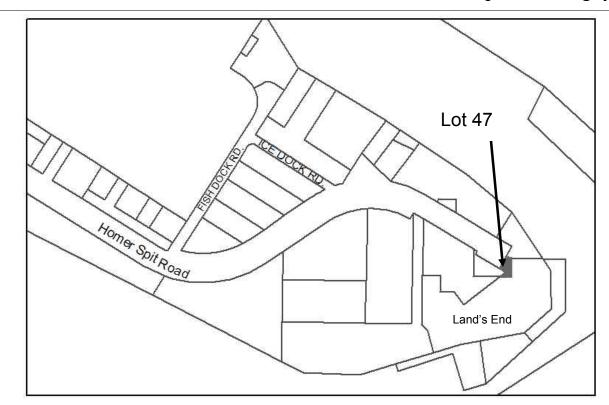
Zoning: Marine Industrial

Infrastructure: Water, sewer, paved road access | Address:

Parcel has the fish grinder on it, and possibly a short term lease for storage from neighboring business. The whole parcel is not readily available for a long term lease.

Resolution 09-33: Remove Lot 12-B City of Homer Port Industrial Subdivision No 4 from lots that may be leased until the drainage issues are resolved.

Resolution 10-21: Administration is directed to address the drainage problems and usage of this lot.



Designated Use: Undesignated. Has easement to Land's End

Acquisition History:

Area: 0.08 acres Parcel Number: 18103408

2015 Assessed Value: \$34,700

Legal Description: T 7S R 13W SEC 1 SEWARD MERIDIAN HM 0890034 HOMER SPIT SUB

AMENDED LOT 47

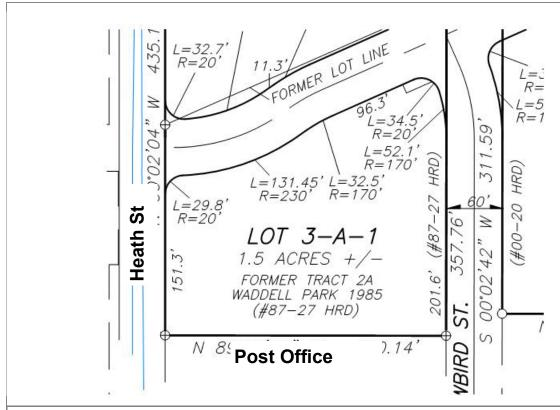
Zoning: Marine Industrial Wetlands: N/A

Infrastructure: Paved road, sewer through lot

Notes:

2006 Land Allocation Plan: consider the status of this lot. In the process of selling to Lands End, spring 2014.

2016 update: no progress.



Designated Use: Sell, Ordinance 15-30 **Acquisition History: Purchased**

Area: 1.5 acres Parcel Number: (TBD)

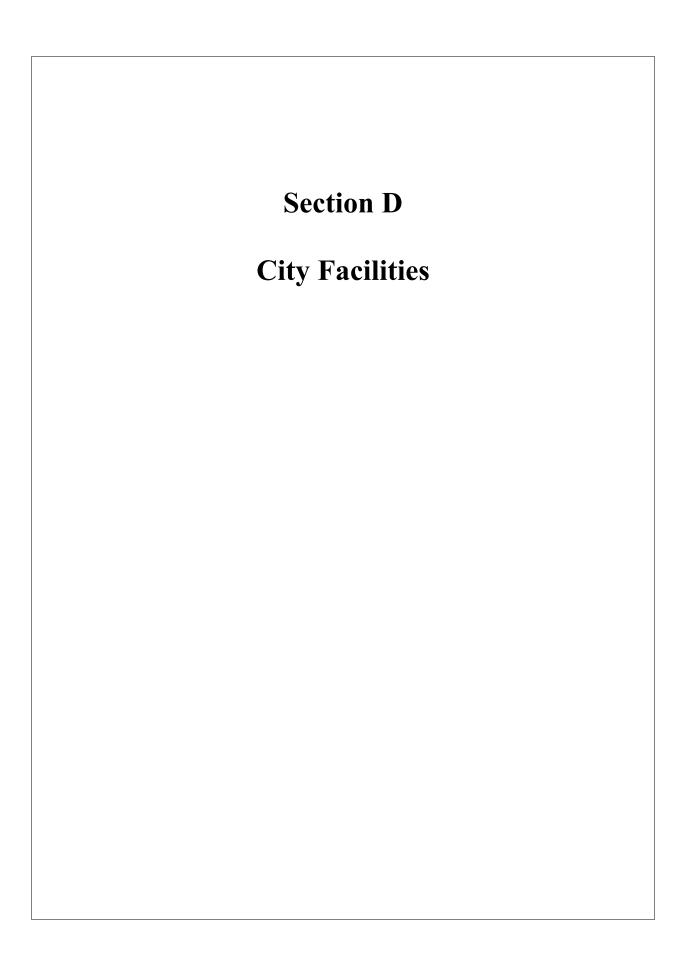
2015 Assessed Value: (not applicable; cabins have been removed and lot is being replatted and reduced in size to create road right of way)

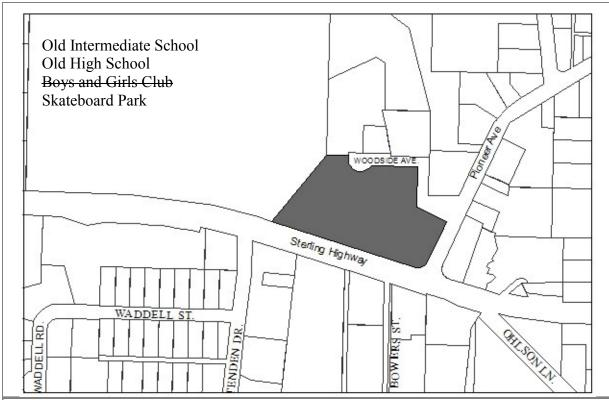
Legal Description: Former Tract 2-A Waddell Park Sub 1985 Replat, to

Zoning: CBD Wetlands: N/A

Infrastructure: full utilities, Grubstake extension will include paved road and sidewalk.

Notes: Road construction scheduled for 2016. Project funding from State appropriation and matching City HART funds.





Designated Use: Resolution 14-110, Designating the Homer Education and Recreation Complex (HERC) Site as the Location for the Proposed New Homer Public Safety Building **Acquisition History:** Given to the City by KPB. Old Middle School and HS. Reso 98-63

Area: 4.3 acres Parcel Number: 17510070

2015 Assessed Value:\$4,809,400 (Land \$809,400 Structure, built in 1956 25,000 sq ft \$4,000,000)

Legal Description: HM2000022 T06S R13W S19 TRACT 2 HOMER SCHOOL SURVEY 1999 CITY ADDN

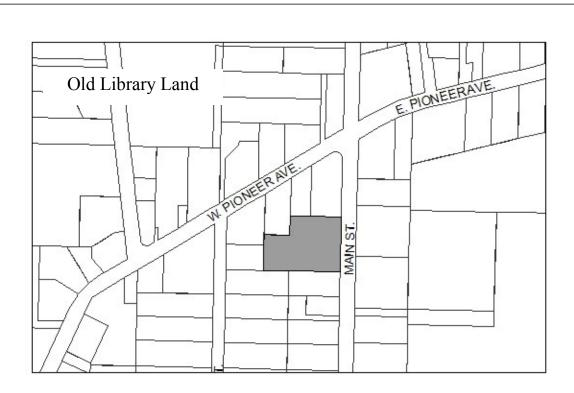
Zoning: Central Business District Wetlands: Creek on western edge

Infrastructure: Paved access and parking. Water and Sewer.

Notes:

- Skateboard Park on premises.
- Deed restrictions removed by Kenai Peninsula Borough, fall 2014

Finance Dept. Code: 170.0032 175.100.05



Designated Use: Sell.

Acquisition History: Deed: Jewel July 1982 (back lot portion) Deed: Watson 1978 (library/Pioneer area)

Area: 1.31acres Parcel Number: 17514416

2015 Assessed Value: \$277,700

Legal Description: T 6S R 13W SEC 19 SEWARD MERIDIAN HM 2008016 HOMER PUBLIC

LIBRARY NO 2 LOT 2

Zoning: Central Business District **Wetlands:** Drainage and wetlands may be present

Infrastructure: Paved road, water, sewer, natural gas

Notes: This land was formerly part of the old library site. The library building was subdivided onto its own lot, and sold. This lot was put up for sale but did not receive any bids. Minimum bid in late 2007 was set at \$462,500. Intent to sell the lot and pay down debt on the library loan.

Land was put on the market again in 2009 with a minimum bid of \$228,000, and no bids were received. Resolution 11-037(A) Offer for sale, and if not sold, designate as a conservation buffer. February 2012 update: Land will be put on the market again in the spring. January 2106: no action taken, needs an updated appraisal prior to advertising for sale.

The land has a nice bay view, but would require stumping. Driveway access off of Main Street is very steep. It is likely significant dirt work would be needed to make this lot viable for commercial or multifamily development.



Designated Use: Library. Resolution 2003-72 **Acquisition History:** KPB Ord 93-09

Area: 5.25 acres **Parcel Number**:17710739, 17710740

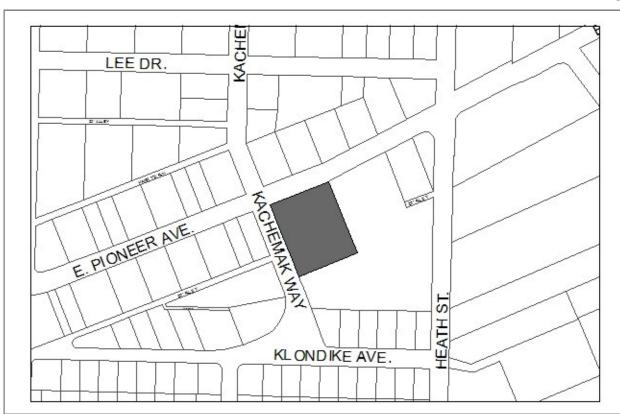
2015 Assessed Value:\$7,973,300 (Land 829,800, Structure 7,503,600)

Legal Description: HM2005036 T06S R13W S20 TRACT B GLACIER VIEW SUB NO 26, HM2005036 T06S R13W S20 TRACT A GLACIER VIEW SUB NO 26

Zoning: Central Business District **Wetlands:** Some wetlands present

Infrastructure: Paved road access, trail access, gas, water and sewer available.

Notes:



Designated Use: City Hall

Acquisition History: Purchased, Schoulz 12/31/86

Area: 1.12 acres Parcel Number: 17720408

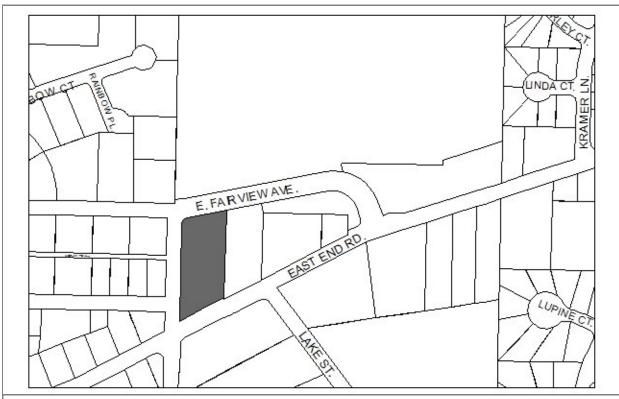
2015 Assessed Value:\$2,067,700 (Land 241,200 Structure 2,206,700)

Legal Description: HM2004048 T06S R13W S20 Glacier View Subdivision Campus Addition Lot 6-A-2

Zoning: Central Business District **Wetlands:** None

Infrastructure: Paved road access, gas, water and sewer.

Notes: New addition and remodel 2011/12. Lower parking area paved.



Designated Use: Police and fire stations

Acquisition History: Straub Warr Deed 4/74, partial purchase Straub 4/5/74

Area: 1.57 acres Parcel Number: 17702057

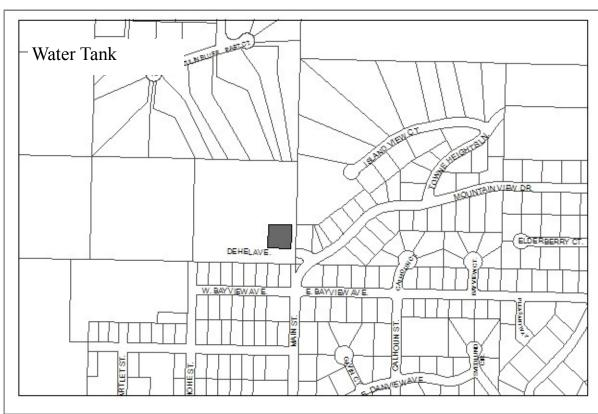
2009 Assessed Value: \$2,391,400 (Land: \$326,900 Structure: \$2,064,500)

Legal Description: HM 0870011 NEW HOMER HIGH SCHOOL NO 2 Tract 1-B

Zoning: Central Business District Wetlands: N/A

Infrastructure: Water, Sewer, Paved access

Notes:



Designated Use: Water Tank (A Frame Tank) **Acquisition History:** Dehel Deed 6/1/65

Area: 0.5 acres Parcel Number: 17504011

2015 Assessed Value: \$345,800 (Land: \$34,100, Structure (water tank)

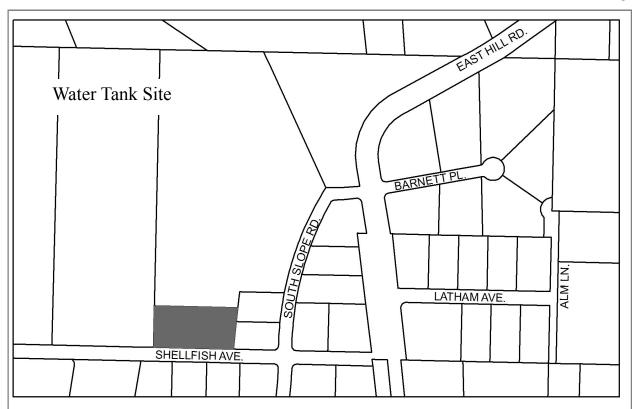
Legal Description: HM T06S R13W S18 N 150 FT OF THE S 250 FT OF THE E 180 FT OF THE

NE1/4 SE1/4

Zoning: Rural Residential **Wetlands:** Possible drainage through site

Infrastructure: N/A

Notes:



Designated Use: Future Water Tank **Acquisition History:** Ordinance 14-39

Area: 1.5 acres Parcel Number: 17701009

2015 Assessed Value: \$98,000

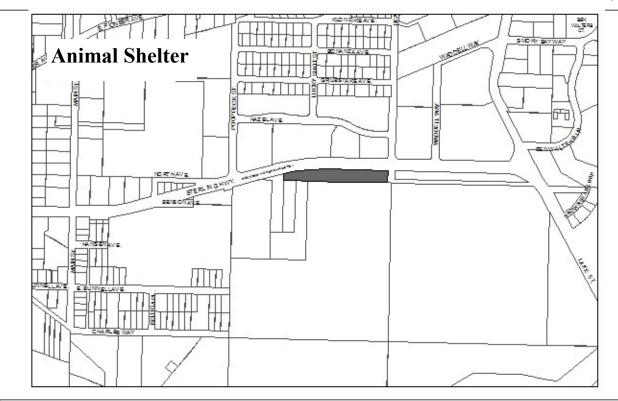
 $\textbf{Legal Description:} \ \ \textbf{T6S R13W SEC 17 SEWARD MERIDIAN HM 2014023 BARNETT SUB}$

QUIET CREEK ADDN 2014 TRACT A2

Zoning: Rural Residential **Wetlands:**

Infrastructure: N/A

Notes: Future location of a new water tank. (2016 construction?)



Designated Use: Animal Shelter

Acquisition History: Heath Deed 3/10/71

Area: 1.85 acres Parcel Number: 17714020

2015 Assessed Value: \$1,515,300 (Land \$378,900, Structure \$1,136,400)

Legal Description: Glacier View Subdivision No 18 Lot 1

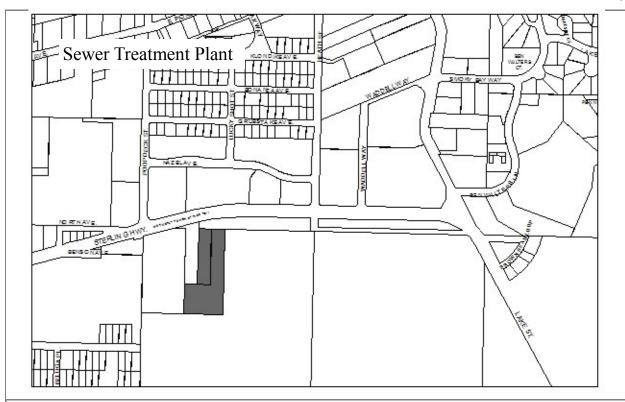
Zoning: Central Business District Wetlands: N/A

Infrastructure: Water, Sewer, gas, gravel access via Public Works

Notes: Also includes landscaped area along the Sterling Highway maintained by Parks and

Recreation, and named Superintendent's Park.

Constructed in 2004. 3,828 sq feet.



Designated Use: Sewage Treatment Acquisition History: see below

Area: 4.08 acres **Parcel Number:** 177140 14, 15

2009 Assessed Value: \$3,429,700 (Land: \$813,800 Structures/Improvements: \$2,615,900)

Legal Description:T 6S R 13W SEC 20 SEWARD MERIDIAN HM POR PER E1/2 NW1/4 NE1/4 SW1/4 PER D-60-164, T 6S R 13W SEC 20 SEWARD MERIDIAN HM THAT PORTION OF E1/2 NW1/4 NE1/4 SW1/4 PER D-60 @ 05

Zoning: Central Business District Wetlands: Yes

Infrastructure: Water and Sewer. Access via PW complex

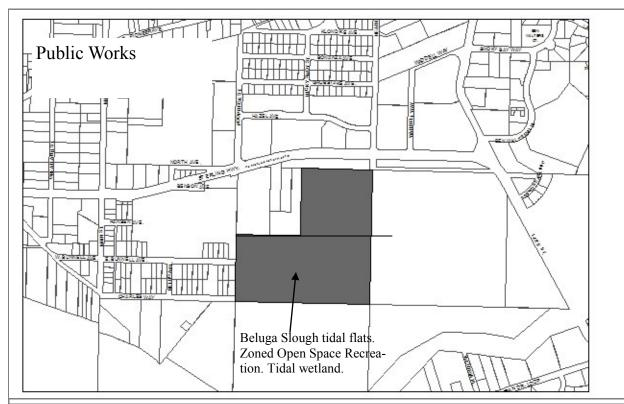
Notes:

Acquisition:

17414014: Mitchell Warr Deed 1/9/84 17714015: Heath/Whitmore Deed 3-71

2008 Resolution 08-48 recommends a replat to vacate common lot lines. Resolution 10-35(A) Replat the Sewer Treatment Plant lots to vacate the common lot line.

Within a FEMA mapped flood hazard area.



Designated Use: Public Works

Acquisition History: Heath Dead 3/10/71

Area: 30 acres Parcel Number: 17714016

2015 Assessed Value: \$3,284,500 (Land: \$1,812,100, Structures: \$1,472,300)

Legal Description: T 6S R 13W 4EC 20 SEWARD MERIDIAN HM NE1/4 NE1/4 SW1/4 & S1/2 NE1/4

SW1/4

Zoning: Central Business/Open Space **Wetlands:** Yes

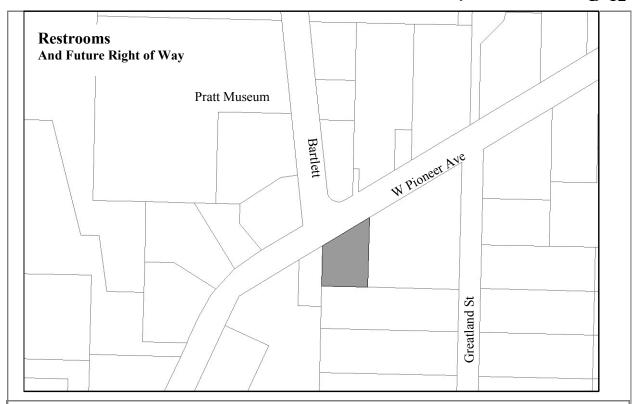
Infrastructure: Paved Road, water and sewer

Notes:

Within a FEMA mapped flood hazard area.

Lower portion of lot also nominated for inclusion in the Western Hemisphere Shorebird Reserve network, Resolution 15-064.

2015/16: Equipment shed constructed, Conditional Use Permit 15-02.



Designated Use: Restroom and Future right of way **Acquisition History:** Ordinance 2012-42

Area: 0.27 acres Parcel Number: 17514301

2015 Assessed Value: \$58,800

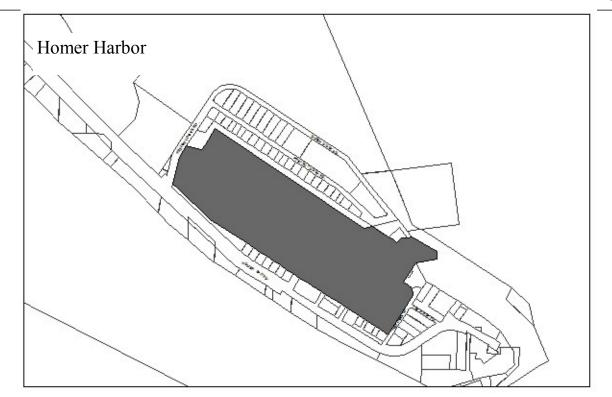
Legal Description: T 6S R 13W SEC 19 SEWARD MERIDIAN HM 0000049 BUNNELLS SUB LOT 75

Zoning: Central Business District **Wetlands:** Yes

Infrastructure: Paved Road, water and sewer

Notes:

Public restroom constructed 2013-2014 Future road extension for Bartlett.



Designated Use: Homer Small Boat Harbor

Acquisition History: Reso 99-51 Reconveyed from ACOE

Area: 72.94 **Parcel Number**: 18103214

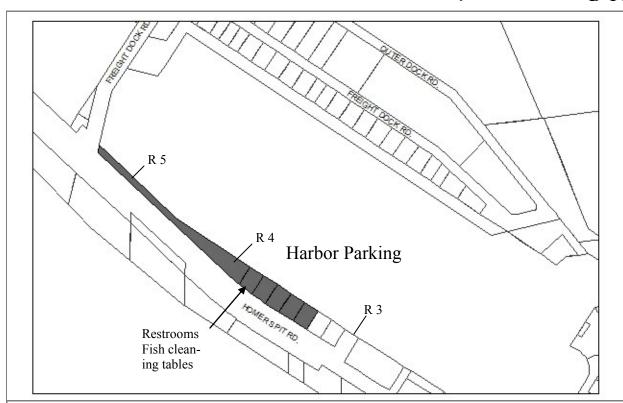
2015 Assessed Value: \$808,200

Legal Description: T 6S R 13W SEC 35 T 6S R 13W SEC 36 T 7S R 13W SEC 1 T 7S R 13W SEC 2 HM 0920050 HOMER SPIT SUB NO TWO AMENDED SMALL BOAT HARBOR SEWARD MERIDIAN

Zoning: Marine Commercial **Wetlands:** N/A

Infrastructure: floats, road access, water and sewer

Notes:



Designated Use: Parking **Acquisition History:**

Area: 3.12 acres **Parcel Number:** 181033 18-22, 24

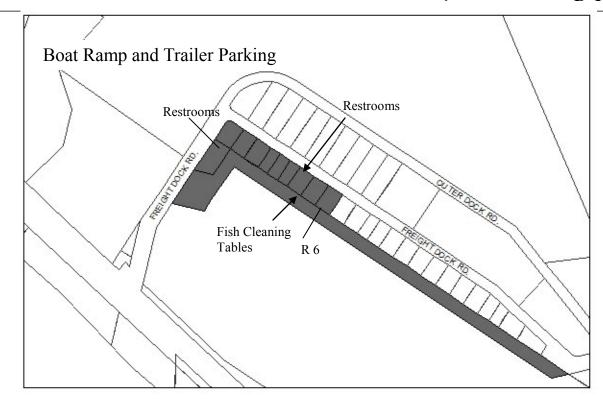
2015 Assessed Value: \$1,055,000 (Land: \$885,600, Structures: \$169,400)

Legal Description: T 7S R 13W SEC 1 SEWARD MERIDIAN HM 0890034 HOMER SPIT SUB AMENDED LOT 13-17, HM 0910003 HOMER SPIT SUB NO TWO SEWARD MERIDIAN LOT 12A

Zoning: Marine Commercial **Wetlands:** N/A

Infrastructure: Paved road, gas, Spit Trail, water and sewer, public restrooms

Notes: New restrooms at Ramp 5 constructed 2015/2016



Designated Use: Boat ramp and trailer parking **Acquisition History:**

Area: 8.32 acres **Parcel Number:** 181032 47-58, 18103216

2015 Assessed Value: \$1,999,000

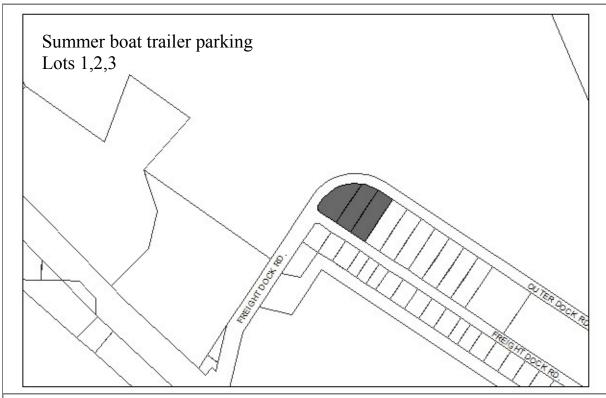
Legal Description: Homer Spit Sub No 5 Lots 28-37, Homer Spit Sub No 2 Amended Lot G-8

Zoning: Marine Industrial, over slope area is Metlands: N/A Marine Commercial

Infrastructure: paved road, gas, water and sewer, public restrooms

Notes: Includes boat launch (reconstructed in 2016), Spit Trail, boat trailer parking, two public restrooms and over slope area along the harbor.

Resolution 2007-51: Lots 14-35, RFP process should be delayed until the master parking plan and over slope development standards and issues are dealt with.



Designated Use: Acquisition History:

Area: 1.98 acres **Parcel Number:** 181032-21,22,31

2015 Assessed Value: \$562,300

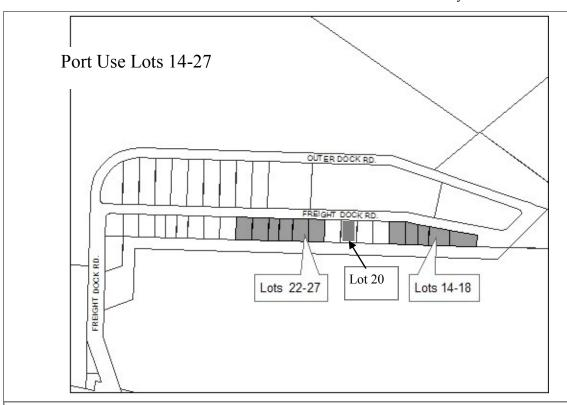
Legal Description: T 6S R 13W SEC 35 T 6S R 13W SEC 36 HM 0930012 HOMER SPIT SUB NO 5

SEWARD MERIDIAN LOT 1,2,3

Zoning: Marine Industrial Wetlands: N/A

Infrastructure: paved road, gas, water and sewer, Barge ramp

Notes:



Designated Use: Port Use **Acquisition History:**

Area: 3.16 acres **Parcel Number:** 18103233-37, 41-46

2015 Assessed Value: \$1,816,300

Legal Description: Homer Spit No 5 Lots 14-18, 22-27

Zoning: Marine Industrial Wetlands: N/A

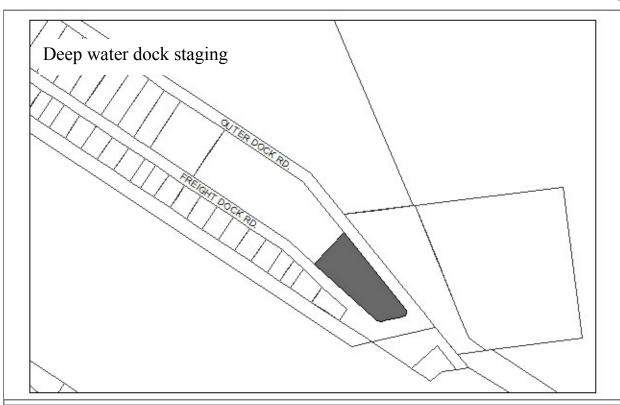
Infrastructure: paved road, gas, Spit Trail, water and sewer

Notes:

Resolution 2007-51: Lots 14-35, RFP process should be delayed until the master parking plan and over slope development standards and issues are dealt with.

The office completed in 2015 is on lots 22 and 23.

Lot 20 reserved for future travel lift Resolution 13-032



Designated Use: Deep water dock staging **Acquisition History:**

Area: 2.08 acres Parcel Number: 18103232

2015 Assessed Value: \$469,600

Legal Description: T 6S R 13W SEC 36 T 7S R 13W SEC 1 HM 0930012 HOMER SPIT SUB NO 5

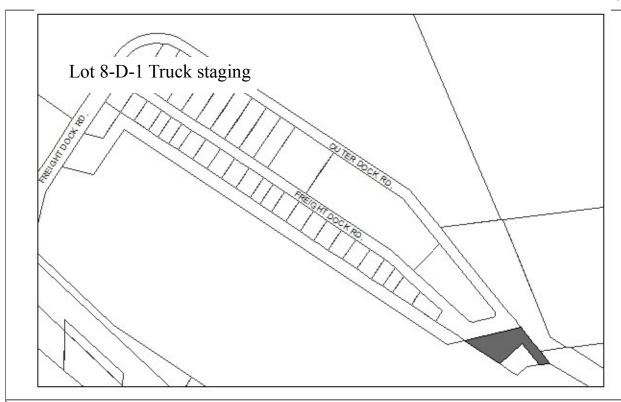
SEWARD MERIDIAN LOT 13

Wetlands: N/A **Zoning:** Marine Industrial

Infrastructure: paved road, gas, water and sewer

Notes:

Resolution 2007-51 Lot 13: Continue its current use as gear storage and cargo staging for Deep Water Dock cargo.



Designated Use: Commercial Truck Staging

Acquisition History:

Area: 1.12 acres Parcel Number: 18103259

2015 Assessed Value: \$301,800

Legal Description: T 7S R 13W SEC 1 SEWARD MERIDIAN HM 0970072 HOMER SPIT NO 6 8-D-1

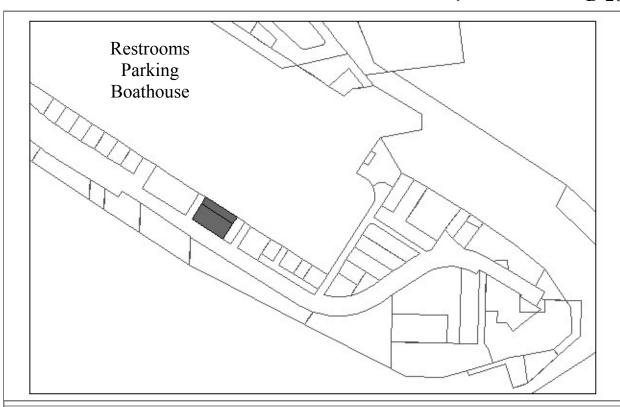
Zoning: Marine Industrial **Wetlands:** N/A

Infrastructure: Gravel road access, water and sewer

Notes:

Resolution 2007-51: Lot 8D1 should be reserved for a marine related business which could include a petroleum products tank farm and a pipeline out to the (expanded) Deep Water Dock. This lot to be RFP's at the appropriate time for this type of marine support activity.

2014 construction of guard shack for Deep Water Dock, restrooms and picnic facility, completion of Spit Trail, and paved the lot for dock staging.



Designated Use: Parking, restrooms and boathouse (Reso 16-043) **Acquisition History:**

Area: 0.65 and 0.28 acres, or 0.93 acres **Parcel Number:** 181033 10, 11

2009 Assessed Value: \$446,700 (Land: \$358,900 Structures: \$107,800)

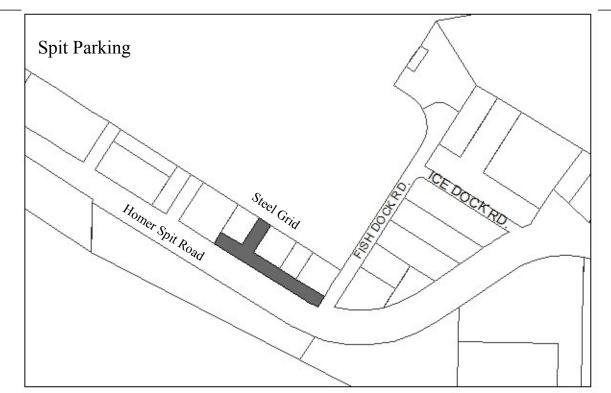
Legal Description: Homer Spit Subdivision Amended, Lots 28 and 29

Zoning: Marine Commercial

Infrastructure: Paved road, water and sewer

Restrooms built in 1974. Property was part of a Land and Water Conservation Fund Grant in 1972, Project #02-00072. Land may be required to remain parkland in perpetuity.

Former site of Harbormaster Office



Designated Use: Parking and Access **Acquisition History:**

Parcel Number: 18103441 Area: 0.6 acres

2015 Assessed Value: \$173,700

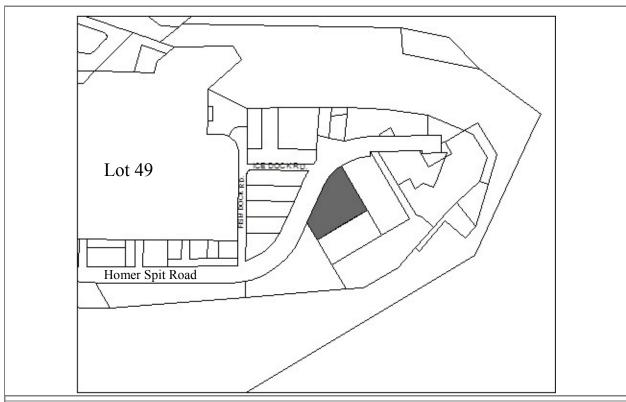
Legal Description: T 7S R 13W SEC 1 SEWARD MERIDIAN HM 0920050 HOMER SPIT SUB NO TWO AMENDED PARKING AND ACCESS AREA

Zoning: Marine Commercial Wetlands: N/A

Infrastructure: Paved road

Notes:

Provides parking for adjacent businesses, and harbor access.



Designated Use: Main Dock Staging

Acquisition History:

Area: 2 acres Parcel Number: 18103403

2015 Assessed Value: \$712,000

Legal Description: T 7S R 13W SEC 1 SEWARD MERIDIAN HM 0890034 HOMER SPIT SUB

AMENDED LOT 49

Zoning: Marine Industrial Wetlands: N/A

Infrastructure: Paved road, gas, water and sewer

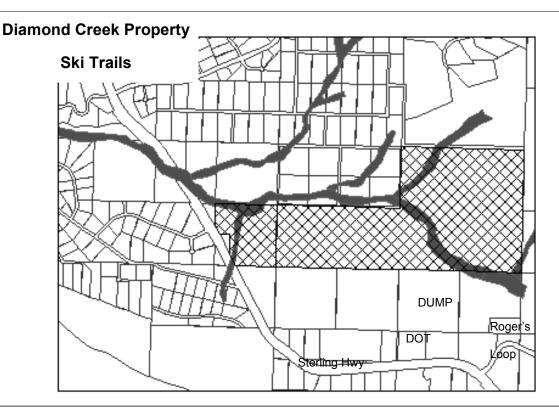
Notes:

Resolution 2007-51: Continue to use for dredge material dewatering.

Section E

Parks + Beaches

Cemeteries + Green Space



Designated Use: Public Purpose for park land

Acquisition History: Ordinance 07-03. Forest Legacy grant/KHLT/long term public ownership

Area: 273 acres (240 acres and 33 acres) **Parcel Number**: 17302201, 17303229

2015 Assessed Value: \$325,100

Legal Description: HM T06S R14W S09 SE1/4 EXCLUDING THE W1/2 SW1/4 SE1/4 SE1/4 and HM T06S

R14W S10 SE1/4 & S1/2 SW1/4.

Zoning: Not in city limits **Wetlands:** Yes. Diamond Creek flows through these lots. Larger lot is mostly wetland.

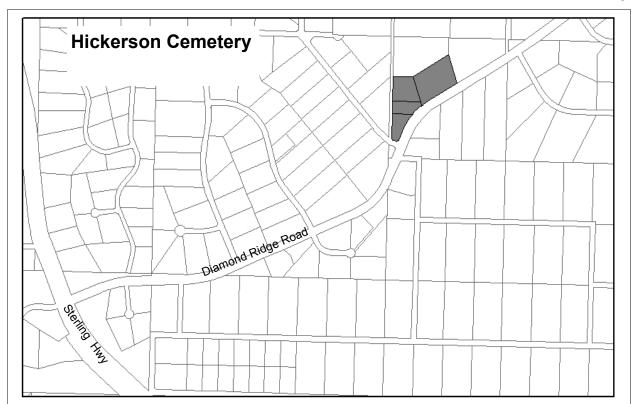
Infrastructure: Limited legal and physical access. Western lot has Sterling Highway frontage.

Notes: Ski trails, managed by Kachemak Nordic Ski Club

Acquisition notes: the Kachemak Heritage Land Trust purchased the property from the University of Alaska via a Forest Legacy Grant from the state of Alaska. The City accepted ownership of the land, to keep it for public park land in perpetuity, as required by the grant.

Conservation Easement Resolution 2010-48, Recording# 2010-003220-0 Resolution 13-055 Adopting the Diamond Creek Recreation Area Plan

The Plan was accepted by the State of Alaska Forest Legacy Program on 11/19/2014. Management and development of the property must follow the adopted and approved plan.



Designated Use: Hickerson Memorial Cemetery

Acquisition History: Deed American Legion Gen Buckner Post 16 4/23/70. Ordinance 10-30

Parcel Number: 17321011, 13, 14, 15 Area: 6.91 acres

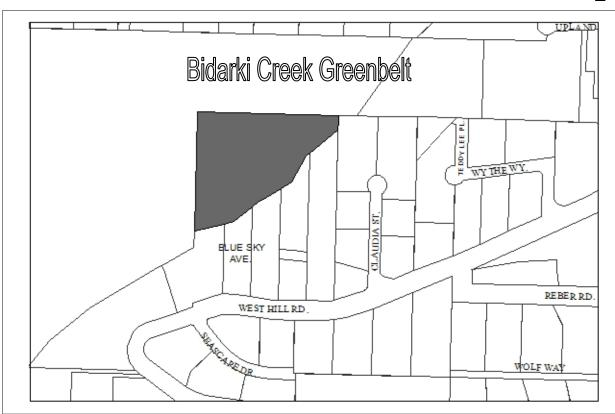
2015 Assessed Value: \$196,700 (Land \$184,800, Structure \$11,900)

Legal Description: HM0631146 T06S R14W S03 TICE ACRES SUB HICKERSON MEMORIAL CEMETERY. Tice Acres Replat No 1, lots 11-A, 11B & 11-C

Wetlands: N/A Zoning: Not within city limits

Infrastructure: paved access

Notes: Lots 11 A, 11B, and 11C purchased for \$205,000 Ordinance 10-30.



Designated Use: Public Purpose. Retain as undeveloped Greenbelt and to protect drainage.

Acquisition History: KPB Ordinance 83-01

Area: 6.57 acres Parcel Number: 17503025

2015 Assessed Value: \$10,600

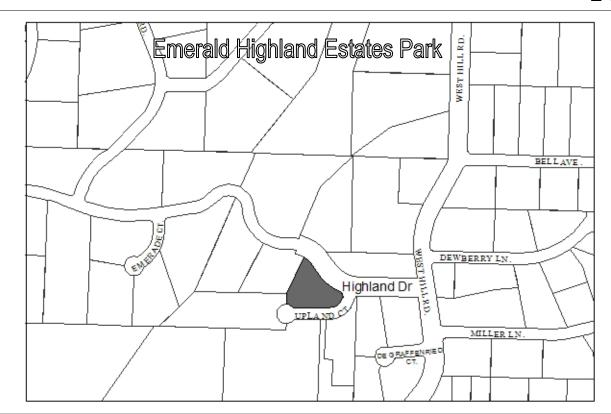
Legal Description: HM T06S R14W S13 SW1/4 SE1/4 NORTH OF SKYLINE DRIVE EXCLUDING

SKYLINE DR SUB

Zoning: Rural Residential Wetlands: Bidarki Creek runs through the lot

Infrastructure: No access, no utilities

Notes: Much of the lot is very steep gorge, down to Bidarki Creek. One portion may be developable at the north end. Slope there is approximately 15%. There is no legal or physical access to the land at this time.



Designated Use: Public Use/Emerald Highland Estates Park

Acquisition History: Gangle Deed, 12/1989

Area: 1.04 acres Parcel Number: 17502056

2015 Assessed Value: \$50,800

Legal Description: HM0770024 T06S R14W S13 EMERALD HIGHLAND ESTATES SUB UNIT 3 LOT

1B BLOCK 3

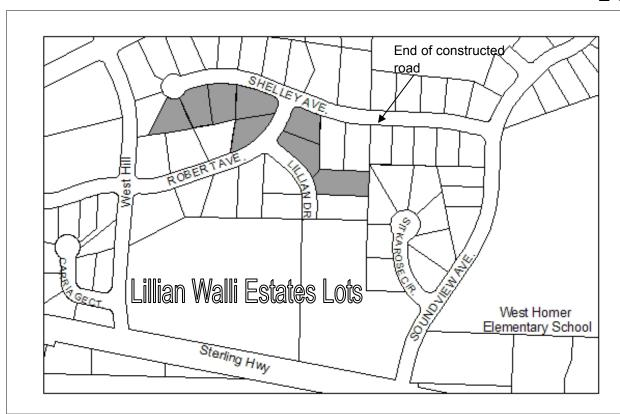
Zoning: Rural Residential **Wetlands:** The whole lot is potential wetlands. Creek present long western property line.

Infrastructure: Gravel road access

Notes: This land was deeded to the city by the original subdivider. However, there is a plat note restricting the use of the park to residents within the subdivision. Historically the city has not wanted to provide any services to a park that is not explicitly open to the public. The solution is for each property owner in the subdivision to quitclaim deed their interest in the subdivision park, so the City has clear title.

History:

Resolution 2004-24A, Land Allocation Plan Resolution 2007-03 Emerald Park Master Plan



Designated Use: Sell

Acquisition History: Tax foreclosure. Eight lots, KPB Ord 93-09, 93-147, and 94-2(A)

Area: East lot is just over a third of an acre.

series 200 cores

Total Acreage: 3.02 acres.

Parcel Number: 175241-10-12, 26-30

Wetlands: All lots mapped as potential wetlands

2006 Assessed Value: \$7,800-\$8,400 per lot. Total: \$56,000

Legal Description: HM0880016 T06S R14W S24 LILLIAN WALLI ESTATE SUB LOT 60, 65, 66, 67,

70, 57, 58, 59.

Zoning: Rural Residential

Infrastructure: No roads, water or sewer immediately adjacent to these lots.

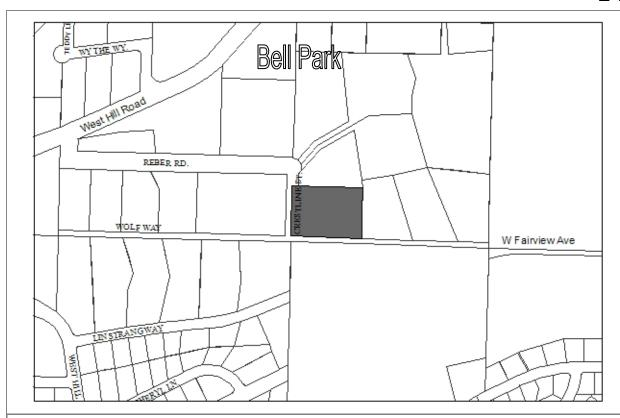
Notes: Resolution 2004-24A: The Council directed staff to work with Parks and Recreation to identify a lot to keep as a park.

Resolution 2012-50(S): Initiated a Special Assessment District to develop the subdivision. This process began in fall 2012.

These lots were previously assessed for the Sterling Highway Sewer line.

Resolution 15-030(A) Sell all lots. Ordinance 15-22 disposal. Appraisal as of June 17, 2015, market value of \$100,000. Properties have been advertised but not bids received in 2015.

Finance Dept. Code: 392.0005



Designated Use: W.R.Bell Public Park.

Acquisition History: Gifted by Daughter, Dene and Husband Edward Reber 8/20/1970

Area: 2.75 acres Parcel Number: 17524006

2009 Assessed Value: \$81,800

Legal Description: HM0700402 T06S R13W S18 TRACT E W R BELL SUB

Zoning: Rural Residential **Wetlands:** Drainages on lot.

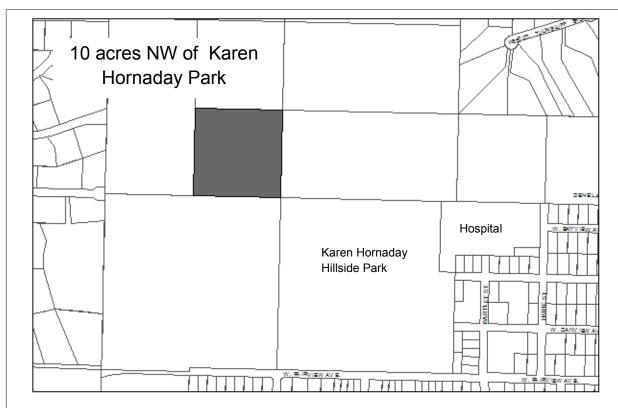
Infrastructure: Gravel road access. Rough trails across property.

Notes:

Park contains the gravesite of W.R. Bell.

It can be expected that the land to the south will be come a housing development. Some homes will be accessed from W Fairview Ave.

2009: Completion of Reber Trail, with HART funds and a state trails grant.



Designated Use: Retain for a future park Resolution 2011-37(A)

Acquisition History:

Area: 10 acres Parcel Number: 17504003

2015 Assessed Value: \$56,800*

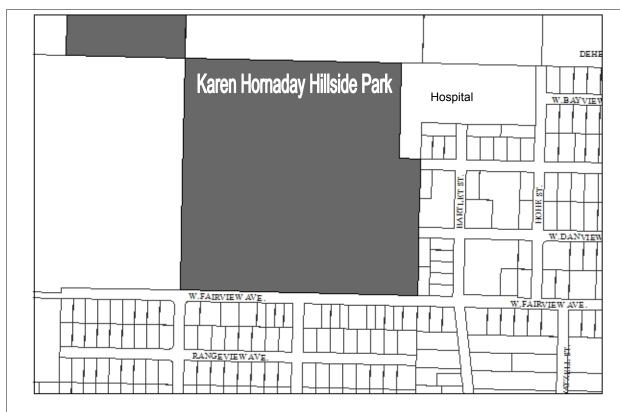
Legal Description: T6S R13W Sec 18 SE1/4 NE1/4 SW1/4

Zoning: Rural Residential **Wetlands:** Drainages and wetlands may be

present

Infrastructure: None. No access.

Notes: *2007—Land could not be appraised by private appraisal due to lack of legal access.



Designated Use: Public Recreational Purpose/Karen Hornaday Hillside Park **Acquisition History:** Homer Fair Association, Deed 8/1966 with covenants

Area: 38.5 acres Parcel Number: 17504023

2015 Assessed Value: \$155,000 (Land \$43,000 Structure \$112,000)

Legal Description: HM0980004 T06S R13W S18 THAT PORTION OF SW1/4 SE1/4 EXCLUDING SOUTH PENINSULA HOSPITAL SUB 2008 Addn

Zoning: Open Space Recreation **Wetlands:** Some drainages

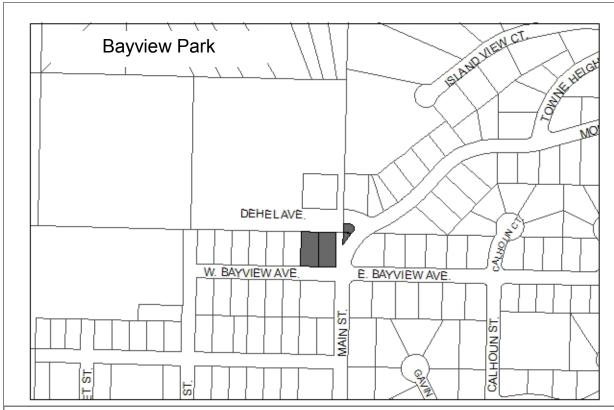
Infrastructure: Water, sewer and road access

Notes: The park has been part of two Land and Water Conservation Fund grants: 1980, #02-00270, and 2011/12, #02-00408. Land to remain parkland in perpetuity.

Campground, ball fields, day use picnic and playground area.

Resolution 09-59(A) adopted the park master plan.

Finance Dept. Code: 175.0003 (driveway, parking), 175.0007 (campground)



Designated Use: Public Purpose/Bayview Park/Water tank access **Acquisition History:** Large lots: Klemetsen Warranty Deed 5/8/67. Water tank access and part of Bayview Park.

Area: 0.58 acres total **Parcel Number:** 175051 07, 08 17726038, 17727049

2015 Assessed Value: \$95,900 total

Legal Description: 17505107: HM0562936 T06S R13W S18 TRACT A FAIRVIEW SUB LOT 2

17505108: HM0562936 T06S R13W S18 TRACT A FAIRVIEW SUB LOT 1

17726038: HM0760026 T06S R13W S17 KAPINGEN SUB UNIT 3 PARK RESERVE

17727049: HM0770065 T06S R13W S17 ISLAND VIEW SUB PARK

Zoning: Urban Residential **Wetlands:** N/A

Infrastructure: Paved road access, water, sewer

Notes:



Designated Use: ROW and Woodard Park

Acquisition History: ROW: Purchased for Harrington Heights LID, Ord 2000-13(S) 7/2000. Woodard

Park: Tax Foreclosure (Harry Gregoire), Park designation enacted in Reso 04-53

Area: ROW 0.85 acres Parcel Number: 17513329

Woodard Park: .025 acres | 17513328

2015 Assessed Value: ROW: \$79,700, Park: \$40,600

Legal Description: ROW: HM0860044 T06S R13W S19 BUNNELL'S SUB NO 17 LOT 12-A

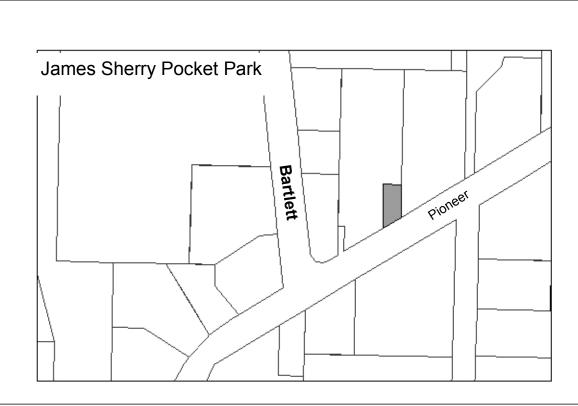
Woodard Park: HM0860044 T06S R13W S19 BUNNELL'S SUB NO 17 LOT 11-B

Zoning: Residential Office **Wetlands:** Woodard Creek and wetlands present

Infrastructure: Paved access on Bartlett. Part of completed Spruceview Road LID. Water and sewer present.

Notes:

Finance Dept. Code: ROW: 500.0051 Park:



Designated Use: Retain for use as public park or parking

Acquisition History: Ord 83-01 (KPB)

Area: 0.06 acres or 2,766 sq ft **Parcel Number:** 17514235

2015 Assessed Value: \$13,100

Legal Description: T 6S R 13W SEC 19 SEWARD MERIDIAN HM 2007124 BUNNELLS SUB NO 21

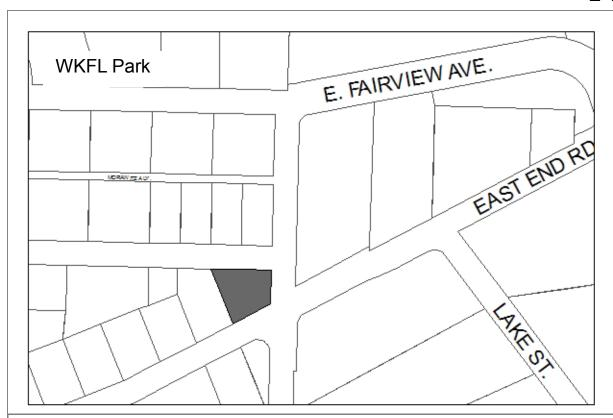
LOT 37F-1

Zoning: Central Business District **Wetlands:** Ditch across property

Infrastructure: Water and Sewer, paved sidewalk

Notes:

HEA/phone company utility infrastructure on lot—big green boxes.



Designated Use: WKFL Park

Acquisition History: Asaiah Bates Deed 3/88

Area: 0.31 acres Parcel Number: 17720204

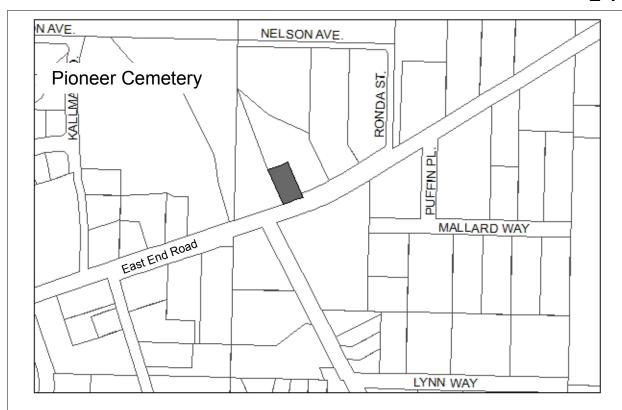
2015 Assessed Value: \$70,300

Legal Description: Glacier View Subdivision No 1 Replat of Lots 1, 8 & 9, Block 4 Lot 9-A

Zoning: Central Business District **Wetlands:** N/A

Infrastructure: Water, paved road, electricity

Public restroom constructed in 2013.



Designated Use: Pioneer Cemetery

Acquisition History: Quitclaim Deed Nelson 4/27/66

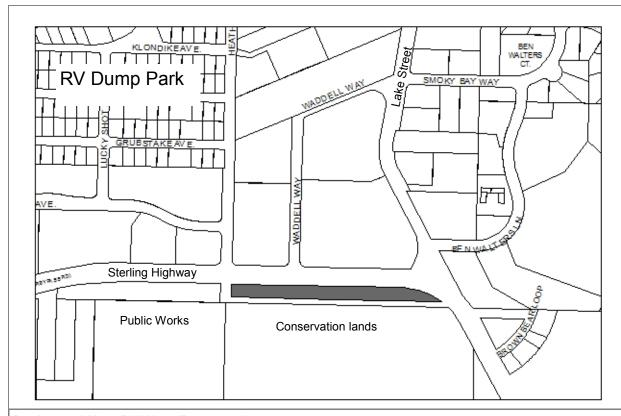
Area: 0.28 acres Parcel Number:17903007

2009 Assessed Value: \$26,400

Legal Description: James Waddell Survey of Tract 4 Lot 4A

Zoning: Residential Office **Wetlands:** N/A

Infrastructure: Paved Road



Designated Use: RV Water/Dump station

Acquisition History: Deed states "Waddell Park Tract"

Area: 1.73 acres Parcel Number: 17712014

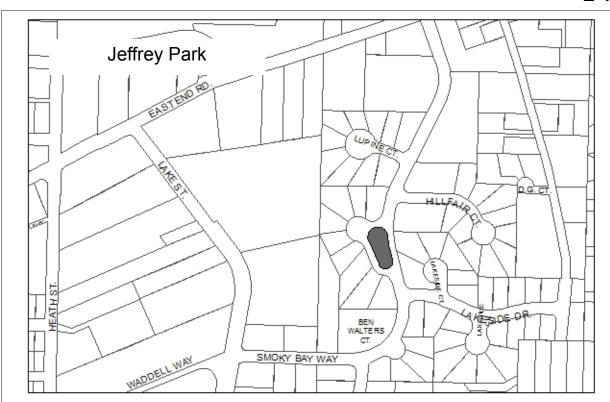
2015 Assessed Value: \$356,700

Legal Description: Waddell Subdivision, portion S of Homer Bypass Road

Zoning: Central Business District **Wetlands:**

Infrastructure: Water, Sewer, gravel/paved access

Notes: Part of Land and Water Conservation Project #02-00263.4, signed January 1983. Land to remain in park status in perpetuity.



Designated Use: Public Purpose/Greenbelt/Jeffrey Park

Acquisition History: Ordinance 83-27 (KPB)

Area: 0.38 acres Parcel Number: 17730251

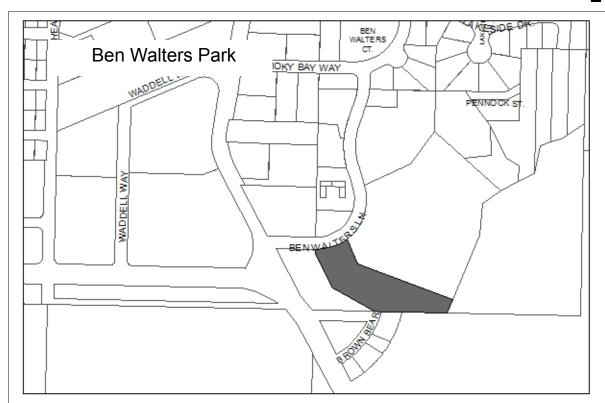
2015 Assessed Value: \$51,200

Legal Description: Lakeside Village Amended Jeffrey Park

Zoning: Urban Residential Wetlands:

Infrastructure: Paved Road, water, sewer

Notes: Neighborhood park. Grass and new swing sets installed in 2005. Fill brought in to the park to raise the ground level and deal with drainage issues in 2007.



Designated Use: Ben Walters Park. Public park or greenbelt per deed.

Acquisition History: Reso 83-22(S) Neal Deed 5/4/83. Donated. Deed amended 6/1/83.

Area: 2.48 acres Parcel Number: 17712022

2009 Assessed Value: \$493,200 (Land \$493,200, Structure \$44,200)

Legal Description: Lakeside Village Park Addition Replat Lot 1A-2

Zoning: Central Business District **Wetlands:** 3664 Ben Walters Lane

Infrastructure: Paved Road, water and sewer. Public restrooms, covered fire pit, lake access and dock.

Notes: In May 1982, a project agreement was executed for a Land and Water Conservation Fund project to develop the park. Project #02-00305. Land to remain park in perpetuity.

New swing set installed, 2008. New dock installed in 2009.



Designated Use: Bishop's Beach Park

Acquisition History: McKinley Warrant Deed 1/9/1984

Area: 3.46 acres Parcel Number: 17714010

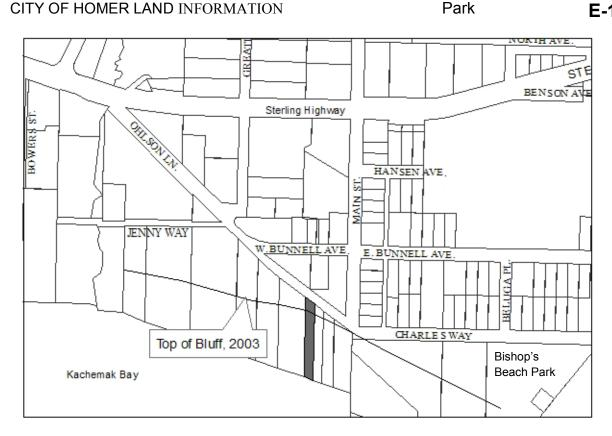
2015 Assessed Value: \$471,700 (Land \$465,300, Structure \$6,400)

Legal Description: HM T06S R13W S20 PTN GL 2 BEGIN S 1/16 CORNER SECS 19 & 20 & NW CORNER LOT 2 TH S 89 DEG 57'30" E 600 FT ALONG N BOUND LT 2 TO POB TH S 0 DEG 2' E 391 FT TO CORNER 2 ON MHW KACHEMAK BAY TH S 59 DEG 30' E 150 FT TO CORNER 3 TH N 38 DEG 0' E

Zoning: Central Business District **Wetlands:** Some wetlands (along boardwalk). Flood hazard area.

Infrastructure: Paved road access. No water or sewer. City maintained outhouses.

Notes:



Designated Use: City Park

Acquisition History: Donated by Herrick, Resolution 90-7

Area: 0.32 acres Parcel Number: 17520009

2015 Assessed Value: \$16,700

Legal Description: HM T06S R13W S19 PORTION THEREOF S OF OLSEN LANE

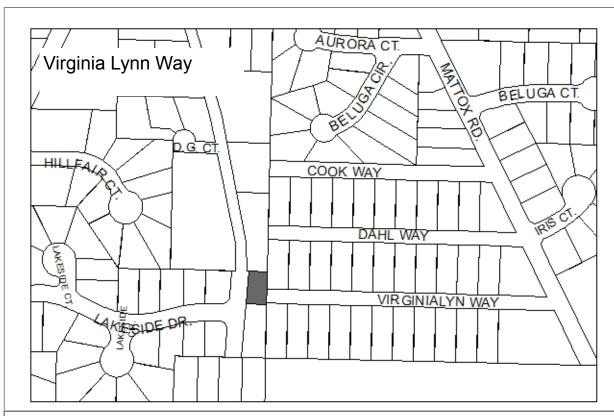
Zoning: Central Business District Wetlands: None. Bluff property.

Infrastructure: Gravel Road access, no water or sewer

Notes:

Resolution 15-030(A), Designate as park

Finance Dept. Code: 392.0008



Designated Use: Public use easement for Virginia Lynn Way, public park **Acquisition History:** Quit Claim Deed from NBA 1/4/83

Area: 0.21 acres Parcel Number: 17730239

2015 Assessed Value: \$32,100

Legal Description: T 6S R 13W SEC 20 SEWARD MERIDIAN HM 0840005 LAKESIDE VILLAGE SUB AMENDED LOT 2 BLK 4

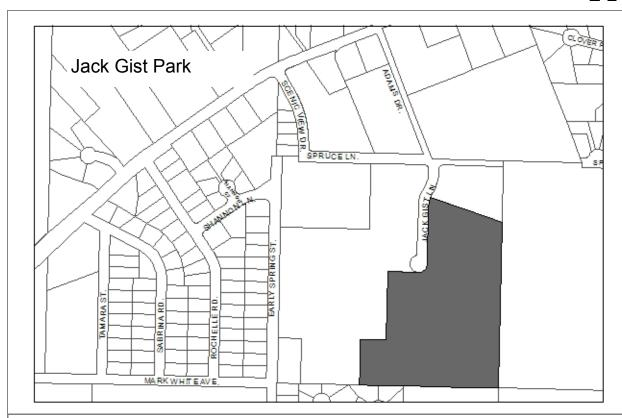
Zoning: Urban Residential Wetlands: possibly on a small portion

Infrastructure: Road access

Notes: This lot has a public use easement granted by the plat. This lot will likely be needed in the future to connect Virginia Lynn Way, because the adjacent lots are not wetlands and are developable. Access to Mattox Road is not know at this time; the ground drops and becomes very swampy.

Resolution 09-33: Dedicate road access for Virginia Lynn Way, across Lot 2 Block 4 Lakeside Village Subdivision Amended. Hold the remainder of the lot for use as a public neighborhood park. In 2009 the City retained a surveyor to work on this issue. 2010: professional opinion was given that no right of way dedication is required, however, a legal opinion may be sought to determine city liability outside a dedicated right of way, Spruceview Ave is a similar situation: a roadway is constructed across a parcel, not within a right of way.

Resolution 15-030(A) staff explore and bring a recommendation to replat through to Lakeside Drive



Designated Use: Jack Gist Ball Park

Acquisition History: Warranty Deed Moss 8/27/98

Area: 14.6 acres Parcel Number: 17901023

2015 Assessed Value: \$109,200

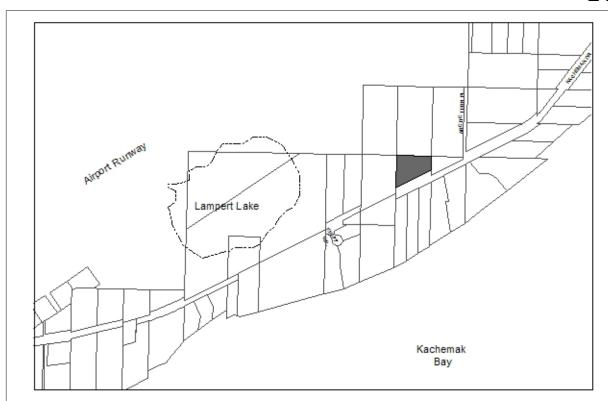
Legal Description: HM0990063 T06S R13W S15 JACK GIST SUB LOT 2

Zoning: Rural Residential **Wetlands:** May be present. Site is mostly fill and old dump.

Infrastructure: Gravel road access.

Notes: Old dump site. Land and Water Conservation Fund Grant Project #02-00369 for construction of 3 ball fields and parking area. Land to remain parkland in perpetuity.

No water or sewer to service the new ball fields. Parking lot constructed in 2006. Major funding needed to construct restrooms. 2009: ord 09-35(A) allocated \$33,000 for improvements to two ballfields.



Designated Use: Future Kachemak Drive Trail and rest area Resolution 2011-37(A) **Acquisition History: Ord** 96-16(A) (KPB)

Area: 1.65 acres Parcel Number: 17936020

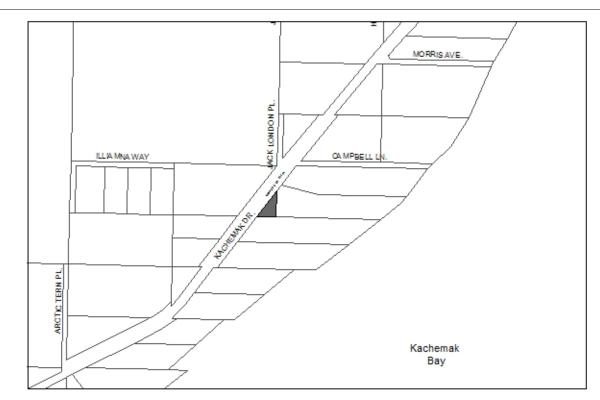
2015 Assessed Value: \$31,700

Legal Description: Scenic Bay Lot 4

Zoning: General Commercial 2 **Wetlands:** 100% Wetlands

Infrastructure: Paved Road

Notes:



Designated Use: Sell

Acquisition History: Tax Foreclosure Ord 78/18

Area: 0.24 acres Parcel Number: 17915003

2015 Assessed Value: \$22,600

Legal Description: That Portion of Govt Lot 3 Lying southwesterly of Kachemak Drive, T6S R13W S23

Zoning: Rural Residential Wetlands: No wetlands

Infrastructure: Paved road access

Notes: Limited developable area due to setback requirements from Kachemak Dr.

Resolution 15-030(A): List lot for sale pending appraisal and attempt to contact adjacent land owners to see if they have an interest in purchasing.



Designated Use: Resolution 15-030(A): Sell

Acquisition History: No history for Gov't Lot 36. Lot 1: Ordinance 97-06(S) KPB

Area: Gov't Lot 36: 5 acres

Parcel Number: 17910001, 17911005

Harry Feyer Subdivision Lot 1: 0.39 acres

2015 Assessed Value: \$38,100 (lot 36), \$30,900 (lot 1)

Legal Description: Government Lot 36 HM T06S R13W S14, Harry Feyer Subdivision Lot 1

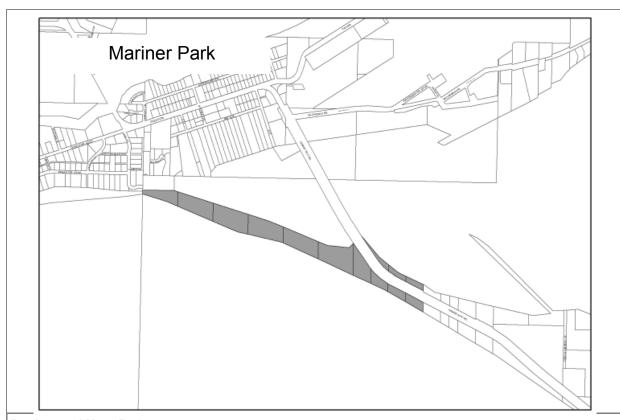
Zoning: Rural Residential Infrastructure: Paved Road access, power. Wetlands: Lot 36 is wetland. Lot 1 is not.

Notes: Access to Gov't lot 36 is by public access easement rather than dedicated Right of Way. Future development of this lot would need to address any access concerns.

Lot 1 is a sliver of land left over after the dedication of Kachemak Drive. Currently, two driveways cross the property to reach the homes to the west. The majority of this lot has an access easement across it, so there is only a portion of land that could be used for a structure. Further, Kachamek Drive is only 60 feet wide at this point instead of the usual 100 ft width.

Resolution 11-37(A): Future Kachemak Drive Trail and rest areas.

Resolution 15-030(A): List lot for sale pending appraisal.



Designated Use: Park

Acquisition History: Lot 10: Simmons purchase, 1983. Other are EVOS purchases or unknown.

Area: 32.32 acres **Parcel Number**: 18101002-14

2014 Assessed Value: \$272,100

Legal Description: T 6S R 13W SEC 28 SEWARD MERIDIAN HM GOVT LOTS 5-8, 10-15

Zoning: Open Space Recreation/Conservation **Wetlands:** Tidal

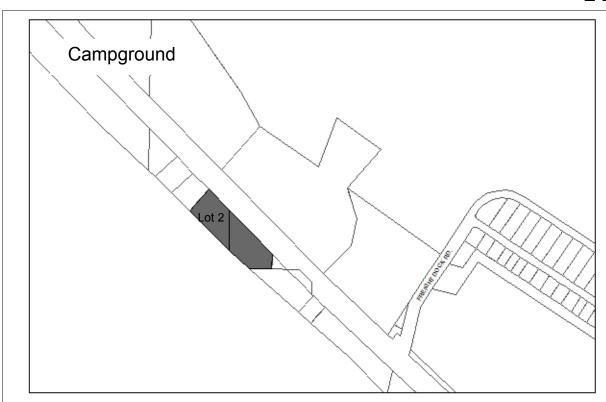
Infrastructure: No infrastructure

Notes: Acquisition of Lots 5-8 and 11-15 should be researched to see how they were acquired. Possibly EVOS purcahses.

Mariner Park and Mud Bay were nominated by the City as Western Hemisphere Shorebird Reserve Sites in 1994 ("whissern"). They are recognized as sites of international importance. http://www.whsrn.org/

2012 Mariner Park driveway was relocated to the north.

Resolution 15-030(A): designate as park. Minutes of the meeting ask staff to research the deed history to see if there are long term conservations easements. 2016 update: no budget available in 2015.



Designated Use: Camping **Acquisition History:**

Area: 3.92 acres (2.1 and 1.82 acres) **Parcel Number:** 18103101, 02

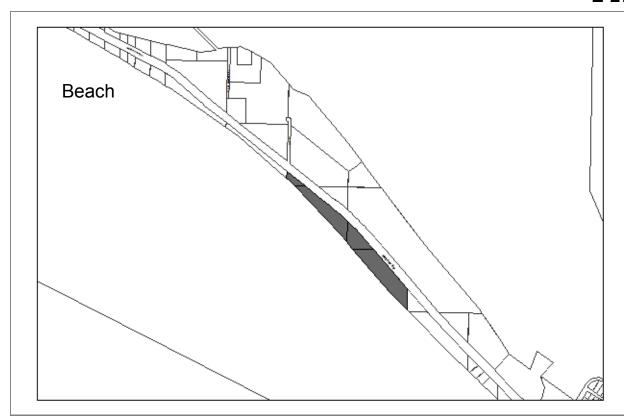
2015 Assessed Value: \$427,100 (Includes value of the campground office which was removed in 2016)

Legal Description: Homer Spit Subdivision Amended Lot 2, and that portion of Government Lot 14 lying south of the Homer Spit Road T6S R13W S35

Zoning: Open Space Recreation.

Infrastructure: Paved road, water and sewer

Notes: At most, 1/3 of the land is above the high tide line. The rest is beach or underwater. 2016: Campground office sold and removed due to repeated erosion and storm damage.



Designated Use: Public Use/ Open Space Recreation

Acquisition History: Ord 90-26 (KPB). Lot 6: EVOS purchase

Parcel Number: 181030 02, 04, 06 18102011 Area: 23 acres

2015 Assessed Value: \$388,300

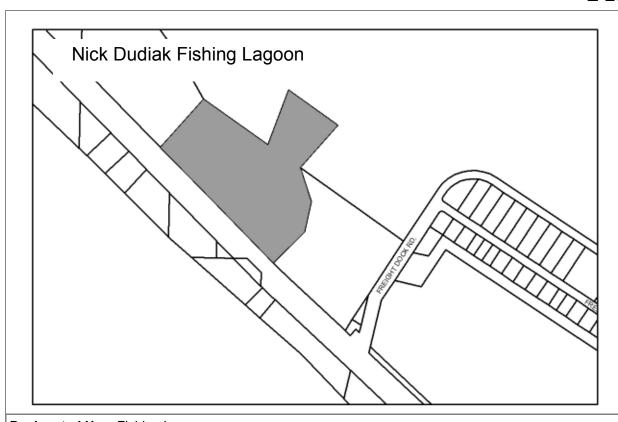
Legal Description: T 6S R 13W SEC 35 SEWARD MERIDIAN HM PORTION GOVT LOT 1,2, Sec 34 Lot 1, lot 6 SW of Sterling Hwy Sec 27

Zoning: Open Space Rec Wetlands: Tidal

Infrastructure: Paved Road access

Notes:

Acquisition history of lot 6 should be researched.



Designated Use: Fishing Lagoon

Acquisition History: Ord 83-26 Purchase from World Seafood

Area: 17.71 acres **Parcel Number:** 18103116

2009 Assessed Value: \$2,144,700

Legal Description: T 6S R 13W SEC 35 SEWARD MERIDIAN HM 0920039 THE FISHIN HOLE SUB

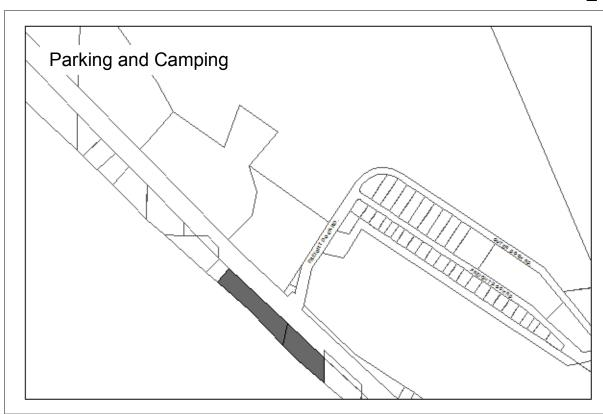
TRACT 2

Zoning: Open Space Recreation Wetlands: N/A. Portions in floodplain.

Infrastructure: City Water and Sewer, paved road access. Restroom.

Notes:

Dredged in 2012



Designated Use: Western lot: Camping. East lot, parking

Acquisition History:

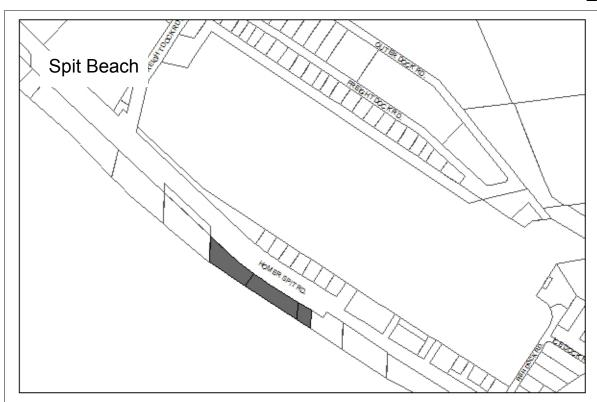
Area: 5.7 acres **Parcel Number:** 18103301, 18103108

2015 Assessed Value: \$757,500

Legal Description: Homer Spit Amended Lots 7 and 9

Zoning: Open Space Recreation Wetlands: N/A

Infrastructure: Paved Road



Designated Use: Open Space Recreation

Acquisition History: Lot 11B: Reso 93-14, 3/24/93 Deed. Acquired through an exchange for lot 18.

Area: 2.36 acres **Parcel Number:** 181033 4, 5, 6

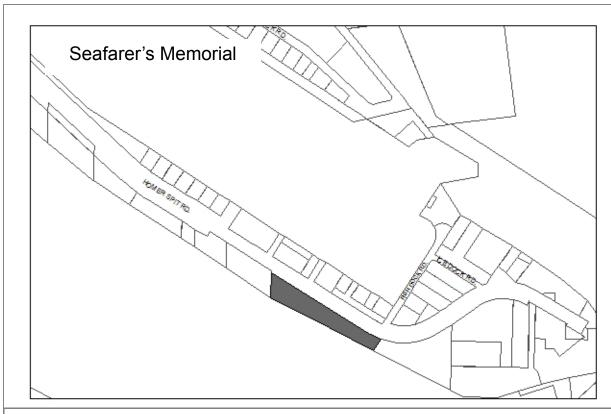
2015 Assessed Value: \$400,800

Legal Description: Homer Spit Subdivision Amended Lots 11 and 20. Lot 11B of HM 0640816.

Zoning: Open Space Recreation Wetlands: N/A

Infrastructure: Paved Road

Notes:



Designated	Use: Seafarer's Memorial and p	parking
Acquisition	History:	

Acquisition History:

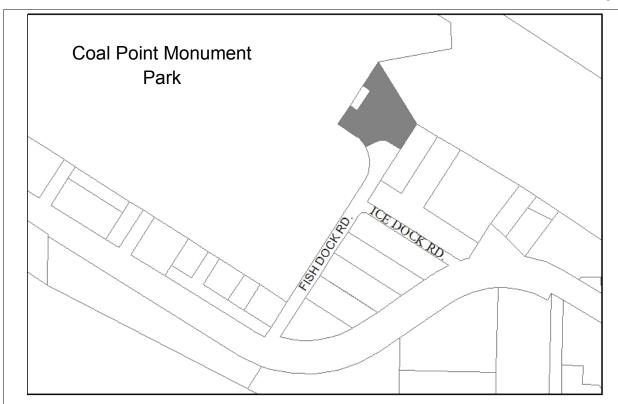
Area: 2.52 acres Parcel Number: 18103401

2009 Assessed Value: \$316,900

Legal Description: Homer Spit Amended Lot 31

Zoning: Open Space Recreation Wetlands: N/A

Infrastructure: Paved Road



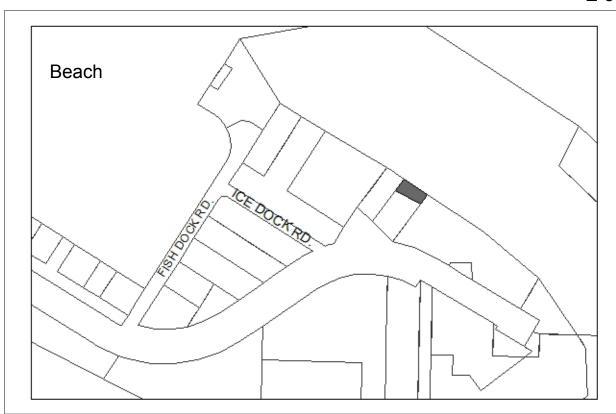
Designated	Use: Park
Acquisition	History:

Finance Dept. Code:

Area: 1.09 acres Parcel Number: 18103426

2015 Assessed Value: \$280,000

Legal Description: LEGAL T 7S R 13W SEC 1 SEWARD MERIDIAN HM 0890034 HOMER SPIT SUB AMENDED COAL POINT MONUMENT PARK EXCLUDING THAT PORTION AS PER LEASE AGREEMENT 187 @ 921



Designated Use: Beachfront between Icicle and Main Dock

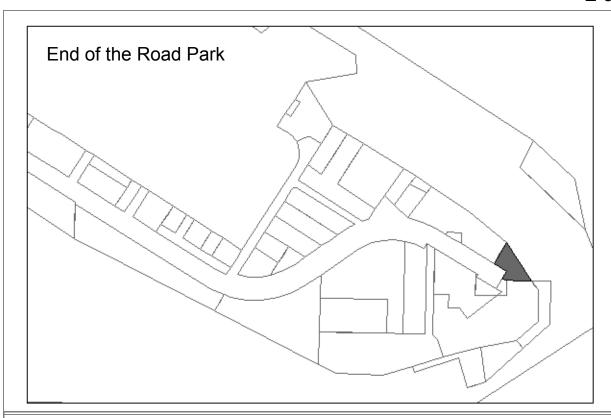
Acquisition History:

Area: 0.11 acres Parcel Number: 18103446

2015Assessed Value: \$44,700

Legal Description: T 7S R 13W SEC 1 SEWARD MERIDIAN HM THAT PORTION OF GOVT LOT 20 LYING NE OF THE HOMER SPIT RD & BOUNDED ON THE NW BY LOT 43 OF HOMER SPIT SUB AMENDED & BOUNDED ON THE NE BY ATS 612 & BOUNDED ON THE SE BY LOT 45 OF HOMER SPIT SUB AMENDED & BOUNDED ON THE

SPIT SUB AMENDED & BOUNDED ON THE						
Zoning: Marine Industrial	Wetlands: N/A tidal, flood plain					
Infrastructure:						
Notes:						
Finance Dept. Code:						



Designated Use: End of the Road Park Resolution 13-032

Acquisition History:

Area: 0.43 acres Parcel Number: 18103448

2015 Assessed Value: \$133,000

Legal Description: HM0930049 T07S R13W S01 HOMER SPIT SUB NO 6 VELMA'S ADDN LOT 45-B

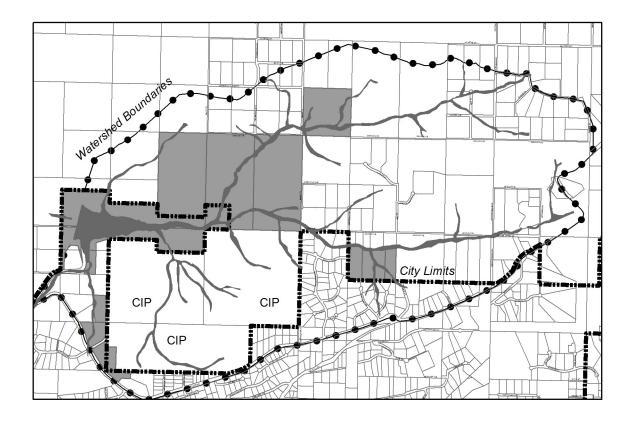
Zoning: Marine Industrial	Wetlands: N/A	
Infrastructure: Water, sewer, paved road access	Address:	

Restroom construction 2013/14, parking lot paved, and spit trail completed

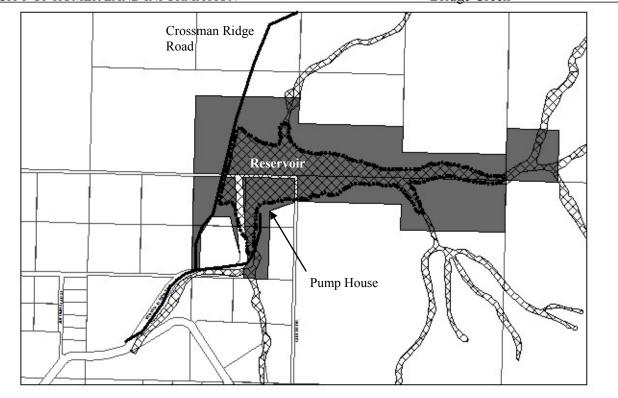
City Lands within the Bridge Creek Watershed Protection District

These properties lie within the Bridge Creek Watershed Protection District. Not all the lands within the district are in Homer City limits. The city owns 20 lots totaling 435.6 acres with an assessed value in 2015 of \$5,004,100. Lands include conservation purchases from the University of Alaska, Bureau of Indian Affairs, Kenai Peninsula Borough tax foreclosure, and private parties, and water system infrastructure such as the reservoir, pump house, and water treatment plant and tanks.

In 2006, the number one CIP funding priority was the water supply, including the water treatment plant, water source and watershed land acquisitions. In particular, the City has requested funding to purchase additional property bordering the reservoir and Bridge Creek for both water treatment expansion and preservation.

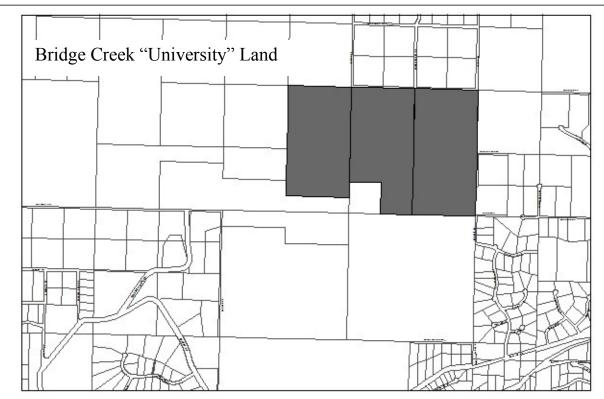


Finance Dept. Code:



Designated Use: Bridge Creek Watershed, Reservoir and pump house **Acquisition History:**

Area : 120.9	rea: 120.9 acres Zoning: Conservation 2015 Assessed		2015 Assessed Value:	Value: \$323,800	
PARCEL	ACREAGE	ELEGAL			
17307053	0.410	T 6S R 13W SEC 7 SEWARD MERIDIAN HM 0711238 DIAMOND RIDGE ESTATES SUB LOT 2 THAT PORTION THEREOF LYING EAST OF DIAMOND RIDGE ROAD			
17307057	1.470	T 6S R 13W SEC 7 SEWARD MERIDIAN HM 0711238 DIAMOND RIDGE ESTATES SUB LOT 13 A PORTION THEREOF			
17307059	0.130	T 6S R 13W SEC 7 SEWARD MER 13 A PORTION THEREOF	RIDIAN HM 0711238 DIAMON	ND RIDGE ESTATES SUB LOT	
17307062	7.350	T 6S R 13W SEC 7 SEWARD MER 1 PORTION THEREOF	RIDIAN HM 0711238 DIAMON	ND RIDGE ESTATES SUB LOT	
17307064 17305301	6.940 30.000	T 6S R 13W SEC 7 SEWARD MER 2 PORTION THEREOF T 6S R 13W SEC 8 SEWARD MER	RIDIAN HM N1/2 N1/2 NW1/4 N	NW1/4 & N1/2 NE1/4 NW1/4	
17305111	60.000	T 6S R 13W SEC 5 T 6S R 13W SE SW1/4 SW1/4 OF SEC 5 & S1/2 SE			
17305236	10.000	T 6S R 13W SEC 5 SEWARD MER	RIDIAN HM SW1/4 SW1/4 SE1	/4	
17307060	4.600	T 6S R 13W SEC 7 SEWARD MER 14 THE W1/2 THEREOF	RIDIAN HM 0711238 DIAMON	ND RIDGE ESTATES SUB LOT	



Designated Use: Bridge Creek Watershed Property

Acquisition History: Ordinance 2003-7(A). Purchased from UAA.

Area: 220 acres **Parcel Number**: 173 052 34, 35, 17305120

2015 Assessed Value: \$184,100

Legal Description: The Northwest one-quarter of the Southeast one-quarter (NW1/4 SE1/4) and the East one-half of the Southwest one-Quarter of the Southeast one-quarter (E1/2 SW1/4 SE1/4) and the Northwest one-quarter of the Southwest one-quarter of the Southeast one-quarter (NW1/4 SW1/4 SE1/4) and the Northeast one-quarter of the Southwest one-quarter (NE1/4 SW1/4) and the North one-half of the Southeast one-quarter of the Southwest one-quarter (N1/2 S 1/2 SE1/4 SW1/4) and the East one-half of the Southeast one-quarter (E1/2 SE1/4) of Section 5, Township 6 South, Range 13 West, Seward Meridian, in the Homer Recording District, State of Alaska.

Zoning: Bridge Creek Watershed Protection District. Not within City Limits.

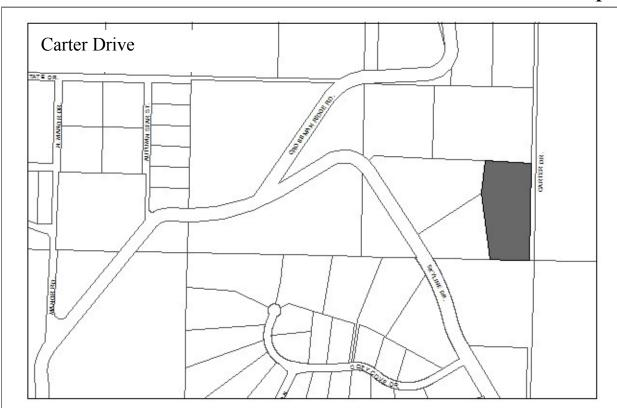
Wetlands: Some wetlands. Bridge Creek flows through the property.

Infrastructure: None. Limited legal and physical access.

Notes:

Paid \$265,000 for land in 2003.

Fire hazard mitigation conducted in 2011.



Designated Use: A public use to protect and enhance the City's Bridge Creek Watershed and thereby protect its water quality.

Acquisition History: Emergency Ordinance 2005-40, 2005-45.

Area: 5.93 acres Parcel Number: 173070760

2015 Assessed Value: \$75,100 (Land \$44,300 Structure \$30,800)

Legal Description: HM0840119 T06S R13W S07 Pioneer Valley Subdivision Lot 2

.

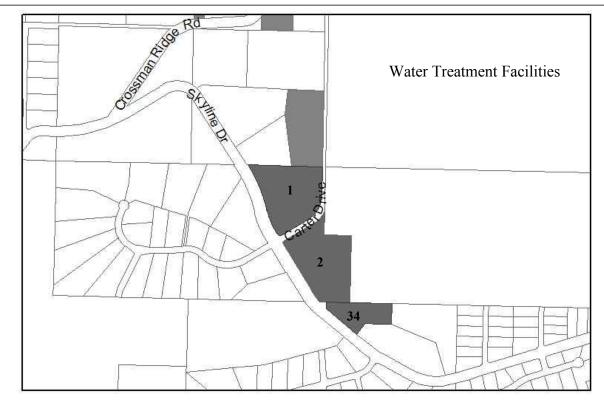
Wetlands: Some discharge slope wetland, possibly

a creek to the Reservoir.

Infrastructure: Driveway access to property.

Zoning: Rural Residential, Bridge Creek WPD

Notes: Property includes a small cabin.



Designated Use: Protecting the watershed and providing alternate access to property north of the City's water treatment plant, Water Tank and building, City Well Reserve Water Tank and building/Public Purpose.

Acquisition History: Ordinance 10-21 (Lot 1) Lot 34 Purchased 1/97 Tulin

Area: Lot 1: 7.83 acres
Lot 2: 8.34 acres
Lot 34: 3 acres

2015 Assessed Value: Lot 1: land \$45,600 Lot 2: Land \$79,500, improvements \$3,343,300

Lot 34: land \$42,300, Improvements \$677,500,

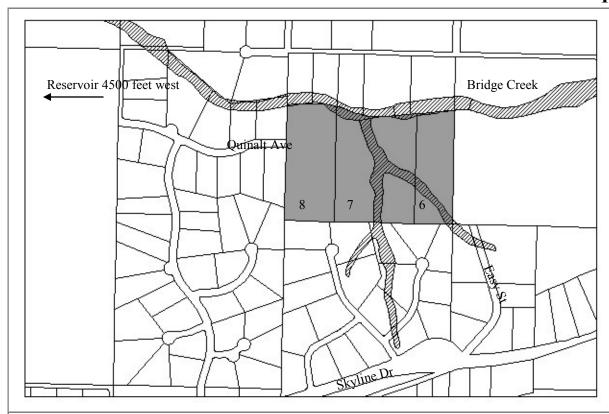
Legal Description: Hillstrand's Homestead Lots 1, 2, Tulin Terrace Upper Terrace Lot 34

Zoning: Rural Residential, Bridge Creek WPD **Wetlands:** Some discharge slope wetland, possibly a creek to the Reservoir.

Infrastructure: Paved road, electricity

Notes:

Bulk of Lot 1 purchased in 2010, Ord 10-21, \$90,000. 184 Skyline Dr Former water treatment plant site. A fire station/equipment storage was constructed in 2014. Eastern half of lot 2, acquired through eminent domain. Location of the water treatment plant. Lot 34 is the site of a 1 million gallon water tank.



Designated Use: Watershed Protection Purposes **Acquisition History:** Ordinance 2009-08(A)

Area: Lot 6: 6.91 acres, Lot 7: 13.38 acres

Lot 8: 8.89 acres Total: 28.81 acres

Parcel Numbers: 1736600 6, 7, 8

2015 Assessed Value: \$185,700 (all lots)

Legal Description: Lots 6,7 and 8, Roehl Parcels Record of Survey Amended

Zoning: Not in city limits.

Wetlands: about half the land is wetland. Bridge Creek is the northern boundary of these lots.

Infrastructure: Gravel access on Easy Street and Quinalt Ave. There is a gravel road with some sort of easement over lots 6 and 7.

Notes:

Lots purchased 2/25/09

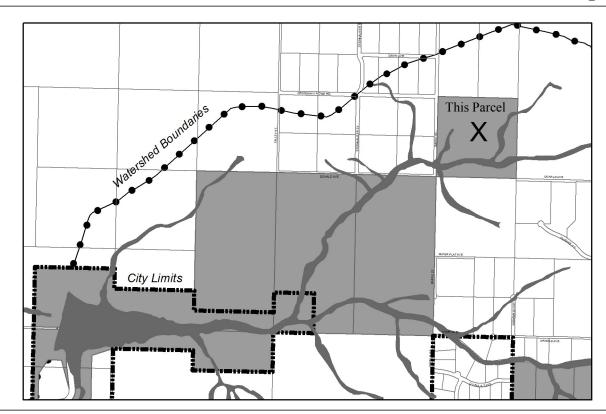
Lot 6, \$58,735, recorded document 2009-000612-0

Lot 7, \$113,730, recorded document 2009-000613-0

Lot 8, \$75,565, recorded document 2009-000611-0

Total Cost: \$248,030

The northern lot line of these lots is bridge creek, and meanders as the creek meanders.



Designated Use: Public Purpose, Watershed Protection Purposes (Reso 16-043 Ord 16-19) **Acquisition History:** Tax foreclosure from KPB, Ordinance 15-15,

Area: 40 acres Parcel Numbers: 17305219

2015 Assessed Value: \$47,200

Legal Description: T 6S R 13W SEC 4 SEWARD MERIDIAN HM SW1/4 NW1/4

Zoning: Not in city limits, part of the Bridge Creek WPD.

Wetlands: about half the land is wetland. Bridge Creek is the northern boundary of these lots.

Infrastructure: Gravel access on Easy Street and Quinalt Ave. There is a gravel road with some sort of easement over lots 6 and 7.

Notes:

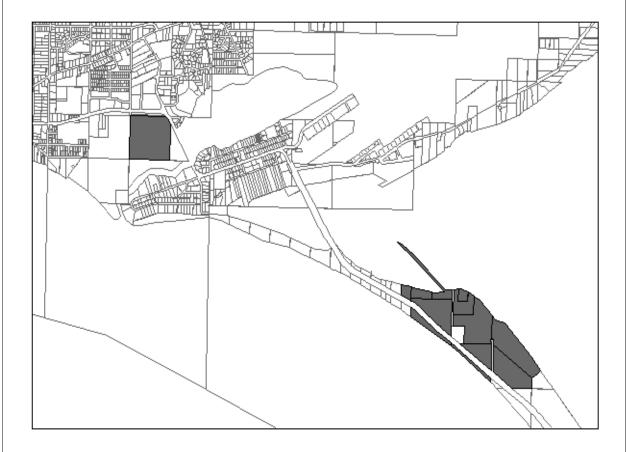
Purchase cost: \$2,805.21

Legal and physical access to this property is difficult. Bridge Creek flows through a ravine along the bottom third of the lot, and the property is generally steep.

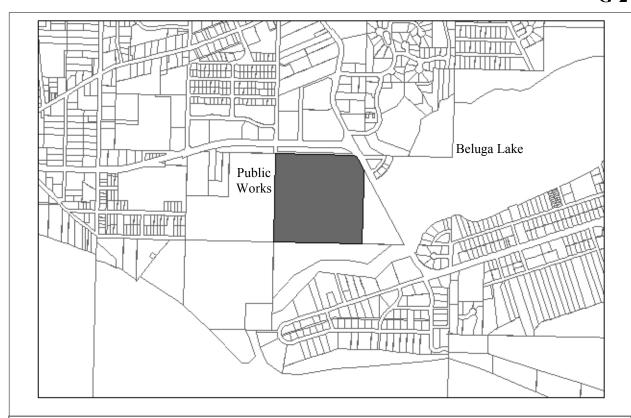
Homer Conservation Easement Lands

Existing conservation lands in Homer were mainly acquired through Exxon Valdez Oil Spill funding. Generally there are very strict easements on these lands as they were purchased to protect habitat, particularly shorebird habitat in sensitive areas. A portion of Louie's Lagoon has a conservation easement held by the Kachemak Heritage Land Trust.

Total acreage: 169.72 acres.



This section updated 1/20/2016



Acquisition History: EVOS purchase and conservation easement.

Area: 39.24 acres Parcel Number:17714006

2015 Assessed Value: \$6,300

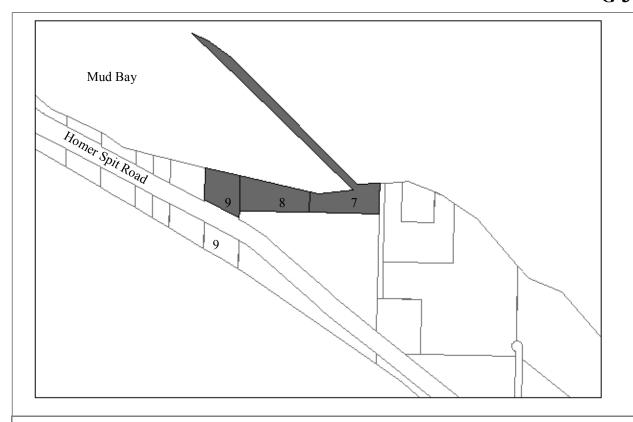
Legal Description: HM T06S R13W S20 NW1/4 SE1/4 EXC HOMER BY PASS RD

Zoning: Conservation **Wetlands:** Beluga Slough Estuary

Notes:

- Conservation Easement document recoded in Book 0275, Page 243, Homer Recording District, 4/21/98.
- Parcel is within a FEMA-mapped floodplain.
- Resolution 15-064 supported the inclusion of this land in the Western Hemisphere Shorebird Reserve Network

Finance Dept. Code: 392.0013



Acquisition History: EVOS purchase and conservation easement. Resolution 97-72 and 104.

Area: Lot 7: 7.1 acres

Lot 8: 3.94 acres Lot 9: 3.00 acres

Lot 9 S of Road: 2.16 acres (no EVOS

Conservation Easement)

2015 Assessed Value: Lot 7: \$2,700 Lot 8: \$2,000 Lot 9: \$37,300 Lot 9S: \$1,500

Legal Description: HM T06S R13W S27 GOVT LOT 7 (east) and 8 (west)

HM T06S R13W S28 THAT PORTION OF GOVT LOT 9 LYING NORTH OF HOMER SPIT RD

Zoning: Conservation—lots 7 and 8

Open Space Recreation—Lot 9

Environment: State Critical Habitat Area below

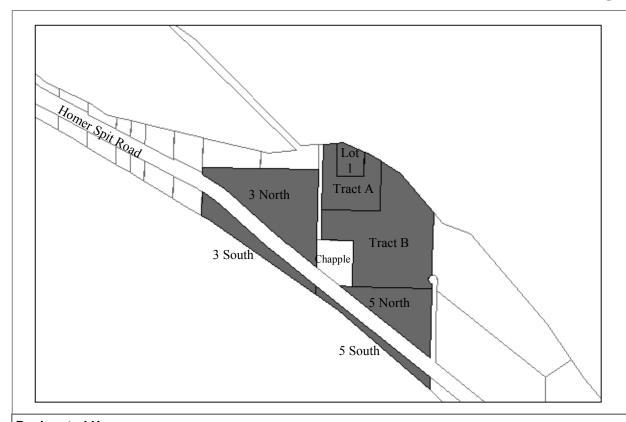
Parcel Number: 181020 02, 01, 18101023, 24

17.4 ft . mean high tide line.

Notes:

- Conservation easement recorded in Book 0275, Page 229, Homer Recording District, 4/21/98.
- Parcels are within a FEMA-mapped flood hazard area.

Finance Dept. Code:



Acquisition History: EVOS purchase and conservation easement.

Area: Total: 70.97 acres **Parcel Number:** 18102 03, 04, 05, 06, 09, 10,14

2015 Assessed Value: Total: \$257,300

Legal Description: T 6S R 13W SEC 27 SEWARD MERIDIAN HM:

- 0630660 WALTER DUFOUR SUB LOT 1, 0630060 WALTER DUFOUR SUB TRACT A
- THAT PORTION OF GOVT LOT 3 LYING NORTH OF HOMER SPIT RD
- THAT PORTION OF GOVT LOT 3 LYING SOUTH OF HOMER SPIT RD
- THAT PORTION OF GOVT LOT 5 LYING NORTH OF HOMER SPIT RD
- PORTION OF GOVT LOT 5 LYING SOUTH OF HOMER SPIT HWY
- 0770055 WALTER DUFOUR SUB TRACT B TRACT B

Zoning: Conservation

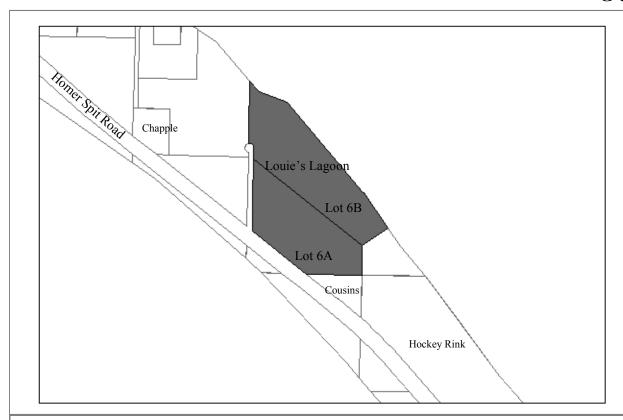
South side of lot 5 is zoned Marine Industrial, but development is restricted by the conservation easement.

Environment: State Critical Habitat Area below 17.4 ft. mean high tide line.

Notes:

- Conservation easement recorded in Book 0275, Page 222, Homer Recording District ,4/21/98.
- Deeded to the City on same date, Book 0275, Page 236, HRD.
- Parcels are within a FEMA-mapped flood hazard area.

Finance Dept. Code:



Acquisition History: EVOS purchase and conservation easement.

Area: Total: 45.47 acres **Parcel Number:** 181-020 - 18, 19

2015 Assessed Value: Total: \$67,000

Legal Description: HM2001008 T06S R13W S27 LOUIE'S LAGOON LOT 6-A

HM2001008 T06S R13W S27 LOUIE'S LAGOON LOT 6-B

Zoning: Conservation

Environment: State Critical Habitat Area below 17.4 ft. mean high tide line.

Notes:

- Conservation easement recorded in Book 0275, Page 229, Homer Recording District, 4/21/98. This easement covers former Lot 6. See plat 2001-008.
- Conservation easement with Kachemak Heritage Land Trust on Lot 6B. Executed 10/4/02, document 2004-004843-0 HRD.
- Parcels are within a FEMA-mapped flood hazard area.

Finance Dept. Code:

PARCEL_ID	ADDRESS	ACREAGE LEGAL DESCRIPTION	Land Allocation
		T 7S R 13W SEC 1 SEWARD MERIDIAN HM 2007136	
18103477	4480 HOMER SPIT RD	0.52 HOMER SPIT REPLAT 2006 LOT 9-A	A-2
		T 7S R 13W SEC 1 SEWARD MERIDIAN HM 2007136	
18103478		0.53 HOMER SPIT REPLAT 2006 LOT 10-A	A-2
		T 6S R 13W SEC 36 SEWARD MERIDIAN HM 0930012	
18103223		0.67 HOMER SPIT SUB NO 5 LOT 4	A-3
		T 6S R 13W SEC 36 SEWARD MERIDIAN HM 0930012	
18103224		0.67 HOMER SPIT SUB NO 5 LOT 5	A-3
		T 6S R 13W SEC 36 SEWARD MERIDIAN HM 0930012	
18103225		0.67 HOMER SPIT SUB NO 5 LOT 6	A-3
		T 6S R 13W SEC 36 SEWARD MERIDIAN HM 0930012	
18103226		0.67 HOMER SPIT SUB NO 5 LOT 7	A-3
		T 6S R 13W SEC 36 SEWARD MERIDIAN HM 0930012	
18103227		0.67 HOMER SPIT SUB NO 5 LOT 8	A-3
18103228	4290 FREIGHT DOCK RD	0.67	A-3
		T 6S R 13W SEC 36 SEWARD MERIDIAN HM 0930012	
18103229		0.67 HOMER SPIT SUB NO 5 LOT 10	A-3
		T 6S R 13W SEC 36 SEWARD MERIDIAN HM 0930012	
18103230		1.78 HOMER SPIT SUB NO 5 LOT 11	A-3
		T 6S R 13W SEC 36 SEWARD MERIDIAN HM 0930012	
18103220	4380 FREIGHT DOCK RD	5.00 HOMER SPIT SUB NO 5 LOT 12	A-4
		T 7S R 13W SEC 1 SEWARD MERIDIAN HM 0890034	
18103309	4390 HOMER SPIT RD	0.23 HOMER SPIT SUB AMENDED LOT 30	B-10
		T 7S R 13W SEC 1 SEWARD MERIDIAN HM 0890034	
18103432	4400 HOMER SPIT RD	0.57 HOMER SPIT AMENDED LOT 32	B-11
		T 7S R 13W SEC 1 SEWARD MERIDIAN HM 0920050	
18103431	4406 HOMER SPIT RD	0.20 HOMER SPIT SUB NO TWO AMD LOT 88-1	B-12
		T 7S R 13W SEC 1 SEWARD MERIDIAN HM 0920050	
18103442	4460 HOMER SPIT RD	0.29 HOMER SPIT SUB NO TWO AMENDED LOT 88-2	B-13
		T 7S R 13W SEC 1 SEWARD MERIDIAN HM 0920050	
18103443	4470 HOMER SPIT RD	0.18 HOMER SPIT SUB NO TWO AMENDED LOT 88-3	B-14
		T 7S R 13W SEC 1 SEWARD MERIDIAN HM 0920050	
18103444	4474 HOMER SPIT RD	0.31 HOMER SPIT SUB NO TWO AMENDED LOT 88-4	B-15
		T 7S R 13W SEC 1 SEWARD MERIDIAN HM 0890034	
18103402	4535 HOMER SPIT RD	2.93 HOMER SPIT SUB AMENDED LOT 50	B-16
		T 7S R 13W SEC 1 SEWARD MERIDIAN HM 0890034	
		HOMER SPIT SUB AMENDED LOT 49 THAT PORTION PER	2
18103403		1.50 LEASE 205/928	B-16
		T 7S R 13W SEC 1 SEWARD MERIDIAN HM 0900052	
18103421	800 FISH DOCK RD	0.63 CITY OF HOMER PORT INDUSTRIAL NO 3 LOT 12-A1	B-17

PARCEL_ID	ADDRESS	ACREAGE	LEGAL DESCRIPTION	Land Allocation
			T 7S R 13W SEC 1 SEWARD MERIDIAN HM 0990043	
18103452	4501 ICE DOCK RD	0.79	CITY OF HOMER PORT INDUSTRIAL NO 4 LOT 12-C	B-18
			T 7S R 13W SEC 1 SEWARD MERIDIAN HM 0800092	
18103425	874 FISH DOCK RD	0.52	CITY OF HOMER PORT INDUSTRIAL SUB NO 2 LOT 13B	B-19
			T 6S R 13W SEC 18 SEWARD MERIDIAN HM 2008092	
17504024	4300 BARTLETT ST	7.12	SOUTH PENINSULA HOSPITAL SUB 2008 ADDN TRACT A2	B-2
			T 7S R 13W SEC 1 SEWARD MERIDIAN HM 0890034	
			HOMER SPIT SUB AMENDED ADL 18009 LOT 41 (ADL	
18103419	842 FISH DOCK RD		18009)	B-20
			T 7S R 13W SEC 1 SEWARD MERIDIAN HM 0890034	
			HOMER SPIT SUB AMENDED THAT PORTION OF COAL POINT	
18103427	843 FISH DOCK RD	0.07	MONUMENT PARK AS PER LEASE AGREEMENT 187 @ 921	B-21
			T 7S R 13W SEC 1 SEWARD MERIDIAN HM 0890034	
18103404	4667 HOMER SPIT RD		HOMER SPIT SUB AMENDED LOT 48	B-22
			T 7S R 13W SEC 1 SEWARD MERIDIAN HM A PORTION OF	
18103445	4688 HOMER SPIT RD		GOVT LOT 20 PER A/L 207 @ 73	B-23
10100110			T 7S R 13W SEC 1 SEWARD MERIDIAN HM 0930049	2 20
18103447	4690 HOMER SPIT RD		HOMER SPIT SUB NO 6 VELMA'S ADDN LOT 45-A	B-25
10103117	1000 HOMER BITT RB		T 7S R 13W SEC 1 SEWARD MERIDIAN HM 0970072	D 23
18103260	4607 FREIGHT DOCK RD		HOMER SPIT NO 6 8-E-1	B-26
10103200	1007 INDIGHT BOOK ND		T 6S R 13W SEC 36 SEWARD MERIDIAN HM 0930012	2 20
18103238			HOMER SPIT SUB NO 5 LOT 19	B-27
10103230			T 6S R 13W SEC 35 SEWARD MERIDIAN HM 0890034	D 27
18103105	3815 HOMER SPIT RD		HOMER SPIT SUB AMENDED LOT 5	B-3
10103103	JOIS HOMER BITT RD		T 6S R 13W SEC 35 SEWARD MERIDIAN HM 0940043	
18103117	3854 HOMER SPIT RD		THE FISHIN HOLE SUB NO 2 TRACT 1-A	B-4
10103117	3034 HOMER SFII RD		T 6S R 13W SEC 35 SEWARD MERIDIAN HM 0940043	Бч
18103118	3978 HOMER SPIT RD		THE FISHIN HOLE SUB NO 2 TRACT 1-B	B-5
10103110	3970 HOMER SPIT RD		T 6S R 13W SEC 35 SEWARD MERIDIAN HM 0940043	БЗ
18103119	1114 FREIGHT DOCK RD		THE FISHIN HOLE SUB NO 2 TRACT 1-C	B-6
10103117	III4 FREIGHT BOCK RD		T 6S R 13W SEC 36 SEWARD MERIDIAN HM 0930012	В
18103240	4323 FREIGHT DOCK RD		HOMER SPIT SUB NO 5 LOT 21	B-7
10103240	4323 FREIGHT DOCK KD		T 6S & 7S R 13W SEC 36 & 1 SEWARD MERIDIAN HM	B- 1
18103218	4373 FREIGHT DOCK RD		0920024 HOMER SPIT FOUR SUB	B-8
10103410	43/3 FREIGHT DOCK RD		T 7S R 13W SEC 1 SEWARD MERIDIAN HM 0890034	D-0
18103316	4262 HOMER SPIT RD		HOMER SPIT SUB AMENDED LOT 19	B-9
10103310	4202 HUMER SPIT RD		T 7S R 13W SEC 1 SEWARD MERIDIAN HM 0890034	ל-ם
10102400				a 10
18103408			HOMER SPIT SUB AMENDED LOT 47	C-10
		1.50	Lot 3-A-1 Waddell - undergoing Subdivision	C-11

PARCEL_ID	ADDRESS	ACREAGE	LEGAL DESCRIPTION	Land Allocation
			T 6S R 14W SEC 19 & 23 & 24 & 30 SEWARD MERIDIAN	
17528001		1641.24	HM 0770064 ALASKA TIDELANDS SURVEY NO 612	C-2
			T 6S R 13W SEC 20 & 29 SEWARD MERIDIAN HM	
17728001		499.54	0742265 ALASKA TIDELAND SURVEY 612	C-2
			T 6S & 7S R 13W SEC 13 22 24 27 33 35 01 & 14	
			SEWARD MERIDIAN HM 0770064 ALASKA TIDELANDS	
			SURVEY 612 THAT PTN LYING WITHIN SEC 13 & 14 & 22	
			THRU 24 & 26 THRU 28 & 33 THRU 36 OF T6S & WITHIN	
			SEC 1 & 2 OF T7S EXCLUDING THAT PTN OF TIDELANDS	
18107001		4573.00	VESTED TO S	C-2
			T 6S R 13W SEC 21 SEWARD MERIDIAN HM 742449	
			THAT PTN OF ALASKA TIDELANDS SURVEY 612 W/IN SEC	
1810125		19.23	21 LYING W OF HOMER SPIT RD & EXCL LEASED LANDS	C-2
			T 6S R 13W SEC 28 SEWARD MERIDIAN HM 0742449	
			THAT PTN OF ALASKA TIDELANDS SURVEY 612 W/IN SEC	
1810126		51.47	28 LYING W OF HOMER SPIT RD & EXCL LEASED LANDS	C-2
			T 6S & 7S R 13W SEC 36 & 1 SEWARD MERIDIAN HM	
18103213	4666 FREIGHT DOCK RD	4.19	0920050 HOMER SPIT SUB NO TWO AMENDED TRACT A	C-3
			T 6S R 13W SEC 20 SEWARD MERIDIAN HM 0670365 W	
			R BENSON SUB AMENDED LOT 46 EXCLUDING HOMER BY-	
17715402		0.03	PASS ROAD	C-4
			T 6S R 13W SEC 20 SEWARD MERIDIAN HM 0670365 W	
17715403		0.03	R BENSONS SUB AMENDED LOT 47 EXC HOMER BY-PASS RD*	C-4
			T 6S R 13W SEC 20 SEWARD MERIDIAN HM 0930008	
17708015		3.00	HOMER FAA SITE SUB TRACT 38A	C-5
			T 6S R 13W SEC 20 SEWARD MERIDIAN HM 0000251 - A	
			NILS O SVEDLUND SUB LOT 7 TRACT B & PTN OF TR B AS	
			FOLLOWS: BEG AT SE CORNER OF LOT 7 TH N 0 DEG 2' W	
			545 FT TO S ROW OF STERLING HWY, CORNER 2; TH N 75	
17719209	209 E PIONEER AVE	4.71	DEG 15' E ALONG ROW 62.6 FT TO CORNER 3 TH S 00 DE	C-5
17908009				C-6
17908015		2.50	T 6S R 13W SEC 14 SEWARD MERIDIAN HM GOVT LOT 21	C-6
17908025			T 6S R 13W SEC 14 SEWARD MERIDIAN HM GOVT LOT 24	C-6
17908026		2.50	T 6S R 13W SEC 14 SEWARD MERIDIAN HM GOVT LOT 25	C-6
			SOUTH HALF OF GOVERNMENT LOT 30 LYING WEST O	
17908050	4757 Kachemak Drive	0.49	KACHEMAK DRIVE	C-7
			T 6S R 13W SEC 29 SEWARD MERIDIAN HM 0003415	
17717706	997 OCEAN DRIVE LOOP	0.68	OSCAR MUNSON SUB LOT 43	C-8

PARCEL_ID	ADDRESS	ACREAGE	LEGAL DESCRIPTION	Land Allocation
			T 6S R 13W SEC 29 SEWARD MERIDIAN HM 0003415	
17717707	1017 OCEAN DRIVE LOOP	0.98	OSCAR MUNSON SUB LOT 44	C-8
			T 7S R 13W SEC 1 SEWARD MERIDIAN HM 0990043	
18103451	810 FISH DOCK RD	0.68	CITY OF HOMER PORT INDUSTRIAL NO 4 LOT 12-B	C-9
			T 6S R 13W SEC 20 SEWARD MERIDIAN HM POR PER E1/2	
17714014	3575 HEATH ST	0.92	NW1/4 NE1/4 SW1/4 PER D-60-164	D-10
			T 6S R 13W SEC 20 SEWARD MERIDIAN HM THAT PORTION	
17714015	3575 HEATH ST	3.16	OF E1/2 NW1/4 NE1/4 SW1/4 PER D-60 @ 05	D-10
			T 6S R 13W SEC 20 SEWARD MERIDIAN HM NE1/4 NE1/4	
17714016	3575 HEATH ST	30.00	SW1/4 & S1/2 NE1/4 SW1/4	D-11
			T 6S R 13W SEC 19 SEWARD MERIDIAN HM 0000049	
17514301		0.27	BUNNELLS SUB LOT 75	D-12
			T 6S & 7S R 13W SEC 35 & 36 & 1 & 2 SEWARD	
			MERIDIAN HM 0920050 HOMER SPIT SUB NO TWO	
18103214	795 FISH DOCK RD	72.94	AMENDED SMALL BOAT HARBOR	D-13
			T 7S R 13W SEC 1 SEWARD MERIDIAN HM 0890034	-
18103318		0.30	HOMER SPIT SUB AMENDED LOT 17	D-14
			T 7S R 13W SEC 1 SEWARD MERIDIAN HM 0890034	
18103319		0.31	HOMER SPIT SUB AMENDED LOT 16	D-14
			T 7S R 13W SEC 1 SEWARD MERIDIAN HM 0890034	
18103320		0.31	HOMER SPIT SUB AMENDED LOT 15	D-14
			T 7S R 13W SEC 1 SEWARD MERIDIAN HM 0890034	
18103321		0.31	HOMER SPIT SUB AMENDED LOT 14	D-14
			T 7S R 13W SEC 1 SEWARD MERIDIAN HM 0890034	
18103322	4166 HOMER SPIT RD	0.30	HOMER SPIT SUB AMENDED LOT 13	D-14
	1100 11011211 21 112	0.00	T 6S & 7S R 13W SEC 35 & 36 & 1 & 2 SEWARD	
			MERIDIAN HM 0910003 HOMER SPIT SUB NO TWO LOT	
18103324	4166 HOMER SPIT RD	1.59		D-14
		1.00	T 6S & 7S R 13W SEC 35 & 36 & 1 & 2 SEWARD	
			MERIDIAN HM 0920050 HOMER SPIT SUB NO TWO	
18103216		5 22	AMENDED LOT G-8	D-15
		3.22	T 6S R 13W SEC 36 SEWARD MERIDIAN HM 0930012	2 23
18103247	4171 FREIGHT DOCK RD	0 32	HOMER SPIT SUB NO 5 LOT 28	D-15
		0.52	T 6S R 13W SEC 36 SEWARD MERIDIAN HM 0930012	
18103248	4155 FREIGHT DOCK RD	0 32	HOMER SPIT SUB NO 5 LOT 29	D-15
10103210	1133 INDIGNI DOCK ND	0.52	T 6S R 13W SEC 36 SEWARD MERIDIAN HM 0930012	2 13
18103249	4147 FREIGHT DOCK RD	0 30	HOMER SPIT SUB NO 5 LOT 30	D-15
T0T03247	1117 TREIGHT BOCK RD	0.52	T 6S R 13W SEC 36 SEWARD MERIDIAN HM 0930012	D 13
18103250	4123 FREIGHT DOCK RD	0 22	HOMER SPIT SUB NO 5 LOT 31	D-15
±0±03430	1123 FREIGHT DOCK KD	0.22	11011111 0111 000 110 0 1101 01	D 10

PARCEL_ID	ADDRESS	ACREAGE	LEGAL DESCRIPTION	Land Allocation
			T 6S R 13W SEC 36 SEWARD MERIDIAN HM 0930012	
18103251	4109 FREIGHT DOCK RD	0.22	HOMER SPIT SUB NO 5 LOT 32	D-15
			T 6S R 13W SEC 36 SEWARD MERIDIAN HM 0930012	
18103252	4081 FREIGHT DOCK RD	0.22	HOMER SPIT SUB NO 5 LOT 33	D-15
			T 6S R 13W SEC 36 SEWARD MERIDIAN HM 0930012	
18103253	4065 FREIGHT DOCK RD	0.32	HOMER SPIT SUB NO 5 LOT 34	D-15
			T 6S R 13W SEC 35 & 36 SEWARD MERIDIAN HM	
18103254	4035 FREIGHT DOCK RD	0.31	0930012 HOMER SPIT SUB NO 5 LOT 35	D-15
			T 6S R 13W SEC 35 SEWARD MERIDIAN HM 0930012	
18103255	4001 FREIGHT DOCK RD	0.35	HOMER SPIT SUB NO 5 LOT 36	D-15
			T 6S R 13W SEC 35 SEWARD MERIDIAN HM 0930012	
18103256		0.50	HOMER SPIT SUB NO 5 LOT 37	D-15
			T 6S R 13W SEC 36 SEWARD MERIDIAN HM 0930012	
18103221		0.65	HOMER SPIT SUB NO 5 LOT 2	D-16
			T 6S R 13W SEC 36 SEWARD MERIDIAN HM 0930012	
18103222		0.67	HOMER SPIT SUB NO 5 LOT 3	D-16
			T 6S R 13W SEC 35 & 36 SEWARD MERIDIAN HM	
18103231		0.66	0930012 HOMER SPIT SUB NO 5 LOT 1	D-16
			T 7S R 13W SEC 1 SEWARD MERIDIAN HM 0930012	
18103233		0.32	HOMER SPIT SUB NO 5 LOT 14	D-17
			T 7S R 13W SEC 1 SEWARD MERIDIAN HM 0930012	
18103234		0.32	HOMER SPIT SUB NO 5 LOT 15	D-17
			T 7S R 13W SEC 1 SEWARD MERIDIAN HM 0930012	
18103235		0.19	HOMER SPIT SUB NO 5 LOT 16	D-17
			T 6S & 7S R 13W SEC 36 & 1 SEWARD MERIDIAN HM	
18103236		0.24	0930012 HOMER SPIT SUB NO 5 LOT 17	D-17
			T 6S & 7S R 13W SEC 36 & 1 SEWARD MERIDIAN HM	
18103237		0.33	0930012 HOMER SPIT SUB NO 5 LOT 18	D-17
			T 6S R 13W SEC 36 SEWARD MERIDIAN HM 0930012	
18103239		0.32	HOMER SPIT SUB NO 5 LOT 20	D-17
			T 6S R 13W SEC 36 SEWARD MERIDIAN HM 0930012	
18103241		0.32	HOMER SPIT SUB NO 5 LOT 22	D-17
			T 6S R 13W SEC 36 SEWARD MERIDIAN HM 0930012	
18103242		0.32	HOMER SPIT SUB NO 5 LOT 23	D-17
			T 6S R 13W SEC 36 SEWARD MERIDIAN HM 0930012	
18103243		0.26	HOMER SPIT SUB NO 5 LOT 24	D-17
			T 6S R 13W SEC 36 SEWARD MERIDIAN HM 0930012	
18103244		0.22	HOMER SPIT SUB NO 5 LOT 25	D-17
			T 6S R 13W SEC 36 SEWARD MERIDIAN HM 0930012	
18103245		0.32	HOMER SPIT SUB NO 5 LOT 26	D-17

PARCEL_ID	ADDRESS	ACREAGE	LEGAL DESCRIPTION	Land Allocation
			T 6S R 13W SEC 36 SEWARD MERIDIAN HM 0930012	
18103246		0.32	HOMER SPIT SUB NO 5 LOT 27	D-17
			T 6S & 7S R 13W SEC 36 & 1 SEWARD MERIDIAN HM	
18103232		2.08	0930012 HOMER SPIT SUB NO 5 LOT 13	D-18
			T 7S R 13W SEC 1 SEWARD MERIDIAN HM 0970072	
18103259		1.12	HOMER SPIT NO 6 8-D-1	D-19
			T 6S R 13W SEC 19 SEWARD MERIDIAN HM 2000022	
17510071		4.30	HOMER SCHOOL SURVEY 1999 CITY ADDN TRACT 2	D-2
			T 7S R 13W SEC 1 SEWARD MERIDIAN HM 0890034	
18103310	4348 HOMER SPIT RD	0.65	HOMER SPIT SUB AMENDED LOT 29	D-20
			T 7S R 13W SEC 1 SEWARD MERIDIAN HM 0890034	
18103311	4350 HOMER SPIT RD	0.28	HOMER SPIT SUB AMENDED LOT 28	D-20
			T 7S R 13W SEC 1 SEWARD MERIDIAN HM 0920050	
			HOMER SPIT SUB NO TWO AMENDED PARKING AND ACCESS	
18103441		0.60	AREA	D-21
			T 7S R 13W SEC 1 SEWARD MERIDIAN HM 0890034	
18103403	4603 HOMER SPIT RD	2.00	HOMER SPIT SUB AMENDED LOT 49	D-22
			T 6S R 13W SEC 19 SEWARD MERIDIAN HM 2008016	
17514416	3713 MAIN ST	1.31	HOMER PUBLIC LIBRARY NO 2 LOT 2	D-3
			T 6S R 13W SEC 20 SEWARD MERIDIAN HM 2005036	
17710739	400 HAZEL AVE	2.24	GLACIER VIEW SUB NO 26 TRACT B	D-4
			T 6S R 13W SEC 20 SEWARD MERIDIAN HM 2005036	
17710740	500 HAZEL AVE	3.01	GLACIER VIEW SUB NO 26 TRACT A	D-4
			T 6S R 13W SEC 20 SEWARD MERIDIAN HM 2004048	
17720408	491 E PIONEER AVE	1.12	GLACIER VIEW SUB CAMPUS ADDN LOT 6-A-2	D-5
			T 6S R 13W SEC 17 & 20 SEWARD MERIDIAN HM	
17702057	604 E PIONEER AVE	1.57	0870011 NEW HOMER HIGH SCHOOL NO 2 TRACT 1-B	D-6
			T 6S R 13W SEC 18 SEWARD MERIDIAN HM N 150 FT OF	
17504011	102 DEHEL AVE	0.50	THE S 250 FT OF THE E 180 FT OF THE NE1/4 SE1/4	D-7
			T 6S R13W SEC 17 SEWARD MERIDIAN HM 2014023	
17701009		1.50	BARNETT SUB QUIET CREEK ADDN 2014 TRACT A2	D-8
			T 6S R 13W SEC 20 SEWARD MERIDIAN HM 0850128	
17714020	3577 HEATH ST	1.85	GLACIER VIEW SUB NO 18 LOT 1	D-9
			T 6S R 13W SEC 18 SEWARD MERIDIAN HM 0562936	
17505107	122 W BAYVIEW AVE	0.26	FAIRVIEW SUB LOT 2 TRACT A	E-10
			T 6S R 13W SEC 18 SEWARD MERIDIAN HM 0562936	
17505108	110 MOUNTAIN VIEW DR	0.26	FAIRVIEW SUB LOT 1 TRACT A	E-10
			T 6S R 13W SEC 17 SEWARD MERIDIAN HM 0760026	
17726038		0.02	KAPINGEN SUB UNIT 3 PARK RESERVE	E-10
I 1 1 4 0 0 3 0		0.02	INTINGEN DOD ONIT D FAMIL KEDEKAE	п тО

PARCEL_ID	ADDRESS	ACREAGE	LEGAL DESCRIPTION	Land Allocation
_			T 6S R 13W SEC 17 SEWARD MERIDIAN HM 0770065	
17727049		0.04	ISLAND VIEW SUB PARK	E-10
			T 6S R 13W SEC 19 SEWARD MERIDIAN HM 0860044	-
17513328	3859 BARTLETT ST	0.25	BUNNELL'S SUB NO 17 LOT 11-B	E-11
		3,123	T 6S R 13W SEC 19 SEWARD MERIDIAN HM 0860044	
17513329		0.85	BUNNELL'S SUB NO 17 LOT 12-A	E-11
			T 6S R 13W SEC 19 SEWARD MERIDIAN HM 2007124	
17514235	224 W PIONEER AVE	0.06	BUNNELLS SUB NO 21 LOT 37F-1	E-12
			T 6S R 13W SEC 20 SEWARD MERIDIAN HM 0750018	
			GLACIER VIEW SUB NO 1 REPLAT LTS 1 8 & 9 BLK 4 LOT	
17720204	580 E PIONEER AVE	0.31	9-A	E-13
			T 6S R 13W SEC 16 SEWARD MERIDIAN HM 0003373	
17903007	1136 EAST END RD	0.28	JAMES WADDELL SURVEY OF TRACT 4 LOT 4A	E-14
			T 6S R 13W SEC 20 SEWARD MERIDIAN HM 0003743	
17712014		1.73	WADDELL SUB THAT PORTION S OF HOMER BY PASS RD	E-15
			T 6S R 13W SEC 20 SEWARD MERIDIAN HM 0840005	
17730251		0.38	LAKESIDE VILLAGE SUB AMENDED JEFFERY PARK	E-16
			T 6S R 13W SEC 20 SEWARD MERIDIAN HM 0840122	
17712022	3664 BEN WALTERS LN	2.48	LAKESIDE VILLAGE PARK ADDN REPLAT LOT 1A-2	E-17
			T 6S R 13W SEC 20 SEWARD MERIDIAN HM PTN GL 2	
			BEGIN S 1/16 CORNER SECS 19 & 20 & NW CORNER LOT 2	
			TH S 89 DEG 57'30" E 600 FT ALONG N BOUND LT 2 TO	
			POB TH S 0 DEG 2' E 391 FT TO CORNER 2 ON MHW	
			KACHEMAK BAY TH S 59 DEG 30' E 150 FT TO CORNER 3	
17714010	3300 BELUGA PL	3.46	TH N 38 DE	E-18
			T 6S R 13W SEC 19 SEWARD MERIDIAN HM PORTION	
17520009	131 OHLSON LN	0.32	THEREOF S OF OLSEN LANE	E-19
			T 6S R 14W SEC 9 SEWARD MERIDIAN HM SE1/4 SE1/4	
17302201		33.00	EXCLUDING THE W1/2 SW1/4 SE1/4 SE1/4	E-2
			T 6S R 14W SEC 10 SEWARD MERIDIAN HM SE1/4 & S1/2	
17303229		240.00	SW1/4	E-2
			T 6S R 13W SEC 20 SEWARD MERIDIAN HM 0840005	
17730239		0.21	LAKESIDE VILLAGE SUB AMENDED LOT 2 BLK 4	E-20
			T 6S R 13W SEC 15 SEWARD MERIDIAN HM 0990063	
17901023	4829 JACK GIST LN	14.60	JACK GIST SUB LOT 2	E-21
			T 6S R 13W SEC 22 SEWARD MERIDIAN HM 0830087	
17936020	2976 KACHEMAK DR	1.65	SCENIC BAY SUB LOT 4	E-22
			T 6S R 13W SEC 23 SEWARD MERIDIAN HM THAT PORTION	
			OF GOVT LOT 3 LYING SOUTHEASTERLY OF KACHEMAK BAY	
17915003		0.24	DRIVE	E-23

PARCEL_ID	ADDRESS	ACREAGE LEGAL DESCRIPTION	Land Allocation
17910001		5.00 T 6S R 13W SEC 14 SEWARD MERIDIAN HM GOVT LOT 36	
		T 6S R 13W SEC 14 SEWARD MERIDIAN HM 0004712	
17911005		0.39 HARRY FEYER SUB LOT 1	E-24
18101002		3.72 T 6S R 13W SEC 28 SEWARD MERIDIAN HM GOVT LOT 15	E-25
18101003		5.05 T 6S R 13W SEC 28 SEWARD MERIDIAN HM GOVT LOT 14	E-25
18101004		6.07 T 6S R 13W SEC 28 SEWARD MERIDIAN HM GOVT LOT 13	E-25
18101005		5.98 T 6S R 13W SEC 28 SEWARD MERIDIAN HM GOVT LOT 12	E-25
18101006		5.03 T 6S R 13W SEC 28 SEWARD MERIDIAN HM GOVT LOT 11	E-25
18101007		6.47 T 6S R 13W SEC 28 SEWARD MERIDIAN HM GOVT LOT 10	E-25
18101008		4.60 T 6S R 13W SEC 28 SEWARD MERIDIAN HM GOVT LOT 8	E-25
18101009		T 6S R 13W SEC 28 SEWARD MERIDIAN HM THAT PORTION 1.44 OF GOVT LOT 7 LYING SOUTH OF HOMER SPIT RD	E-25
18101010	1920 HOMER SPIT RD	T 6S R 13W SEC 28 SEWARD MERIDIAN HM THAT PORTION 0.81 OF GOVT LOT 7 LYING NORTH OF HOMER SPIT RD	E-25
18101011		T 6S R 13W SEC 28 SEWARD MERIDIAN HM THAT PORTION 0.77 OF GOVT LOT 6 LYING NORTH OF HOMER SPIT RD	E-25
18101012		T 6S R 13W SEC 28 SEWARD MERIDIAN HM THAT PORTION 1.20 OF GOVT LOT 6 LYING SOUTH OF HOMER SPIT RD	E-25
18101013		T 6S R 13W SEC 28 SEWARD MERIDIAN HM THAT PORTION 1.32 OF GOVT LOT 5 LYING SOUTH OF HOMER SPIT RD	E-25
		T 6S R 13W SEC 35 SEWARD MERIDIAN HM 0890034	
18103101		1.82 HOMER SPIT SUB AMENDED LOT 2	E-26
		T 6S R 13W SEC 35 SEWARD MERIDIAN HM THAT PORTION	
		OF GOVT LOT 14 LYING SOUTHWEST OF THE HOMER SPIT	
18103102	3735 HOMER SPIT RD	2.10 RD	E-26
18102011		T 6S R 13W SEC 27 SEWARD MERIDIAN HM GOVT LOT 6	E-27
1010222		T 6S R 13W SEC 34 SEWARD MERIDIAN HM PORTION GOVT	
18103002		7.51 LOT 1	E-27
10102004		T 6S R 13W SEC 35 SEWARD MERIDIAN HM PORTION GOVT	
18103004		4.79 LOT 1	E-27
18103006		T 6S R 13W SEC 35 SEWARD MERIDIAN HM PORTION GOVT 10.00 LOT 2	E-27
18103116	3800 HOMER SPIT RD	T 6S R 13W SEC 35 SEWARD MERIDIAN HM 0920039 17.17 THE FISHIN HOLE SUB TRACT 2	E-28

PARCEL_ID	ADDRESS	ACREAGE	LEGAL DESCRIPTION	Land Allocation
			T 6S & 7S R 13W SEC 35 & 2 SEWARD MERIDIAN HM	
18103108		3.72	0890034 - HOMER SPIT SUB AMENDED 7	E-29
			T 7S R 13W SEC 2 SEWARD MERIDIAN HM 0890034	
18103301		1.98	HOMER SPIT SUB AMENDED LOT 9	E-29
			T 6S R 14W SEC 3 SEWARD MERIDIAN HM 0631146	
17321011		3.34	TICE ACRES SUB HICKERSON MEMORIAL CEMETERY	E-3
			T 6S R 14W SEC 3 SEWARD SW HM 2006017 TICE	
17321013	40722 STACEY ST	1.68	ACRES REPLAT NO 1 LOT 11-A	E-3
			T 6S R 14W SEC 3 SEWARD SW HM 2006017 TICE	
17321014	40746 STACEY ST	0.94	ACRES REPLAT NO 1 LOT 11-B	E-3
			T 6S R 14W SEC 3 SEWARD SW HM 2006017 TICE	
17321015	41170 BELNAP DR	0.95	ACRES REPLAT NO 1 LOT 11-C	E-3
			T 7S R 13W SEC 1 SEWARD MERIDIAN HM 0890034	
18103304		1.08	HOMER SPIT SUB AMENDED LOT 11	E-30
			T 7S R 13W SEC 1 SEWARD MERIDIAN HM 0890034	
18103305		0.99	HOMER SPIT SUB AMENDED LOT 20	E-30
			T 7S R 13W SEC 1 SEWARD MERIDIAN HM 0640816 SUB	
			OF LOT 11 HOMER SPIT ALASKA LOT 11B EXCLUDING THE	
18103306	4225 HOMER SPIT RD	0.29	HOMER SPIT RD	E-30
			T 7S R 13W SEC 1 SEWARD MERIDIAN HM 0890034	
18103401			HOMER SPIT SUB AMENDED LOT 31	E-31
			T 7S R 13W SEC 1 SEWARD MERIDIAN HM 0890034	
			HOMER SPIT SUB AMENDED COAL POINT MONUMENT PARK	
			EXCLUDING THAT PORTION AS PER LEASE AGREEMENT 187	
18103426		1.09	@ 921	E-32
			T 7S R 13W SEC 1 SEWARD MERIDIAN HM THAT PORTION	
			OF GOVT LOT 20 LYING NE OF THE HOMER SPIT RD &	
			BOUNDED ON THE NW BY LOT 43 OF HOMER SPIT SUB	
			AMENDED & BOUNDED ON THE NE BY ATS 612 & BOUNDED	
			ON THE SE BY LOT 45 OF HOMER SPIT SUB AMENDED &	
18103446		0.11	BOUNDED ON THE	E-33
			T 7S R 13W SEC 1 SEWARD MERIDIAN HM 0930049	
18103448		0.43	HOMER SPIT SUB NO 6 VELMA'S ADDN LOT 45-B	E-34
			T 6S R 14W SEC 13 SEWARD MERIDIAN HM SW1/4 SE1/4	
17503025			NORTH OF SKYLINE DRIVE EXCLUDING SKYLINE DR SUB	E-4
			T 6S R 14W SEC 13 SEWARD MERIDIAN HM 0770024	
17502056		1.04	EMERALD HIGHLAND ESTATES SUB UNIT 3 LOT 1B BLK 3	E-5
			T 6S R 14W SEC 24 SEWARD MERIDIAN HM 0880016	
17524110		0.49	LILLIAN WALLI ESTATE SUB LOT 70	E-6

City Lands

PARCEL_ID	ADDRESS	ACREAGE	LEGAL DESCRIPTION	Land Allocation
			T 6S R 14W SEC 24 SEWARD MERIDIAN HM 0880016	
17524111		0.36	LILLIAN WALLI ESTATE SUB LOT 66	E-6
			T 6S R 14W SEC 24 SEWARD MERIDIAN HM 0880016	
17524112		0.34	LILLIAN WALLI ESTATE SUB LOT 67	E-6
			T 6S R 14W SEC 24 SEWARD MERIDIAN HM 0880016	
17524126		0.35	LILLIAN WALLI ESTATE SUB LOT 60	E-6
			T 6S R 14W SEC 24 SEWARD MERIDIAN HM 0880016	
17524127		0.36	LILLIAN WALLI ESTATE SUB LOT 59	E-6
			T 6S R 14W SEC 24 SEWARD MERIDIAN HM 0880016	
17524128		0.38	LILLIAN WALLI ESTATE SUB LOT 58	E-6
			T 6S R 14W SEC 24 SEWARD MERIDIAN HM 0880016	
17524129		0.39	LILLIAN WALLI ESTATE SUB LOT 57	E-6
			T 6S R 14W SEC 24 SEWARD MERIDIAN HM 0880016	
17524130		0.35	LILLIAN WALLI ESTATE SUB LOT 65	E-6
			T 6S R 13W SEC 18 SEWARD MERIDIAN HM 0700402 W	
17524006		2.75	R BELL SUB TRACT E	E-7
			T 6S R 13W SEC 18 SEWARD MERIDIAN HM SE1/4 NE1/4	
17504003		10.00	SW1/4	E-8
			T 6S R 13W SEC 18 SEWARD MERIDIAN HM THAT	
			PORTION OF SW1/4 SE1/4 EXCLUDING SOUTH PENINSULA	
			HOSPITAL SUB AND SOUTH PENINSULA HOSPITAL SUB 2008	
17504023	360 W FAIRVIEW AVE	38.30	ADDN	E-9
			T 6S R 13W SEC 5 & 6 SEWARD MERIDIAN HM S1/2	
			S1/2 SE1/4 SW1/4 & S1/2 SW1/4 SW1/4 OF SEC 5 &	
17305111		60.00	S1/2 SE1/4 SE1/4 & S1/2 N1/2 SE1/4 SE1/4 OF SEC 6	F-2
			T 6S R 13W SEC 5 SEWARD MERIDIAN HM SW1/4 SW1/4	
17305236		10.00	SE1/4	F-2
			T 6S R 13W SEC 8 SEWARD MERIDIAN HM N1/2 N1/2	
17305301		30.00	NW1/4 NW1/4 & N1/2 NE1/4 NW1/4	F-2
			T 6S R 13W SEC 7 SEWARD MERIDIAN HM 0711238	
			DIAMOND RIDGE ESTATES SUB LOT 2 THAT PORTION	
17307053		0.41	THEREOF LYING EAST OF DIAMOND RIDGE ROAD	F-2
			T 6S R 13W SEC 7 SEWARD MERIDIAN HM 0711238	
17307057		1.47	DIAMOND RIDGE ESTATES SUB LOT 13 A PORTION THEREOF	F-2
			T 6S R 13W SEC 7 SEWARD MERIDIAN HM 0711238	
17307059		0.13	DIAMOND RIDGE ESTATES SUB LOT 13 A PORTION THEREOF	F-2
			T 6S R 13W SEC 7 SEWARD MERIDIAN HM 0711238	
17307060		4.60	DIAMOND RIDGE ESTATES SUB LOT 14 THE W1/2 THEREOF	F-2

City Lands

PARCEL_ID ADDRESS	ACREAGE	LEGAL DESCRIPTION	Land Allocation
		T 6S R 13W SEC 7 SEWARD MERIDIAN HM 0711238	
17307062 160 CROSSMAN RIDGE RI	7.35	DIAMOND RIDGE ESTATES SUB LOT 1 PORTION THEREOF	F-2
		T 6S R 13W SEC 7 SEWARD MERIDIAN HM 0711238	
17307064	6.94	DIAMOND RIDGE ESTATES SUB LOT 2 PORTION THEREOF	F-2
		T 6S R 13W SEC 5 SEWARD MERIDIAN HM NE1/4 SW1/4 &	
17305120	70.00	N1/2 SE1/4 SW1/4 & N1/2 S1/2 SE1/4 SW1/4	F-3
17305234	80.00	T 6S R 13W SEC 5 SEWARD MERIDIAN HM E1/2 SE1/4	F-3
		T 6S R 13W SEC 5 SEWARD MERIDIAN HM NW1/4 SE1/4 &	
17305235	70.00	E1/2 SW1/4 SE1/4 & NW1/4 SW1/4 SE1/4	F-3
		T 6S R 13W SEC 7 SEWARD MERIDIAN HM 0840119	
17307076 5601 CARTER DR	5.93	PIONEER VALLEY SUB LOT 2	F-4
17307094 184 SKYLINE DR	7.83	Hillstrands Homestead Lot 1	F-5
		T 6S R 13W SEC 8 SEWARD MERIDIAN HM 0960051	
17308034 192 SKYLINE DR	3.00	TULIN TERRACE SUB UPPER TERRACE LOT 34	F-5
17307095,6 188 SKYLINE DR	8.34	Hillstrands Homestead Lot 2	F-5
		T 6S R 13W SEC 9 SEWARD MERIDIAN HM PTN NE1/4	
		NW1/4 STARTING @ 1/4 CORNER SECS 4 & 9; TH S 1320	
		FT TO CN1/16 CORNER; TH W 1320 FT TO NW1/16	
		CORNER; TH E 1020 FT TO POB; TH N 995 FT TO	
		THREAD OF BRIDGE CREEK; TH E ON THREAD OF BRIDGE	
17366006	6.95	CREEK TO N-S CEN	F-6
		T 6S R 13W SEC 9 SEWARD MERIDIAN HM PTN NE1/4	
		NW1/4 STARTING @ 1/4 CORNER SECS 4 & 9; TH S 1320	
		FT TO CN1/16 CORNER; TH W 1320 FT TO NW1/16	
		CORNER; TH E 390 FT TO POB; TH N 960 FT TO THREAD	
		OF BRIDGE CREEK; TH E ON THREAD OF BRIDGE CREEK	
17366007	13.55	650 FT; TH	F-6
		T 6S R 13W SEC 9 SEWARD MERIDIAN HM PTN OF NE1/4	
		NW1/4 STARTING @ 1/4 CORNER OF SECS 4 & 9; TH S	
		1320 FT TO CN1/16 CORNER; TH W 1320 FT TO NW1/16	
		CORNER; TH E 390 FT TO POB; TH N 960 FT TO THREAD	
		OF BRIDGE CREEK; TH W ON THREAD OF BRIDGE CREEK	
17366008	9.10		F-6
17305219		T 6S R 13W SEC 4 SEWARD MERIDIAN HM SW1/4 NW1/4	F-7
		T 6S R 13W SEC 20 SEWARD MERIDIAN HM NW1/4 SE1/4	
17714006	39.24	EXC HOMER BY PASS RD	G-2
		T 6S R 13W SEC 28 SEWARD MERIDIAN HM THAT PORTION	
18101023	3.00	OF GOVT LOT 9 LYING NORTH OF HOMER SPIT RD	G-3

City Lands

PARCEL_ID	ADDRESS	ACREAGE	LEGAL DESCRIPTION	Land Allocation
			T 6S R 13W SEC 27 SEWARD MERIDIAN HM THAT PORTION	
18101024		2.16	OF GOVT LOT 9 LYING SOUTH OF HOMER SPIT RD	G-3
18102001		3.94	T 6S R 13W SEC 27 SEWARD MERIDIAN HM GOVT LOT 8	G-3
18102002	3079 HOMER SPIT RD	7.10	T 6S R 13W SEC 27 SEWARD MERIDIAN HM GOVT LOT 7	G-3
			T 6S R 13W SEC 27 SEWARD MERIDIAN HM 0630660	
18102003		1.02	WALTER DUFOUR SUB LOT 1	G-4
			T 6S R 13W SEC 27 SEWARD MERIDIAN HM 0630060	
18102004		6.90	WALTER DUFOUR SUB TRACT A	G-4
			T 6S R 13W SEC 27 SEWARD MERIDIAN HM THAT PORTION	
18102005		17.46	OF GOVT LOT 3 LYING NORTH OF HOMER SPIT RD	G-4
			T 6S R 13W SEC 27 SEWARD MERIDIAN HM THAT PORTION	
18102006		7.50	OF GOVT LOT 3 LYING SOUTH OF HOMER SPIT RD	G-4
			T 6S R 13W SEC 27 SEWARD MERIDIAN HM THAT PORTION	
18102009		9.00	OF GOVT LOT 5 LYING NORTH OF HOMER SPIT RD	G-4
			T 6S R 13W SEC 27 SEWARD MERIDIAN HM PORTION OF	
18102010		3.90	GOVT LOT 5 LYING SOUTH OF HOMER SPIT HWY	G-4
			T 6S R 13W SEC 27 SEWARD MERIDIAN HM 0770055	
18102014		25.19	WALTER DUFOUR SUB TRACT B TRACT B	G-4
			T 6S R 13W SEC 27 SEWARD MERIDIAN HM 2001008	
18102018		19.66	LOUIE'S LAGOON LOT 6-A	G-5
			T 6S R 13W SEC 26 & 27 SEWARD MERIDIAN HM	
18102019		25.81	2001008 LOUIE'S LAGOON LOT 6-B	G-5

