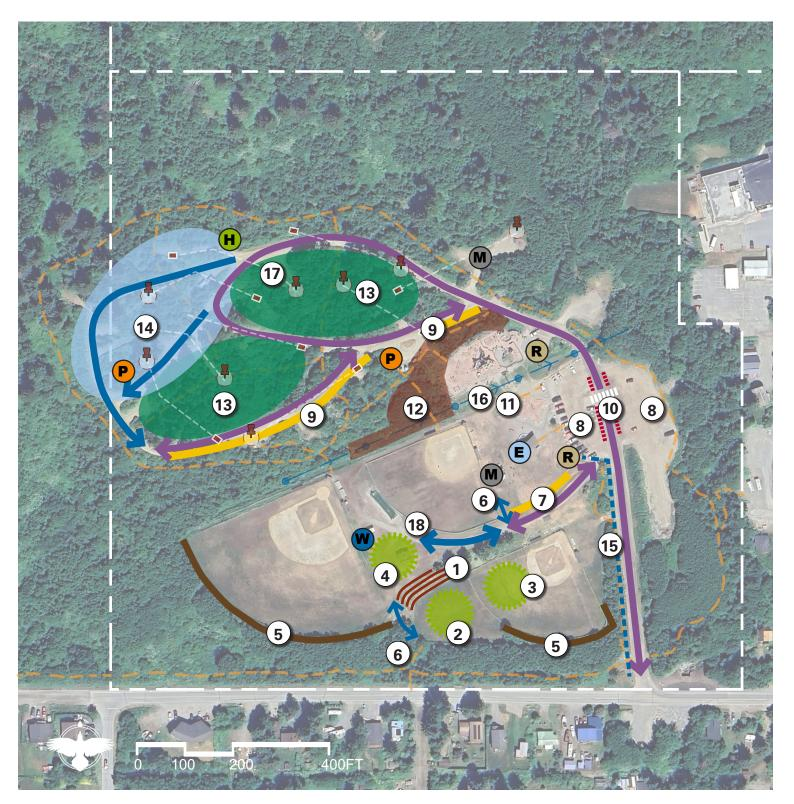
Karen Hornaday Park



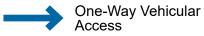



Drawing Notes:

- > Tiered earthen stadium seating
- 2 » Event space
-) » Licensed sales
- **4**) » Vendor space during events
- (5) » Clear brush to 8' beyond fenceline
- 6 » Improve existing access
- 7 » Additional parking (15 vehicles)
- 8 » Maintain current parking area
- **9** » Additional bluff parking
- Pedestrian safety measures (barriers to delineate traffic, crosswalk, speedbumps)
- Series accessible digger added to sandbox w/ new accessible pathway
- >> Thin brush for nature play opportunities
- (13) » Reprogrammed park space
- » Campsite area thin vegetation, level sites, improve access
- Maintain water access to mobile restroom
-) Inspect drainage to confirm improvement measures needed
- 17) » Maintain disc golf
- 18) » Install utility pole with flood light

Note: Aerial photo, property lines, and contours are aligned approximately and shown for conceptual planning purposes only.

Legend:





——— Trail

(H) Campground Host Site

Port-a-Potty

R Mobile Restroom

E Electrical to be installed

Relocate water access hatch

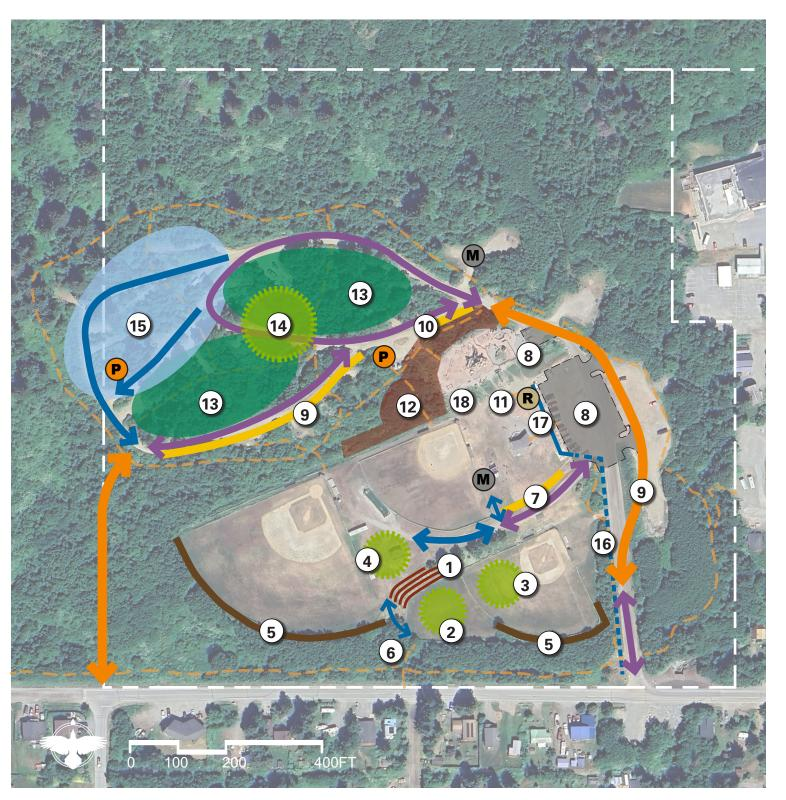
Parks building (maintenance, utilities, etc.)





Karen Hornaday Park

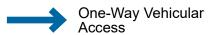


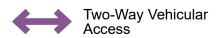


Drawing Notes:

- » Tiered earthen stadium seating
- 2 » Event space
- (3) » Licensed sales
- Wendor space during events
- (5) » Clear brush to 8' beyond fenceline
- 6 » Improve existing access
- 7 » Additional parking (15 spaces)
- Revise upper and lower parking area (72 spaces)
- 9 » Relocate entry road separate from parking
- 10) » Additional bluff parking
- Sexisting accessible digger added to sandbox w/ new accessible pathway
- >> Thin brush for nature play opportunities
- (13) » Reprogrammed park space
-) Park events pavilion
- >> Campsite area thin vegetation, level sites, improve access
- 16) » Update waterline
- Sextend waterline to brick and mortar restroom and playground
- (18) » Rehabilitate existing water feature

Legend:

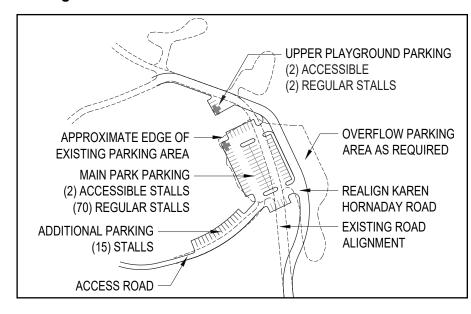




--- Trail

- (H) Campground Host Site
- Port-a-Potty
- R Brick & Mortar Restroom
- Parks building (maintenance, utilities, etc.)

Parking Plan - Lower Park



Note: Aerial photo, property lines, and contours are aligned approximately and shown for conceptual planning purposes only.



